IDAHO BLUE BOOK 2015-2016



Published by SECRETARY OF STATE LAWERENCE DENNEY for the STATE OF IDAHO

Idaho Blue Book

The *Idaho Blue Book* is distributed free of charge to libraries, schools and government agencies in Idaho. For all others the cost is \$10.00 per copy.

First Edition	1969–1970
Second Edition	1971–1972
Third Edition	1973–1974
Fourth Edition	1975–1976
Fifth Edition	1977–1978
Sixth Edition	1979–1980
Seventh Edition	1981–1982
Eighth Edition	1983–1986
Ninth Edition	1987–1988
Tenth Edition	1989–1990
Eleventh Edition	1991–1992
Twelfth Edition	1993–1994
Thirteenth Edition	1995–1996
Fourteenth Edition	1997–1998
Fifteenth Edition	1999–2000
Sixteenth Edition	2001-2002
Seventeenth Edition	2003-2004
Eighteenth Edition	2005-2006
Nineteenth Edition	2007-2008
Twentieth Edition	2009–2010
Twenty-First Edition	2011-2012
Twenty-Second Edition	2013-2014
Twenty-Third Edition	2015-2016

Printed by The Caxton Printers, Ltd., Caldwell, Idaho

Suggested APA Citation:

Harvey, J. (Ed.). (2015). Idaho Blue Book (23rd ed., p. #). Boise, Idaho: Idaho Secretary of State.

Table of Contents

Dedication by Secretary of State Denney iv
Preface vi
Charten Ora Dus Cla
Chapter One - Profile
Symbols, Geography, Congressional Delegation, Holidays,
Climate, License Plates, Song, Emblems, State Seal,
Capitol Tour, Chronological History Chapter Two - Federal Government
Qualifications, District Map, Senators, Representatives, Historical Roster
Chapter Three - Executive Branch
Organizational Chart, Qualifications, Elected Officials,
Historical Roster
Chapter Four - Legislative Branch
Senate and House membership, legislative districts,
committee membership, legislative services,
roster of former members
Chapter Five - Judicial Branch
Judicial districts, administrative office, law library,
judicial council, judges, supreme court justices
Chapter Six - County Government
Population, county seat, officials and addresses,
year established, land area, origin of county names
Chapter Seven - Elections
Party officials, voter qualifications, voting information,
Sunshine Law information, abstract of votes
Chapter Eight - Education
State Board of Education, endowment funds, land grants,
state colleges and universities, independent colleges
Chapter Nine - Media
Newspapers, radio, television, news services
Chapter Ten - Economy
Labor force and wages, taxation, economy and industry
Chapter Eleven - Demographics
Population of counties and cities, population statistics
Chapter Twelve - Recreation
State parks, national forests, parks, monuments,
recreation areas, wilderness areas, wild and scenic rivers,
natural areas and landmarks, national wildlife areas,
national historic landmarks, hunting and fishing,
Appendix
National Secretaries of State, zip codes and post offices in Idaho
Index



SECRETARY OF STATE DEDICATION

Dear Fellow Idahoans:

Following in the longstanding tradition of dedicating each edition of the Blue Book to an outstanding Idaho citizen, it was easy to decide to whom this Blue Book should be dedicated---Ben Ysursa, the second longest serving Secretary of State since the beginning of Idaho's statehood in 1891. Including the 2014 general election, twenty-five Idahoans have served as Secretary of State, and only Pete Cenarrusa eclipsed Ben's tenure

Ben graduated from Gonzaga University in 1971, earned his law degree at St. Louis University Law School in 1974, and in October 1974 was admitted to the Idaho State Bar. He began his career with the Secretary of State's office as Deputy Secretary of State from 1974-1976. From 1976-2002 he served as Chief Deputy Secretary of State. Ben was elected Secretary of State on November 5, 2002, re-elected in 2006 and again in 2010. In 2013 Ben made the decision to retire from public office.

Under Ben's leadership, the Office maintained its reputation for timely and efficient service as well as continuing to upgrade technological advances to meet the needs of Idahoans including: 1) online application process for business corporations, 2) online campaign disclosure process, 3) online lobbyist registration. Ben also continued to maintain relationships with county clerks and through those relationships was able to initiate election consolidation. In addition, Idahoans now have the ability to register to vote on the day of an election. With funds secured through the grant program affiliated with Help America Vote Act (HAVA), Idaho counties were able to update their voting systems.

Because of his strong family values and a desire to make a difference, Ben assisted in developing the ProtecTeens video and resource kit, which provides parents with information about the danger to children from Internet sexual predators.

Ben will long be remembered for his commitment to preserving fair and honest elections in Idaho, his strong adherence to non-partisanship as Secretary of State, and his 40 years of service to the citizens of Idaho. THANK YOU, BEN.

Sincerely. awerenert L'awerence Denne

Secretary of State

NOTE: With the passing of Pat Herman, previous editor of the Blue Book, we welcome our new editor, Jeff Harvey. We have made some changes to the Book, and we certainly welcome your comments as to the "new" look.



Former Secretary of State Ben Ysursa, with wife Penny, speaks at his retirement reception





PREFACE

The *Idaho Blue Book* is published biennially under the direction of the Secretary of State. This twenty-third edition offers constitutional, historical, and statistical information about Idaho. It also details the structure of Idaho's government and includes biographies of elected officials.

The Blue Book received its name not from the color of its cover but rather by definition of content. Bartlett's Dictionary of Americanisms defines the term Blue Book as "a printed book containing the names of all persons holding office under the Government of the United States. It answers the Red Book of England." Individual states have taken this concept and expanded it to include a wealth of information about state officials and resources as well as statistical and historical profiles.

This office strives for the greatest accuracy possible with this type of publication. However, because of the constant changes in appointments, some information contained within the section on Governor's Appointments is out of date even as this book is being printed.

To make this edition of the *Idaho Blue Book* possible required the assistance of many people throughout local, county, and state government. Their help has been indispensable in my transition to editor. You know who you are, and I thank you for all of the help and support.

My special thanks goes out to a few people: To Pat Herman, whose excellent work as the previous editor created a strong foundation for the *Idaho Blue Book*, and for her excellent organizational skills which made this transition much easier – may she rest in peace; to Ann Beebe of the Governor's office, for answering my numerous questions about boards and commissions; to Jim Mairs for his creative insight; and especially to Brenda Charters, my colleague with the Secretary of State's office, whose thoughtfulness, consideration, and willingness-to-help made this edition of the *Idaho Blue Book* possible.

People who regularly use past editions of this book will notice some changes. They are mostly aesthetic. All of the information you're used to seeing is still where you expect it to be. As with previous editors, I hope that you find the *Idaho Blue Book* to be an interesting and useful resource on the State of Idaho.

Sincerely,

Jeff Harvey Editor

Idaho Profile



Tetonia

Photo Courtesy of Idaho Tourism

Idaho Facts

Name:	Originally suggested for Colorado, the name "Idaho" was used for a steamship which traveled the Columbia River. With the discovery of gold on the Clearwater River in 1860, the diggings began to be called the Idaho mines. "Idaho" is a coined or invented word, and is not a derivation of an Indian phrase "E Dah Hoe (How)" supposedly meaning "gem of the mountains."
Nickname:	The "Gem State"
Motto:	"Esto Perpetua" (Let it be perpetual)
	: 1805, the last of the 50 states to be sighted
Organized as Territory:	March 4, 1863, act signed by President Lincoln
Entered Union:	July 3, 1890, 43rd state to join the Union
Official State Language:	English

Geography

Land Area:	83,557 square miles (13th in area size)
Water Area:	880 square miles
Highest Elevation:	12,662 feet above sea level at the summit of Mt. Borah, Custer
	County in the Lost River Range
Lowest Elevation:	770 feet above sea level at the Snake River at Lewiston
Length:	164/479 miles at shortest/longest point
Width:	45/305 miles at narrowest/widest point
Geographic Center:	settlement of Custer on the Yankee Fork River, Custer County
Number of Lakes:	more than 2,000
Navigable Rivers:	Snake, Coeur d'Alene, St. Joe, St. Maries and Kootenai
Largest Lake:	Lake Pend Oreille, 180 square miles
Temperature Extremes:	highest, 118° at Orofino July 28, 1934; lowest, -60° at Island
	Park Dam, January 18, 1943
2010 Population:	1,567,582 (US Census Bureau)

Official State Holidays

New Year's Day
Martin Luther King, JrHuman Rights Day
Presidents Day
Memorial Day
Independence Day
Labor Day
Columbus Day
Veterans Day
Thanksgiving Day
Christmas

January 1 Third Monday in January Third Monday in February Last Monday in May July 4 First Monday in September Second Monday in October November 11 Fourth Thursday in November December 25

Every day appointed by the President of the United States, or by the governor of this state, for a public fast, thanksgiving, or holiday. Any legal holiday that falls on Saturday, the preceding Friday shall be a holiday and any legal holiday enumerated herein other than Sunday that falls on Sunday, the following Monday shall be a holiday. Section 73-108, *Idaho Code*.

Climate

Idaho's climate is diverse. It is influenced by Pacific weather patterms, which help moderate temperature extremes. Generally, the northern part of the state has greater precipitation than either southwestern or southeastern Idaho. The southern part of the state has warmer summer temperatures than the north and is drier throughout the year. Southeastern Idaho, however, tends to be cooler than the west and drier than the north. Idaho's growing season varies from about 200 days near the city of Lewiston to very brief at high altitudes. Idaho has no hurricanes, and tornadoes are extremely rare. Winds may accompany cold fronts and thunderstorms, but hail damage in the state is very small compared to that which occurs in the central United States. Geographically representative climate examples are:

						July Avg
		Annual Mean	Mean	July Avg	Jan Avg	Afternoon
	Elevation	Precipitation	Snowfall	High Temp	Low Temp	Humidity
Boise	2,840	12.1 in.	21.3 in.	90.2	21.6	22%
Coeur d'Alene	2,158	25.9 in.	52.2 in.	85.4	23.3	34%
Idaho Falls	4,730	10.9 in.	37.5 in.	86.0	10.0	25%
Lewiston	1,440	12.4 in.	19.8 in.	89.0	27.6	34%
Pocatello	4,450	12.1 in.	47.2 in.	88.1	14.4	38%
Twin Falls	3,670	10.4 in.	31.3 in.	85.0	18.6	27%

Source: Idaho At A Glance, Idaho Department of Commerce

Automobile License Plates

The state of Idaho issued its first plates in 1913, with the price determined by the value of the vehicle.

by the value of the vehicle. There were only 2,083 plates issued that year (each vehicle receiving a single plate). Motorcycles were not issued an actual license plate. Instead, the owners simply

painted their registry number, state, and year of manufacture on the rear mud guard. In 1917, motorcyclists received their first actual motorcycle plates. Back then, if a license plate was lost, the motorist could purchase a blank replacement plate that was flat where the numbers would typically be embossed. The owner could then hand paint the license plate number in the flat area. Perhaps that is where Idaho's creative license plate designs first began.

Idaho has a long history of creative plate designs, in fact, it pioneered the concept. In 1928, Idaho became the first state in the nation to feature a graphic on a license plate by proudly displaying an



impressive Idaho potato that filled the entire plate. The 1940 plate commemorated 50

YEARS OF STATEHOOD, and from 1941 to 1946 the words SCENIC IDAHO appeared on Idaho plates. 1947 plates proclaimed the state a VACATION WONDERLAND! The 1948 plate highlighted

our most famous product as WORLD FAMOUS POTATOES. In 1953 and 1956, the slogan was modified to read WORLD FAMOUS POTATO, but was shortened to FAMOUS POTATOES in 1957.

Displaying Idaho's passion for the outdoors, and skiing in particular, the 1947 plate featured a ski jumper. But in 1948 and 1949, the famous potato returned, this time in the form of a decal, complete with a pat of butter. From 1958 through 1968 the plates alternated between a green background with white letters to a white background with green letters. From 1968 through 1990, the standard plate format had a white background with green

lettering. The award-winning 1991 issue (a modification of the optional Centennial plate) really showed the capabilities of modern vinyl graphic technique, featuring a panoramic scene of pine trees and mountains under a blazing red Idaho sky.

The following types of license plates are available in Idaho: Scenic Idaho, Centennial, Radio Amateur, Classic, Motorcycle, Purple Heart, National Guard, U.S. Military Veteran, Old Timer, Street Rod, Medal of Honor, Military Veteran Motorcycle, Pearl Harbor Survivor, Former Prisoner of War, Armed Forces Reserve, Agriculture, Appaloosa, Boy Scouts of America, Capitol Commission, Collegiate, Corvette, Famous Potatoes, Firefighter, Historic Lewiston, Lewis and Clark, Police Officer Memorial, Motorcycle Safety, School Transportation Safety Awareness, Snowmobile, Snowskier, Sawtooth, Timber, Youth, White Water Rafting, Wildlife - Bluebird, Trout and Elk. Source: Idaho Motor Vehicle Division itd.idaho. gov/dmv/

Ada	1A	Butte	10B	Gem	1G	Minidoka	2M
Adams	2A	Camas	1C	Gooding	2G	Nez Perce	Ν
Bannock	1B	Canyon	2C	Idaho	Ι	Oneida	10
Bear Lake	2B	Caribou	3C	Jefferson	1J	Owyhee	20
Benewah	3B	Cassia	4C	Jerome	2J	Payette	1P
Bingham	4B	Clark	5C	Kootenai	К	Power	2P
Blaine	5B	Clearwater	6C	Latah	1L	Shoshone	S
Boise	6B	Custer	7C	Lemhi	2L	Teton	1T
Bonner	7B	Elmore	Е	Lewis	3L	Twin Falls	2T
Bonneville	8B	Franklin	1F	Lincoln	4L	Valley	V
Boundary	9B	Fremont	2F	Madison	1M	Washington	W

Automobile License Prefixes by County

State Song

The music for the Idaho state song, composed by Sallie Hume Douglas, was copyrighted on November 4, 1915, under the title "Garden of Paradise." In 1917, McKinley Helm, a student at the University of Idaho, wrote the verse which became the chorus of the Idaho State song, and Alice Bessee set the words to the music. The song was popular then, and Alice Bessee had no idea of its origin. This song won the annual University prize for that year, and eventually became the University alma mater. Albert J. Tompkins, Director of Music in the Boise Public Schools, wrote a set of verses for the song. In 1931, the 21st Session of the Idaho legislature designated "Here We Have Idaho," previously known at the University of Idaho as "Our Idaho," as the Idaho state song.

HERE WE HAVE IDAHO

Verses by: ALBERT J. TOMPKINS

Chorus by: MCKINLEY HELM

Music by: SALLIE HUME-DOUGLAS

Idaho Profile



You've heard of the wonders our land does possess, It's beautiful valleys and hills; The majestic forests where nature abounds, We love every nook and rill. There's only one state in this great land of ours, Where ideals can be realized; The pioneers made it so for you and me. A legacy we'll always prize.

CHORUS

And here we have Idaho, Winning her way to fame; Silver and gold in the sunlight blaze, And romance lies in her name; Singing, we're singing of you Ah, proudly too, All our lives thru, We'll go singing, singing of you, Singing of Idaho.

5

Idaho State Emblems



State Amphibian

It took five years for fourteen-year-old Ilah Hickman to successfully lobby for the Idaho giant salamander (Dicamptodon aterrimus) to become the official state amphibian, which the legislature adopted as of July 1, 2015. As the name suggests, the Idaho Giant Salamander is the largest salamander found in the state of Idaho, where it lives almost exclusively. Over their lifetime, these salamanders will metamorphose from a larva to a terrestrial adult, or will mature

into an adult but retain the larval form, such as keeping their gills. This is known as paedomorphism. They have robust bodies and heads and can grow to lengths of 33cm (~13 in). Terrestrial forms of the Idaho Giant Salamander have a marbled pattern of dark spots or blotches on a tan or copper ground color. However, larval forms are a solid dark gray color. Idaho Giant Salamanders are generally found in moist coniferous forests. The transformed adults are secretive and seldom found in the open, but can be found in moist areas such as under logs and bark. Adults breed in headwaters and mountain streams, and the larvae may remain in these habitats their whole lives. Description courtesy of Dr. John Cossel and Ilah Hickman Photo courtesy of Dr. John Cossel

State Bird

The **Mountain Bluebird** (*Sialia arctcia*) was adopted as the state bird for Idaho by the legislature in 1931. The Bluebird is 6 to 7 inches long and is a member of the Thrush family. Male Bluebirds are a pale sky blue over most of their body, darker on their back. Females are blue-grey with blue wings and tail, duller than the male. Juvenile birds have blue wings with the tail area duller than the adult male, a white eye ring and spotted underparts. Mountain Bluebirds live in open grasslands and nest in holes in trees, crevices and nesting boxes. They have a zig-zagging flight pattern that easily identifies them. Photo courtesv of: Jack Trueblood



State Dance

The 1989 legislature designated the **square dance** as the American Folk Dance of Idaho. Two of the most commonly cited ancestors to modern square dance are the English Morris dance and the French Quadrille. It is the Quadrille that most point to as the grand-daddy of our modern square dance. One of the earliest records of this type of dance in America is contained in the works of John Playford, a musician and dancing master. His book, "The English Dancing Master - Plaine and Easy Rules for the Dancing of Country Dances, with Tunes to Each Dance" was published in seventeen editions between 1650 and 1728 and contained 918 dances. As



the pioneers moved westward, many of the dances were lost or forgotten, but many were preserved, particularly in the southern Appalachians where the running set established itself as one of the deep taproots of western square dance. The running set even had a caller — America's only unique contribution to the square dance.



State Fish

The **Cutthroat Trout** was designated the state fish by the 1990 legislature. The Cutthroat, along with the Rainbow and Bull Trout, is native to Idaho. The body color varies with the back ranging from steel gray to olive green. The sides may be yellow brown with red or pink along the belly. The Cutthroat name comes from the distinctive red to orange slash on the underside of its lower jaw. The scientific name for Cutthroat Trout,

Oncorhynchus clarki, is in reference to William Clark who first described in detail the Cutthroats of the Columbia River. His partner Meriwether Lewis earlier encountered Cutthroats near the great falls of Montana's Missouri River in July of 1805. Cutthroat species found in Idaho are the Westslope Cutthroat which is found in northern and central Idaho and the Yellowstone Cutthroat which is found in southeastern Idaho. Photo courtesy of: Tom Davenport, Layton UT

State Flag

A silk flag, with a blue field, 5 feet 6 inches fly, 4 feet 4 inches on pike is bordered by gilt fringe 2 ¹/₂ inches wide, with the Great Seal of Idaho in the center. The words "State of Idaho" are embroidered in gold block letters two inches high on a red band below the Great Seal. Adopted by the 1907 legislature.





State Flower

The **Syringa** (*Philadelphus lewisii*) was designated the state flower of Idaho by the legislature in 1931. The species name honors Meriwether Lewis of the Lewis & Clark expedition. Lewis wrote of the plant in his journal. It is a branching shrub growing 3 to 10 feet tall, with clusters of white, fragrant flowers. The blossoms

are similar to the mock orange. It grows in open coniferous forests, at forest edge and in moist draws in drier regions providing good coverage for wildlife. Native Americans used its branches for bows, arrows and cradles.

State Fossil

The 1988 legislature designated the **Hagerman Horse Fossil** as the official state fossil. Originally described as *Plesippus shoshonensis*, subsequent research found that the Hagerman horse is the same as a previously described species and it is now known as *Equus simplicidens*, making it the earliest-known representative of the modern horse genus *Equus*. It is now believed to be more closely related to



the living Grevy's Zebra in Africa than to horses. A rich fossil bed 3.5 million years old, which has yielded over 130 complete horse skeletons, was discovered in the 1920s near Hagerman and is said to be the best known Pleistocene-epoch fossil site in the world. Photo courtesy of: Hagerman Fossil Beds National Monument



State Fruit

Several **huckleberry** species are native to Idaho, all belonging to genus *Vaccinium* section *Myrtillus*. The most common and popular is the black or thin-leaved huckleberry (*Vaccinium membranaceum*). Plants grow slowly, taking up to 15 years to reach full maturity. Black huckleberries produce single plump, dark purple berries in the axils of leaves on new shoots. They depend on an insulating cover of snow for survival during

winter and have not been successfully grown commercially. Black huckleberries grow at elevations between 2,000 and 11,000 feet with many productive colonies between 4,000 and 6,000 feet. Black huckleberries usually grow from 1 to 6 feet tall and produce berries up to 1/2 inch in diameter. Huckleberries are a favorite food of bears. Photo courtesy of: Danny L. Barney, Ph.D., University of Idaho

State Gem

Adopted by the 1967 legislature, the **Idaho Star Garnet** is known worldwide by collectors. Garnets are complex silicates, related to Quartz, and found almost exclusively in Idaho in Latah and Benewah counties. Star Garnets are a natural stone, not synthetically produced. Star Garnets are more rare than either Star Rubies or Star Sapphires. Normally the star in the Idaho Garnet has four rays, but occasionally one has



six rays as in a Sapphire. The color is usually dark purple or plum and the star seems to glide or float across the dark surface. The star is caused by intrusions of the mineral rutile. Photo courtesy of Stewart's Gem Shop, Boise



State Horse

Historians believe the Nez Perce and Palouse tribes of Washington, Oregon and Idaho were the first tribes to breed horses for specific traits - intelligence, speed and endurance. White settlers call these horses "Palouse horses." Over time they came to be referred to as "a Palousey" and the "Appalousey." During the Nez Perce War of 1877, **Appaloosa** horses helped the non-treaty Nez Perce, under the guidance of Chief Joseph, elude the U.S. Calvary for several months. The coloring of the

Appaloosa coat is distinct in every individual horse and ranges from white blanketed hips to a full leopard. Adopted by the 1975 legislature. Photo courtesy of: Don Shugast & The Appaloosa Horse Club

State Insect

The **Monarch Butterfly** (*Danaus plexippus*) was adopted as the state insect by the state legislature in 1992. Early settlers to North America from Europe, particularly those from Holland and England, named the butterfly "Monarch," after King William, Prince of Orange, stateholder of Holland and later named King of England. The monarchs' color suggested the name. The



Monarch Butterfly is a great migrator, traveling many miles during its lifetime, which can be from a few weeks up to a year. Monarchs range in mass from .25 to .75 grams (a dime has a mass of 2.3 grams). Males are usually larger than females. Female Monarchs lay eggs on the underside of milkweed plants. The larvae then feed on the plants. Monarchs go through a complete metamorphosis in 3 to 6 weeks. Photo courtesy of: Faye Sutherland, Boise



State Raptor

The **Peregrine Falcon** (*Falco peregrinus*) was adopted as the state raptor for Idaho by the legislature in 2004. The scientific name comes from the Latin words falco, meaning hook-shaped (falcate) and may refer to the beak or claws, and peregrinus, meaning to wander. Peregrines have also been called Duck Hawk, Greatfooted Hawk, and Wandering Falcon. The Peregrine Falcon has a body length of 15 - 20 inches, a 3 1/2 foot wingspan, and weighs 1 1/4 - 2 3/4 pounds. The Peregrine Falcon has one of the most global distributions of any bird of prey. This falcon is found on every continent except Antarctica, and lives in a wide variety of habitats

from tropics, deserts, and maritime to the tundra, and from sea level to 12,000 feet. Peregrines are highly migratory in the northern part of their range. Boise is home to the World Center for Birds of Prey, The Peregrine Fund's world headquarters. Visit them on the web at www.peregrinefund.org/world.html or visit in person at the Velma Morrison Interpretive Center.

Photo/description courtesy of: The Peregrine Fund

State Tree

The **Western White Pine** (*Pinus Monticola pinaceae*), our state tree, is probably most notable since the largest remaining volume of this timber in the United States grows in the northern part of Idaho. White Pine has many fine qualities such as straight grain and soft even texture. Idaho's state tree grows to 175 feet with a trunk diameter from 5 to 8 feet. The largest western white pine in the world stands 219 ft. high near Elk River, Idaho. Adopted by



the 1935 legislature. According to the legislative bill, it was promoted by "members of Ellen Wright Camp, Franklin County Chapter, Daughters of Pioneers." Photo courtesy of: Idaho Forest Products Commission



State Vegetable

Idaho's unique environment provides nearly perfect growing conditions for **potato**es. The soil, water, clean air and climate in Idaho contribute to those consistently high-quality potatoes that have made Idaho famous for so many years. Idaho's rich volcanic soil is ideally suited for potatoes. Warm, sunny days, cool nights and water from melting snow in nearby mountains make the perfect combination for growing the world's best potatoes.

Photo/description courtesy: Idaho Potato Commission

History of the Great Seal of the State

Seal for Idaho Territory 1863

No official record remains of the adoption of the first Great Seal of Idaho when it became a territory in 1863. The design is attributed to Silas D. Cochran, a clerk in the office of the Secretary of State.





Idaho's Final Seal Before Statehood 1890

Dissatisfaction with the official seal caused Governor Caleb Lyon to present a seal of his own design which was accepted by the Idaho Territorial Legislature on January 11, 1866. This, too, was controversial and was redrawn several times. Nevertheless, it was used until Idaho became a state in 1890.

State Seal Now in Use

In 1957, the thirty-fourth session of the Idaho legislature authorized the updating and improvement of the Great Seal in order to more clearly define Idaho's main industries, mining, agriculture and forestry as well as highlight the state's natural beauty. Paul B. Evans and the Caxton Printers, Ltd. were commissioned to revise the seal. This painting by Paul B. Evans officially replaced the original design by Emma Edwards Green



and is designated as the "Official Copy." The official Great Seal of the State of Idaho can be seen in the office of the Secretary of State.

Only Great Seal Designed by a Woman

Idaho became a state on July 3, 1890 and that same summer a talented young woman came to the state capitol at Boise to visit relatives. Emma Sarah Etine Edwards (later she married mining man James G.

Green) was the daughter of John C. Edwards, a former Governor of Missouri (1844-48) who had emigrated to Stockton, California where he acquired large land holdings, a beautiful French Creole wife, Emma Catherine Richards, and became Mayor of Stockton, in about that order. Emma, eldest of a family of eight, was exceptionally well educated

for a woman of that period and when she dropped into Boise, it was on her way home from a year spent at art school in New York.

However, what was to be a very short

visit turned into a lifelong stay, for she fell in love with the charming city and its people and opened art classes where the young pioneers of the community learned to paint. Shortly after her classes started,

she was invited to enter a design for the Great Seal of the State of Idaho.

Acting on Concurrent Resolution No. 1, adopted by the First Legislature of the newest state in the union, a committee was appointed from that body and instructed to offer a prize of one hundred dollars for the best design submitted. Artists from all over the

country entered the competition, but the unanimous winner was young Emma Edwards, who became the first and only woman to design the Great Seal of a State. She was handed the honorarium by Governor Norman B. Willey on March 5, 1891. The state flag also carries the seal centered on a deep blue background.

Emma Edwards Green had no children of her own, but assisted in rearing a nephew, Darell B. Edwards, a distinguished Oakland attorney. Ralph Edwards of "This is Your Life," also a nephew, shows a valid artistic strain flourished in the Edwards family. Mrs. Green died in Boise January 6, 1942. She was buried beside her husband in Oakland, California.

The Idaho State Seal

By Emma Edwards Green

Before designing the seal, I was careful to make a thorough study of the resources and future possibilities of the State. I invited the advice and counsel of every member of the Legislature and other citizens qualified to help in creating a Seal of State that really represented Idaho at that time. Idaho had been admitted into

the Union on July 3rd, 1890. The first state Legislature met in Boise on December 8, 1890, and on March 14th, 1891, adopted my design for the Great Seal of the State of Idaho.

The question of Woman Suffrage was being agitated somewhat, and as leading men and politicians agreed that Idaho would eventually give women the

right to vote, and as mining was the chief industry, and the mining man the largest financial factor of the state at that time. I made the figure of the man the most prominent in the design, while that of the woman, signifying justice, as noted by the scales; liberty, as denoted by the liberty cap on the end of the spear, and equality with man as denoted by her position at his side, also signifies freedom. The pick and shovel held by the miner, and the ledge of rock beside which he stands, as well as the pieces of ore scattered about his feet, all indicate the chief occupation of the State. The stamp mill in the distance, which you can see by using a magnifying glass, is also typical of the mining interest of Idaho. The shield between the man and woman is emblematic of the protection they unite in giving the state. The large fir or pine tree in the foreground in the shield refers to Idaho's immense timber interests. The husbandman plowing on the left side of the shield, together with the sheaf of grain beneath the shield, are emblematic of Idaho's agricultural resources, while the cornucopias, or horns of plenty, refer to the horticultural. Idaho has a game law, which protects the elk and moose. The elk's head, therefore, rises above the

shield. The state flower, the wild Syringa or Mock Orange, grows at the woman's feet, while the ripened wheat grows as high as her shoulder. The star signifies a new light in the galaxy of states. The river depicted in the shield is our mighty Snake or Shoshone River, a stream of great majesty.

In regard to the coloring of the emblems used in the making

of the Great Seal of the State of Idaho, my principal desire was to use such colors as would typify pure Americanism and the history of the State. As Idaho was a virgin state, I robed my goddess in white and made the liberty cap on the end of the spear the same color. In representing the miner, I gave him the garb of the period suggested by such mining authorities as former United States Senator George Shoup, of Idaho, former Governor Norman B. Willey of Idaho, former Governor James H. Hawley of Idaho, and other mining men and early residents of the state who knew intimately the usual garb of the miner. Almost unanimously they said, "Do not put the miner in a red shirt." "Make the shirt a gravish brown," said Captain J.J. Wells, chairman of the Seal Committee. The "Light of the Mountains" is typified by the rosy glow which precedes the sunrise.



Creation of the Territory of Idaho

Prior to 1868 the region destined to become Idaho passed through several territorial reorganizations. For five years (from August 14, 1848 to March 2, 1853) it was included in Oregon Territory. Then it was divided between Washington Territory and Oregon Territory until February 14, 1859. Oregon then became a state, and the entire Idaho area was attached to Washington. At that time, the land that became Idaho was expected to remain unsettled for another 50 years or so. That would have been some time into the twentieth century. Then an unexpected Idaho gold rush, a year after Oregon's admission to the Union, changed the whole situation. Miners came by the thousands, and within two years the Idaho mines (as the country was known in 1862) had gained a population a lot greater than the older settlements of Washington.

When gold was discovered at Pierce, September 30, 1860, the eastern part of Washington Territory (which included all of what is now Idaho) was undeveloped politically. The Idaho portion made up part of Spokane County, which no one had yet bothered to organize. Anticipating the Clearwater gold rush, the Washington legislature established Shoshone County, which included all the country south and east of Lewiston. In the territorial election of July 8, 1861, Shoshone County cast the largest vote in Washington, and in 1862 the Salmon River gold rush made Florence by far the biggest community in the territory. Older, more stable settlements such as Olympia and Seattle just did not compare with Florence that season. Mineral discoveries in Boise Basin, August 2, 1862, set off an even bigger gold rush to a region decidedly farther from the original settlements of western Washington. Something had to be done to provide better government for the new mining regions. Four different plans were advanced. Each was designed to fit the ambitions of one of four different communities in Washington: Olympia, Vancouver, Walla Walla, and Lewiston.

Lewiston wanted a new territory that would take in Washington east of the big bend of the Columbia River. If such a territory were to be established, Lewiston would have been a natural choice for capital. An editorial in Lewiston's pioneer newspaper, the Golden Age, expressed extreme dissatisfaction with Washington's government as administered from Olympia in the fall of 1862:

"Of what use to us is a capitol of Washington Territory located at Olympia on the forty-ninth parallel. During four months of last year no communication could be had with the place at all. Its distance is between seven and eight hundred miles, interspersed with huge forests, roaring rivers, and rocky bound shores of ice, with impassable barriers of snow. One of the editors of the Washington Statesman was elected to the Legislature by the voters of Walla, and before he left to perform those legislative duties for his constituents, he made his will, settled all of his worldly accounts, and bid his friends adieu until next summer, and perhaps forever."

Olympia actually was not quite as far north, or quite as far away, as the Golden Age made out. But many people in Lewiston strongly supported the plan for making a new territory, and a citizens' meeting there firmly endorsed the project, December 28, 1862. Walla dissented. Division of Washington Territory would leave Olympia capital of the western part, and make Lewiston capital of the new mining territory that would be established. Walla preferred to keep Washington territory intact. As a compromise, after the Boise gold rush got underway, Walla was willing to return to Washington's original boundaries which included the country later to become North Idaho and western Montana. Rapid growth of the mining population was expected to lead to Washington's admission as a state in another year or two, and Walla fully expected to be state capital.

Most of the Idaho miners-at least the ones that voted in the 1862 election-had favored candidates who endorsed Walla Walla's preference. The Washington legislature chosen that year opposed the plan to set up a new mining territory of Idaho, and Walla expected to become capital of Washington just as soon as reapportionment of the legislature could give control of the territory to the mining counties, which clearly had the majority of the population. West of the Cascades, Vancouver preferred an arrangement which would have kept enough of eastern Washington to advance Vancouver's claim to be territorial capital. Lack of a wagon road across the Cascades forced traffic from Puget Sound to come through Vancouver to reach eastern Washington. Thus Vancouver aspired to become territorial capital as a compromise location between the two sections.

On Puget Sound, Olympia wished to retain its status as capital. In order to prevent the mining counties from gaining a legislative majority and from taking the capital to Walla, Olympia decided that the mining region would have to be set aside as a separate territory. At the same time, Olympia wished to keep the slower growing farming areas of eastern Washington. That way state admission would not be delayed too long, and Washington would be no smaller than was absolutely necessary to preserve Olympia's power.

Olympia won the fight. A new mining territory of Idaho emerged from eastern Washington, with Lewiston on its western boundary. In this boundary settlement, Olympia and Puget Sound had enough strength to hold down Vancouver and Walla once the mining counties were taken out of Washington. A. G. Henry, an Olympia agent and Washington surveyor general, recommended the line which congress adopted and which continues to separate Idaho and Washington to this day. Of the four alternate boundary and capital city arrangements, Olympia's prevailed only after a hard battle.

Those who worked in Olympia's interest-to keep the eastern agricultural lands in Washington, but to put the new mines in Idaho-had plenty of strength in the United States Senate but faced a hard time in the House of Representatives. The chairman of the House committee preferred to restore Washington's original 1853 boundaries, and to establish a new mining territory of Montana for the Boise region and for the upper Missouri mines which now are in Montana but then were in Dakota. This proposal passed the House, February 12, 1863. Yet it looked entirely too risky to the Olympia forces, and the last night of the session, they got Congress to amend the boundaries to include all the Idaho mines that Olympia wished to exclude from Washington. Olympia's agents quietly had built up enough strength in the House that they were able to gain concurrence in the senate amendments which changed the boundary and restored the name "Idaho" to the new mining territory.

The last morning of the session— March 4, 1863—President Abraham Lincoln approved the proposal, and Idaho became a territory of the United States. Exceeding Texas substantially in size, Idaho originally included all of present Montana, along with practically all of Wyoming as well. That arrangement was a mistake. A large mountain block divided the population of the new territory of Idaho into three distinct sections. Each of them was relatively inaccessible from the others, and in 1864, Congress decided to set up a new territory of Montana, taking the northeastern part of Idaho for the purpose.

That got rid of one of the three disconnected sections, but left the other two in Idaho, still separated by a difficult mountain barrier. The remainder of the original eastern Idaho was returned temporarily to Dakota when Montana was established, May 26, 1864. Finally, when construction of the Union Pacific railroad made possible the creation of Wyoming, July 25, 1868, Idaho received its present boundaries. By that time, the territory of Idaho had been in operation for a number of years, and the foundations for a new commonwealth had been laid. When Idaho became a state, July 3, 1890, the 1868 boundaries became permanent. *Number 264 March 1969*

The Lewis and Clark Trail Across Idaho

series contact:

Public Archives

(208) 334-2620

Boise ID 83712

Lewis and Clark led an expedition from St. Louis in 1804 to explore the headwaters of the Missouri, which through the Louisiana Purchase had just become part of the United States. Their purpose was to take boats as far as they could up the Missouri, and then to cross the Continental Divide to the Columbia. At that time, no white man had seen Idaho, which was in the unexplored southern Columbia interior that belonged to no one. (Or at least if anyone had seen Idaho, he did not bother to say much about it.) So, when four members of the expedition, including Meriwether Lewis, ascended the Continental Divide, August 12, 1805, and reached the region later known as Idaho. the story of the white man in Idaho began.

Lewis and Clark had expected to pack their gear across the divide between navigable waters of the Missouri and of the Columbia with little difficulty. In this they were disappointed. The mountains of Idaho turned out to be the major obstacle in their entire journey, and they were fortunate indeed to get through before early winter snow blocked their passage.

Not long after he crossed into Idaho, Lewis succeeded in making contact with the Lemhi Shoshoni, who agreed to come with their horses to move the expedition's supplies across to Salmon River. When Lewis' detachment and the Shoshoni band got back to the main expedition, they discovered that Sacajawea, their Shoshoni interpreter who had been captured in 1800 by other Indians and taken east, was a member of that same Lemhi band, which now was led by her brother. While Lewis and the main expedition were hauling their equipment over the Continental Divide, Clark and a few men went ahead to see if the expedition could expect to build boats and float down the Salmon. He did not have to go too far into the canyon to tell that it was far rougher than any country he had ever seen-and the Indians assured him that he had seen nothing yet in the way of rugged canyons. So Lewis and Clark had to trade for Shoshoni horses and to go north 160 miles to the Lolo Trail over a route that an elderly Shoshoni guide led them. Then, when they reached Lolo Pass on September 13, 1805, they found that they had made a great unnecessary detour to the south in searching out the headwaters of the Missouri. But, at last they were on their way to the Columbia.

For more information about this reference

Idaho State Historical Society

2205 Old Penitentiary Road

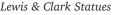
Early winter snow made the trip over the Lolo Trail a hard one. And lack of game reduced them to eating horses for subsistence part of the time. Eventually, though, Clark's advance party reached a Nez Perce village on Weippe prairie, September 20, and obtained three horse loads of salmon and roots to send back to the main expedition. Then, upon reaching the forks of the Clearwater below Orofino, the party made dugout canoes and floated down to Snake River, the Columbia, and finally to the Pacific before winter set in.

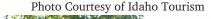
Returning across the Lolo Trail in the spring of 1806 proved to be difficult. After recovering the horses which they had left in care of the Nez Perce Indians for the winter, the impatient explorers had to camp for a month or more near Kamiah waiting for the snow to melt on the upper trail, and then they started off too soon. Finally, with essential help from Nez Perce guides, they managed to complete their eastbound trip across north Idaho. Although they reported that they had been able to get from the head of navigation on the Missouri to the head of navigation on the Columbia, and that a road could be built to connect the two, they had not found a very practical early route across Idaho—at least in comparison with other routes that soon were discovered. But they had established friendly contact with the Indians of north and south Idaho, and had prepared the way for the fur trade which was to bring white explorers to all parts of Idaho.

REFERENCES FOR ADDITIONAL READING:

Thwaites, Reuben Gold, editor <u>Original</u> Journals of the Lewis and Clark Expedition, 1804-1806 (New York: Dodd, Mead, & Company, 1904), 7 volumes.

- De Voto, Bernard Augustin, editor, <u>The</u> Journals of Lewis and Clark (Boston: Houghton Mifflin, 1953), 504 pages. A condensation of the <u>Original Journals</u>.
- Fisher, Vardis, <u>Tale of Valor</u> (Garden City, New York: Doubleday & Company, 1958), 456 pages.
- Gass, Patrick, <u>Gass's Journal of the Lewis</u> <u>and Clark Expedition</u> (Chicago: A. C. McClurg & Co., 1904), 298 pages.
- Source: *Reference Series #49* Idaho State Historical Society







Origins of Sacajawea's Name

Sacajawea is an English word of Hidatsa language derivation. A great deal of confusion has arisen concerning its origin. No really satisfactory explanation

has been substantiated, largely because Lewis and Clark did not offer more than a vague suggestion, referring to her once as a bird woman whatever that was. For that matter, they generally did not comment upon linguistic origins of other names of members of their expedition either, and no one would have expected them to. They lived in an era when standard spelling of English words was



beginning to come into fashion, but their journals (which they did not prepare for scholarly publication) contain considerable variety, including different forms for Sacajawea's name. When a published account of their expedition appeared in 1814, Sacajawea was adopted. This became her English name, although Sacajawea never became aware of that. She did not survive a stay at Fort Manuel in 1812, so she had no opportunity to see that publication. What name she used in 1812 went unrecorded, but it most likely was not Sacajawea anyway.

Whether Sacajawea had any idea at any time that she was referred to by an Hidatsa term for some variety of bird also is unclear and certainly is undocumented. Several problems account for this situation. Shoshoni and Hidatsa personal name practices differ so much from English and French systems that such a problem could not have been explained to her in 1805 or 1806 even if anyone had wanted to. Sacajawea did not speak English or French then, and had to converse with her husband, Toussaint Charbonneau, in Hidatsa which for her was a foreign language that she may have resented anyway. But Lewis and Clark obtained her identification as something like Sacajawea from an

> Hidatsa source, in this case sa kaa ka wiiya (a highly simplified transcription provided by Norman Bowers, a thoroughly competent Hidatsa linguist), which still can be recognized as their term for some kind of bird. Lewis and Clark learned of this designation through their Hidatsa interpreter Sacajawea's French husband, Toussaint Charbonneau. She may or may not have responded to such

a name, but transcripts of ordinary conversation to determine that issue are unavailable. Since she could not communicate with expedition members anyway, except through non verbal means, she would have had a hard time identifying her name in alien conversation that she did not understand. Sacajawea is not a Shoshoni word, and French and English people would have had no way of discerning any Shoshoni name that she might have used even if they had wanted to.

Charbonneau's source for his wife's name cannot be ascertained. Several options are possible. Sacajawea most likely would have had more than one childhood Shoshoni name, and various bird (as well as animal) names often were used for young Shoshoni children. (She could have suggested a bird name to Charbonneau, which she would have had to have done in Hidatsa, because Charbonneau did not know Shoshoni. But no evidence supports this kind of explanation. It is only a conceivable, but undocumented, possibility.) Or her Hidatsa captors might

Sacajawea Statue - Photo Courtesy of Idaho Tourism

have employed a crow, hawk, robin, eagle, or similar designation for her. This alternative certainly is credible, but also is undocumented. Charbonneau at least used an Hidatsa form that, he told Lewis and Clark, referred to Bird Woman. Another possibility, about equally plausible, is that Charbonneau named her Bird Woman. That would not have conformed to Shoshoni tradition better than any other explanation, but Charbonneau presumably had not studied Shoshoni tradition. Shoshoni women generally took a new name when they married. and Charbonneau or Sacajawea may have arranged that upon her assignment to Charbonneau. Neither one would have had much incentive to retain a name her Hidatsa captors used, and Sacajawea, in particular might have objected to an alien name. An additional variation is that Sacajawea may have selected some variety of bird without consulting Charbonneau or anvone else. She would have had to tell Charbonneau that in Hidatsa if she did so, but that cannot be verified either. She had at least one or more Hidatsa names, but whether her Hidatsa captors ever called her Sa kaa kaa Wiiva cannot be established. Sacajawea and her Shoshoni people had

no term for birds that French and English explorers referred to generically, and such a European language name would be total nonsense in their conception.

A variety of legends, mostly twentieth century, grew up concerning Sacajawea, and some of these dealt with her name. But irresponsible twentieth century attempts to tamper with a long established standard English spelling of Sacajawea's name have lacked linguistic merit, although they continue to distort many accounts of her career. If Sacajawea had been an Hidatsa rather than a Shoshoni woman, efforts to replace her English name of 1814 with a more accurate Hidatsa form of 1804 might have been more plausible. Unlike large numbers of her people, Sacajawea preferred to settle down in an Anglo French society after 1806, and certainly wanted to have nothing more to do with her Hidatsa captors. Inflicting a more authentic Hidatsa name upon her scarcely can be defended as an appropriate activity for twentieth century Lewis and Clark historians.

Written by Dr. Merle Wells Source: Reference Series #910 Idaho State Historical Society Photo courtesy of Idaho Tourism

Lewis and Clark Timeline

January 18, 1803	President Thomas Jefferson requested funds for expedition
February 28, 1803	Congress appropriates \$2,500 for expedition
June 19, 1803	Lewis makes offer to Clark to join the expedition
Summer of 1803	Lewis presides over preparations for expedition
August 31, 1803	Lewis and eleven member crew depart down the Ohio River
October 15, 1803	Lewis joins Clark in Kentucky
December 1803	Winter quarters set at Camp Wood, Illinois
May 10, 1804	Expedition leaves St. Charles, Missouri, the westernmost United
	States village
August 20, 1804	Sergeant Floyd dies, the only member of expedition to die during
	the trip
November 2, 1804	Set winter camp among the Mandans and Hidatsas at Fort
	Mandan
February 11, 1805	Sacagawea gives birth to Jean Baptiste Charboneau
April 7, 1805	33 members of expedition head west; remainder take keelboat
	to St. Louis
August 12, 1805	Lewis crosses Lemhi Pass into present-day Idaho

August 13, 1805	Encounter 3 Shoshoni women and 1 unfurled flag outside of United States
August 17, 1805 August 19, 1805 September 4, 1805 September 13, 1805	Sacagawea recognizes her brother, Chief Cameahwait Clark conducts reconnaissance of Salmon River
	Clark and advance party enter the Weippe Prairie and meet the Nez Perce
	Start building canoes near present day Orofino
October 10, 1805	Canoes reach Snake River and leave Idaho
November 7, 1805	Expedition reaches Pacific Ocean, "We are in view of the Ocean"
	Expedition votes on location of winter camp, select south side
December 7, 1805	Fort Clatsop site selected
December 23, 1805	Expedition members move into Fort Clatsop in what is now Oregon
March 23, 1806	Expedition leaves Fort Clatsop and begins return journey
May 5, 1806	The Corps of Discovery reenter Idaho and camp near mouth of Potlatch River
May 14, 1806	Party makes camp at "Camp Chopunish" along the Clearwater
	River near present day Kamiah
May 27, 1806	Sergeant Ordway and three men head for Indian fishing grounds on Snake River
June 2, 1806	Ordway party returns from Snake River and the Camas Prairie
June 9, 1806	Party departs for the Lolo Trail
June 17, 1806	Expedition finds deep snow and conducts their only retreat
June 24, 1806	Expedition departs Weippe area in the second attempt to cross the trail
June 28, 1806	Expedition reaches Lolo Pass and leaves Idaho
July 3, 1806	Party splits in two; Lewis heads east along the Blackfoot River; Clark heads south
July 26, 1806	Lewis' group kill two Blackfeet attempting to steal horses; only
	hostile deaths on the trip
	The two groups rejoin in present day North Dakota
	The expedition returns to St. Louis.
1807	Sargeant Patrick Gass' journal published. Meriwether Lewis
	appointed Governor of Upper Louisiana
October 9, 1809	Meriwether Lewis dies at age 35 in Tennessee
	Sacagawea dies at Fort Manuel, age about 25 (c.1788-1812)
1822	William Clark appointed Superintendent of Indian Affairs by
1000	President Monroe
1838 May 16, 1966	William Clark dies at age 68 in St. Louis, Missouri
May 16, 1866	Jean Baptiste "Pomp" Charboneau dies in Danner, Oregon
April 2, 1870	Last living member of the expedition, Patrick Gass, dies at age 99

For Additional Information on the Lewis and Clark Expedition: www.lewisandclark.org www.visitnorthcentralidaho.org/ lewis-clark.org/ www.idahohistory.net

Idaho State Capitol

Boise, in the southwestern Idaho area known as the Treasure Valley, became the territorial capital in 1865 and the state capital when Idaho was admitted to statehood in 1890.

Territorial Capitol

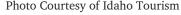
Boise was not Idaho's first capital city. In March 1863, when President Abraham Lincoln signed the law that created Idaho Territory, he left the task of choosing a temporary capital to William Wallace, a personal friend he appointed to serve as first Territorial Governor. Wallace chose Lewiston, then a booming supply point for the mines of north Idaho. The new legislature would select the capital's permanent location. By 1864, gold discoveries in the Boise Basin had shifted the population south, and

Idaho's Second Capitol Building

By 1905, the Capitol building's lack of amenities and limited space prompted the state legislature to fund construction of a new Capitol. Construction began in 1905 and was completed in two phases. Phase one, which included construction of the central section and dome, was completed in 1912. The new Capitol and its surrounding grounds occupied two blocks and were originally located between two early Boise landmarks—the Territorial Capitol and Central School. following a heated debate, the second Territorial Legislature chose Boise as the permanent capital. For the next twenty years, government proceedings took place at various locations throughout the city. In 1885, the thirteenth Territorial Legislature approved construction of a centralized government building. Erected between Jefferson and State and Sixth and Seventh streets, the building was designed by noted architect Elijah E. Myers, a prolific designer of American capitol buildings

Both buildings were demolished during phase two (1919–1921) to make way for the addition of the east and west wings. Remodeling projects during the 1950s and 1970s accommodated a growing state government, but crowding, failing mechanical systems, and decades of hard use eventually left their mark on the aging building. The state of Idaho recognized the need to save the historic Capitol by restoring it and maintaining the building as a working seat of government.

Capitol Rotunda







Idaho State Capitol

Creating a Vision for the People—The Architects

For the 1905 Capitol building design, the Capitol Commission held an open competition and selected Tourtellotte & Company, a well-known Boise firm. John E. Tourtellotte, a Connecticut native, began his career in Massachusetts before heading west in 1889. Less than a year later he arrived in Boise and began working as a contract architect. Tourtellotte's partner, Charles Hummel, was originally from Germany, where he received his architectural training. He worked in Switzerland before immigrating to the United States in 1885, eventually arriving in Idaho in 1895, and becoming Tourtellotte's partner in 1903. The successful partnership continued for many years, even after Tourtellotte relocated to Portland, Oregon. Following the deaths of both Tourtellotte and Hummel in 1939, the firm continued as Hummel Architects.

Tourtellotte was inspired to create a building that emphasized natural light and used it as a decorative element. He used light shafts, skylights, and reflective marble surfaces to capture natural sunlight and direct it to the interior space. For Tourtellotte, light was a metaphor for an enlightened and moral state government. The original design created an architecturally pleasing building that incorporated the materials and technologies of the day into a working Capitol.



Capitol West Side

Photo Courtesy of Taner Oz — TanerOz.com

Building and Architectural Details

Large "marble" columns support the rotunda. They are not solid marble but have a finished surface composed of scagliola—a mixture of gypsum, glue, marble dust, and granite dyed to look like marble. Scagliola originated in Italy during the sixteenth century and grew in popularity because polished marble, though popular, was expensive and heavy. In addition to scagliola, true marble is also used extensively throughout the building. White marble with green veining, called American Pavonazzo, can be seen on the columns of the central portion of the building. Brocadillo marble, a greenishwhite marble with green veining, was used for the wainscoting and upper wall panels of the staircases. The floors throughout the building are comprised of four different marbles from four different quarries and locations. The gray patterned marble is from Alaska, the red stone from Georgia, the green stone from Vermont, and the black stone from Italy.

Classical architectural elements include Doric, Corinthian, and Ionic columns. Corinthian columns have decorative acanthus leaves at the top. Doric and Ionic columns are less ornate.

Garden Level & Atrium Wings

In the original design, the central rotunda area of the garden level was a dark and often damp basement. The building restoration has transformed the area into the central welcoming place for visitors, with an interpretive exhibit, gift shop, and visitor information desk.

Great Seal of the State of Idaho

The Great Seal of the State of Idaho is inlaid on the floor of the central rotunda. The Latin motto *Esto perpetua* means "May it endure forever." The miner represents the chief industry at the time the seal was created, while the woman holding scales represents justice, freedom, and equality.

Atrium Wings

From the central rotunda area, the underground atrium wings run east and west the distance of a full city block. These wings were constructed to provide additional space for legislative committee hearing rooms, where the public can participate directly in the legislative process. The wings preserve the integrity of the building's architecture and improve the functionality of the building. Glass skylights run the length of the central corridors and offer a view of the Capitol dome. These skylights-specially engineered and designed for this project-are consistent with the vision of the original architects and provide a seamless bond between the old and new. The skylights are made of fritted glass-a clear safety glass fired with a pattern of dots for the purpose of shading and lowering solar gain-making artificial light unnecessary in some corridors during the summer and some sunny winter days. Senate hearing rooms and offices are located in the west wing, and House hearing rooms and offices are in the east wing. A large 240-seat auditorium, shared by the Senate and House, is also located in the west wing. The west wing contains the original basement vault doors. These vaults were once used for record storage. All of the original vault doors remain in the building.

First Floor

The Rotunda

The rotunda rises to an opening at the top of the inner dome called the oculus, or eye of the dome. You can see thirteen large stars, which represent the thirteen original colonies, and forty-three smaller stars, representing Idaho's admission as the forty-third state in the Union.

The dome is actually two domes: an inner dome constructed of wood and plaster and an outer dome constructed of steel and concrete and roofed with terracotta tiles.

The center of the rotunda is ringed by eight massive steel columns clad in scagliola. These sixty-foot-high columns support the dome and surround the gray, black, and red compass rose medallion on the floor.

The Treasurer's Office

On the east side of the first floor is the Treasurer's office. Inside, an original vault contains a large manganese steel safe made in 1905 and still used today.

The Manganese Steel Safe Company was founded in the late 1890s as Hibbard, Rodman and Ely Company. At a plant in New Jersey, the company specialized in the manufacture of safes made of manganese steel, including a model called the "cannonball." The Hibbard, Rodman and Ely Company was so successful with sales of manganese steel safes that it changed its name to reflect the company's success. The round, double-locked, tightly sealed cannonball safe is still considered one of the most secure models.

Legislative Services

The Legislative Services Office (LSO), the nonpartisan support staff for the Legislature, also occupies the first floor. The LSO conducts bill research, drafts legislation, provides budget analysis, financial compliance audits, and technology support for the Idaho Legislature.

An interesting feature of this floor is the elevator located outside the Legislative Reference Library. This private elevator transported judges to the Idaho Supreme Court Chamber, originally located on the third floor.

Second Floor

Executive Branch

The Governor's suite, which includes a ceremonial office and working office for the Governor and offices for support staff, is located in the west wing. The governor's desk in the ceremonial office has been used by Idaho governors since 1919. Official portraits of the current governor and first lady grace the walls of the office. In 1911, the Legislature commissioned artist Herbert Collins to paint portraits of Idaho's territorial and state governors. The original twenty portraits, plus portraits of all governors who have served since 1911, are hung along the walls adjacent to the governor's suite.

The second floor also houses offices for the Attorney General on the north side of the building and the Lieutenant Governor and Secretary of State in the east wing. The official copy of the Great Seal of the State of Idaho is kept in the reception area of the Secretary of State's office.

In 1957 the Legislature commissioned Caldwell artist Paul B. Evans to update the state seal. Evans colorized and "streamlined" the seal. He added a border, sharpened some of the details, modified the female figure and modernized the miner's clothing. His revision of the 1891 design is the official seal used today.

The original furnishings for the offices, supplied by Wollaeger Manufacturing Company, were constructed of Spanish mahogany. Offices had both flat and roll-top desks made with brass bases on the legs and chairs finished to match the desks. Some five hundred pieces of original furniture remain in the building. For the 2009 restoration, furniture throughout the Capitol has been replicated or reproduced in the same style as the original.

Third Floor

In the 1950s, the space above the stairs was enclosed, but during restoration the area was opened up as originally designed, to provide more natural light. Newly crafted marble balustrades were based on original designs. Drop ceilings, installed in the 1950s to hide cabling, have also been removed, re-creating the original ceiling and showcasing the decorative plaster.

The light shafts visible in the hallways originally helped cool the building, but by the 1970s they had lost their original function and served as pathways for electrical wiring. The original light shafts have been retrofitted to hide the new heating system and conduits. New wiring is hidden by backlit false walls that mimic the look of the original shafts.

House and Senate Chambers

The Idaho Legislature is a citizen legislature that meets annually in sessions that typically last from January through March. The House chamber is located in the east wing. The Idaho House of Representatives includes seventy members, two from each legislative district. The perimeter wall was added in the 1970s to improve acoustics, and the blue color scheme mimics the U.S. Capitol. The Senate chamber is located in the west wing. The Senate has thirty-five members, and the Lieutenant Governor—who is not a member—serves as Senate president, voting only to break a tie. The color scheme in the Senate chamber is red, also used at the U.S. Capitol. The furniture in the House and Senate chambers has been crafted to resemble the original desks while still accommodating modern technology.

Joint Finance-Appropriations Committee

The Joint Finance-Appropriations Committee (JFAC) is located in the former Supreme Court chamber at the north end of the floor. The Idaho Supreme Court met in this chamber from 1912 through 1970, when it moved to a new building on Fifth and State streets. JFAC is comprised of ten members of the House of Representatives and ten members of the Senate. JFAC studies and recommends how the state budget will be allocated.

Fourth Floor

Public galleries for the House and Senate are located on the fourth floor. The painted concrete floor, though not marble, mimics the colors and style of the marble floors below.

Two statues are located on the south side of the rotunda and flank the entrance to Statuary Hall. The George Washington Statue was carved from a single piece of pine by Charles Ostner, an Austrian immigrant. Ostner, working at night by candlelight and from a postage stamp size likeness of the President, took four years to carve the figure. The statue was bronzed and presented to the Idaho Territory in 1869. It was displayed on the Capitol grounds until 1934, when it was brought indoors due to weather damage. The statue was repaired, restored, and covered with gold leaf in 1966.

The second statue is a replica of Winged Victory of Samothrace. The original statue was sculpted about 400–300 BC on Samothrace, an island in the Aegean Sea. Lost for centuries, the sculpture was rediscovered in 1863 and sent to the Louvre Museum in France. Idaho received this replica from the Merci (thank you) Train, which was sent to the United States in 1949 by the people of France to express their appreciation for the food, medicine, fuel, and clothing Americans sent to France following World War II. Boxcars filled with gifts from the people of France were sent to the capital cities of each state. Idaho's boxcar included this replica of Winged Victory of Samothrace.

In Statuary Hall, the barrel ceiling, hidden from view for years, has been restored to its original beauty. When Statuary Hall is filled with light and air, it exemplifies the original interior design of the building.

Capitol Grounds

The open and spacious lawn resembles the original 1905 Capitol landscape. Over time, numerous trees and bushes were planted on the grounds, eventually masking full view of the building. During renovation, many old and diseased trees were removed. The wood has been used to produce gavels, benches, and gift shop souvenirs.

The Capitol steps are the main ceremonial entrance where visitors are greeted and inaugurations are held. A replica of the Liberty Bell, molded in France, stands at the base of the stairs and was given to the state by the U.S. Department of the Treasury in 1950. Two giant spheres of Montana granite flank the thirty-three steps. Straight above the central steps, the bronze plated copper eagle perches atop the Capitol dome. It's difficult to guess its size looking upward from the ground, but it is 5'7" tall.

Erected in 1906, Pioneer Monument located on the southeast grounds—honors pioneers of the Old Oregon Trail. The national movement to preserve the Oregon Trail was organized by Ezra Meeker, who travelled west to Oregon on the trail in 1852 by oxcart. In 1906, at age 76, he began work to preserve the trail and in time he followed the trail by auto and airplane. The Model 1840 cast-iron cannon is a seacoast gun used by the Confederacy in the Civil War and was purchased by State Treasurer S. A. Hastings and Senator William Borah.

Dedicated in 1927, the Steunenberg Memorial, south of the Capitol's main entrance in Capitol Park, honors Governor Frank Steunenberg, who served Idaho from 1897 to 1900 and was assassinated in 1905.

The Abraham Lincoln Statue, south of the Steunenberg Memorial, was originally placed on the grounds of the Old Soldier's Home in 1915, approximately three miles west of the Capitol. When the Old Soldier's Home was demolished in the 1970s for construction of Veterans Memorial State Park, the Abraham Lincoln Statue was moved to the grounds of the Veterans Administration at the site of Old Fort Boise. An expansion project in 2008 led to the removal of the statue, which was placed at its current location and rededicated in a ceremony on February 12, 2009.

The Grand Army of the Republic Monument (GAR), located on the northwest grounds, was donated in 1935 by the Ladies of the Grand Army of the Republic to honor the men of the Union Army who served in the Civil War.

Capitol Mall

The capitol building sits in the southwest corner of the mall complex, which is bounded by Jefferson Street on the south, Eighth Street on the west, Washington Street on the north, and Third Street on the east. Since 1963 six new structures have been built in the complex. These include the State Library and Archives, the Supreme Court Building, the Pete T. Cenarrusa building, a five story parking structure, the Len B. Jordan Building, and the Joe R. Williams Building.

The mall area includes many older buildings as well: the Capitol Annex (old Ada County Courthouse), Marion Hall, and the Governor Alexander House built in 1897 by Governor Moses Alexander.

All of the mall buildings are heated with geothermal water. Idaho's Capitol building is the only one in the United States heated by geothermal water. A pumping station in the parking lot north of the Len B. Jordan Building can provide enough hot water to heat 750,000 square feet of building space on all but the most severe winter days. The 3,000 foot well can produce about 1,000 gallons per minute of water at 165° F under natural artesian pressure. The system was first used in the winter of 1982 - 83, and was projected to save about \$150,000 per year in natural gas heating bills.

Capitol Restoration

The nine-member Idaho State Capitol Commission was created in 1998 and charged with completing a master plan for the restoration/renovation of the State Capitol Building. The Legislature appropriated \$120,000, and the design team of CSHQA/Isthmus was competitively selected to develop a Master Plan, which was completed in 2000. At that time the design team estimated the total cost at \$64 million.

In 2001 the Legislature provided a one-time appropriation of \$32 million and authorized the Commission to issue bonds for the remaining \$32 million. However, in early 2002, as a result of projected shortfalls in state revenues, the Commission withdrew its request to issue bonds and returned the \$32 million appropriation to the State's General Fund. The restoration project was placed on hold.

Despite the delay, the Commission was able to preserve and restore the exterior envelope of the structure to protect the interior from further deterioration. Between 2001 and 2002 about \$1.5 million was appropriated for Phase I Exterior Renovation. The following year the Legislature appropriated nearly \$3 million to complete Phase II Exterior Renovation. All exterior work was completed Spring of 2006. The 2005 Legislature revived hope for the interior restoration by extending the cigarette tax so that a portion of the revenue collected, beginning FY07, is deposited into the Permanent Building Fund. The annual amount, estimated at \$20 million, is earmarked for the repair, remodel, and restoration of the Capitol and state facilities pertaining to the Capitol restoration.

The 2006 Legislature passed House Concurrent Resolution 47 authorizing the Capitol Commission and the Department of Administration to enter into agreements with the Idaho State Building Authority to finance the restoration and construction of two 2-story wings on each end of the Statehouse.

Subsequently, the ISBA secured \$120 million in bonds, the Idaho Div. of Public Works hired CSHQA as Architect/ Engineer, Lemley/3D+I as agency for the owner, McAlvain/Hummel as design/ build professionals to construct the core and shell of the new underground wings, and finally Jacobson-Hunt Joint Venture as Construction Manager-at-risk to lead the restoration's numerous specialty subcontractors through this once-in-a-lifetime task.

In his FY08 budget, Governor C.L. "Butch" Otter proposed that only the existing Capitol be restored, and not the addition of the 2-story underground wings. However, he and legislative leadership eventually negotiated a compromise to proceed with the addition of two singlestory underground wings and to reassign the use of the first floor of the Capitol for use by the Legislature, rather than the Executive Branch.

The Capitol restoration work included the following: restore and refinish windows, repair marble flooring, repair decorative plaster, restore wood floors, refinish wood doors, restore hardware, replace/refurbish light fixtures, upgrade electrical, complete smoke and fire detection system, install fire sprinkler system throughout, improve exterior lighting, add emergency power generator, install new HVAC system, replace sewer piping, replace hot water system, improve exiting from basement, provide vertical circulation cores from the legislative chambers level to the new garden level wings, safer access to roof domes, add exiting hardware, provide accessible toilet rooms, and install ADA accessible elevator (gurney size).

The underground expansion provided approximately 25,000 square feet on each side of the Capitol, larger legislative hearing rooms and opportunities to move various functions out of the Capitol Building, such as large mechanical spaces, data centers, kitchens, and dining facilities.



Idaho State Capitol

Photo Courtesy of Taner Oz — TanerOz.com

Idaho History Chronicle 8,000 to 14,000 years ago: Paleo-Indian big game-hunters, with Clovis (11,500 to 12,500 B.P), Folsom (10,500 to 11,000 B.P), and Plano (8,000 to 10,500 B.P) cultures.

200 to 8,000 years ago: Archaic-Indian culture, with permanent houses (5,000 years ago) and bows and arrows and pottery (300 to 1,500 years ago) coming into use.

200 to 260 years ago: Shoshone bands obtained horses for transportation but were decimated by smallpox spread from European sources.

1743 Discovery of the Rocky Mountains somewhere in the vicinity of Yellowstone Park made by Pierre De la Verendrye, while in search of a western sea.

Northwest Territory 1803-1847

- 1803 The Louisiana Territory, which extended west of the Mississippi to Idaho, purchased by the United States from France for \$15 million.
- 1805 Captains Meriwether Lewis and William Clark enter area which would become Idaho at Lemhi Pass, and cross into north Idaho over the Lolo Trail August 12. Lewis and Clark canoe past Spalding October 8, meet with Nez Perce Indians at Weippe Prairie.
- 1806 Lewis and Clark spend more than six weeks with the Nez Perce Indians in the Kamiah area before returning eastward across the Lolo Trail.
- 1808 David Thompson commences fur trade near Bonners Ferry.
- David Thompson constructs Kullyspell House by Lake Pend Oreille, first non-1809 native establishment erected in the Northwest, built for the Northwest Fur Company.
- Missouri Fur Company establishes Fort Henry near St. Anthony, first American 1810 fur post west of Rocky Mountains.
- 1811 Pacific Fur Company expedition, the Astorians, explore the Snake River Valley on their way to the Columbia River. Led by Wilson P. Hunt, the westward journey enters the Boise Valley.
- 1812 Donald Mackenzie establishes a winter fur trading post at Lewiston for the Astorians, Robert Stuart, on his return from Astoria, opens much of the Oregon Trail and is the first Euro-American to use South Pass (Wy).
- 1813 John Reid starts fur trading post on the lower Boise River, but Bannock Indians wipe it out in 1814.
- 1818 Donald Mackenzie makes first exploration of southern Idaho with his Snake River expedition of trappers. Treaty of Joint Occupation between Great Britain and the United States leaves Oregon Territory (including Idaho) open to citizens of both nations.
- 1819 Donald Mackenzie held a rendezvous with Native Americans on the Boise River. Adams-Onis treaty between Spain and the United States established Idaho's future southern border on the 42nd Parallel.
- 1821 Hudson's Bay Company and North West Company merged.
- William Ashley organized the Rocky Mountain Fur Compnay, which instituted 1822 the practice of annual rendezvous.
- 1823 Battle fought in Lemhi Valley between men of the Snake River country expedition and the Piegan Indians.
- 1824 Alexander Ross and Jedediah Smith lead separate expeditions in exploring much of the Salmon River country. Peter Skene Ogden begins trapping in Idaho. Russia cedes Northwest Territory to United States in a treaty.
- 1827 Rendezvous at Bear Lake for fur trading.

- 1829 Rendezvous held at Pierre's Hole, now known as the Teton Basin, where hundreds of mountain men and fur trappers congregated.
- 1830 Rendezvous with the Indians held on the Blackfoot River, where competition in fur trading became intensely keen.
- 1831 Fur trappers of the Rocky Mountain Fur Company, led by Kit Carson, winter on the Salmon River.
- 1832 Captain B.L.E. Bonneville leads the first crossing of the Rocky Mountains in covered wagons. The company reaches the Lemhi River on September 19. Rendezvous at Pierre's Hole. Battle of Pierre's Hole occurs July 18 between American fur trappers and the Gros Ventre Indians.
- 1834 Fort Hall, established by Americans under Captain Nathaniel Wyeth, becomes a hub for trails and roads to the western parts of the United States. Fort Boise erected by the Hudson's Bay Company near the mouth of the Boise River.
- 1835 Reverend Samuel Parker, guided by Nez Perce Indians, selects sites for missions.
- 1836 Henry Harmon Spalding establishes a Nez Perce Indian mission near Lapwai, where he prints the Northwest's first book, establishes first school, develops Idaho's first irrigation system and grows the state's first potatoes. Eliza Spalding and Narcissa Whitman are first EuroAmerican women to cross the Continental Divide.
- 1837 First white child born in Idaho is Eliza Spalding born at Lapwai.
- 1839 Henry Spalding starts publishing the Bible in Lapwai on the earliest printing press in the Pacific Northwest. Chief Timothy, the first native Christian leader, baptized November 17.
- 1840 Father Pierre Jean de Smet begins missionary work in Idaho.
- 1842 Father Nicholas Point establishes the Jesuit Coeur d' Alene Mission of the Sacred Heart near Saint Maries. The Mission moves to a site near Cataldo in 1846, and is transferred in 1877 to Desmet where it stands today.
- 1843 Oregon Trail wagons entered Idaho near Montpelier, passed by Fort Hall, then westward south of the Snake River to the ford below Salmon Falls, then to Fort Boise, crossing the Snake River into Oregon.
- 1846 Sacred Heart Mission established on the Coeur d'Alene River. The United States acquires all land south of 49 degrees longitude by a treaty with Great Britain.

Oregon Territory 1848-1853

- 1848 Oregon Territory established.
- 1849 Over 20,000 emigrants who join the gold rush come through southeastern Idaho on the California Trail. Heavy traffic continues on the trail for many years. U.S. Military post, Cantonment Loring, established near Fort Hall.
- 1852 French Canadians discover gold on the Pend Oreille River.

Oregon and Washington Territories 1853-1858

- 1853 Construction of the Cataldo Mission completed. Washington Territory established. Idaho divided between Washington and Oregon.
- 1854 Twenty-one emigrants led by Alexander Ward massacred in Boise Valley by the Snake River Indians. This event leads to the closing of Fort Boise the next summer and Fort Hall in 1856.
- 1855 Salmon River Mission (Fort Lemhi) established by Mormon missionaries.
- 1857 Oregon's eastern boundary (Idaho's western boundary) established by Oregon constitutional convention.
- 1858 Bannock Indians attacked the Mormons at Fort Lemhi, killing two and driving the remaining back to Utah.

Washington Territory 1859-1862

- 1859 Oregon admitted as a state, all of Idaho included in Washington Territory. Nez Perce Indian Reservation established.
- 1860 Idaho's oldest town, Franklin, is founded just north of the Utah border on April 14. Miss Hannah Cornish starts the first school for white children in Idaho. Gold discovered on Orofino Creek in August, leads to the establishment of Idaho's oldest mining town, Pierce. Mullan military wagon road built just north of Coeur d'Alene.
- 1861 Lewiston established as a service community for Idaho mines on May 13. Major mining strikes near Pierce, Florence, Idaho City and Silver City.
- 1862 Homestead Act established. First newspaper published in Idaho is the Golden Age in Lewiston. George Grimes and a party of prospectors establish the Boise Basin mines, leading to creation of Idaho City. Packer John's Cabin built between New Meadows and McCall. Gold discovered near present day Warren. Fort Lapwai established as a military post near Lewiston.

Idaho Territory 1863-1890

- 1863 Massacre of Bear River, one of the West's largest Indian battles, is fought near present-day Preston. Idaho Territory organized, capital at Lewiston. President Abraham Lincoln signed the act establishing the territory on March 4. Soda Springs founded by Colonel Patrick Conner. Boise News of Idaho City issues first copy September 29. Mining begins in the Owyhees. Fort Boise established at Cottonwood Creek by Major Pinckney Lugenbeel and the U.S. Cavalry. The townsite of Boise laid out by merchants under the lead of Cyrus Jacobs. First general election held October 31. First county established: Owyhee County, December 31.
- 1864 A resolution to make Boise the capital passes December 7. Public school system established for the territory. Ben Holliday establishes Overland stagecoach line. The Idaho Statesman begins tri-weekly publication in Boise. Ada, Alturas, Boise, Idaho, Kootenai, Lah-Toh, Nez Perce, Oneida and Shoshone counties created.
- 1865 Boise becomes the capital of Idaho. J.M. Taylor and Robert Anderson erect bridge across Snake River near present day Idaho Falls. Boise-Rocky Bar stage begins operations, later extended to Silver City.
- 1866 Gold discovered at Leesburg in Lemhi County. Survey of public lands begun, L.F. Cartee surveyor. Congress passes Federal Lode Mining Act. State of Columbia proposed by the Idaho Legislature in a petition to Congress, to include all the lands in western Montana, northern Idaho, and eastern Washington. Telegraph connects Virginia City, Montana and Salt Lake City, Utah on November 2.
- 1867 Gutzon Borglum, Mount Rushmore sculptor, born in Bear Lake County March 25. Episcopal Bishop Daniel S. Tuttle arrives in Boise October 12. Idaho Legislature repeals oath of allegiance to U.S., a riot commences and Federal troops are called out. Lah-Toh County abolished, territory annexed to Kootenai County. Fort Hall Indian Reservation established by proclamation, for Shoshoni. Coeur d'Alene Indian Reservation also established.
- 1869 Statue of George Washington, carved from native wood by Charles Ostner, is unveiled on the capitol grounds at Boise. Idaho State Law Library established. Placer gold strike made at Oro Grande. Union Pacific and Central Pacific railroads complete transcontinental railway at Promontory Summit, Utah on

May 10, improves transportation to Idaho. Chinese workers flock to Idaho mines. Fort Hall Indian Reservation set aside by President Ulysses S. Grant for Shoshonis and Bannocks of southern Idaho. First telegraph office established at Franklin, linking the town with Salt Lake City. Lemhi County created.

- 1870 Idaho population: 14,999 later census figure shows 17,804 as Utah-Idaho border was not clearly established. Caribou gold rush in southeastern Idaho. Fort Hall established as a military post.
- 1872 U.S. Assay Office and Idaho prison completed. Strike drives Chinese labor out of Owyhee mines.
- 1873 Coeur d'Alene Indian Reservation set aside by President Ulysses S. Grant for the Coeur d'Alene and Spokane Indians.
- 1874 First railroad in Idaho, Utah Northern reaches Franklin. Idaho's first daily newspaper, The Owyhee Daily Avalanche, issued at Silver City October 17. Telegraph reaches Silver City.
- 1875 Lemhi Indian Reservation set aside by President Ulysses S. Grant for Shoshonis, Bannocks, and Tukuarikas. Bear Lake County created. Bank failure ruins Silver City and South Mountain Mines.
- 1877 National Desert Land Act passed by Congress for reclaiming land by irrigation. Nez Perce Indian War: Battle fought at White Bird on June 17th, Battle of Clearwater fought July 11 and 12, fighting then moved into Montana. The war ended on October 5th with the surrender of Chief Joseph and the Nez Perce. Duck Valley Indian Reservation set aside by President Hayes for the Western Shoshonis and Paiutes.
- 1878 Bannock Indian War: Bannocks were led by Chief Buffalo Horn, and Paiutes led by Chief Egan. Battles fought at South Mountain and Bennett Creek. Fort Sherman, originally Camp Coeur d'Alene, established on Lake Coeur d'Alene.
- 1879 The Sheepeater Indian War: battles fought at Big Creek and Loon Creek. Indians surrender September 1. Utah Northern railroad completed within Idaho on its path from Salt Lake City to Helena, Montana. Cassia and Washington counties created.
- 1880 Idaho population: 32,619. Discovery of lead-silver lodes in the Wood River area, the rush to Bellevue, Hailey and Ketchum transforms southcentral Idaho. The Boise and Lewiston Independent School Districts created. North Idaho Annexation political party forms to counteract the powerful "Boise Ring."
- 1881 Historical Society of Idaho Pioneers forms to collect and preserve a reliable history of the early settlement of the territory. The Hailey Times begins daily publication. Wells Fargo office established at Challis. Custer County created. Earthquake centered 20 miles east of Mount Idaho August 9.
- 1882 Northern Pacific Railroad completed across the northern part of the Territory. Construction began on the New York Canal in Ada County. State's first electric light at the Philadelphia Smelter near Ketchum.
- 1883 First telephone service in Idaho commenced at Hailey October 1. Rexburg is founded. Oregon Short Line reaches Weiser, connecting Idaho to the Pacific Coast.
- 1884 Coeur d'Alene gold rush, followed by Tiger and Polaris mines opening leadsilver operations. The Oregon Short Line arrives in Ketchum August 19. Freight and passenger service begins on Coeur d'Alene Lake. Wallace is founded.
- 1885 The legislature approves construction of Territorial Capitol building at an expense of \$80,000. Test Oath Act adopted by legislature, designed to bar members of the Church of Jesus Christ of Latter-day Saints from voting and holding public office. Legislature locates insane asylum at Blackfoot. Famous

poet Ezra Pound born at Hailey October 30. Bingham County created. Bunker Hill and Sullivan mines begin operation.

- 1886 Utah Northern merges with Oregon Short Line and joins Union Pacific system. Separate bills to annex north Idaho to Washington Territory pass each chamber of Congress, but are not reconciled. Construction on the Territorial Capitol completed. Nampa city platted.
- 1887 Wardner miner's union established after wage reductions at Bunker Hill and Sullivan mines. Compulsory education law passed. A bill to annex north Idaho to Washington Territory passes Congress, but is not signed by President Cleveland and does not become law.
- 1888 Ricks Academy, now known as Brigham Young University Idaho, established in Rexburg. Latah County created by U.S. Congress.
- 1889 As a conciliatory move to keep north Idaho from seceding, the Territorial Legislature locates the University of Idaho at Moscow. Constitutional convention composed of sixty-eight members meets at Boise July 4 and after laboring twenty-eight days, forms and adopts constitution for the state of Idaho August 6. Constitution is ratified by the people on November 5 by a vote of 12,398 to 1,773. Electric light plant goes into operation at Hailey to supply power for territory's first electric lights. Fire in Hailey causes \$750,000 worth of damage. Elmore county created.

State of Idaho 1890 - Present

- 1890 Idaho population: 88,548. Idaho admitted to the Union as the 43rd state on July 3, signed into law by President Benjamin Harrison. Great Northern Railroad completed across the northern part of the state. Congress passes Federal Forest Reserve Act. First legislative and statewide elections held. First session of the Idaho Legislature meets.
- 1891 Great Seal of the State of Idaho, a design drawn by Miss Emma Edwards, with the Latin motto "Esto Perpetua" adopted. Idaho forest reserves created. Boise's electric street railway commences operation on August 22. College of Idaho opens in Caldwell October 9. Canyon and Alta counties created. President Benjamin Harrison plants Water Oak on capitol grounds.
- 1892 High freight rates and low silver prices close Coeur d'Alene mines January 16. The Farmers Alliance and the Knights of Labor organize the Idaho Populist Party in Boise May 26. Martial law commenced in the Coeur d'Alenes on July 14 following the dynamiting of the Frisco Mill near Burke. University of Idaho opens October 3. Idaho Education Association organized. Timber and Stone Act passes Congress, paving way for commercial timber industry in Idaho.
- 1893 The "Panic of '93." Lead and silver prices collapsed, Coeur d'Alene mines shut down. Western Federation of Miners formed. Office of State Mine Inspector established. Idaho State Medical Society founded September 12. State Wool Growers Association started at Mountain Home September 25. First state game laws enacted. State Normal Schools (Colleges of Education) established at Lewiston and Albion. Legislature funds state wagon roads to connect north and south Idaho. Bannock and Fremont counties created.
- 1894 Albion Normal School opens January 8. Nez Perce Indian Reservation allotted to the Indians in parcels of 160 acres each, with the balance to be sold for the Indians' benefit. Congress passes Carey Act, first main Snake River project in Twin Falls. Gold discovered in the Thunder Mountain country.
- 1895 Comprehensive irrigation law, providing for uniform use of public water, enacted on March 9. Lincoln and Blaine counties created.

- 1896 Lewiston Normal School dedicated June 3. Idaho becomes first in the nation in production of lead. Montpelier bank robbed by Butch Cassidy August 13. Idaho Legislature calls on Congress to extend the right to vote to women. Idaho Republicans split, Silver Republicans endorse William Jennings Bryan for President. Clashes between sheep and cattle industries culminate in the murder of sheepherders allegedly by "Diamondfield" Jack Davis. Cassia County created.
- 1897 President Grover Cleveland establishes Bitterroot Forest Reserve which includes much of north Idaho. Legislature acts to protect bison within the state. State Board of Medical Examiners established to regulate the practice of medicine.
- 1898 First Idaho regiment of military volunteers called into service for the Philippine insurrection of the Spanish-American War. Fort Hall Indian Reservation allotted to the Indians.
- 1899 Position of State Fish and Game Warden created. Governor Steunenberg calls in federal troops to suppress riot in the Coeur d'Alene mining district following the dynamiting of the Bunker Hill and Sullivan concentrator.
- 1900 Idaho population: 161,772. New York Canal completed. Democrats, Silver Republicans and Populists arrange party fusion for 1900 election. Idaho State Dairymen's Association organized. Idaho Falls incorporated.
- 1901 The Free Traveling Library (now known as the Idaho State Library) established. The Academy of Idaho (now Idaho State University) opens in Pocatello.
- 1902 After concluding that "Diamondfield" Jack Davis had been convicted by mistake, in a case growing out of the most notable incident of the Idaho sheep and cattle wars, the State Board of Pardons freed him. National Reclamation Act passed, providing for federal aid for irrigation.
- 1903 Idaho's hunting and fishing licensing system began. The Idaho Industrial Training School founded at St. Anthony as a reform school for children. First Carey Act land opening at Shoshone. President Theodore Roosevelt plants maple tree on capitol grounds.
- 1904 City of Twin Falls platted. Chief Joseph dies September 21. Milner Dam on Snake River opens Twin Falls area to irrigated farming.
- 1905 \$350,000 appropriated for construction of a new capitol building in Boise, actual construction cost exceeded \$2,000,000. Insane asylum established at Orofino. The first train arrives at Twin Falls August 7. Sawtooth National Forest created. Former Governor Frank Steunenberg assassinated December 30.
- 1906 Steunenberg assassin Harry Orchard implicates three leaders of the Western Federation of Miners in the plot. The largest sawmill in the United States begins operation at Potlatch. Pioneer Monument at capitol grounds erected. "Steward Decree" adjudicates water rights along the Boise River.
- 1907 William E. Borah elected to the U.S. Senate, where he gains an international reputation during thirty-three years of service. William D. Haywood is found not guilty of conspiracy and the assassination of Frank Steunenberg, at the end of an internationally celebrated trial, Harry Orchard sentenced to life in prison for the assassination. Idaho State Flag adopted. Idaho State Historical Society founded. Bonner and Twin Falls Counties created. Weiser baseball player Walter "Big Train" Johnson signs with the Washington Senators.
- 1908 Under President Roosevelt's forest reserve policy, one-half of the state is organized into National Forest reserves.
- 1909 Idaho adopts direct primary and local option over regulation of liquor. Minidoka Dam completed. State Parks established at Heyburn, Shoshone Falls and Payette Lake. Allotment of Coeur d'Alene Indian Reservation. Provisions for rural high school districts established.

- 1910 Idaho population: 325,594. Devastating forest fire consumes one-sixth of north Idaho's forests, destroying many communities, which leads to adoption of public/private partnership in spotting and fighting forest fires.
- 1911 State banking and highway district laws enacted. Buckeye tree planted on the capitol grounds by President William Howard Taft October 9. Search and seizure law enacted for enforcing liquor laws. Idaho State Sanitarium (now known as the Idaho State School and Hospital) located at Nampa. Adams, Bonneville, Clearwater and Lewis Counties created.
- 1912 Revised revenue laws enacted, providing a new system of assessment, equalization, levy and collection of taxes. Constitutional amendments adopted authorizing initiative, referendum, and recall. State Board of Education established to supervise all levels of education within the state of Idaho.
- 1913 Public Utilities Commission established. Northwest Nazarene College in Nampa founded. First motor vehicle laws enacted by the legislature. Comprehensive system of revenue for state, county, municipal and school purposes enacted. School for the Deaf and Blind opens in Gooding. Franklin, Gooding, Jefferson, Madison, Minidoka and Power Counties created.
- 1914 Moses Alexander first elected Jewish governor in the United States.
- 1915 Arrowrock Dam completed. Columbia and Snake River improvements for navigation to Lewiston completed. Second Idaho Regiment of Infantry Volunteers organized into service at the call of President Woodrow Wilson for the Mexican Border War. The Academy of Idaho (now Idaho State University) becomes the Idaho Technical Institute. Idaho Horse and Cattle Association organized, later to become the Idaho Cattlemen's Association. Benewah, Boundary, Gem and Teton Counties created.
- 1916 Constitutional amendment for statewide prohibition ratified. State highway program begins as part of the national good roads movement.
- 1917 Statewide prohibition goes into effect January 1. Workmen's Compensation System and State Insurance Fund established. Annual state fair established at Boise. Ricks Academy becomes a college and is accredited by the State Board of Education. Butte, Camas, Payette and Valley Counties created. The battleship Idaho launched.
- 1918 Non-Partisan League takes over Idaho Democratic primary September 3, subsequently Idaho's primary nominating system is abandoned for twelve years.
- 1919 Administrative consolidation enacted by legislature. Functions of fifty-one departments, boards and bureaus placed under nine administrative departments responsible to the governor. Bureau of Highways created to inaugurate a state highway system. Bureau of Constabulary organized May 18, with Department of Law Enforcement. First Music Week held in Boise. Lava Hot Springs established by Department of Public Welfare. City of Jerome incorporated. Jerome, Clark, and Caribou counties created.
- 1920 Idaho population: 431,866. Agricultural prices begin to deteriorate, creating a crisis which continues through the 1920's. Whitebird Hill grade, connecting north and south Idaho opens. State Capitol completed. Idaho Wheat Growers Association formed. Constitutional amendment increases State Supreme Court from three to five members. Philo Farnsworth, 15-year-old student and inventor from Rigby, develops concepts which lead to invention of television and earn him the name "Father of Television."
- 1922 State budget system established. Radio broadcasting begins in Idaho with station KFAU located at Boise High School under the direction of Harry Redeker.
- 1924 Craters of the Moon National Monument established. Black Canyon Dam completed.

- 1925 Union Pacific Railroad begins mainline service to Boise. State Forestry Board established. William E. Borah becomes Chairman of the Senate Committee on Foreign Relations.
- 1926 The Idaho State Chamber of Commerce organized. Federal air service came to the Northwest with a Pasco, Washington to Elko, Nevada flight with a stop in Boise.
- 1927 American Falls Dam completed. Perrine Memorial Bridge at Twin Falls completed. Palisades Reservoir created. Idaho Technical Institute in Pocatello redesignated the University of Idaho Southern Branch.
- 1928 Restoration of the "Old Mission" church near Cataldo begins. Commercial radio broadcasting begins in Idaho with the purchase of KFAU from Boise High School and renamed KIDO.
- 1930 Idaho population: 445,032.
- 1931 The direct primary restored for statewide offices. State income tax adopted. U.S. Forest Service, in cooperation with the state Legislature, creates the Idaho Primitive Area. Legislature adopts "Here We Have Idaho" as state song, the syringa the official flower, and the Mountain Bluebird the state bird.
- 1932 Nonpartisan election of judges to Supreme Court and District Courts enacted. The Idaho Code annotated published. Association of Idaho Veterans of Foreign Wars organized. Boise Junior College opens.
- 1933 School Equalization Law adopted. North Idaho Junior College established at Coeur d'Alene.
- 1934 Sandpoint Bridge completed. Taylor Grazing Act passes U.S. Congress. Central and northern Idaho experience large mining developments for gold and silver. Idaho becomes first in the nation in silver production.
- 1935 Statewide prohibition repealed and State adopts Liquor Dispensary system. Indian children begin integration into public school system. State employment service established. Two percent sales tax enacted, but rejected by voters in referendum in 1936. Legislature provides for purchase of the site of Spalding Mission as a state park. Martial law declared in Teton County to put down a rebellion of pea pickers.
- 1936 Sun Valley established as a ski resort by the Union Pacific Railway in September. World's first ski chair lift opens in Sun Valley. Martial law declared in Clearwater County during I.W.W. lumber strike. Celebration held in Lewiston to commemorate the 100th anniversary of the founding of Spalding Mission. In March, William E. Borah became Idaho's first Presidential candidate.
- 1937 Open primary system does away with requirement for declaration of party affiliation.
- 1938 Paving of the north-south highway (U.S. 95) completed. Fish and Game Commission established by initiative. Idaho Senator James P. Pope sponsors Agricultural Adjustment Act.
- 1939 State Junior College district law enacted. Idaho State Police established March 13. Joe Albertson opens his first supermarket in Boise.
- 1940 Idaho population: 524,873. Senator William E. Borah dies January 19. Legislation creating a position of Comptroller to be appointed by the Governor, and taking away many powers of the State Auditor, ruled unconstitutional by the Courts.
- 1941 Gowen Field completed south of Boise and becomes a military air base. J.R. Simplot food dehydrator begins operations in Caldwell.
- 1942 Farragut Naval Training Station established at Lake Pend Oreille. A Pocatello army air base and gun relining plant established. Japanese-Americans placed in internment camp at Hunt. Two anti-liquor initiatives rejected by the voters.

Mountain Home Air Base site was approved.

- 1944 Mountain Home Army Air Field officially opened.
- 1945 State Tax Commission established. Idaho's first phosphate processing plant constructed by the J.R. Simplot Company.
- 1946 Most recent Idaho Code published. A teacher's retirement system established. Election of Idaho's governor and other state officials for four-year terms begins. Two anti-liquor initiatives and an antigambling initiative defeated.
- 1947 A state school reorganization plan enacted. University of Idaho Southern Branch at Pocatello becomes Idaho State College. State Board of Corrections established. Idaho State Archives established.
- 1948 Bureau of Reclamation begins plans to construct a Hell's Canyon dam in the Snake River for flood control. Idaho Senator Glen Taylor runs for Vice-President on Progressive Party ticket.
- 1949 National Reactor Testing Station near Arco established.
- 1950 Idaho population: 588,637. State Highway Department established with provisions for nonpolitical administration.
- 1951 National Reactor Testing Station becomes site of the world's first use of nuclear fission to produce electricity. Experimental Breeder Reactor No. 1 is later designated a National Landmark. State teacher's colleges at Lewiston and Albion are closed.
- 1952 Anderson Ranch Dam completed. In August, Presidential candidate Dwight Eisenhower visits Boise and a rally for his candidacy is held on the Capitol steps. The rally was the largest held to date on the Capitol steps, with estimates varying between 20 and 30 thousand attending.
- 1953 Television comes to Idaho with KIDO-TV (now KTVB) in Boise July 12. C.J. Strike Dam dedicated. Supreme Court rules against Idaho law legalizing slot machines and other lottery devices.
- 1954 Submarine reactor tested and perfected at the National Reactor Testing Station. Voters approve initiative to regulate dredge mining.
- 1955 State Department of Commerce and Development established. Lewis-Clark Normal School opens at Lewiston. Lucky Peak Dam dedicated July 6. The Atomic Energy Commission lights Arco with electricity generated by atomic energy.
- 1956 Construction of Palisades Dam completed. Construction in Idaho of the National Interstate Highway System commenced. Constitutional amendment ratified to permit a governor to succeed himself for reelection.
- 1958 Boise-Stanley Highway Association established. Voters defeat "Right to Work" initiative.
- 1959 Brownlee Dam completed by Idaho Power Company, one of three dams built on the lower Snake River.
- 1960 Idaho population: 667,191. Seven month strike at Bunker Hill Mine. July and August forest fires in Hells Canyon and Idaho City area. State employee group insurance system established.
- 1961 Oxbow Dam completed on Snake River. W.A. Harriman and E. Rolland Harriman provided that their holdings at Railroad Ranch eventually become a state park, providing that the state establish a professionally managed park system. Ernest Hemingway dies in Ketchum July 2.
- 1962 Lewis and Clark highway (U.S. 12) in the Lochsa Canyon completed.
- 1963 Legislative Council established. Idaho State College in Pocatello attains University status. Lewis-Clark Normal becomes a four year college. Horse Racing Act, to permit pari-mutuel betting, becomes law over Governor's veto (first override in twenty years). Idaho celebrates Territorial Centennial.

- 1964 Combined convention and primary system implemented, parties attempt to restrict the number of state primary candidates appearing on the ballot. Federal Court ends Bible reading in Boise public schools.
- 1965 State parks department, water resource board, and personnel system created. Nez Perce National Historic Park established in north-central Idaho. Boise Junior College given 4-year status as Boise College.
- 1966 Governor Smylie defeated for 4th term. Voters uphold 3 percent sales tax in referendum. Northern Pacific ends passenger service between Lewiston and Spokane.
- 1967 Legislative Compensation Commission established. International Boy Scout Jamboree held at Farragut State Park.
- 1968 Hell's Canyon Dam completed.
- 1969 Annual legislative sessions commence. Boise College was brought into the state system of higher education as Boise State College
- 1970 Idaho population: 713,015. Voters reject proposed revision of Idaho Constitution. Voters pass strict legislative pay initiative. National Farmers Organization stages 120 vehicle caravan to Boise to protest potato prices.
- 1971 Legislature enacts a stream protection law. Last log drive on the Clearwater River. Rail passenger service ends May 1 for all places in Idaho except Sandpoint. Fire destroys \$25,000 worth of property during a riot at the Idaho State Penitentiary.
- 1972 New Idaho Uniform Probate Code goes into effect. Idaho voters return to open primary system. Sawtooth National Recreation Area established, including the Sawtooth Wilderness Area. Dworshak Dam completed. Constitutional amendment adopted requiring state government reorganization into no more than 20 agencies. Fire at the Sunshine Mine in Kellogg takes the lives of 91 men.
- 1973 U.S. Congress passes a bill to replace the deteriorating American Falls Dam.
- 1974 State agencies reorganized into 19 departments. Kootenai Indians in northern Idaho declare war on the U.S. government to gain money and land. Voters pass the Sunshine Initiative to require lobbyist registration and political campaign disclosure. Boise State College attains university status as Boise State University.
- 1975 Presidential Preference Primary to be held on the fourth Tuesday of May adopted. White Bird Hill bypass opens June 16. Legislature passes Local Planning and Zoning Act. New prison opens south of Boise. Port of Lewiston opens to ocean-going shipping.
- 1976 Hells Canyon bill creates the scenic Hells Canyon National Recreation Area, and bans construction of hydroelectric projects in the canyon. Senator Frank Church becomes a candidate for President, the first Idahoan since William E. Borah in 1936. The 310 foot high Teton Dam collapses in southeastern Idaho, killing 11 and forcing 300,000 people to flee their homes. Constitutional amendment creates Citizens Committee on Legislative Compensation. The Public Utilities Commission rejects proposal by Idaho Power Company to build an electric coal-fired power plant between Boise and Mountain Home.
- 1977 Governor Cecil D. Andrus resigns to become Secretary of the Interior. Legislature rescinds their 1972 ratification of the Equal Rights Amendment. Many Idaho counties declared disaster areas due to severe drought. Boise, Nampa, Mountain Home, Shoshone, and Pocatello become stops on Amtrak's Seattle-Ogden line.
- 1978 President Jimmy Carter floats the River of No Return in central Idaho. Voters pass initiative limiting property taxes to 1 percent of market value. Pocatello businessman Bill Barlow wins U.S. Supreme Court decision against Occupational Safety and Health Administration.

- 1979 An investigation by the Idaho Statesman reveals that plutonium had been injected into the Snake River plain aquifer at the Idaho National Engineering Laboratory. Senator Frank Church becomes Chairman of the Senate Committee on Foreign Relations.
- 1980 Idaho population: 944,038. An 18 hour riot at the Idaho State Prison results in \$2 million in damages. Mount St. Helens erupts, covers north Idaho with volcanic ash. Interior Secretary Cecil Andrus, by executive order, expands the Birds of Prey Natural Area from 31,000 to 482,640 acres. Congress approves the Central Idaho Wilderness Act, establishing the 2.2 million acre River of No Return Wilderness. Congressman Steve Symms defeats Senator Frank Church in the most expensive campaign in Idaho history with over \$4 million spent by the candidates and independent committees.
- 1981 Senator James McClure becomes Chairman of the Senate Committee on Energy and Natural Resources. Keith F. Nyborg, a rancher from Ashton, is appointed ambassador to Finland by President Reagan. "Rabbit Drives" in southeastern Idaho create controversy between animal protection groups and farmers whose crops are devastated by wild jack rabbits. Gulf Resources and Chemical of Houston, Texas announced the closure of the 98-year-old Bunker Hill Mine and Smelter in Kellogg.
- 1982 Legislature outlaws insanity plea for defendants first in nation. Voters pass record eight constitutional amendments and three initiatives. Governor John Evans puts most state employees on 4-day work week for two months to lower projected budget deficit. Harriman State Park dedicated July 17. Fugitive Christopher Boyce, convicted of selling national security secrets to the Soviet Union, is captured near Bonners Ferry.
- 1983 Legislature imposes temporary 4 1/2 percent sales tax to cover state deficit. Eagle Island State Park dedicated June 25. State Supreme Court declares current legislative apportionment unconstitutional because it divides counties. Several north Idaho local governments pass resolutions to secede from southern Idaho and form a new state. An earthquake measuring 7.3 on the Richter scale kills two Challis children and causes four million dollars worth of damage October 28. The quake, centered in the Lost River Valley, was the largest in the continental United States in 24 years and left a 10-foot high, 15 mile long shear.
- 1984 Supreme Court imposes 42 member Senate, 84 member House in Legislative Redistricting Plan. Christin Cooper of Ketchum wins silver medal in the women's giant slalom at the Olympic games in Sarajevo, Yugoslavia. Harmon Killebrew of Payette is inducted into the Baseball Hall of Fame. Permanent sales tax set at 4 percent. Legislature approves Education Reform bill, allocating \$20 million to improve teacher salaries statewide. Former Senator Frank Church dies April 7. U.S. Representative George Hansen defeated for reelection by Richard Stallings in closest Idaho congressional race in history - 170 votes. Populist Party sues for and obtains ballot status on November 6 General Election. Wallace celebrates centennial. Idaho Power Company and the State of Idaho reach agreement on Snake River Basin water rights.
- 1985 Shortest Legislative session in 12 years 66 days. Department of Commerce established. National Governor's Conference held in Boise. Jimmy Jausoro, a Basque musician from Boise is one of 12 folk artists nationwide (and the first Idahoan ever) to receive a prestigious 1985 National Heritage Fellowship from the National Endowment for the Arts. Pocatello citizens vote to remove council-manager system of city government in June. Potlatch Corporation closes lumber mills at Lewiston and Jaype (near Pierce), affecting 1,200 workers. Over six million acres of Idaho rangeland are sprayed with pesticides to battle

grasshopper infestation.

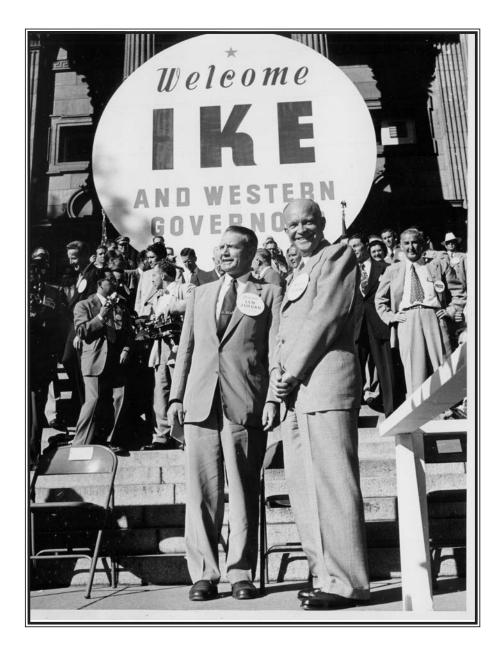
- 1986 Claude Dallas, convicted in 1982 for killing two Idaho Fish & Game Wardens, escapes from the Idaho State Penitentiary March 30. He is recaptured March 8, 1987 outside a convenience store in Riverside, California. Voters retain right-to-work law in referendum; also approve state lottery initiative. Barbara Morgan of McCall becomes NASA's Teacher in Space designee.
- 1987 Permanent sales tax at 5 percent. Legislature passes mandatory daycare licensing and tort reform legislation. Dry winter leads to severe summer drought.
- 1988 Voters pass constitutional amendment removing prohibition against legislature authorizing a state lottery. Governor Andrus begins temporary ban on shipments of nuclear waste into Idaho.
- 1989 First state lottery tickets sold July 19th. Worst forest fires since 1910, burn thousands of acres in south central Idaho, partially destroying town of Lowman.
- 1990 Idaho Population: 1,006,749. Idaho celebrates Statehood Centennial July 3.Idaho State Senate split 21 Democrats and 21 Republicans.
- 1991 Kirby Dam collapses near Atlanta, cutting off electrical power to residents and dumping arsenic, mercury and cadmium into the Middle Fork of the Boise River. Drought persists through fifth consecutive year. Sockeye salmon listed as threatened under the ESA.
- 1992 Fire on the second and third floors of the State Capitol on January 1st caused 3.2 million dollars in damage. Worst forest fire season in Idaho's recorded history. Randy Weaver and Kevin Harris surrender to federal officials on August 31st following a shootout and eleven day standoff at Weaver's Boundary County cabin that left one U.S. Deputy Marshal and Weaver's wife and son dead. Linda Copple Trout becomes the first woman appointed to the Idaho Supreme Court. Snake River Chinook salmon listed as threatened under the ESA.
- 1993 Normal winter and spring precipitation help to alleviate the drought. Kevin Harris acquitted of all charges and Randy Weaver convicted on minor charges following a 60-day federal trial stemming from the 1992 shoot-out with federal officials in Boundary County.
- 1994 Ezra Taft Benson, native of Whitney, Idaho, died on May 30. Benson had served as U.S. Secretary of Agriculture from 1953 to 1961 and head of the Church of Jesus Christ of Latter-day Saints since 1985. Summer wildfires burn approximately 750,000 acres. Picabo Street wins silver medal in downhill skiing during the Olympic Winter Games in Lillehammer, Norway. Idaho ranks third nationwide in percentage population growth after the state added another 33,000 residents.
- 1995 Phil Batt sworn in as the first republican governor in twenty-five years. Legislature creates the Department of Juvenile Justice. Nuclear waste agreement signed. First year of five years in a row of normal or above normal water/ snowpack.
- 1996 Major flooding in north Idaho. President Clinton visits Boise to discuss flooding.
- 1997 New Year's day floods in the Weiser and Payette River drainages of southwestern Idaho. Town of Banks condemned by federal government following mudslides.
- 1998 Picabo Street wins gold medal in giant slalom at Olympic winter games.
- 1999 First shipment of nuclear waste leaves INEEL for permanent storage at the federal Waste Isolation Pilot Project in New Mexico.
- 2000 Idaho Population: 1,211,537. Largest wildfires in recent history, 559,183 acres burn in Salmon-Challis National Forest, Payette National Forest and Bureau of Land Management, Idaho Falls District.
- 2001 Idaho filed suit against federal Grizzly Bear reintroduction plan. U.S. Dept of Labor grants \$1 Million to aid displaced Jaype mill workers. Twenty-four Idaho

counties declared drought disaster areas. Governor orders 2% holdback for state agencies and 1.5% holdback for public schools in response to softening economy. Sawmill closings in Cascade and Horseshoe Bend leave only one mill south of the Salmon River. Largest salmon runs since 1978.

- 2002 Closure of the potato processing plant in Heyburn.
- 2003 Longest legislative session in history 118 days. Sales tax goes to 6 percent. Expansion of Boise municipal airport.
- 2004 On July 3rd Governor Kempthorne dedicated the Idaho State Veterans Cemetery. 612,786 ballots were cast in the November 2004 General Election, the highest number ever. J.R. and Esther Simplot donate residence above Bogus Basin Road to state as mansion for the governor, giving Idaho an official governor's residence for the first time in 15 years. The Idaho National Guard's 116th Brigade Combat Team called up for yearlong mission in northern Iraq, about 1,700 Idaho soldiers are part of the 4,300 member brigade.
- 2005 90 Marine Corps reservists in Company C, 4th Tank Battalion, 5th Marine Division based at Gowen Field deployed to Iraq. About 15 Boise-based Army reservists with the 321st Engineer Battalion based in Fort Lewis, WA. are in the Middle East. 100 members of the 124th Wing of the Idaho Air National Guard, including more than 20 members of the 189th Airlift Squadron, deployed to assignments in the Persian Gulf. Nez Perce water agreement passed Congress and Idaho legislature. This legislation ratifies a 30-year agreement, which calls for the Nez Perce to drop their claims to nearly all the water in the Snake River Basin. In exchange, the Tribe would have annual rights to 50,000 acre-feet of water from the Clearwater River, plus \$80 million in cash. Hydrologists with the Idaho Department of Water Resources say lack of precipitation could make 2005 one of the worst on record. Sales tax reverts to 5 percent on July 1st.
- 2006 In January, Albertsons. Inc. agreed to sell the company to Minnesota-based Super-Valu Inc. and CVS Corp. During the Legislative Session, homeowner's property tax exemption was raised from \$50,000 to \$75,000. In March, President Bush nominatesd Governor Dirk Kempthorne to be U.S. Secretary of Interior. Following confirmation hearings in May, Kempthorne headed to Washington, leaving Jim Risch at the helm in Idaho. In June, the Idaho Shakespeare Festival celebrated the opening of its 30th season. In August, Cabela's opened its first store in Boise. Governor Risch called a special session of the Legislature to increase sales tax and revise the way the public schools are funded, the legislation passed. In November, the Rolling Stones play a sold-out show at the Idaho Center. Also in November, Boise State Broncos end their regular season with a 12-0 record, landing them a place in the Fiesta Bowl.
- 2007 Boise State Broncos won the Fiesta Bowl. Senator Larry Craig's arrest becomes the biggest news story of the year. Governor C.L. "Butch" Otter and lawmakers temporarily halt work on the Idaho Capital expansion until a compromise is reached to scale back the underground wings to half their original size.
- 2008 Barack Obama visits Boise in February and draws a crowd of 14,000. Federal protections for gray wolves were lifted in March, but a federal judge ruled the delisting plan flawed in July. At the end of the year the future of wolf management was still uncertain. Sales slumped for auto dealers as gasoline prices reached \$4 per gallon over the summer. The dour economy resulted in at least 44,000 workers without jobs in November. A record 667,506 Idahoans cast ballots in the November General Election.
- 2009 The continuing recession topped headlines in 2009. Tamarack Resort closed ski operations to the public in February due to it's ongoing solvency problems. The legislative session was the second longest in state history, 117 days. Idaho

was joined by Montana in opening the first gray wolf hunts in the lower 48 states after the animal was removed from the endangered list.

- 2010 The economy was again the top news story for the second year in a row. In March, Governor C.L. "Butch" Otter was the first Governor in the nation to sue the federal government over provisions in nationwide health care reform. In August wolves were re-listed on the endangered list after a US District Judge ruled the federal government erred by delisting gray wolves in Idaho and Montana. A road permit ignited an uproar, with the first megaload ConocoPhillips trucks traveling along Highway 12 from Lewiston to Billings, Montana.
- 2011 The most hotly debated topic was education reform during the Legislative Session. There were three bills passed, one affecting teacher contracts and negotiations, one regarding performance pay, and one regarding technology and online classes for students. Opponents of the education reform laws organized and collected signatures to place referendums on the 2012 General Election Ballot. Corrections Corporation of America had numerous complaints about staffing and management of the private prison that they run for the State. Lewiston's only sawmill was acquired by on the the nations largest lumber manufacturers, Clearwater Paper for approximately \$30 million the week of Thanksgiving.
- 2012 The second Redistricting Commission produced unanimous support for a new 35 district legislative plan in 16 days, Plan L93. Hecla Mining Company announced in January that it would close the Lucky Friday silver mine in Mullan for a year to clean its main shaft as required by federal regulators. Job losses had a significant impact on the local economy. On February 3rd, Micron Technology Chairman and CEO Steve Appleton died in a small plan accident in Boise. Voters at the 2012 General Election voted on three referendums to reject the education laws that were passed by the Legislature, all three laws were rejected. In December Idaho Falls based Melaleuca broke ground on a new 371,000 square foot headquarters.
- 2013 Idaho celebrates its Territorial Sesquicentennial 150 years since Abraham Lincoln created the Idaho Territory. In January, State Controller Brandon Woolf launched "Transparent Idaho," a webite that provides public access to a vast amount of state data. In compliance with the federal Affordable Care Act, Idaho launches Yourhealthidaho.org, the state's insurance exchange. Pete Cenarrusa, who served 9 terms in the Idaho House, and who was the Idaho Secretary of State for 36 years, died on September 29th. He is Idaho's longest serving elected official, representing the people of Idaho for 52 years.
- 2014 "Add the Words" activists, who seek to add the words "sexual orientation" and "gender identity" to the Idaho Human Rights Act, protest repeatedly throughout the legislative session. The Legislature passes two controversial bills – the "Ag-Gag" bill, and the "Guns on Campus" bill. The "Ag-Gag" bill is a legislative effort to prevent interference or injury to agricultural production. The "Guns on Campus" bill allows for the carrying of concealed weapons on college campuses. Governor C.L. "Butch" Otter signed both bills into law. Army Sgt. Bowe Bergdahl, of Sun Valley, was released from being a Taliban hostage on May 31st. District and circuit courts overturn Idaho's ban on gay marriage, which Idaho appeals to the US Supreme Court. Former Governor John V. Evans died on July 8th. Mr. Evans spent 32 years in public service, as an Idaho senator, as the Mayor of Malad, as Lieutenant Governor, and as Governor.



Presidential candidate Dwight Eisenhower and Governor Len Jordan pose at the Idaho State Capitol steps in front of the press and a sign that reads "Welcome IKE and Western Governors".

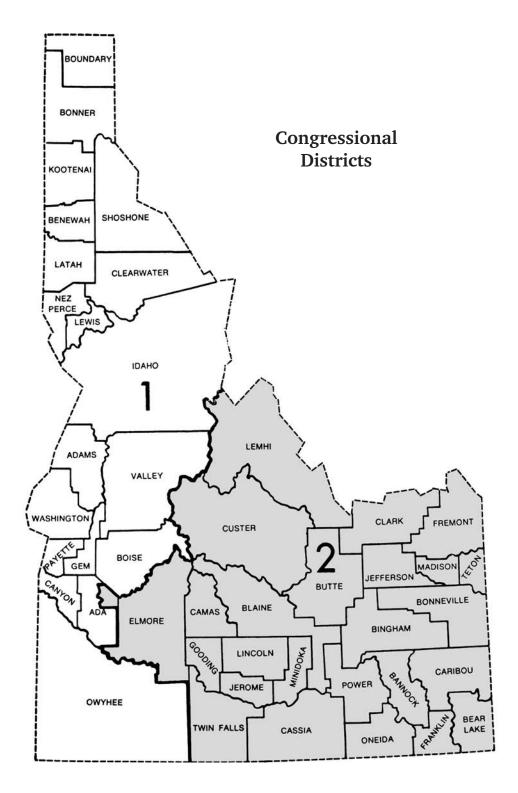
Photo Courtesy of Boise State University Library, Len Jordan collection

Federal Government



US Capitol Building

Photo courtesy of Architect of the Capitol



U.S. Congress

Article I of the U.S. Constitution states that, "All legislative Powers herein granted shall be vested in a Congress of the United States, which shall consist of a Senate and a House of Representatives." This bicameral legislature (a governing body with two houses) is the primary lawmaking body in the U.S. government. To solve problems, Members of Congress introduce legislative proposals called bills or resolutions. After considering these proposals Members vote to adopt or to reject them. Members of Congress also review the work of executive

Members of the Senate and of the House of Representatives are known respectively as senators and representatives. Each Member of Congress is elected by receiving the greatest number of votes in the general election. Senators are

United States Senator

- At least 30 years of age
- United States citizen for at least 9 years
- Must inhabit the state for which he or she is chosen
- Term off office 6 years

US Capitol Building

agencies to determine if they are following government policy, and may introduce new legislation based on what they discover.

Bills accepted by both houses of Congress and by the President become law. However, the President may veto a bill and return it to Congress. Congress then reviews the reasons for the rejection but may still act to pass the bill. The U.S. Constitution allows Congress to override the President's veto with a two-thirds majority vote of both the House and the Senate.

Members of Congress

elected for a period of six years, while representatives are elected for a period of two years. Furthermore, senators and representatives must meet the following minimum requirements:

United States Representative

- At least 25 years of age
- United States citizen for at least 7 years
- Must inhabit the state for which he or she is chosen
- Term off office 2 years

Photo courtesy of Architect of the Capitol





United States Senator Michael D. Crapo

Senator Crapo is serving his third term as a United States Senator from Idaho, having previously served three terms as Idaho's 2nd District Representative in the U.S. House of Representatives. Senator Crapo serves as Deputy Whip and Co-Chairman of the Congressional Sportsman's Caucus, and the Western Water Caucus. He is also a co-chair and founder of the Senate Nuclear Cleanup Caucus. Crapo is also the co-founder of the COPD Caucus, which focused on educating members of Congress about cardioobstructive pulmonary disease (COPD). In the 112th Congress, Senator Crapo serves on five committees. He serves on the Senate Finance Committee and three Finance subcommittees: Ranking Member

on the Subcommittee on Fiscal Responsibility and Economic Growth; member of the Subcommittee on Taxation and IRS Oversight; and member of the Subcommittee on International Trade, Customs and Global Competitiveness. He serves on the Senate Environment and Public Works Committee, along with three Subcommittees: Ranking Member on the Subcommittee on Superfund, Toxics and Environmental Health; Member, Subcommittee on Transportation and Infrastructure; and Member, Subcommittee on Water and Wildlife. He serves on the Senate Banking, Housing and Urban Affairs Committee, along with three Subcommittees: Ranking Member on the Subcommittee on Securities, Insurance and Investment; Member, Subcommittee on Financial Institutions and Consumer Protection; and Member, Subcommittee on Housing, Transportation and Community Development. He also serves on the the Budget Committee and Indian Affairs Committee.

Senator Crapo served six years as Idaho's 2nd District Representative in the U.S. House of Representatives and eight years in the Idaho State Senate before coming to the U.S. Senate. During his tenure in the U.S. House, he served on the House Commerce Committee, the House Resources Committee, and the House Agriculture Committee. In the State Senate, he represented Bonneville County, his home county, from 1984 to 1992. From 1988 to 1992, he served as the Senate President Pro Tempore, the chief elected officer in the State Senate.

Professionally, Senator Crapo was a partner in the law firm of Holden, Kidwell, Hahn & Crapo prior to his service in Congress. He is a member of the Idaho and California Bar Associations. Crapo received his Juris Doctorate cum laude from Harvard Law School in 1977, and he graduated summa cum laude from Brigham Young University in 1973 with a B.A. in political science. Following graduation from law school, Crapo served a one-year clerkship with the 9th Circuit Court of Appeals. Senator Crapo and his wife, Susan, have five children: Michelle, Brian, Stephanie, Lara and Paul, and three grandchildren: Michael, Ella and Anna.

Political Party: Republican Salary: \$174,000.00

Washington DC Office: 239 Dirksen Senate Office Bldg., Washington, D.C. 20510 Phone: (202) 224-6142

State Offices: 251 E Front Street, Suite 205, Boise 83702, (208) 334-1776; 610 W Hubbard, Suite 209, Coeur d'Alene 83814, (208) 664-5490; 410 Memorial Dr, Suite 204, Idaho Falls 83402, (208) 522-9779; 313 D Street, Suite 105, Lewiston 83501, (208) 743-1492; 275 S 5th Avenue, Suite 225, Pocatello 83201, (208) 236-6775; 202 Falls Ave, Suite 2, Twin Falls 83301, (208) 734-2515 **Website:** crapo.senate.gov

United States Senator James E. Risch

Senator James Risch is a rancher and attorney from Ada County. He attended the University of Idaho where he obtained his Bachelor of Science in Forestry in 1965. He continued his education at the University of Idaho, receiving his Juris Doctor in 1968. In 1970 and 1974 Senator Risch was elected as the Ada County Prosecuting Attorney; during this period he also taught law at Boise State University.

In 1974 Risch was elected to the Idaho State Senate, a position he held for 22 of the next 28 years. He spent 12 of those years as Majority Leader of the Idaho State Senate and six years as President Pro Tem. Risch was elected Lieutenant Governor of Idaho in November 2002. Jim Risch served as the 31st



Governor of Idaho. He was first elected to the U.S. Senate in 2008 and was re-elected for a second term in 2014.

Senator Risch is involved in many community activities. He is a member of the Idaho Cattleman's Association, National Cattleman's Beef Association, Idaho Bar Association, Ducks Unlimited, National Rifle Association, National Arbor Day Foundation, Congressional Sportsmen Foundation, and National Trust for Historic Preservation. He has also received many awards and honors including National Conference of State Legislators Leadership Award, Idaho Farm Bureau "Friend of Agriculture," NFIB Guardian of Small Business, U.S. Chamber of Commerce Spirit of Enterprise and is a member of the Idaho Republican Hall of Fame.

Jim has been married to his wife Vicki for more 45 years. They have three sons James, Jason and Jordan, as well as seven grandchildren. Senator Risch and Vicki live on a ranch outside of Boise and maintain an apartment in Washington, D.C.

Political Party: Republican Salary: \$174,000.00

Washington DC Office: 483 Russell Building, Washington DC 20510,

Phone: (202) 224-2752, Fax: (202) 224-2573

District Offices: 350 North 9th Street, Suite 302, Boise 83702, Phone: (208) 342-7985, Fax: (208) 343-2458; Harbor Plaza, Suite 213, 610 Hubbard, Coeur d'Alene 83814, Phone: (208) 667-6130, Fax: (208) 765-1743; 901 Pier View Dr, Suite 202A, Idaho Falls 83402, Phone: (208) 523-5541, Fax: (208) 523-9373; 313 D St, Suite 106, Lewiston 83501, Phone: (208) 743-0792, Fax: (208) 746-7275; 275 South 5th Ave, Suite 290, Pocatello 83201, Phone: (208) 236-6817, Fax: (208) 236-6820; 1411 Falls Avenue East, Suite 201, Twin Falls 83301, Phone: (208) 734-6780, Fax: (208) 734-3905 **Website:** www.risch.senate.gov



U.S. Congressman ~ District 1 Raúl Labrador

Raúl Rafael Labrador was born on December 8, 1967, in Carolina, Puerto Rico, as the only child of a single mother. At age 13 the small family moved Las Vegas, where his mom worked in the hospitality industry. Raúl graduated from Las Vegas High School, Brigham Young University and earned his law degree from the University of Washington.

After law school, Raúl and his family moved to his wife's native Idaho, where he established a law practice including immigration and criminal defense. In 2006, he was elected to the Idaho House of Representatives and became known as a steadfast advocate for free markets, limited government and civil liberties.

Raúl was elected to the U.S. House in 2010. He serves on the Natural Resources and Judiciary committees. He has fought for tax reform, fiscal responsibility, regulatory restraint, increased domestic energy production, transparency in government and the protection of civil and religious liberties. He is one of Congress' most important leaders on immigration reform, working to craft bipartisan solutions that would secure our borders and fix a broken immigration system.

In addition to his public service, Raúl's primary interest is spending time with his family. He and Rebecca Johnson Labrador have been married for more than 20 years and have five children: Michael, Katerina, Joshua, Diego, and Rafael. Their family is active in their church and community in Eagle, Idaho.

Political Party: Republican Salary: \$174,000.00

Washington DC Office: 1523 Longworth HOB, Washington DC 20515, Phone: (202) 225-6611, Fax: (202) 225-3029

District Offices: 1250 Ironwood Drive, #243, Coeur d'Alene ID 83814, Phone: (208) 667-0127, Fax: (208) 667-0310; 310 Main Street, Lewiston ID 83501, Phone: (208) 743-1388, Fax: (208) 743-0247; 33 E. Broadway Avenue, Meridian ID 83642, Phone: (208) 888-3188, Fax: (208) 888-0894 **Website:** labrador.house.gov

U.S. Congressman ~ District 2 Michael Simpson

Michael (Mike) K. Simpson is serving his eighth term in the House of Representatives for Idaho's Second Congressional District.

Mike serves on the House Appropriations Committee. He is the Chairman for the Subcommittee on Interior and Environment. He also serves on the Energy and Water Development Subcommittee and the Labor, Health and Human Services and Education Subcommittee. These committee's have jurisdiction over funding for a number of programs critical to Idaho, including the Department of Energy, the Department of the Interior, the Forest Service, our National Parks, the National Endowment for the Arts, and Smithsonian Institute. In addition to his responsibilities on the Appropriations Committee.



Simpson is one of the House's leading advocates for a new energy policy and a renewed commitment to research and development of improved nuclear energy technologies. Mike has also gained national attention for his bill to split the massive, overburdened 9th Circuit Court of Appeals as well as his bill, the Central Idaho Economic Development and Recreation Act which addresses the concerns of economic growth and stability for rural Idaho and resolves long time wilderness debate over the Boulder-White Clouds.

His political career began in 1980, when he was elected to the Blackfoot City Council. In 1984, he was elected to the Idaho Legislature where he served until 1998, the last six years serving as Speaker.

Simpson was born in Burley, Idaho and raised in Blackfoot. He graduated from Utah State University and Washington University School of Dental Medicine in St. Louis, Missouri. After graduation, he joined his father and uncle at the Simpson Family Dental Practice in Blackfoot.

Mike is an avid golfer and enjoys painting. He has been married to his wife Kathy for 40 years.

Political Party: Republican Salary: \$174,000.00

Washington DC Office: 2312 Rayburn House Office Building, Washington D.C. 20515, Phone: (202) 225-5531, Fax: (202) 225-8216

District Offices: 802 W Bannock, Suite 600, Boise 83702, Phone: (208) 334-1953, Fax: (208) 334-9533; 410 Memorial Drive, Suite 203, Idaho Falls 83402, Phone: (208) 523-6701, Fax: (208) 523-2384; 1341 Fillmore Street #202, Twin Falls 83301, Phone: (208) 734-7219, Fax: (208) 734-7244; 275 S 5th Ave #275, Pocatello 83201, Phone: (208) 233-2222, Fax: (208) 233-2095

Website: www.house.gov/simpson

Territorial Delegates to U.S. Congress 1863-1889

Name/Party*	Term of Office	Remarks
William H. Wallace (R)	02/01/1864 to 03/03/1865	Elected 1863
Edward D. Holbrook (D)	03/04/1865 to 03/03/1869	Elected 1864, 1866
Jacob K. Shafer (D)	03/04/1869 to 03/03/1871	Elected 1868
Samuel A. Merritt (D)	03/04/1871 to 03/03/1873	Elected 1870
John Hailey (D)	03/04/1873 to 03/03/1875	Elected 1872
Thomas W. Bennett	03/04/1875 to 06/23/1876	Elected 1874; election chal- lenged, unseated
Stephen S. Fenn (D)	06/23/1876 to 03/03/1879	Seated by Congress; elected 1876
George Ainslie (D)	03/04/1879 to 03/03/1883	Elected 1878, 1880
Theodore F. Singiser (R)	03/04/1883 to 03/03/1885	Elected 1882
John Hailey (D)	03/04/1885 to 03/03/1887	Elected 1884
Fred T. Dubois (D)	03/04/1887 to 07/03/1890	Elected 1886, 1888

Source: Biographical Directory of the American Congress

United States Senators

Position 1

r obidioni r		
George L. Shoup (R)	12/18/1890 to 03/03/1901	Elected by Legislature 1890, 1894
Fred T. Dubois (D - S.R.)	03/04/1901 to 03/03/1907	Elected by Legislature 1900
William E. Borah (R)	03/04/1907 to 01/19/1940	Elected by Legislature 1907, 1912; elected by voters 1918, 1924, 1930, 1936; died in office
John Thomas (R)	01/27/1940 to 11/10/1945	Appointed; elected 1940, 1942; died in office
Charles C. Gossett (D)	11/17/1945 to 11/5/1946	Appointed
Henry C. Dworshak (R)	11/6/1946 to 01/02/1949	Elected 1946
Bert H. Miller (D)	01/03/1949 to 10/08/1949	Elected 1948; died in office
Henry C. Dworshak (R)	10/14/1949 to 07/23/1962	Appointed; elected 1950, 1954, 1960; died in office
Len B. Jordan (R)	08/06/1962 to 01/02/1973	Appointed; elected 1962, 1966
James A. McClure (R)	01/03/1973 to 01/02/1991	Elected 1972, 1978, 1984
Larry E. Craig (R)	01/03/1991 to 01/02/2009	Elected 1990, 1996, 2002
James E. Risch	01/03/2009 to present	Elected 2008, 2014
Position 2		
William J. McConnell (R)	12/18/1890 to 03/03/1891	Elected by Legislature 1890
Fred T. Dubois (R)	03/04/1891 to 03/03/1897	Elected by Legislature 1891
Henry Heitfeld (P)	03/04/1897 to 03/03/1903	Elected by Legislature 1897
Weldon B. Heyburn (R)	03/04/1903 to 10/17/1912	Elected by Legislature 1903, 1909; died in office
Kirkland I. Perky (D)	11/18/1912 to 02/05/1913	Appointed
James H. Brady (R)	02/06/1913 to 01/12/1918	Elected by Legislature 1912; Elected by voters 1914; died in office
John F. Nugent (D)	01/22/1918 to 01/14/1921	Appointed; elected 1918; resigned
Frank R. Gooding (R)	01/15/1921 to 06/24/1928	Appointed; elected 1920, 1926; died in office
John Thomas (R)	06/30/1928 to 03/03/1933	Appointed; elected 1928

United States Senators (cont.)

Name/Party*	Term of Office	Remarks
James P. Pope (D)	03/04/1933 to 01/02/1939	Elected 1932
D. Worth Clark (D)	01/03/1939 to 01/02/1945	Elected 1938
Glen H. Taylor (D)	01/03/1945 to 01/02/1951	Elected 1944
Herman Welker (R)	01/03/1951 to 01/02/1957	Elected 1950
Frank Church (D)	01/03/1957 to 01/02/1981	Elected 1956; reelected 1962, 1968, 1974
Steven D. Symms (R)	01/03/1981 to 01/02/1993	Elected 1980; reelected 1986
Dirk Kempthorne (R)	01/03/1993 to 01/02/1999	Elected 1992
Michael Crapo (R)	01/03/1999 to present	Elected 1998; reelected 2004, 2010

United States Representatives

One At-large Representative (1890 – 1913)

Willis Sweet (R)	1890 to 1895	Elected 1890, 1892
Edgar Wilson (R)	03/04/1895 to 03/03/1896	Elected 1894
James Gunn (D-P)	03/04/1896 to 03/03/1899	Elected 1896
Edgar Wilson (D-SR)	03/04/1899 to 03/03/1901	Elected 1898
Thomas L. Glenn (D-P-SR)	03/04/1901 to 03/03/1903	Elected 1900
Burton L. French (R)	03/04/1903 to 03/03/1909	Elected 1902, 1904, 1906
Thomas L. Hamer (R)	03/04/1909 to 03/03/1911	Elected 1908
Burton L. French (R)	03/04/1911 to 03/03/1913	Elected 1910

Two At-large Representatives (1913 – 1919)

Addison T. Smith (R)	01/03/1913 to 01/02/1919	Elected 1912, 1914, 1916
Burton L. French (R)	01/03/1913 to 01/02/1915	Elected 1912
Robert M. McCracken (R)	01/03/1915 to 01/02/1917	Elected 1914
Burton L. French (R)	01/03/1917 to 01/02/1919	Elected 1916

District 1

Burton L. French (R)	03/04/1919 to 03/03/1933	Elected 1918, 1920, 1922, 1924, 1926, 1928, 1930
Compton I. White (D)	03/04/1933 to 01/02/1947	Elected 1932, 1934, 1936, 1938, 1940, 1942, 1944
Abe McGregor Goff (R)	01/03/1947 to 01/02/1949	Elected 1946
Compton I. White (D)	01/03/1949 to 01/02/1951	Elected 1948
John T. Wood (R)	01/03/1951 to 01/02/1953	Elected 1950
Gracie Pfost (D)	01/03/1953 to 01/02/1963	Elected 1952, 1954, 1956, 1958, 1960
Compton I. White, Jr (D)	01/03/1963 to 01/02/1967	Elected 1962, 1964
James A. McClure (R)	01/03/1967 to 01/02/1973	Elected 1966, 1968, 1970
Steven D. Symms (R)	01/03/1973 to 01/02/1981	Elected 1972, 1974, 1976, 1978
Larry E. Craig (R)	01/03/1981 to 01/02/1991	Elected 1980, 1982, 1986, 1988
Larry LaRocco (D)	01/03/1991 to 01/02/1995	Elected 1990, 1992
Helen Chenoweth (R)	01/03/1995 to 01/03/2001	Elected 1994, 1996, 1998
C.L. "Butch" Otter (R)	01/03/2001 to 01/03/2007	Elected 2000, 2002, 2004
Bill Sali (R)	01/03/2007 to 01/02/2009	Elected 2006
Walt Minnick (D)	01/03/2009 to 01/02/2011	Elected 2008
Raúl Labrador (R)	01/03/2011	Elected 2010, 2012, 2014

United States Representatives (cont.)

District 2

Name/Party*	Term of Office	Remarks
Addison T. Smith (R)	03/04/1919 to 03/03/1933	Elected 1918, 1920, 1924, 1926, 1928, 1930
Thomas C. Coffin (D)	03/04/1933 to 06/08/1934	Elected 1932; died 6/8/1934
D. Worth Clark (D)	01/03/1935 to 01/03/1939	Elected 1934, 1936
Henry C. Dworshak (R)	01/03/1939 to 01/02/1947	Elected 1938, 1940, 1942
John Sanborn (R)	01/03/1947 to 01/02/1951	Elected 1938, 1940
Hamer Budge (R)	01/03/1951 to 01/02/1961	Elected 1950, 1952, 1954, 1956, 1958
Ralph R. Harding (D)	01/03/1961 to 01/02/1965	Elected 1960, 1962
George V. Hansen (R)	01/03/1965 to 01/02/1969	Elected 1964, 1966
Orval Hansen (R)	01/03/1969 to 01/02/1975	Elected 1968, 1970, 1972
George V. Hansen (R)	01/03/1975 to 01/02/1985	Elected 1974, 1976, 1978, 1980, 1982
Richard Stallings (D)	01/03/1985 to 01/02/1993	Elected 1984, 1986, 1990
Michael Crapo (R)	01/03/1993 to 01/02/1999	Elected 1992, 1994, 1996
Michael Simpson (R)	01/03/1999 to present	Elected 1998, 2000, 2002, 2004, 2006, 2008, 2010, 2012, 2014

*Party Designations: (R) Republican; (D) Democrat; (S.R.) Silver Republican; (P) Populist

Sea Plane at Dover Bay

Photo courtesy of Idaho Tourism

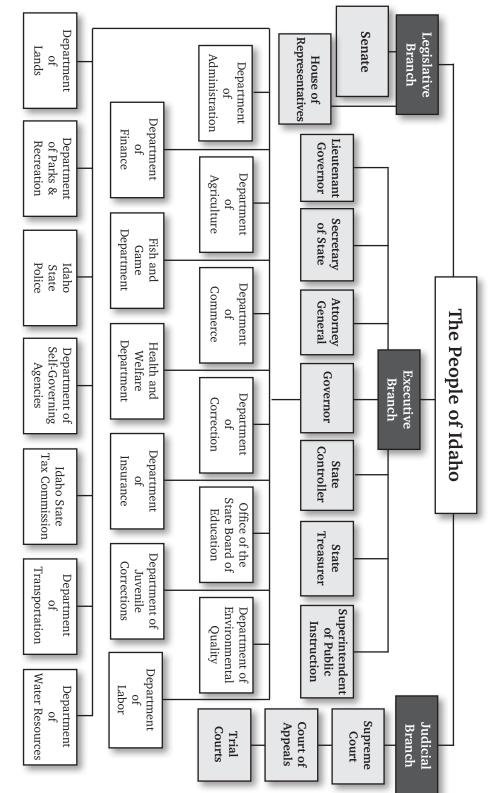


Executive Branch



Governor's Office

Photo courtesy of Taner Oz



Shading indicates elective offices

Qualifications of Executive Officers

All executive officers are elected by the greatest number of voters, to a four year term. He or she must be a U.S. citizen, and must be a resident of Idaho for at least 2 years.

Other mimimum qualifications for executive officers are:

Governor

30 Years Old

Lieutenant Governor

30 Years Old

Secretary of State

25 Years Old

State Controller

25 Years Old

State Treasurer

25 Years Old

Attorney General

- 25 Years Old
- Admitted to the practice of law in Idaho

Superintendent of Public Instruction

- 25 Years Old
- Have a bachelor's degree from an accredited college or university

Photo courtesy of Idaho Tourism





Governor C.L. "Butch" Otter

C.L. "Butch" Otter became only the second person ever elected to a third consecutive term as Governor of Idaho on November 4, 2014. He previously served three terms in Congress representing Idaho's 1st District (2001-2006). Governor Otter is a father of four and grandfather of seven. He is married to the former Lori Easley. They live on their ranch near Star.

Governor Otter was born in Caldwell on May 3, 1942. He graduated from St. Teresa's Academy (now Bishop Kelly High School) in Boise, attended Boise Junior College (now Boise State University), and received a Bachelor of Arts degree in Political Science from the College of Idaho in 1967.

He served honorably in the Idaho Army National Guard's 116th Armored Cavalry from 1968 to 1973, and later was awarded honorary doctorates from Mindanao State University in the Philippines and Albertson College of Idaho in Caldwell.

Governor Otter's 30-year career in business included membership on the Board of Directors of J.R. Simplot Company. He also served as Director of the Food Products Division, President of Simplot Livestock, and President of Simplot International. He retired in 1993.

Governor Otter previously was elected to four terms as Idaho's Lieutenant Governor. He served 14 years in that office — longer than anyone in Idaho history. He also represented the people of Canyon County in the Idaho House of Representatives for two terms (1973-1976), was on the Idaho Republican Party Central Committee and was Chairman of the Canyon County Republican Party.

Governor Otter is a member of the Roman Catholic Church, the National Rifle Association, the Maple Grove State Grange, the Idaho Cowboys Association, the American Legion, Idaho 4-H Million Dollar Club, a Grand Slam member of Ducks Unlimited, and a lifetime member of Safari Club International.

Address: 700 W Jefferson Street, Suite W-223, PO Box 83720, Boise, ID 83720-0034 Phone: (208) 334-2100 Fax: (208) 854-3036

Website: gov.idaho.gov

Political Party: Republican Salary: \$120,785.00

Duties: The governor is vested with the supreme executive power in the state. He appoints department heads and members of boards and commissions. The governor issues executive orders which have the force and effect of law. The governor drafts and recommends a budget to the state legislature. On extraordinary occasions the governor can convene special sessions of the legislature. He must give final approval, by signing bills passed by the legislature. He has the power to veto bills but must list his objections. The legislature can override a veto by a two-thirds vote of each chamber. The governor is commander-in-chief of the military forces, except when they are called into actual service of the United States. He is President of the Board of Examiners and Chairman of the Board of Land Commissioners.

Lieutanant Governor Brad Little

Brad Little was appointed Lieutenant Governor by Governor C.L. "Butch" Otter on January 6, 2009, elected to the position in November 2010, and reelected in November 2014.

A native of Emmett in Gem County, Idaho, Little holds a Bachelor of Science in Agribusiness from the University of Idaho. He is the third-generation owner of a cattle, farming and investment business in Idaho's Treasure Valley.

Little previously served in the Senate for four terms (2001 through early 2009), where he was elected Majority Caucus Chairman in 2003.

Little is a former chairman of the Idaho Association of Commerce and Industry (IACI), American Land and

Resources Foundation and Idaho Business Week Foundation, and is past-president of the Idaho Wool Growers Association. He has served as vice-chairman of the Idaho Community Foundation and the Emmett Schools Foundation, and held a board position on the High Country News Foundation and the University of Idaho Foundation. He currently serves on the board of directors of a small Boise-based manufacturing company, as well as the State Capitol Commission, the Leadership in Nuclear Energy Commission 2.0 and the Idaho Credit Rating Enhancement Committee.

Little received the Pat Harwood award in 2006 for his contributions to the future of Idaho's business environment.

Brad and his wife Teresa (a native of Weiser, Idaho) have two married sons and (at the time of printing) four grandchildren.

Address: 700 W Jefferson Street, Suite E-219, PO Box 83720, Boise, ID 83720-0057 Phone: (208) 334-2200 Fax: (208) 334-3259

Website: lgo.idaho.gov

Political Party: Republican Salary: \$42,275.00

Duties: Presides over the Senate, stands first in line of succession to the Governor, and is Acting Governor when the Governor is physically outside the state or otherwise unable to serve. Elected constitutional official, Article IV, Section 1. Title 67, Chapter 8, *Idaho Code*.





Secretary of State Lawerence Denney

Lawerence Denney was sworn in as Idaho's twenty-seventh Secretary of State on January 5, 2015.

A life-long Idahoan, Lawerence's life experiences helped him develop a strong work ethic. Upon graduation from Midvale (Idaho) High School, Lawerence continued his education at the University of Idaho graduating with a Bachelor of Science degree in Agricultural Economics. Following graduation he served in the U.S. Army during the Vietnam War and received the Bronze Star.

After serving his country, Lawerence worked in the timber and mining industry as well as owned and worked the family farm with his wife, Donna. They raised four children (Toni, Jennifer, Stephanie, and

Michael). In addition, they have eight grandchildren.

While their children were growing up, he enjoyed working with young people (coaching track and boys basketball) from the communities of Cambridge and Midvale. During the early 1980's, he drove the school bus to the ski lodge at Hitt Mountain and taught many young people to ski. Lawerence served as EMT and volunteer fireman for many years. He has been an active member of his church, serving on many of their boards.

In 1990 Lawerence began his tenure in the Idaho House of Representatives with his election as State Representative from District 13. Beginning in 1996, he represented District 9, until his election as Secretary of State. In 1998 he embarked on his leadership career serving as Assistant Majority Leader in 1998 (two terms), Majority Leader in 2002 (two terms), and three terms as Speaker starting in 2006. Following his tenure as Speaker, he served as a member of the House Resources and Conservation Committee serving as Chairman for one term (2012-2014).

Lawerence was named recipient of the Idaho Republican Party Outstanding Administrator for 2014, Idaho Republican Party Outstanding Republican Legislator for 2012, Cornerstone Institute's Cornerstone Statesman for 2006, Idaho Freedom Foundation's Friend of Freedom Innovation Award for 2013, Idaho Chooses Life's Friend for Life Award, and selected several times as a Friend of Agriculture by the Idaho Farm Bureau.

Address: 700 W Jefferson Street, Suite E-205, PO Box 83720, Boise, ID 83720-0080 Phone: (208) 334-2300 Fax: (208) 334-2282

Website: www.sos.idaho.gov

Political Party: Republican Salary: \$102,667.00

Duties: Member of Board of Land Commissioners, Board of Examiners, chairman of the Board of Canvassers; Chief Elections Officer; keeper of the Great Seal of the State. Prepares the Session Laws, file all bills of the Legislature, file proclamations, Executive Orders of the Governor, extraditions, tort claims, and miscellaneous legislative and executive documents. He compiles, publishes and administers the election laws and election calendar, certifies abstracts of votes from counties, and issues certificates of election. Administers the "Sunshine Law" for campaign financing and lobbyist activity disclosure. The Secretary of State's office files business registrations, UCC financing statements, trademarks, service marks and notary public appointments, administers the Health Care Directive Registry, Will Registry and the Address Confidentiality Program.

Executive

State Controller Brandon D. Woolf

Brandon D Woolf, Idaho's 21st State Controller and youngest statewide elected official, grew up and attended schools in Preston, Idaho, graduated from Utah State University with a Bachelor of Arts in Political Science (Cum Laude) and a minor in Dutch, and earned a Master of Business Administration from Boise State University.

In 1994 he married Janalee Balls, who also hails from Preston. They have three children and are active members of The Church of Jesus Christ of Latter-day Saints. Brandon, an Eagle Scout, is also active in his church's youth programs and was called to serve in a church leadership position in 2011.

Brandon started as an intern in the State Controller's Office in 1997. He rose through the

ranks quickly serving in a variety of leadership positions. Following his appointment to the post of State Controller in 2012, he was elected by the citizens of Idaho to serve a full term of office in 2014.

As your State Controller, Brandon has spearheaded efforts to improve citizen access to government records, launched a comprehensive state financial transparency website, Transparent Idaho (http://Transparent.Idaho.gov), and endeavored to modernize the state's fiscal systems.

Brandon is a member of the Government Finance Officers Association (GFOA) and the National Association of State Auditors, Comptrollers and Treasurers (NASACT). He chairs the National Association of State Comptrollers (NASC) Site Committee, and also serves on the organization's Financial Management and Inter-Governmental Affairs Committee.

Address: 700 W State Street, PO Box 83720, Boise, ID 83720-0011 Phone: (208) 334-3100 Fax: (208) 334-2671

Website: www.sco.idaho.gov and Transparent.Idaho.gov

Political Party: Republican Salary: \$102,677.00

Duties: The duties of the State Controller are enumerated in Article IV, Section 1 of the Constitution of the State of Idaho, and within Title 67, Chapter 10 *Idaho Code*. As the chief fiscal officer of state government, the Controller manages Idaho's fiscal affairs, which includes paying all obligations of the state, processing payroll for all state employees, publishing Idaho's Comprehensive Annual Financial Report (CAFR), as well as maintaining the centralized financial management reporting and accounting systems. He is the ex-officio Secretary of the Board of Examiners, a member of the Board of Land Commissioners, a member of the Idaho Deferred Compensation Board, and serves on the State Board of Canvassers. He also manages the state government's largest data center, serves as chairman of the Idaho Technology Authority (ITA), and sits as an advisor to the Commissioners of the Idaho Food Quality Assurance Institute and is Idaho's State Social Security Administrator.





State Treasurer Ron Crane

Ron G. Crane was born in Nampa, Idaho. He is a graduate of Nampa Christian High School and later graduated from college with an Associate's Degree. He received an honorary doctorate from Ohio Christian University in 2008. He served as a member in the Idaho National Guard from 1971–1977, receiving recognition as Idaho's Soldier of the Year in 1975.

As State Treasurer, Mr. Crane is responsible for management of both the state and local government investment pools with a daily balance in excess of \$3.2 billion dollars. He directs receipt of all state monies, the accounting and disbursement of public funds, and invests general account and pooled agency cash in various fixed income securities to produce significant new non-tax revenue for the State of Idaho. He oversees issuance of instruments of state debt and

pays all warrants issued by the State Controller's Office. He also directs the investments of the Idaho Millennium Fund and the Idaho Millennium Permanent Endowment Fund.

The Treasurer is the unclaimed property administrator for the State of Idaho. He was elected president of the National Association of Unclaimed Property Administrators (NAUPA) in 2010.

As Treasurer, Mr. Crane is a member of the State Board of Canvassers, administrator of the Local Government Investment Pool, custodian of Idaho Endowment Funds, custodian of Worker's Compensation security deposits made by insurance companies, administrator of the Underground Storage Tank Upgrade Assistance Account, and is an ex-officio advisor to the Idaho Housing and Finance Association. He is chairman of the College Savings Plan advisory board, Chairman of the Idaho Bond Bank Authority and Chairman of the Idaho Credit Rating Enhancement Committee. He received a national award from the US Small Business Administration for innovative programs that provide capital to Idaho small businesses by founding the Prime Rate Loan Program known as "Idaho Prime."

Prior to his election as Treasurer in 1998, Mr. Crane served 16 years in the Idaho House of Representatives. While there, he chaired the House State Affairs Committee for 4 years and the Business Committee for 7 years. He also served as co-chairman of the Interim Committee on Electrical Restructuring. During his public service, he received the Guardian of Small Business Award from NFIB and the Legislative Champion of the Family Award.

Mr. Crane started his own successful business, Crane Alarm Service, in 1979. Today, Crane Alarm is one of the oldest and largest alarm companies in Idaho. He is a member of the Nampa and Caldwell, Idaho Chambers of Commerce, was a founding member of the Lifeline Crisis Pregnancy Center, and served on the board of trustees for Nampa Christian Schools.

Mr. Crane has been married to his wife, Cheryl, since 1969. They have six children, four girls and two boys, and nine grandchildren. The Cranes reside in Nampa, Idaho.

Address: 700 W Jefferson Street, Suite E-102, PO Box 83720, Boise, ID 83720-0091 Phone: (208) 334-3200 Fax: (208) 332-2950

Website: sto.idaho.gov

Political Party: Republican Salary: \$102,667.00

Duties: The State Treasurer operates as the central chief fiscal officer and banker of monies collected by Idaho. The Treasurer is responsible for managing more than \$3 billion dollars. The Treasurer's Office also acts as the state's bank, receiving and disbursing all monies. The Office invests idle state monies and funds for local government and state agencies. The Idaho State Treasurer's Office also administers the Idaho Millennium Fund, the College Savings Program and the Idaho Prime Loan Program.

Attorney General Lawrence G. Wasden

Lawrence Wasden is Idaho's 32nd Attorney General. He was elected to his fourth term on November 4, 2014, and is the longest serving attorney general in the state's history.

Mr. Wasden has dedicated most of his professional career to public service. He started working in the Attorney General's Office in 1989, when he was appointed as a Deputy Attorney General and assigned to the Idaho State Tax Commission. He was promoted to Deputy Chief of Staff, then later to Chief of Staff. He was first elected Attorney General in 2002.

Before serving in the Attorney General's Office, Mr. Wasden was a Deputy Prosecuting Attorney in Canyon County and the Prosecuting Attorney in Owyhee County.

Throughout his career, AG Wasden has been recognized for his leadership in the legal profession, public health, protecting children and consumers of all ages, prosecuting public corruption cases and promoting open and transparent government.

Mr. Wasden is currently the Chair of the Conference of Western Attorneys General and a past President of the National Association of Attorneys General. In his role with the Conference of Western Attorneys General, AG Wasden has been active in the Alliance Partnership, a program devoted to strengthening and reforming the justice system in Mexico.

AG Wasden served for more than a decade on the Board of Directors of the American Legacy Foundation, a nonprofit created in the wake of the national tobacco settlement. Recognizing Mr. Wasden's service, the Foundation donated \$350,000 to the University of Idaho College of Law to create a scholars program in his name.

In 2007, Mr. Wasden received "The People First" Award from the Idaho Newspaper Foundation for his work to promote and educate government officials, media and citizens about Idaho's Open Meeting Law and Public Records Law.

AG Wasden earned his J.D. from the University of Idaho and was admitted to the Idaho State Bar in 1985. He earned his Bachelor of Arts in political science from Brigham Young University in 1982.

Mr. Wasden is a founding member, and past chairman, of the Government and Public Lawyers Section of the Idaho State Bar. He also serves on the University of Idaho College of Law Advisory Board.

Lawrence and Tracey Wasden were married in 1980 and live in Nampa, Idaho. They are proud parents of four children and eight grandchildren.

Address: 700 W Jefferson Street, Suite C-210, PO Box 83720, Boise, ID 83720-0010 Phone: (208) 334-2400 Fax: (208) 854-8071

Website: www.ag.idaho.gov

Political Party: Republican Salary: \$124,000

Duties: The Attorney General is Idaho's chief legal officer and is responsible for advising and representing state officers and agencies in legal matters. He issues written opinions on important legal questions at the request of designated government officials. He represents the State of Idaho in all federal and state courts, including all criminal appellate work. In addition to his legal duties, he serves as a member of the State Board of Land Commissioners and the State Board of Examiners.





Superintendent of Public Instruction Sherri Ybarra

Sherri Ybarra is the newly elected Superintendent of Public Instruction and has nearly two decades of service in the field of education. Her extensive experience includes eleven years as a classroom teacher, and six years in the administrative arena as an Assistant Principal and Principal. At the time she was elected as Idaho's Superintendent of Public Instruction, she had been serving at the District Office level as a Federal Programs Director and Curriculum Director. She has been recognized and awarded the district's "Outstanding Educator Award," twice. She has written numerous grant proposals, acquiring funding for such educational advancements as technology, 21st century learning labs, and STEM projects.

Her academic career includes a Bachelor of Arts in Elementary Education, an Master of Arts in Educational Leadership and an Ed. S.E.D., with an emphasis in the Superintendency. Sherri is also working on her Ed. D. in Education.

An important aspect of her life is her family—her husband (a Federal Police Officer) and son (who attends public schools and plays baseball) and one dog, named Peanut.

Address: 650 W State Street, Rm 200, PO Box 83720, Boise, ID 83720-0027 Phone: (208) 332-6800 Fax: (208) 334-2228

Internet: www.sde.idaho.gov

Political Party: Republican Salary: \$102,667.00

Duties: She serves as an ex -officio member of the State Board of Education and serves on the Board of Land Commissioners. She serves as chief executive officer of the State Department of Education and exercises general supervision of the Department. The State Superintendent provides technical and professional assistance and advice to all school districts in reference to all aspects of education including finances, buildings, equipment, administration, organization of school districts, curriculum and instruction, transportation of pupils and interpretation of school laws and state regulations.

State Executive Officers Party designations: (R) Republican; (D) Democrat; (S.R.) Silver Republican; (P) Populist

Governors Territorial Government (1863 – 1890)

Name	Appointed
Wallace, William H	03/10/1863
Lyon, Caleb	02/26/1864
Ballard, David M.	04/10/1866
Bard, Samuel	03/30/1870
Marston, Gilman	06/07/1870
Connor, Alexander H.	01/12/1871
Bowen, Thomas M.	04/19/1871
Bennett, Thomas W.	10/24/1871
Thompson, David P.	12/16/1875
Brayman, Mason	07/24/1876
Hoyt, John P.	08/07/1878
Neil, John B.	07/12/1880
Irwin, John N.	03/02/1883
Bunn, William M.	03/26/1884
Stevenson, Edward A.	09/29/1885
Shoup, George L.	04/01/1889

State Government (1890 through present)

Name/Party	Term of Office	Remarks
Shoup, George L. (R)	10/1890 to 12/1890	Elected 1890; resigned to become U.S. Senator
Willey, N.B. (R)	12/1890 to 01/1893	Succeeded to office
McConnell, William J. (R)	01/1893 to 01/04/1897	Elected 1892; reelected 1894
Steunenberg, Frank (P, D)	01/04/1897 to 01/07/1901	Elected 1896; reelected 1898
Hunt, Frank W. (D)	01/07/1901 to 01/05/1903	Elected 1900
Morrison, John T. (R)	01/05/1903 to 01/02/1905	Elected 1902
Gooding, Frank R. (R)	01/03/1905 to 01/04/1909	Elected 1904; reelected 1906
Brady, James H. (R)	01/04/1909 to 01/02/1911	Elected 1908
Hawley, James H. (R)	01/02/1911 to 01/06/1913	Elected 1910
Haines, John M. (R)	01/06/1913 to 01/04/1915	Elected 1912
Alexander, Moses (D)	01/04/1915 to 01/06/1919	Elected 1914; reelected 1916
Davis, D.W. (R)	01/06/1919 to 01/01/1923	Elected 1918; reelected 1920
Moore, Charles C. (R)	01/01/1923 to 01/03/1927	Elected 1922; reelected 1924
Baldridge, H.C. (R)	01/03/1927 to 01/05/1931	Elected 1926; reelected 1928
Ross, C. Ben (D)	01/05/1931 to 01/04/1937	Elected 1930; reelected 1932, 1934
Clark, Barzilla W. (D)	01/04/1937 to 01/02/1939	Elected 1936
Bottolfsen, C.A. (R)	01/01/1939 to 01/06/1941	Elected 1938
Clark, Chase A. (D)	01/06/1941 to 01/04/1943	Elected 1940
Bottolfsen, C.A. (R)	010/4/1943 to 01/01/1945	Elected 1942
Gossett, Chas. C. (D)	01/01/1945 to 11/17/1945	Elected 1944; resigned 11/17/1945
Williams, Arnold (D)	11/17/1945 to 01/06/1947	Succeeded to office
Robins, Dr. C.A. (R)	01/06/1947 to 01/01/1951	Elected 1946
Jordan, Len B. (R)	01/01/1951 to 01/03/1955	Elected 1950
Smylie, Robert E. (R)	01/03/1955 to 01/02/1967	Elected 1954; reelected 1958, 1962

Name/Party	Term of Office	Remarks
Samuelson, Don (R)	01/02/1967 to 01/04/1971	Elected 1966
Andrus, Cecil D. (D)	01/04/1971 to 01/24/1977	Elected 1970; reelected 1974; resigned 01/24/1977
Evans, John V. (D)	01/24/1977 to 01/05/1987	Succeeded to office; Elected 1978; reelected 1982
Andrus, Cecil D. (D)	01/05/1987 to 01/02/1995	Elected 1986; reelected 1990
Batt, Phil (D)	01/02/1995 to 01/04/1999	Elected 1994
Kempthorne, Dirk (R)	01/04/1999 to 05/26/2006	Elected 1998; reelected 2002
Risch, James (R)	05/26/2006 to 01/01/2007	Succeeded to office
C.L. "Butch" Otter (R)	01/01/2007 to present	Elected 2006; reelected 2010, 2014

Governors (continued)

Lieutenant Governors State Government (1890 through present)

Name/Party	Term of Office	Remarks
Willow N.D. (D)	12/1890	Appointed to succeed
Willey, N.B. (R)	12/1090	Governor Shoup
Gray, John S. (R)	12/1890 to 01/02/1893	Pres. Pro-Tempore
Gray, John S. (K)	12/1890 10 01/02/1893	became Lt. Governor
Willis, F.B. (R)	01/02/1893 to 01/07/1895	Elected 1892
Mills, F.J. (R)	01/07/1895 to 01/04/1897	Elected 1894
Moore, George F. (P, D)	01/04/1897 to 01/02/1899	Elected 1896
Hutchinson, J.H. (S.R., D)	01/02/1899 to 01/07/1901	Elected 1898
Terrell, Thomas F. (D)	01/07/1901 to 01/05/1903	Elected 1900
Stevens, James M. (R)	01/05/1903 to 01/02/1905	Elected 1902
Steeves, Burpee L. (R)	01/02/1905 to 01/07/1907	Elected 1904
Burrell, Ezra A. (R)	01/07/1907 to 01/04/1909	Elected 1906
Sweetser, Lewis H. (R)	01/04/1909 to 01/06/1913	Elected 1908: reelected 1910
Taylor, Herman H. (R)	01/06/1913 to 01/01/1917	Elected 1912; reelected 1914
Parker, Ernest L. (D)	01/01/1917 to 01/06/1919	Elected 1916
Moore, C.C. (R)	01/06/1919 to 01/01/1923	Elected 1918; reelected 1920
Baldridge, H.C. (R)	01/01/1923 to 01/03/1927	Elected 1922; reelected 1924
Hailey, O.E. (R)	01/03/1927 to 01/07/1929	Elected 1926
Kinne, W.B. (R)	01/07/1929 to 09/30/1929	Elected 1928; died in office
Hailey, O.E. (R)	01/03/1927 to 01/07/1929	Appointed to fill vacancy
Mix, G.P. (D)	01/05/1931 to 01/02/1933	Elected 1930
Hill, George E. (D)	01/02/1933 to 01/07/1935	Elected 1932
Mix, G.P. (D)	01/07/1935 to 01/03/1937	Elected 1934
Gossett, Charles C. (D)	01/03/1937 to 01/02/1939	Elected 1936
Whitehead, Donald S. (R)	01/02/1939 to 01/06/1941	Elected 1938
Gossett, Charles C. (D)	01/06/1941 to 01/04/1943	Elected 1940
Nelson, Edwin (R)	01/04/1943 to 01/01/1945	Elected 1942
		Elected 1944, succeeded to
Williams, Arnold (D)	01/01/1945 to 11/17/1945	governor upon resignation of
		Charles C. Gossett
McCabe, A.R. (D)	03/20/1946 to 01/06/1947	Appointed to fill vacancy
Whitehead, Donald S. (R)	01/06/1947 to 01/01/1951	Elected 1946
Deal, Edson H. (R)	01/01/1951 to 01/03/1955	Elected 1950
Larsen, J. Berkeley (R)	01/03/1955 to 01/05/1959	Elected 1954
Drevlow, W.E. (D)	01/5/1959 to 01/2/1967	Elected 1958; reelected 1962

Lieutenant Governors (contin

Name/Party	Term of Office	Remarks
Murphy, Jack M. (R)	01/2/1967 to 01/06/1975	Elected 1966; reelected 1970
Evans, John V. (D)	01/6/1975 to 01/24/1977	Elected 1974, succeeded to governor upon resignation of Cecil D. Andrus
Murphy, William J. (D)	01/28/1977 to 01/01/1979	Appointed to fill vacancy
Batt, Philip E. (R)	01/01/1979 to 01/03/1983	Elected 1978
Leroy, David H. (R)	01/03/1983 to 01/05/1987	Elected 1982
Otter, C.L. "Butch" (R)	01/05/1987 to 01/03/2001	Elected 1986; reelected 1990, 1994, 1998; resigned 01/03/2001
Riggs, Jack (R)	01/30/2001 to 01/6/2003	Appointed to fill vacancy
Risch, James (R)	01/06/2003 to 05/26/2006	Elected 2002, succeeded to governor upon resignation of Dirk Kempthorne
Ricks, Mark (R)	06/15/2007 to 01/01/2007	Appointed to fill vacancy
Risch, James (R)	01/01/2007 to 01/02/2009	Elected 2006
Little, Brad (R)	01/06/2009 to present	Appointed to fill vacancy; Elected 2010; reelected 2014

Secretaries of State Territorial Government (1863 – 1890)

Name	Appointed
Daniels, William B.	03/10/1863
Smith, C. DeWitt	07/04/1864
Gilson, Horace G.	09/04/1865
Howlett, S.R.	07/26/1866
Curtis, Edward J.	05/04/1869, reappointed 02/05/1874
Sidebotham, Robert A.	04/29/1878
Singiser, Theodore F.	12/22/1880
Curtis, Edward L.	03/03/1883
Pride, David P.B.	07/02/1884
Curtis, Edward J.	02/12/1885, reappointed 02/12/1889

State Government (1890 through present)

Name/Party	Term of Office	Remarks
Pinkham, A.J. (R)	01/05/1891 to 01/02/1893	Elected 1890
Curtis, J.F. (R)	01/02/1893 to 01/07/1895	Elected 1892
Garrett, I.W. (R)	01/07/1895 to 01/04/1897	Elected 1894
Lewis, George (P-D)	01/04/1897 to 01/02/1899	Elected 1896
Patrie, M.A. (R)	01/02/1899 to 01/07/1901	Elected 1898
Bassett, Charles (S.RD)	01/07/1901 to 01/05/1903	Elected 1900
Gibson, Will H. (R)	01/05/1903 to 01/07/1907	Elected 1902; reelected 1904
Lansdon, Robert (R)	01/07/1907 to 01/02/1911	Elected 1906; reelected 1908
Gifford, Wilford L. (R)	01/02/1911 to 01/04/1915	Elected 1910; reelected 1912
Barker, George R. (R)	01/04/1915 to 01/01/1917	Elected 1914
Dougherty, William T. (D)	01/01/1917 to 01/06/1919	Elected 1916
Jones, Robert O. (R)	01/06/1919 to 01/01/1923	Elected 1918; reelected 1920
Jeter, F.A. (R)	01/01/1923 to 01/03/1927	Elected 1922; reelected 1924
Lukens, Fred E. (R)	01/03/1927 to 01/02/1933	Elected 1926; reelected 1928, 1930

Secretaries of State (continued)

Name/Party	Term of Office	Remarks
Girard, Franklin (D)	01/02/1933 to 01/03/1937	Elected 1932; reelected 1934
Masters, Ira H. (D)	01/03/1937 to 01/02/1939	Elected 1936
Curtis, George H. (D)	01/02/1939 to 01/01/1945	Elected 1938; reelected 1940, 1942
Masters, Ira H. (D)	01/01/1945 to 01/06/1947	Elected 1944
Price, J.D. (Cy) (R)	01/06/1947 to 01/01/1951	Elected 1946
Masters, Ira H. (D)	01/01/1951 to 02/19/1956	Elected 1950; reelected 1954; died in office
Young, James H. (R)	02/27/1956 to 01/05/1959	Appointed to fill vacancy
Williams, Arnold (D)	01/05/1959 to 03/29/1966	Elected 1958; reelected 1962; resigned 03/29/1966
Clapp, Louis E. (D)	03/29/1966 to 01/02/1967	Appointed to fill vacancy
Deal, Edson H. (R)	01/02/1967 to 04/22/1967	Elected 1966; died in office
Cenarrusa, Pete T. (R)	05/01/1967 to 01/06/2003	Appointed to fill vacancy; Elected 1970; reelected 1974, 1978, 1982, 1986, 1990, 1994, 1998
Ysursa, Ben (R)	01/06/2003 to 01/05/2015	Elected 2002; reelected 2006, 2010
Denney, Lawerence (R)	01/05/2015 to present	Elected 2014

Auditors and Controllers Territorial Government (1863 – 1890)

Name	Appointed
Bacon, John M.	07/23/1863
Lamkin, Benjamin F.	09/23/1863, reappointed 02/06/1864, 12/23/1864
Lane, Horace B.	01/27/1867
Bishop, William R.	05/14/1867
Cram, Daniel	01/01/1868, reappointed 01/16/1869, 01/16/1871, 01/06/1873
Perrault, Joseph	01/15/1875, reappointed 01/15/1877
Onderdonk, James L.	02/14/1881, reappointed 02/14/1883
Moody, Silas W.	02/07/1885
Wickersham, J.H.	02/11/1887, reappointed 02/08/1889

State Government (1890 through present)

Name/Party	Term of Office	Remarks
Moody, Silas W. (R)	01/05/1891 to 01/02/1893	Elected 1890
Ramsey, Frank C. (R)	01/02/1893 to 01/07/1897	Elected 1892; reelected 1894
Anderson, J.H. (P-D)	01/07/1897 to 01/02/1899	Elected 1896
Sinclair, Bartlett (R)	01/02/1899 to 01/07/1901	Elected 1898
Jones, E.W. (P-D-S.R.)	01/07/1901 to 01/05/1903	Elected 1900
Turner, Theo (R)	01/05/1903 to 01/02/1905	Elected 1902
Bragaw, Robert S. (R)	01/02/1905 to 01/04/1909	Elected 1904; reelected 1906
Taylor, S.D. (R)	01/04/1909 to 01/06/1913	Elected 1908; reelected 1910
Huston, Fred L. (R)	01/06/1913 to 01/01/1917	Elected 1912; reelected 1914
Van Deusen, Clarence (D)	01/01/1917 to 01/06/1919	Elected 1916
Gallett, Edward G. (R)	01/06/1919 to 01/02/1933	Elected 1918; reelected 1920, 1922, 1924, 1926, 1928, 1930

Name/Party	Term of Office	Remarks
Parsons, Harry C. (D)	01/02/1933 to 01/02/1939	Elected 1932; reelected 1934, 1936
Wright, Calvin E. (D)	01/02/1939 to 01/01/1945	Elected 1938; reelected 1940, 1942
Hansen, Ernest G. (D)	01/01/1945 to 01/06/1947	Elected 1944
Nielson, N.P. (R)	01/06/1947 to 04/30/1957	Elected 1946; reelected 1950, 1954; died in office
Swensen, Rulon (R)	06/18/1957 to 01/05/1959	Appointed to fill vacancy
Williams, Joe R. (D)	01/05/1959 to 02/28/1989	Elected 1958; reelected 1962, 1966, 1970, 1974, 1978, 1982, 1986; resigned 02/28/1989
Williams, J.D. (D)	03/01/1989 to 09/30/2002	Appointed to fill vacancy; elected 1990; reelected 1994, 1998; resigned 09/30/2002
Johnson, Keith (R)	01/06/2003 to 01/01/2007	Elected 2002
Jones, Donna M. (R)	01/01/2007 to 10/15/2012	Elected 2006; reelected 2010; resigned 10/15/2012
Woolf, Brandon D. (R)	10/15/2012 to present	Appointed to fill vacancy; Elected 2014

Auditors and Controllers (continued)

Treasurers Territorial Government (1863 – 1890)

Name	Appointed
Kenyon, Derrick S.	09/07/1863, reappointed 02/08/1864
Smith, Ephraim	02/23/1864
Sterling, Edward C.	01/07/1867, reappointed 01/16/1869
Gray, John S.	01/16/1871
Huntoon, John	02/16/1872, reappointed 01/07/1873, 01/15/1875, 01/15/1877, 01/15/1879, 01/15/1883
Perrault, Joseph	02/12/1885
Himrod, Charles	02/12/1887, reappointed 02/08/1889

State Government (1890 through present)

Name/Party	Term of Office	Remarks
Coffin, Frank R. (R)	01/05/1891 to 01/02/1893	Elected 1890
Hill, W.C. (R)	01/02/1893 to 01/07/1895	Elected 1892
Bunting, Charles (R)	01/07/1895 to 01/04/1897	Elected 1894
Storer, George H. (P-D)	01/04/1897 to 01/02/1899	Elected 1896
Rice, L.C. (D-S.RP)	01/02/1899 to 01/07/1901	Elected 1898
Plummer, J.J. (D)	01/07/1901 to 01/05/1903	Elected 1900
Coffin, Henry C. (R)	01/05/1903 to 01/07/1907	Elected 1902; reelected 1904
Hastings, C.A. (R)	01/07/1907 to 01/02/1911	Elected 1906; reelected 1908
Allen, O.V. (R)	01/02/1911 to 10/17/1914	Elected 1910; reelected 1912; resigned 10/17/1914
Dewey, E.H. (R)	10/17/1914 to 01/04/1915	Appointed to fill vacancy
Eagleson, John W. (R)	01/04/1915 to 01/03/1921	Elected 1914; reelected 1916, 1918
Banks, Daniel F. (R)	01/03/1921 to 01/07/1927	Elected 1920; reelected 1922, 1924
Defenbach, Byron (R)	01/07/1927 to 01/05/1931	Elected 1926; reelected 1928
Barrett, George (R)	01/05/1931 to 01/02/1933	Elected 1930

Treasurers (continued)

Name/Party	Term of Office	Remarks
Enking, Myrtle P. (D)	01/02/1933 to 01/01/1945	Elected 1932; reelected 1934, 1936, 1938, 1940, 1942
Moon, Ruth G. (D)	01/01/1945 to 01/06/1947	Elected 1944
Painter, Lela D. (R)	01/06/1947 to 03/11/1952	Elected 1946; reelected 1950; died in office
Gilbert, Margaret (R)	03/18/1952 to 01/03/1955	Appointed to fill vacancy
Moon, Ruth G. (D)	01/03/1955 to 06/20/1959	Elected 1954; reelected 1958; died in office
Swensen, Rulon A. (R)	06/20/1959 to 01/07/1963	Appointed to fill vacancy
Moon, Marjorie Ruth (D)	01/07/1963 to 01/05/1987	Elected 1962; reelected 1966, 1970, 1974, 1978, 1982
Edwards, Lydia Justice (R)	01/05/1987 to 01/04/1999	Elected 1986; reelected 1990, 1994
Crane, Ron (R)	01/04/1999 to present	Elected 1998; reelected 2002, 2006, 2010, 2014

Attorneys General Territorial Government (1863 – 1890)

Name	Appointed
Pride, D.P.B.	02/07/1885
Johnson, Richard Z.	02/05/1887, reappointed 02/08/0889

State Government (1890 through present)

Name/Party	Term of Office	Remarks
Roberts, George H. (R)	01/05/1891 to 01/02/1893	Elected 1890
Parsons, George M. (R)	01/02/1893 to 01/04/1897	Elected 1892; reelected 1894
McFarland, Robert (P-D)	01/04/1897 to 01/02/1899	Elected 1896
Hays, S.H. (D)	01/02/1899 to 01/07/1901	Elected 1898
Martin, Frank (D)	01/07/1901 to 01/05/1903	Elected 1900
Bagley, John A. (R)	01/05/1903 to 01/02/1905	Elected 1902
Guheen, John (R)	01/02/1905 to 01/04/1909	Elected 1904; reelected 1906
McDougall, D.C. (R)	01/04/1909 to 01/06/1913	Elected 1908; reelected 1910
Peterson, Joseph H. (R)	01/06/1913 to 01/01/1917	Elected 1912; reelected 1914
Walters, T.A. (D)	01/01/1917 to 01/06/1919	Elected 1916
Black, Roy L. (R)	01/06/1919 to 01/01/1923	Elected 1918; reelected 1920
Conner, A.H. (R)	01/01/1923 to 01/03/1927	Elected 1922; reelected 1924
Stephan, Frank L. (R)	01/03/1927 to 01/07/1929	Elected 1926
Gillis, W.D. (R)	01/07/1929 to 01/05/1931	Elected 1928
Babcock, Fred J. (R)	01/05/1931 to 01/02/1933	Elected 1930
Miller, Bert H. (D)	01/02/1933 to 01/03/1937	Elected 1932; reelected 1934
Taylor, J.W. (D)	01/03/1937 to 01/06/1941	Elected 1936; reelected 1938
Miller, Bert H. (D)	01/06/1941 to 01/01/1945	Elected 1940; reelected 1942
Langley, Frank (D)	01/01/1945 to 01/06/1947	Elected 1944
Ailshie, Robert (R)	01/06/1947 to 11/16/1947	Elected 1946; died in office
Smylie, Robert E. (R)	11/24/1947 to 01/03/1955	Appointed to fill vacancy; Elected 1950
Smith, Graydon W. (R)	01/03/1955 to 01/05/1959	Elected 1954
Benson, Frank L. (D)	01/05/1959 to 01/07/1963	Elected 1958
Shepard, Allan (R)	01/07/1963 to 01/06/1969	Elected 1962; reelected 1966; resigned 01/06/1969

Attorneys General (continued)

Name/Party	Term of Office	Remarks
Robson, Robert M. (R)	01/06/1969 to 01/04/1971	Appointed to fill vacancy
Park, W. Anthony (D)	01/04/1971 to 01/06/1975	Elected 1970
Kidwell, Wayne (R)	01/06/1975 to 01/01/1979	Elected 1974
Leroy, David H. (R)	01/01/1979 to 01/05/1983	Elected 1978
Jones, Jim (R)	01/05/1983 to 01/07/1991	Elected 1982; reelected 1986
EchoHawk, Larry (D)	01/07/1991 to 01/02/1995	Elected 1990
Lance, Alan G. (R)	01/02/1995 to 01/06/2003	Elected 1994; reelected 1998
Wasden, Lawrence (R)	01/06/2003 to present	Elected 2002; reelected 2006, 2010, 2014

Superintendents of Public Instruction Territorial Government (1863 – 1890)

Name	Appointed
Hittenden, J.R.	12/23/1864
Bishop, W.R.	07/25/1866
Moody, Silas W.	02/11/1887
Stevenson, Charles C.	02/11/1889

State Government (1890 through present)

Name/Party	Term of Office	Remarks
Harroun, Joseph (R)	01/05/1891 to 01/02/1893	Elected 1890
Lower, B.B. (R)	01/02/1893 to 01/07/1895	Elected 1892
Foresman, C.A. (R)	01/07/1895 to 01/04/1897	Elected 1894
Anderson, Louis N.B. (P-D)	01/04/1897 to 01/02/1899	Elected 1896
French, Permeal (D)	01/01/1899 to 01/05/1903	Elected 1898; reelected 1900
Scott, May L. (R)	01/05/1903 to 01/07/1907	Elected 1902; reelected 1904
Chamberlain, S. Belle (R)	01/07/1907 to 01/02/1911	Elected 1906; reelected 1908
Shepherd, Grace M. (R)	01/02/1911 to 01/04/1915	Elected 1910; reelected 1912
McCoy, Bernice (R)	01/04/1915 to 01/01/1917	Elected 1914
Redfield, Ethel E. (R)	01/01/1917 to 01/01/1923	Elected 1916; reelected 1918, 1920
Russum, Elizabeth (R)	01/01/1923 to 01/03/1927	Elected 1922; reelected 1924
Lyman, Mabelle McConnell (R)	01/03/1927 to 01/07/1929	Elected 1926
Davis, Myrtle R. (R)	01/07/1929 to 01/02/1933	Elected 1928; reelected 1930
Condie, John W. (D)	01/02/1933 to 01/06/1941	Elected 1932; reelected 1934, 1936, 1938
Roberts, C.E. (D)	01/06/1941 to 03/13/1944	Elected 1940; reelected 1942; resigned 02/13/1944
Chatburn, Acel H. (R)	03/13/1944 to 01/01/1945	Appointed to fill vacancy
Sullivan, G.C. (D)	01/01/1945 to 01/06/1947	Elected 1944
Jones, Alton B. (R)	01/06/1947 to 01/05/1959	Elected 1946; reelected 1950, 1954
Engelking, D.F. (D)	01/05/1959 to 01/06/1975	Elected 1958; reelected 1962, 1966, 1970
Truby, Roy F. (D)	01/06/1975 to 01/01/1979	Elected 1974
Evans, Jerry L. (R)	01/01/1979 to 01/02/1995	Elected 1978; reelected 1982, 1986, 1990
Fox, Anne C. (R)	01/02/1995 to 01/04/1999	Elected 1994
Howard, Marilyn (D)	01/04/1999 to 01/01/2007	Elected 1998; reelected 2002
Luna, Tom (R)	01/01/2007 to 01/05/2015	Elected 2006; reelected 2010
Sherri Ybarra	01/05/2015 to present	Elected 2014

State Government (1890 – 1974)		
Name/Party	Term of Office	Remarks
Haskins, William S.	01/02/1893 to 01/07/1895	Appointed 1892
Dewey, E.H. (R)	01/07/1895 to 01/04/1897	Appointed 1894
Hastings, Benjamin (P-D)	01/04/1897 to 01/02/1899	Elected 1896
Czizek, Jay A. (D-S.R.)	01/02/1899 to 01/07/1901	Elected 1898
Jacobs, Martin (P-D-S.R.)	01/07/1901 to 01/05/1903	Elected 1900
Bell, Robert N. (R)	01/05/1903 to 01/04/1909	Elected 1902; reelected 1904, 1906
Moore, F. Cushing (R)	01/04/1909 to 01/02/1911	Elected 1908
Bell, Robert N. (R)	01/02/1911 to 01/03/1921	Elected 1910; reelected 1912, 1914, 1916, 1918
Campbell, Stewart (R)	01/03/1921 to 01/02/1933	Elected 1920; reelected 1922, 1924, 1926, 1928, 1930
Simons, W.H. (D)	01/02/1933 to 01/07/1935	Elected 1932
Campbell, Arthur (D)	01/07/1935 to 01/06/1947	Elected 1934; reelected 1936, 1938, 1940, 1942, 1944
McDowell, Geo. A. (R)	01/06/1947 to 09/01/1958	Elected 1946; reelected 1950, 1954; resigned 09/01/1958
Hansen, O.T. (R)	09/01/1958 to 01/05/1959	Appointed to fill vacancy
Fletcher, George D. (D)	01/05/1959 to 01/07/1963	Elected 1958
Hansen, O.T. (R)	01/07/1963 to 01/04/1971	Elected 1962; reelected 1966
Griner, W. Carl	01/04/1971 to 01/01/1974	Appointed*

Inspectors of Mines State Government (1890 – 1974)

* Inspector of Mines became appointive position effective January, 1971.

The Inspector of Mines office was abolished by the Legislature and its duties were delegated to the Department of Labor and Industrial Services, effective July 1, 1974.

Mammoth Cave

Photo courtesy of Idaho Tourism



Executive Offices

Governor, Executive Office of the

C.L. "Butch" Otter

(208) 334-2100 gov.idaho.gov

Chief executive officer of the state. Elected constitutional officer, Article IV, Section 1. Title 67, Chapter 8, *Idaho Code*.

Aging, Commission on	334-3833
Arts, Idaho Commission on	334-2119
Blind and Visually Impaired, Commission for the	334-3220
Coeur d'Alene Office	769-7077
Idaho Falls Office	525-7028
Lewiston Office	799-5009
Pocatello Office	236-6392
Twin Falls Office	736-2140
Drug Policy, Office of	854-3040
Energy Resources, Office of	332-1660
Financial Management, Division of	334-3900
Human Resources, Division of	334-2263
Human Rights Commission	334-2873
Liquor Division	947-9400
District I, (Southwest/Central Idaho)	514-6996
District II, (Southeast Idaho)	251-0442
District III, (North Idaho)	699-8978
Military Division (Joint Operations Center (JOC))	272-5755
Adjutant General	422-5245
Emergency Communications Commission	258-6526
Homeland Security, Bureau of	422-3040
Statewide Interoperability Executive Council	422-3040
Public Safety Communications	258-6565
District 1, Coeur d'Alene	288-4011
District 2, Lewiston	288-4020
District 3, Meridian	288-4002
District 4, Rupert	288-4005
District 5, Pocatello	288-4050
District 6, Rigby	288-4061
Northwest Power Planning and Conservation Council	334-6970
Public Employee Retirement System of Idaho (PERSI)	334-3365
Toll free number	800-451-8228
Species Conservation, Office of	334-2189

Lieutenant Governor, Office of the

Brad Little (208) 334-2200 lgo.idaho.gov

Presides over the Senate, stands first in line of succession to the Governor, and is Acting Governor when the Governor is physically outside the state or otherwise unable to serve. Elected constitutional officer, Article IV, Section 1. Title 67, Chapter 8, *Idaho Code*.

At the direction of the Governor, the Lieutenant Governor may represent the State in negotiations, compacts, hearings, and other matters dealing with State and federal government.

Current responsibilities include gubernatorial appointments to state boards and commissions, and other duties at the request of the Governor.

Secretary of State, Office of the

Lawerence Denney

(208) 334-2300 sos.idaho.gov

Responsible for the custody and use of the Great Seal of the State of Idaho and for other administrative, elections, commercial, and legislative filings. The secretary is a voting member of the Land Board, Board of Examiners, and the Board of Canvassers. Elected constitutional officer; Article IV, Sections 6, 10-11, 15-16, 18-20, 103, Article IX, Section 7. Title 67, Chapter 9, *Idaho Code*.

Address Confidentiality Program	334-2836
Code Commission	794-2084
Commercial Affairs Division	334-2301
Business Entity Filings	334-2301
Notary Public/Trademark Filing	332-2810
Uniform Commercial Code Filing (UCC)	334-3191
Election Division	334-2852
Health Care Directive Registry & Will Registry	332-2836
Legislative Affairs Division	332-2836

Attorney General, Office of the

Lawrence G. Wasden

(208) 334-2400 ag.idaho.gov

Chief legal advisor to the state; voting member of the Land Board and Board of Examiners. Elected constitutional official, Article IV, Section 1. Title 67, Chapter 14, *Idaho Code*.

Administration & Budget Division	334-2400
Civil Litigation Division	332-3092
Consumer Protection Division	334-2424
Contracts & Administrative Law Division	334-4111
Criminal Law Division	334-4545
Natural Resources Division	334-4124

Controller, Office of the

Brandon Woolf

(208) 334-3100 sco.idaho.gov

The Chief Fiscal Officer of Idaho State Government. Elected constitutional officer, Article IV, Section 1. Title 67, Chapter 10, *Idaho Code*.

Administration	334-3100
Computer Services	334-4808
Computer Service Center Operations	334-3100
Examiners, Board of	334-3100
Social Security	334-2394
Division of Statewide Accounting	334-3150
Statewide Payroll (EIS)	334-2394

Treasurer, Office of the

Ron G. Crane

(208) 334-3200 sto.idaho.gov

The State Treasurer operates as the central chief fiscal officer and banker of monies collected by Idaho. The Treasurer is responsible for managing more than three billion dollars. The Treasurer's Office also acts as the state's bank, receiving and disbursing all monies. The Office invests idle state monies and funds for local government and state agencies. The Idaho State Treasurer's Office also administers the Idaho Millennium Fund, the College Savings Program and the Idaho Prime Loan Program. Elected constitutional officer, Article IV, Section 1. Title 67, Chapter 12, *Idaho Code*.

Superintendent of Public Instruction, Office of the

Sherri Ybarra

(208) 332-6800 sde.idaho.gov

To carry out regulatory responsibilities as they relate to public schools and the state agency; to provide service to school districts to maintain or improve educational opportunities for children; to provide leadership in the field of elementary and secondary education. Superintendent is an elected constitutional officer, Article IV, Section 1. Title 33, Chapter 1, *Idaho Code*.

Administration (Superintendent's Office)	332-6815
Communications and Information	332-6934
Human Resources / Employment	332-6873
Accounting	332-6874
Student Transportation Services	332-6856
Technology Services	332-6970
Public School Finance	332-6843
Educational Programs	332-6814
Assessment and Accountability	332-6973
Teacher Certification / Professional Standards Commission	332-6886
Child Nutrition / Healthy Schools	332-6823
Academic Services, Support, and Professional Development	332-6927
Federal Policy / ESEA Research Data	332-6953
Title III / Limited English Proficiency	332-6905
Special Education / Exceptional Children	332-6806
School Improvement and Support	332-6869
Student Engagement / Career and Technical Readiness	332-6961

Departments of State

Department directors are appointed by, and serve at the pleasure of, the Governor.

Administration

Robert L. "Bob" Geddes, Director

(208) 332-1824 adm.idaho.gov

To provide administrative, information technology, telecommunications, facility management, and procurement services to agencies of state government. Appointed by the Governor. Title 67, Chapter 57, *Idaho Code*.

Chief Information Officer, Office of the	332-1875
Insurance & Internal Support, Division of	
Administrative Rules, Office of	332-1822
Group Insurance	332-1860
Industrial Special Indemnity Fund	332-1836
Risk Management	332-1869
Public Works, Division of	332-1900
Purchasing, Division of	327-7465

Agriculture

Celia R. Gould, Director

(208) 332-8500 agri.idaho.gov

To encourage, promote, assist and regulate in every practical manner the interests of agriculture, including horticulture and apiculture, aquaculture, the livestock industry, domestic arts, dairying, cheesemaking, poultry raising, the production of wool, furbearing animals, and all other allied industries. Appointed by the Governor. State Constitution Article IV, Section 20; Title 22, Chapter 1, *Idaho Code*.

Agricultural Inspections, Division of	332-8677
Agricultural Resouces, Division of	332-8531
Animal Industries, Division of	332-8540
Plant Industries, Division of	332-8620
Idaho Sheep and Goat Health Board	334-3115
Idaho Soil and Water Conservation Commission	332-1790

Commerce

Jeffery Sayer, Director

(208) 334-2470 commerce.idaho.gov

The Idaho Department of Commerce works to create jobs and advance the welfare and prosperity of its citizens, upgrade public facilities necessary for economic growth and promote Idaho's products, people and places. Services provided include:

• BUSINESS/ECONOMIC DEVELOPMENT SERVICES providing resources to help Idaho businesses start up, expand and find new markets; attract new businesses to Idaho; and fund local economic development efforts.

Commerce (continued)

- THE COMMERCIAL INNOVATION DIVISION helps entrepreneurs create new businesses and job opportunities across the industry sector; bolsters industry-related research and development activities; and brings together the state's government, education, private sector and research resources to foster long-term growth in science and technology.
- COMMUNITY AND RURAL DEVELOPMENT provides financial and technical assistance to Idaho's cities and counties for construction and rehabilitation of public facilities necessary to support economic diversification, job creation, business expansion and a sense of community.
- INTERNATIONAL TRADE helps Idaho's businesses export goods and services, develops new markets, increases foreign awareness and acceptance of Idaho's products and services, attracts international investment and coordinates the state's protocol efforts.
- TOURISM DEVELOPMENT works to expand Idaho's tourism and recreation industry by marketing the state's travel opportunities at home and abroad; distributing grants to communities to promote tourism; developing, soliciting and promoting tourism events and attractions; and developing the state's film industry.
- •MARKETING works with all Commerce divisions to create targeted marketing plans, public relations campaigns, and positive image and branding programs for Idaho.

Correction

Kevin Kempf, Director

(208) 658-2000 idoc.idaho.gov

Responsible for the care, custody, and rehabilitation of all offenders convicted and sentenced according to law to imprisonment in state facilities. Appointed by the Board of Correction. State Constitution Article X, Section 5; Title 20, Chapter 2, *Idaho Code*.

Board of Correction	658-2000
Prisons Division	658-2125
Idaho Correctional Institution-Orofino	476-3655
Idaho Maximum Security Institution-Boise	338-1635
Idaho State Correctional Institution-Boise	336-0740
North Idaho Correctional Institution-Cottonwood	962-3276
Pocatello Women's Correctional Center	236-6360
St. Anthony Work Camp-St. Anthony	624-3775
South Idaho Correctional Institution-Boise	336-1260
South Boise Women's Correctional Center-Boise	334-2731
Probation and Parole Division	658-2118
District 1, Coeur d'Alene	769-1444
District 2,Lewiston	799-5030
District 3, Caldwell	454-7601
District 4, Boise	327-7008
District 5, Twin Falls	736-3080
District 6, Pocatello	237-9194
District 7, Idaho Falls	528-4220
Education, Treatment, and Reentry Division	658-2034
East Boise Community Reentry Center	334-3448
Idaho Falls Community Reentry Center	525-7143
Nampa Community Reentry Center	465-8490
Treasure Valley Community Reenetry Center	334-2241

Correction (continued)

Management Services Division	658-2108
Contract Services	658-2172
Idaho Correctional Center	331-2760
Correctional Alternative Placement Program*	336-9959
*Privately run by Management Training Corporation	
Correctional Industries Division	577-5550

Education, State Board of

Dr. Mike Rush, Executive Director

(208) 334-2270 boardofed.idaho.gov

Constitutional body responsible for the general supervision of the state educational institutions and public school system. Constitution, Article IX, Section 2; Title 33, Chapter 1, *Idaho Code*.

Boise State University	www.boisestate.edu
College of Southern Idaho	csi.edu
College of Western Idaho	cwidaho.cc
Deaf and The Blind, Idaho Educational Services for the	www.iesdb.org
Eastern Idaho Technical College	www.eitc.edu
Idaho State University	www.isu.edu
Lewis-Clark State College	www.lcsc.edu
North Idaho College	nic.edu
Professional-Technical Education, Idaho Division of	pte.idaho.gov
Public Television, Idaho	idahoptv.org
University of Idaho	uidaho.edu
Vocational Rehabilitation, Idaho Division of	vr.idaho.gov

Environmental Quality (D.E.Q.)

Curt Fransen, Director

(208) 373-0240 deq.idaho.gov

Protecting human health and preserving the quality of Idaho's air, land and water for enjoyment today and in the future. Title 39, Chapter 1, *Idaho Code*.

Environmental Quality, Board of	373-0240
State Office Switchboard	373-0502
Air Quality Division	373-0440
Attorney General - DEQ, Office of	373-0494
Environmental Management and Information	373-0158
INL Oversight	373-0428
Regions:	
Boise Regional Office	373-0550
Coeur d'Alene Regional Office	769-1422
Idaho Falls Regional Office	528-2650
Lewiston Regional Office	799-4370
Pocatello Regional Office	236-6160
Twin Falls Regional Office	736-2190
Technical Services Division	373-0193
Waste and Remediation Division	373-0148
Water Quality Division	373-0487

Finance

Gavin M. Gee, Director

(208) 332-8000 finance.idaho.gov

To regulate state chartered financial institutions including banks, savings banks, and credit unions; regulate and license money transmitters, collection agencies, credit/debt counselors, credit repair organizations, finance companies, payday lenders, automobile title lenders, residential mortgage brokers, lenders, and loan originators, securities issuers, broker-dealers and stockbrokers, investment .advisers and sales personnel, and endowed care cemeteries; to administer the Idaho Bank Act including the Bank Holding Company, Interstate Banking, Interstate Branching, and International Banking Acts, the Idaho Savings Bank Act, Idaho Trust Institutions Act, Idaho Credit Union Act, Idaho Money Transmitters Act, Idaho Mortgage Company and Idaho Residential Mortgage Practices Act, Idaho Credit Code, Idaho Collection Agency Act, Idaho Continuing Care Disclosure Act, Business and Industrial Development Corporation (BIDCO) Act, Idaho Commodity Code, Business Combination Law, Control Share Acquisition Law, Idaho Loan Broker Act, and Idaho Financial Fraud Prevention Act. Appointed by the Governor. Title 67, Chapter 27, *Idaho Code*.

Administration	332-8010
Financial Institutions Bureau	
Banks and Savings Banks Division	332-8005
Credit Union Division	332-8003
Consumer Finance Bureau	
Collection Agency Licensing	332-8002
Consumer Credit and Finance Company Licensing	332-8002
Payday and Title Lender Licensing	332-8002
Residential Mortgage Brokers & Lenders Licensing	332-8002
Securities Bureau	
Securities Issuers, Broker/Dealers, Agents Licensing	332-8004
Money Transmitters Licensing	332-8004
Supporting Services Bureau	332-8020

Fish and Game

Virgil Moore, Director

(208) 334-3700 fishandgame.idaho.gov

To preserve, protect, and manage the state's wildlife resources for the use and enjoyment of all the people now and in the future. Appointed by the Fish and Game Commission. State Constitution Article IV, Section 20; Title 36, Chapter 1, *Idaho Code*.

Administration	334-3781
Communications	334-3746
Director's Office	334-3771
Enforcement	334-3736
Engineering	334-3730
Fisheries	334-3791
Legal	334-3715
Human Resources	287-2848
Wildlife	334-2920

Fish and Game (continued)

Regional Offices	
Panhandle, Coeur d'Alene	769-1414
Clearwater, Lewiston	799-5010
Southwest, Nampa	465-8465
McCall Subregion	634-8137
Magic Valley, Jerome	324-4359
Southeast, Pocatello	232-4703
Upper Snake, Idaho Falls	525-7290
Salmon Region	756-2271

Health & Welfare

Richard Armstrong, Director

(208) 334-5500 Idaho CareLine: 211 or 1-800-926-2588 healthandwelfare.idaho.gov

Dedicated to fostering a productive, healthful and independent quality of life in Idaho. Services and regulatory programs are designed to promote environmental quality, enhance public health and economic well-being and assist vulnerable children and adults. Appointed by the Governor. Title 39, Chapter 1, *Idaho Code*.

34-0612
34-5537
34-6997
34-4916
34-4757
76-4511
85-8401
34-5680
laho.gov
alth.com
wdh.org
laho.gov
laho.gov
laho.org
laho.gov
64-1959
34-1804
34-5950
34-5696

Insurance

Dean L. Cameron, Director (208) 334-4250 doi.idaho.gov

To administer state insurance laws and regulations, to protect the interests of the public in all insurance transactions, and to provide for the safety and stability of insurance institutions. Appointed by the Governor. Title 41, Chapter 2, *Idaho Code*.

Insurance (continued)

Consumer Services, Bureau of	334-4340
Director	334-4250
Fire Marshal, State (Division 2)	334-4377
District 1, Coeur d'Alene	882-2368
District 2, Boise	334-4371
District 3, Idaho Falls	525-7209
Senior Health Insurance Benefits Advisor (SHIBA)	1-800-247-4422

Juvenile Corrections

Sharon Harrigfeld, Director

(208) 334-5100 idjc.idaho.gov

Mission: Reduce juvenile crime in partnership with communities through prevention, rehabilitation and reintegration.

Responsible for the care and custody of juvenile offenders committed to it by the courts of this state for confinement. Appointed by the Governor. Title 20, Chapter 5, *Idaho Code*.

Director and Headquarters	334-5100
District 1, Coeur d'Alene	769-1449
District 2, Lewiston	799-3332
District 3, Nampa	465-8443
District 4, Boise	334-5100
District 5, Twin Falls	736-4776
District 6, Pocatello	236-6395
District 7, St. Anthony	624-3462
Juvenile Corrections Center - Nampa	465-8443
Juvenile Corrections Center - Lewiston	799-3332
Juvenile Corrections Center - St. Anthony	624-3462

Labor

Kenneth Edmunds, Director

(208) 332-3570 labor.idaho.gov

Services to business include employee recruitment and retention, labor market information, assistance complying with labor laws, business seminars and workshops, employee training and business expansion. Services to job seekers include local, statewide, national and government job listings, job search assistance, job search workshops and networking opportunities, career guidance and assessments, applying for unemployment insurance benefits, specialized services for veterans, youth, adults, dislocated and senior workers. Appointed by the Governor. Title 72, Chapter 13, *Idaho Code*.

Director	334-6110
Administration and Workforce Development	332-3570 Ext 2121
Business Services	332-3570 Ext 3284
Career Information System	332-3570 Ext 3246
Employment and Business Solutions	332-3570 Ext 3163
Unemployment Insurance Division	332-3570 Ext 3082
US Department of Labor / Veteran's Employment & Training Svc Idaho	332-8947
Wage and Hour / State Labor Laws	332-3579
Workforce Development Division	332-3570 Ext 2121

Lands

Tom Schultz, Director

(208) 334-0200 idl.idaho.gov

The Department of Lands has two separate missions: (1) to professionally and prudently manage Idaho's endowment assets to maximize long-term financial returns to public schools and eight other trust beneficiary groups; and (2) to provide professional assistance to the citizens of Idaho to use, protect and sustain their natural resources. Appointed by the Board of Land Commissioners. Title 58, Chapter 1, *Idaho Code*.

Cataldo Supervisory Area, Kingston	682-4611
Clearwater Supervisory Area, Orofino	476-4587
Craig Mt Supervisory Area, Craigmont	924-5571
Eastern Idaho Area, Idaho Falls	525-7167
Executive Division	334-0200
Fire Management Bureau, Coeur d'Alene	666-8650
Forestry Assistance Bureau, Coeur d'Alene	666-8632
Forest Management Bureau, Coeur d'Alene	666-8610
Kootenai Valley Supervisory Area, Bonners Ferry	267-5577
Maggie Creek Supervisory Area, Kamiah	935-2141
Mica Supervisory Area, Coeur d'Alene	769-1577
Payette Lakes Supervisory Area, McCall	634-7125
Pend Oreille Lake Supervisory, Sandpoint	263-5104
Ponderosa Supervisory Area, Deary	877-1121
Priest Lake Supervisory Area, Coolin	443-2516
St. Joe Supervisory Area, St. Maries	245-4551
Marketing and Scaling, Coeur d'Alene	666-8618
South Central Supervisory Area, Jerome	324-2561
Southwestern Supervisory Area, Boise	334-3488
Surface and Mineral Resources Bureau, Boise	334-0200

Parks & Recreation

David Langhorst, Director

(208) 514-2251 parksandrecreation.idaho.gov

To formulate and put into execution a long range, comprehensive plan and program for the acquisition, planning, protection, operation, maintenance, development, and wise use of areas of scenic beauty, recreational utility, historic, archaeological or scientific interest, to the end that the health, happiness, recreational opportunities, and wholesome enjoyment of life of the people may be further encouraged. Appointed by the Idaho Parks & Recreation Board. Title 67, Chapter 42, *Idaho Code*.

Administrative Services	514-2251
Development Bureau	514-2451
Operations Bureau	514-2261
Recreation Bureau	514-2415
Region Office North, Coeur d'Alene	769-1511
Region Office South, Boise	525-7121
Region Office East, Idaho Falls	525-7121

Police, Idaho State

Lt. Colonel Ralph Powell, Director

(208) 884-7003 isp.idaho.gov

Enforces all federal and state laws regarding highway and public safety; investigates and assists in investigating drug crimes, homicides, financial crimes and sex crimes. Provides forensic laboratory services; maintains the state's criminal records system and a variety of registries such as concealed weapons permits and the sex offender registry. Licenses and regulates the alcohol beverage industry; enforces laws relating to certain livestock; and regulates horse racing, simulcast and pari-mutuel betting on horse racing. Provides law enforcement, dispatch, detention and corrections training. Appointed by the Governor. Titles 18 and 23; Title 37, Chapter 27; Title 67, Chapter 29, and sections 19-5109-5117, 19-5202, *Idaho Code*.

	004 5000
General Information	884-7000
Director, Office of the	884-7003
Attorney General – Idaho State Police Unit Management Services	884-7050
Financial Services – Fiscal and Purchasing	884-7030
Human Resources	884-7317
Deputy Director	884-7002
Alcohol Beverage Control (ABC)	884-7060
Investigations – Enforcement Operations	884-7200
District 1, Coeur d'Alene	209-8670
District 2, Lewiston	799-5020
District 3, Meridian	884-7110
District 4, Jerome	324-6050
District 5, Pocatello	237-1210
District 6, Idaho Falls	523-2801
Patrol – Enforcement Operations	884-7200
District 1, Coeur d'Alene	209-8620
Regional Communications Center – North (RCC-N)	209-8620
District 2, Lewiston	799-5151
District 3, Meridian	884-7360
Regional Communications Center – South (RCC-S)	846-7550
District 4, Jerome	324-6000
District 5, Pocatello	236-6466
District 6, Idaho Falls	525-7377
Training, ISP	884-7215
Police Services	
Criminal Identification, Bureau of (BCI)	884-7130
Applicant Backgrounds/Fingerprinting Section	884-7159
Criminal Records	884-7134
Sex Offender Registry	884-7266
Criminal Justice Information System (CJIS)Administration	884-7163
ILETS Communication Center	884-7130
Forensic Services, Bureau of – Administration	884-7219
Forensic Lab, Coeur d'Alene	209-8700
Forensic Lab, Meridian	884-7148
Forensic Lab, Pocatello	232-9474
Idaho Brand Board	884-7070
Idaho Racing Commission	884-7080
Peace Officer Standards & Training Academy (POST) – Administration	884-7250

Self-governing Agencies

To insure the proper and effective administration of the state's various agricultural commissions and professional and occupational licensing boards. Individual appointing authorities. Title 67, Chapter 26, *Idaho Code*.

Accountancy, State Board of334-2490Appellate Public Defender, State334-2712Apple Commission722-5111Bar, Idaho State334-4500Barley Commission334-3520Building Safety, Division of334-3950Cherry Commission722-5111Dairy Products Commission327-7050Dentistry, Board of334-3290Engineers and Land Surveyors, Board of Professional373-7210Forest Products Commission, Idaho334-3277Hispanic Affairs, Idaho Commission on334-3277Historical Society, Idaho State334-2682Libraries, Idaho Commission for334-2682Libraries, Idaho Commission for334-2600Medicine, Board of327-7030Pea and Lentil Commission334-2333Outfitters and Guides Licensing Board327-7380Pea and Lentil Commission, State332-1735Rangeland Resource Commission, State332-1735Rangeland Resource Commission334-2350Public Defense Commission334-2350Vultic Licensing Board327-7380Pea and Lentil Commission334-2355Putate Commission334-2355Putate Commission334-2355Putate Commission334-2355Putate Commission334-2355Putate Commission334-2356Putate Commission334-2355Putate Commission334-2355Putate Commission334-2355Putate Commission334-2355Putate Commission334-2355Putate Com		
Apple Commission722-5111Bar, Idaho State334-4500Barley Commission334-2090Bean Commission334-3520Building Safety, Division of334-3520Cherry Commission722-5111Dairy Products Commission327-7050Dentistry, Board of334-2639Engineers and Land Surveyors, Board of Professional373-7210Forest Products Commission, Idaho334-3292Hispanic Affairs, Idaho Commission on334-3776Historical Society, Idaho State334-2682Libraries, Idaho Commission for334-2600Medicine, Board of327-7000Nursing, Board of577-2476Occupational Licenses, Bureau of334-3233Outfitters and Guides Licensing Board327-7380Pea and Lentil Commission334-2350Public Defense Commission, State332-1735Rangeland Resource Commission334-3285Rural Partnership332-1731State Bar, Idaho334-3285Rural Partnership332-1730Veterinary Medicine, Idaho State Board of334-3250Veterinary Medicine, Idaho State Board of334-3250Veterinary Medicine, Idaho State Board of334-3250Veterinary Medicine, Idaho State Board of332-1730		334-2490
Bar, Idaho State334-4500Barley Commission334-2090Bean Commission334-3520Building Safety, Division of334-3950Cherry Commission722-5111Dairy Products Commission327-7050Dentistry, Board of334-2639Engineers and Land Surveyors, Board of Professional373-7210Forest Products Commission, Idaho334-3292Hispanic Affairs, Idaho Commission on334-3292Hispanic Affairs, Idaho Commission for334-2682Libraries, Idaho Commission for334-2600Medicine, Board of327-7000Nursing, Board of327-7000Nursing, Board of327-7000Nursing, Board of334-2333Outfitters and Guides Licensing Board327-7380Pea and Lentil Commission, State334-2356Potato Commission334-2356Public Defense Commission334-2350Public Defense Commission334-2355Rural Partnership332-1731State Bar, Idaho334-3285Rural Partnership332-1731State Bar, Idaho334-4500Veterinary Medicine, Idaho State Board of334-3285	Appellate Public Defender, State	334-2712
Barley Commission334-2090Bean Commission334-3520Building Safety, Division of334-3520Building Safety, Division of334-3950Cherry Commission722-5111Dairy Products Commission327-7050Dentistry, Board of334-2639Engineers and Land Surveyors, Board of Professional373-7210Forest Products Commission, Idaho334-3292Hispanic Affairs, Idaho Commission on334-3776Historical Society, Idaho State334-2682Libraries, Idaho Commission for334-2682Libraries, Idaho Commission for334-2600Medicine, Board of377-7200Nursing, Board of577-2476Occupational Licenses, Bureau of334-3233Outflitters and Guides Licensing Board327-7380Pea and Lentil Commission384-23023Pharmacy, Board of334-2356Potato Commission, State332-1735Rangeland Resource Commission398-7002Real Estate Commission334-3285Rural Partnership332-1731State Bar, Idaho334-4500Veterinars Services, Division of780-1300Veterinary Medicine, Idaho State Board of334-3285		,
Bean Commission334-3520Building Safety, Division of334-3950Cherry Commission722-5111Dairy Products Commission327-7050Dentistry, Board of334-2639Engineers and Land Surveyors, Board of Professional373-7210Forest Products Commission, Idaho334-3292Hispanic Affairs, Idaho Commission on334-3776Historical Society, Idaho State334-2682Libraries, Idaho Commission for334-2150Lottery Commission, Idaho State334-2600Medicine, Board of327-7000Nursing, Board of577-2476Occupational Licenses, Bureau of334-3233Outfitters and Guides Licensing Board327-7380Pea and Lentil Commission882-3023Pharmacy, Board of334-2356Potato Commission, State332-1735Rangeland Resource Commission398-7002Real Estate Commission334-3285Rural Partnership332-1731State Bar, Idaho334-3285Rural Partnership334-3285Rural Partnership334-3200Veterinary Medicine, Idaho State Board of334-3285	,	
Building Safety, Division of334-3950Cherry Commission722-5111Dairy Products Commission327-7050Dentistry, Board of334-2639Engineers and Land Surveyors, Board of Professional373-7210Forest Products Commission, Idaho334-3292Hispanic Affairs, Idaho Commission on334-3292Historical Society, Idaho State334-2682Libraries, Idaho Commission for334-2682Libraries, Idaho Commission for334-2682Libraries, Idaho State334-2600Medicine, Board of327-7000Nursing, Board of577-2476Occupational Licenses, Bureau of334-3233Outfitters and Guides Licensing Board327-7380Pea and Lentil Commission, State334-2356Potato Commission, State332-1735Rangeland Resource Commission398-7002Real Estate Commission334-3285Rural Partnership332-1731State Bar, Idaho334-3285Veterans Services, Division of780-1300Veterinary Medicine, Idaho State Board of332-8588	5	
Cherry Commission722-5111Dairy Products Commission327-7050Dentistry, Board of334-2639Engineers and Land Surveyors, Board of Professional373-7210Forest Products Commission, Idaho334-3292Hispanic Affairs, Idaho Commission on334-3292Hispanic Affairs, Idaho Commission on334-2682Libraries, Idaho Commission for334-2682Libraries, Idaho Commission for334-2150Lottery Commission, Idaho State334-2600Medicine, Board of327-7000Nursing, Board of577-2476Occupational Licenses, Bureau of334-3233Outfitters and Guides Licensing Board327-7380Pea and Lentil Commission, State334-2356Potato Commission, State332-1735Rangeland Resource Commission398-7002Real Estate Commission334-3285Rural Partnership332-1731State Bar, Idaho334-4500Veterans Services, Division of780-1300Veterinary Medicine, Idaho State Board of332-8588		
Dairy Products Commission327-7050Dentistry, Board of334-2639Engineers and Land Surveyors, Board of Professional373-7210Forest Products Commission, Idaho334-3292Hispanic Affairs, Idaho Commission on334-3292Hispanic Affairs, Idaho Commission on334-2682Libraries, Idaho Commission for334-2682Libraries, Idaho Commission for334-2600Medicine, Board of327-7000Nursing, Board of327-7000Nursing, Board of577-2476Occupational Licenses, Bureau of334-2333Outfitters and Guides Licensing Board327-7380Pea and Lentil Commission882-3023Pharmacy, Board of334-2350Public Defense Commission, State332-1735Rangeland Resource Commission398-7002Real Estate Commission334-3285Rural Partnership332-1731State Bar, Idaho334-4500Veterans Services, Division of780-1300Veterinary Medicine, Idaho State Board of332-8588		
Dentistry, Board of334-2639Engineers and Land Surveyors, Board of Professional373-7210Forest Products Commission, Idaho334-3292Hispanic Affairs, Idaho Commission on334-3292Historical Society, Idaho State334-2682Libraries, Idaho Commission for334-2682Libraries, Idaho Commission for334-2600Medicine, Board of327-7000Nursing, Board of577-2476Occupational Licenses, Bureau of327-7380Pea and Lentil Commission334-2350Pharmacy, Board of334-2350Public Defense Commission, State332-1735Rangeland Resource Commission334-3285Rural Partnership332-1731State Bar, Idaho334-4500Veterians Services, Division of780-1300Veterians Medicine, Idaho State Board of332-8588	5	
Engineers and Land Surveyors, Board of Professional373-7210Forest Products Commission, Idaho334-3292Hispanic Affairs, Idaho Commission on334-3776Historical Society, Idaho State334-2682Libraries, Idaho Commission for334-2150Lottery Commission, Idaho State334-2600Medicine, Board of327-7000Nursing, Board of327-7000Nursing, Board of377-2476Occupational Licenses, Bureau of334-2333Outfitters and Guides Licensing Board327-7380Pea and Lentil Commission882-3023Pharmacy, Board of334-2356Potato Commission334-2350Public Defense Commission, State332-1735Rangeland Resource Commission334-3285Rural Partnership332-1731State Bar, Idaho334-4500Veterians Services, Division of780-1300Veterians Medicine, Idaho State Board of332-8588		
Forest Products Commission, Idaho334-3292Hispanic Affairs, Idaho Commission on334-3776Historical Society, Idaho State334-2682Libraries, Idaho Commission for334-2150Lottery Commission, Idaho State334-2600Medicine, Board of327-7000Nursing, Board of577-2476Occupational Licenses, Bureau of334-2333Outfitters and Guides Licensing Board327-7380Pea and Lentil Commission882-3023Pharmacy, Board of334-2356Potato Commission, State332-1735Rangeland Resource Commission398-7002Real Estate Commission334-3285Rural Partnership332-1731State Bar, Idaho334-4500Veterians Services, Division of780-1300Veterinary Medicine, Idaho State Board of332-8588		
Hispanic Affairs, Idaho Commission on334-3776Historical Society, Idaho State334-2682Libraries, Idaho Commission for334-2150Lottery Commission, Idaho State334-2600Medicine, Board of327-7000Nursing, Board of577-2476Occupational Licenses, Bureau of334-3233Outfitters and Guides Licensing Board327-7380Pea and Lentil Commission882-3023Pharmacy, Board of334-2356Potato Commission334-2350Public Defense Commission, State332-1735Rangeland Resource Commission334-3285Rural Partnership332-1731State Bar, Idaho334-4500Veterans Services, Division of780-1300Veterinary Medicine, Idaho State Board of332-8588		
Historical Society, Idaho State334-2682Libraries, Idaho Commission for334-2150Lottery Commission, Idaho State334-2600Medicine, Board of327-7000Nursing, Board of577-2476Occupational Licenses, Bureau of334-3233Outfitters and Guides Licensing Board327-7380Pea and Lentil Commission882-3023Pharmacy, Board of334-2350Potato Commission334-2350Public Defense Commission, State332-1735Rangeland Resource Commission334-3285Rural Partnership332-1731State Bar, Idaho334-4500Veterans Services, Division of780-1300Veterinary Medicine, Idaho State Board of332-8588	,	
Libraries, Idaho Commission for334-2150Lottery Commission, Idaho State334-2600Medicine, Board of327-7000Nursing, Board of577-2476Occupational Licenses, Bureau of334-3233Outfitters and Guides Licensing Board327-7380Pea and Lentil Commission882-3023Pharmacy, Board of334-2350Potato Commission334-2350Public Defense Commission, State332-1735Rangeland Resource Commission334-3285Rural Partnership332-1731State Bar, Idaho334-4500Veterans Services, Division of780-1300Veterinary Medicine, Idaho State Board of332-8588		
Lottery Commission, Idaho State334-2600Medicine, Board of327-7000Nursing, Board of577-2476Occupational Licenses, Bureau of334-3233Outfitters and Guides Licensing Board327-7380Pea and Lentil Commission882-3023Pharmacy, Board of334-2356Potato Commission334-2350Public Defense Commission, State332-1735Rangeland Resource Commission398-7002Real Estate Commission334-3285Rural Partnership332-1731State Bar, Idaho334-4500Veterans Services, Division of780-1300Veterinary Medicine, Idaho State Board of332-8588		
Medicine, Board of327-7000Nursing, Board of577-2476Occupational Licenses, Bureau of334-3233Outfitters and Guides Licensing Board327-7380Pea and Lentil Commission882-3023Pharmacy, Board of334-2356Potato Commission334-2350Public Defense Commission, State332-1735Rangeland Resource Commission398-7002Real Estate Commission334-3285Rural Partnership332-1731State Bar, Idaho334-4500Veterans Services, Division of780-1300Veterinary Medicine, Idaho State Board of332-8588		
Nursing, Board of577-2476Occupational Licenses, Bureau of334-3233Outfitters and Guides Licensing Board327-7380Pea and Lentil Commission882-3023Pharmacy, Board of334-2356Potato Commission334-2350Public Defense Commission, State332-1735Rangeland Resource Commission398-7002Real Estate Commission334-3285Rural Partnership332-1731State Bar, Idaho334-4500Veterans Services, Division of780-1300Veterinary Medicine, Idaho State Board of332-8588		
Occupational Licenses, Bureau of334-3233Outfitters and Guides Licensing Board327-7380Pea and Lentil Commission882-3023Pharmacy, Board of334-2356Potato Commission334-2350Public Defense Commission, State332-1735Rangeland Resource Commission398-7002Real Estate Commission334-3285Rural Partnership332-1731State Bar, Idaho334-4500Veterans Services, Division of780-1300Veterinary Medicine, Idaho State Board of332-8588		
Outfitters and Guides Licensing Board327-7380Pea and Lentil Commission882-3023Pharmacy, Board of334-2356Potato Commission334-2350Public Defense Commission, State332-1735Rangeland Resource Commission398-7002Real Estate Commission334-3285Rural Partnership332-1731State Bar, Idaho334-4500Veterans Services, Division of780-1300Veterinary Medicine, Idaho State Board of332-8588	0,	
Pea and Lentil Commission882-3023Pharmacy, Board of334-2356Potato Commission334-2350Public Defense Commission, State332-1735Rangeland Resource Commission398-7002Real Estate Commission334-3285Rural Partnership332-1731State Bar, Idaho334-4500Veterans Services, Division of780-1300Veterinary Medicine, Idaho State Board of332-8588		
Pharmacy, Board of334-2356Potato Commission334-2350Public Defense Commission, State332-1735Rangeland Resource Commission398-7002Real Estate Commission334-3285Rural Partnership332-1731State Bar, Idaho334-4500Veterans Services, Division of780-1300Veterinary Medicine, Idaho State Board of332-8588		
Potato Commission334-2350Public Defense Commission, State332-1735Rangeland Resource Commission398-7002Real Estate Commission334-3285Rural Partnership332-1731State Bar, Idaho334-4500Veterans Services, Division of780-1300Veterinary Medicine, Idaho State Board of332-8588	Pea and Lentil Commission	
Public Defense Commission, State332-1735Rangeland Resource Commission398-7002Real Estate Commission334-3285Rural Partnership332-1731State Bar, Idaho334-4500Veterans Services, Division of780-1300Veterinary Medicine, Idaho State Board of332-8588	Pharmacy, Board of	334-2356
Rangeland Resource Commission398-7002Real Estate Commission334-3285Rural Partnership332-1731State Bar, Idaho334-4500Veterans Services, Division of780-1300Veterinary Medicine, Idaho State Board of332-8588	Potato Commission	334-2350
Real Estate Commission334-3285Rural Partnership332-1731State Bar, Idaho334-4500Veterans Services, Division of780-1300Veterinary Medicine, Idaho State Board of332-8588	Public Defense Commission, State	332-1735
Rural Partnership332-1731State Bar, Idaho334-4500Veterans Services, Division of780-1300Veterinary Medicine, Idaho State Board of332-8588	Rangeland Resource Commission	398-7002
State Bar, Idaho334-4500Veterans Services, Division of780-1300Veterinary Medicine, Idaho State Board of332-8588	Real Estate Commission	334-3285
Veterans Services, Division of780-1300Veterinary Medicine, Idaho State Board of332-8588	Rural Partnership	332-1731
Veterinary Medicine, Idaho State Board of 332-8588	State Bar, Idaho	334-4500
5 /	Veterans Services, Division of	780-1300
Wheat Commission 334-2353	Veterinary Medicine, Idaho State Board of	332-8588
	Wheat Commission	334-2353

Tax Commission

Richard Jackson, Chairman Tom Katsilometes Ken Roberts Elliot Werk (208) 334-7660 tax.idaho.gov

To provide the state with an agency to oversee issues dealing with the administration of tax laws and the collection of revenues. Appointed by the Governor. Title 63, Chapter 5, *Idaho Code*.

Audit and Collection	334-7615
Commissioners	334-7500
Legal and Tax Policy Section	334-7530
Property Tax, Division of	334-7730
Revenue Operations, Division of	334-7839
Taxpayer Services	334-7660 or 800-972-7660

Transportation

Brian Ness, Director

(208) 334-8000 itd.idaho.gov

To construct and maintain the state highway system and to encourage the establishment of airports and public transportation within the state. Appointed by the Idaho Transportation Board. Title 40, Chapter 1, *Idaho Code*.

Administration	334-8839
Aeronautics	334-8775
Director & Chief Deputy	334-8807
Transportation Planning District Offices	0010007
District 1, Coeur d'Alene	772-1200
District 2, Lewiston	799-5090
District 3, Boise	334-8300
District 4, Shoshone	886-7800
District 5, Pocatello	239-3300
District 6, Rigby	745-7781
Division of Highways	334-8802
Division of Motor Vehicles	334-8889
Office of Traffic & Highway Safety	334-8100

Water Resources

Gary Spackman, Director

(208) 287-4800 idwr.idaho.gov

Administers the development, utilization and protection of the state's water resources. Appointed by the Governor. Title 42, *Idaho Code*.

Water Management Division	287-4800
Policy & Planning Division	287-4800
Regional Offices	
Eastern Region, Idaho Falls	525-7161
Northern Region, Coeur d'Alene	762-2800
Southern Region, Twin Falls	736-3033
Western Region, Boise	334-2190

Boards and Commissions

Note: Board and commission members whose terms have expired continue to serve until either re-appointed or a replacement is named. The information contained here is current through May, 2013. This list reflects appointment information that has come from the Governor, the internet listings and information provided by other State of Idaho agencies and entities. Not all appointments listed are verified by documentation from the Governor's Office. Succession statute: 67-303, *Idaho Code*. The following website will allow you to view board information, expirations, and vacancies, as well as will out the application on-line at: gov.idaho.gov/boards/boards.cfm

- Listings include Member, City of Residence, Date Appointment Expires
- SAP means "Serves at the Pleasure of the Governor."
- CWT means "Concurrent with Term of Office."

Accountancy, State Board of

Riverfront Plaza, 3101 Main Street, Suite 210, Boise, ID 83702 (208) 334-2490 www.isba.idaho.gov

Regulates the professional conduct of practitioners of public accountancy through the adoption of rules and the enforcement of statutes regarding qualifications, professional ethics and conduct for all certified public accountants and licensed public accountants in the state of Idaho. Appointed by the Governor. Title 54, Chapter 2, *Idaho Code*

Terry M. Bayless, Sr.	Meridian	08/31/2017
Ina Kay Bradford	Nampa	08/31/2017
Cheryl Marie Guiddy	Nampa	08/31/2016
Darrell Jae Hallett	Meridian	08/31/2019
Jerald Bradley "Brad" Lewis	Moscow	08/31/2015
Terrell Layne VanOrden	Blackfoot	08/31/2019
David J. Westfall	Burley	08/31/2018

Acupuncture, Board of

PO Box 83720, Boise, ID 83720-0063 (208) 334-3233 www.ibol.idaho.gov

Determine the qualifications of persons applying for licensure, certification and acupuncture technician certificates. Appointed by the Governor. Title 54, Chapter 47, *Idaho Code*

Naomi Jankowitz Brownson	Moscow	07/01/2018
John C. Downey	Caldwell	07/01/2017
Ethan S. Fisher	Pocatello	07/01/2017
Donessa Horsewood	Boise	07/01/2016
Charles Raymond	Boise	07/01/2015

Aeronautics Advisory Board

3483 Rickenbacker Street, PO Box 7129, Boise, ID 83707 (208) 334-8775 itd.idaho.gov/aero

Created to consult with and advise the Idaho Transportation Department on matters concerning aeronautics. Appointed by the Governor. Title 21, Chapter 1, *Idaho Code*

Colleen Marie Back	Boise	01/31/2017
Charles "Chip" A. Kemper	Idaho Falls	01/31/2018
Daniel Scott	McCall	01/31/2016
Rodger Lee Sorensen	Soda Springs	01/31/2020
Mark Sweeney	Lewiston	01/31/2019

Aging, Idaho Commission on

341 W Washington Street, Boise, ID 83702 (208) 334-3833 www.idahoaging.com

To assist through advice, in the preparation and execution of plans, projects, and programs of the Office on Aging. Seven members, appointed by Governor. At least four members must be age 60 or older. Title 67, Chapter 50, *Idaho Code*

Mark Cloyd Brown	Idaho Falls	07/01/2018
Lorraine Marie Elfering	Parma	07/01/2015
David Perry Maestas	Hagerman	07/01/2018
David Michael Pankey	Lewiston	07/01/2017
Carey Ann Spears	Sagle	07/01/2017
Sharon D. Sturm	Blackfoot	07/01/2018
Victor B. Watson	Meridian	07/01/2017

Alfalfa and Clover Seed Commission

55 SW Fifth Avenue, Suite 100, Meridian, ID 83642 (208) 888-0988 www.tvalfalfaseed.org

To protect and improve the quality of alfalfa production. Title 22, Chapter 42, Idaho Code

Jared L. Gebauer	Homedale	6/30/2016
Steve Lejardi	Homedale	6/30/2017
Jim Little	Emmett	6/30/2015
Larry Meyer	Filer	6/30/2015
Lynn Nichols	Homedale	6/30/2016
Paul Rasgorshek	Nampa	6/30/2016
David Alan Reynolds	Kuna	6/30/2017
Joe Weitz	Caldwell	6/30/2016

Apple Commission, Idaho

PO Box 909, Parma, ID 83660 (208) 722-5111 www.idahoapples.com

To regulate and control the tax levied on apples and to utilize the funds thereby provided for the development of new markets, production research, and promotion of the apple industry. Appointed by the Governor. Title 22, Chapter 36, *Idaho Code*

Jim Lee Carver	Caldwell	07/01/2016
William J. Ford	Payette	07/01/2015
Kelly Henggeler	Fruitland	07/01/2015
David Obermeyer	Emmett	07/01/2017
Daniel R. Rowley	Caldwell	07/01/2016

Aquaculture Commission, Idaho

PO Box 790, Boise, ID 83701 www.agri.state.id.us

To promote and protect the sale of aquaculture products; to conduct research and determine new markets for aquaculture products. Title 22, Chapter 44, *Idaho Code*

Lynn Jay Babington	Hagerman	10/28/2015
Linda L. Lemmon	Hagerman	10/28/2015
Terry Patterson	Twin Falls	07/31/2016
Leo Ray	Buhl	07/31/2013

Architectural Examiners, Board of

PO Box 83720, Boise, ID 83720-0063 (208) 334-3233 www.ibol.idaho.gov

To examine the qualifications of architects in order to grant them licenses to practice in Idaho. Appointed by the Governor. Title 54, Chapter 3, *Idaho Code*

Peter Gale Anderson, Jr.	Chubbuck	01/06/2018
Jay Wayne Cone	Hailey	01/06/2020
Garth J. Jensen	Rexburg	01/06/2016
Daniel K. Mullin	Moscow	01/06/2019
Peter Hugh Rockwell	Boise	01/06/2019
Steven C. Turney	Meridian	01/06/2017

Arts, Idaho Commission on the

2410 Old Penitentiary Road, Boise, ID 83712 (208) 334-2119 www.arts.idaho.gov

To stimulate and encourage the study and presentation of the performing and fine arts. Appointed by the Governor. Title 67, Chapter 56, *Idaho Code*

Steven E. Allred	Montpelier	06/30/2017
Marsha C. Bjornn	Rexburg	06/30/2018
Steve Gibbs	Coeur d'Alene	06/30/2016
Vincent Hannity	Boise	06/30/2016
Kay Hardy	Boise	06/30/2015
Deena Ann Heath	Lewiston	06/30/2016
Susan Jacklin	Post Falls	06/30/2018
Delphine Dolores Keim	Moscow	06/30/2018
Aaron David Miles, Sr.	Lapwai	06/30/2017
Jan Mittleider	Twin Falls	06/30/2017
Rosemary B. Reinhardt	Boise	06/30/2015

Barber Examiners, State Board of

PO Box 83720, Boise, ID 83720-0063 (208) 334-3233 www.ibol.idaho.gov

To supervise the licensing of barbers. Appointed by the Governor. Title 54, Chapter 5, *Idaho Code*

Kevin Moriarty	Boise	07/01/2016
Ryan K. Nave	Idaho Falls	07/01/2015
Gussie O'Connor	Coeur d'Alene	07/01/2014

Barley Commission, Idaho

821 W State Street, Boise, ID 83702-5632 (208) 334-2090 www.idahobarley.org

To provide for the protection, promotion, study, research, analysis and development of markets concerning the growing and marketing of Idaho barley. Appointed by the Governor. Title 22, Chapter 40, *Idaho Code*

Scott William Brown	Soda Springs	07/01/2017
Timothy Bradley Dillin	Bonners Ferry	07/01/2016
Patrick L. Purdy	Boise	07/01/2015

Basin Environmental Improvement Project Commission

1005 W McKinley, Kellogg, ID 83837 (208) 783-4561 www.basincommission.com

Provide a system for environmental remediation, natural resource restoration and related measures to address heavy metal contamination in the Coeur d'Alene Basin. The system provided is intended to protect and promote the health, safety and general welfare of the people of Idaho in a manner consistent with local, State, Federal and tribal participation and resources. Title 39, Chapter 81, *Idaho Code*

Jack A. Buell	St. Maries	SAP
Marc S. Eberlein		SAP
Patrick "Mike" Fitzgerald		SAP
Curt Fransen	Garden City	SAP
Daniel H. Green	Hayden	SAP
Rob Hanson	Boise	SAP
N.L. "Bud" McCall	St. Maries	SAP
Leslee Stanley		SAP

Bean Commission, Idaho

821 W State Street, PO Box 2556, Boise, ID 83701 (208) 334-3520 www2.state.id.us/bean/

To promote Idaho's premier reputation as a consistent, top-quality, disease-free, dry and green bean seed producer and to promote beans as a nutritious and healthy food. Appointed by the Governor. Title 22, Chapter 29, *Idaho Code*

Bill Bitzenburg	Twin Falls	07/01/2017
J. Douglas Carlquist	Eden	07/01/2015
John L. Dean	Twin Falls	07/01/2018
Michael A. Goodson	Parma	07/01/2016
Gina Lohnes	Eden	07/01/2017
Dana Rasmussen	Paul	07/01/2018
Lorell Skogsberg	Nampa	07/01/2015
Don E. Tolmie	Parma	07/01/2016

Bear River Commission

106 W 500 S Ste 101 Bountiful, UT 84010 (801) 292-4662 bearrivercommission.org

To enter into agreements regarding the regulation and utilization of the waters of Bear River and all tributary streams. Appointed by the Governor. Title 42, Chapter 35, *Idaho Code*

Kerry D. Romrell	Montpelier	12/31/2016
Gary Spackman	Eagle	12/31/2015
Curtis L. Stoddard	Grace	12/31/2018

CHAPTER 3: Executive Branch

Executive

Beef Council, Idaho 2118 Airport Way, Boise, ID 83705 (208) 376-6005 www.idbeef.org

The Idaho Beef Council (IBC) was created in 1967 by cattlemen as a marketing organization for the Idaho beef industry, and to support a national beef marketing effort. Specifically, the Idaho Beef Council seeks to identify opportunities and implement programs which enhance the attributes of beef and the beef industry as viewed by consumers. Appointed by the Governor. Title 25, Chapter 29, Idaho Code

Bruce L. Billington	Twin Falls	07/01/2016
J. Morgan Evans	Downey	07/01/2017
Judith Woodie Hinman	Emmett	07/01/2016
Cevin Jones	Eden	07/01/2015
Scott Michael McNeley	Grand View	07/01/2017
Bruce L. Mulkey	Salmon	07/01/2015
Lou P. Murgoitio	Boise	07/01/2016
Franklin Dale Teunissen	New Plymouth	07/01/2015

Behavioral Health Planning Council, State

www.healthandwelfare.idaho.gov

Promote advocacy, collaboration, education and policy development to create a seamless behavioral health delivery system.

5 5		
Rosie Y. Andueza	Eagle	07/01/2015
Evangeline M. Beechler	Boise	07/01/2016
Abraham Francis Broncheau	Kamiah	07/01/2017
Jo Ann Bujarski	Meridian	07/01/2016
C. Stanley Calder	Coeur d'Alene	07/01/2015
Maria "Elda" Catalano	Kuna	07/01/2015
Carol A. Dixon	Boise	07/01/2015
Jane Donnellan	Boise	07/01/2015
Martha Ekhoff	Boise	07/01/2016
Shane Lee Evans	Boise	07/01/2015
Judy Gabert	Nampa	07/01/2016
Jennifer Griffis	Grangeville	07/01/2015
Rick Lee Huber	Rupert	07/01/2015
Susan "Kim" Jardine-Dickerson	Idaho Falls	07/01/2015
Marianne C. King	Boise	07/01/2015
Leanna Rose Landis	Boise	07/01/2016
Pat Y. Martelle	Star	07/01/2016
Bobbi Jo Matkin	Pocatello	07/01/2016
Holly Lyn Molino	Idaho Falls	07/01/2015
Angela Marie Palmer	Coeur d'Alene	07/01/2016
Tammy K. Rubino	Hayden	07/01/2016
Jody E. Sciortino	Boise	07/01/2016
Jon J. Shindurling	Idaho Falls	07/01/2016
Julie Williams	Boise	07/01/2015
Teresa Wolf	Lewiston	07/01/2016

Bingo-Raffle Advisory Board

1199 Shoreline Ln, Suite 100, Boise, 83702 (208) 334-2600 www.idaholottery.com

The Bingo-Raffle Board is responsible for making recommendations for the improvement of bingo and raffle operations and regulation to the state lottery commission, the governor and the legislature, including recommendations for administrative rules. Title 67, Chapter 77, *Idaho Code*

Rayelle Anderson	Rathdrum	01/07/2016
Roy E. Decker	Heyburn	01/07/2016
Wendy W.C. Diessner	Lewiston	01/07/2017
Dennis P. Duehren	Montpelier	01/07/2017
Shane J. Gehring	Nampa	01/07/2018
Wendy Lively	Ammon	01/07/2018

Blind & Visually Impaired, Commission for the

341 W Washington Street, Boise, ID 83702 (208) 334-3220 www.icbvi.state.id.us

ICBVI is a state agency which has been serving Idahoans since 1967. The agency assists blind and visually impaired persons to achieve independence by providing education, developing work skills, increasing self-confidence and helping them remainemployedor prepare for employment. Appointed by the Governor. Title 67, Chapter 54, *Idaho Code*

Travis J. Beck	Idaho Falls	07/01/2016
Michael D. Gibson	Nampa	07/01/2017
Sue A. Payne	Boise	07/01/2015
Britt Raubenheimer	Sandpoint	07/01/2015
Allan R. Schneider	Emmett	07/01/2015

Bond Bank Authority, Idaho

PO Box 83720, Boise, ID 83720-0091 (208) 334-3200 sto.idaho.gov

Allows municipalities to achieve economies of scale that will reduce costs to those paying principal, interest and other costs associated with the payment of municipal bonds. Title 67, Chapter 87, *Idaho Code*

Ron Crane	Nampa	01/07/2019
Len Crosby	Post Falls	07/01/2016
Marv Hagedorn	Meridian	11/30/2016
Ken Harward	Boise	07/01/2016
John Vander Woude	Nampa	11/30/2016

Brand Board, State

700 S Stratford Drive, PO Box 1177, Meridian, ID 83680-1177 (208) 884-7070 www.isp.idaho.gov

To fix the rate of tax levies on livestock and to regulate the fund provided thereby. Appointed by the Governor. Title 25, Chapter 11, *Idaho Code*

Thomas J. Basabe	Grandview	01/01/2017
Jack Davis	Kuna	01/01/2016
Ronald E. Davison	Prairie	01/01/2020
Merle Olsen	Bonners Ferry	01/01/2018
Kenneth J. Wood	Greenleaf	01/01/2019

Building Authority, State

755 W Front, Suite 200, Boise, ID 83702 (208) 345-6057

To provide sufficient office space and the necessary related facilities for state government and thus provide a more efficient and economical operation of state government. Title 67, Chapter 64, *Idaho Code*

Candice Allphin	Boise	01/01/2019
Timothy N. Anderson	Rigby	01/01/2018
Shelly Jo Enderud	Post Falls	01/01/2016
John Ewing	Meridian	01/01/2019
James C. Hammond	Coeur d'Alene	01/01/2017
Gregory J. Schade	Boise	01/01/2017
Bud Tracy	Malta	01/01/2016

Building Code Board, Idaho

1090 E Watertower St, Meridian, ID 83642 (208) 334-3896 dbs.idaho.gov

To act as an appeals board, code adoption and variance board, and an advisory board. Appointed by the Governor. Title 39, Chapter 41, *Idaho Code*

Michael Glenn Arrington	Jerome	07/01/2018
Travis J. Beck	Idaho Falls	07/01/2017
Andrew Bick	Boise	07/01/2016
Jason C. Blais	Boise	07/01/2017
Robert Charles Bleth	Boise	07/01/2017
Scott M. Buck	Emmett	07/01/2018
Daniel A. Hunter	Caldwell	07/01/2015
Dennis F. Schaffner	Eagle	07/01/2018
Mike Tracy	Meridian	07/01/2015
Janene Welch	Boise	07/01/2017

Canvassers, State Board of

PO Box 83720, Boise, ID 83720-0080(208) 334-2300

To canvass the results of both primary and general elections. Elected officials. Title 34, Chapter 12, *Idaho Code*

Ron Crane	Nampa	CWT
Lawerence Denney	Boise	CWT
Brandon Woolf	Boise	CWT

Capitol Commission, State

502 N Fourth Street, Boise, ID 83702 (208) 332-1826 www.capitolcommission.idaho.gov

The nine-member Idaho State Capitol Commission was created by the Legislature during its 1998 Session and charged with, among other things, developing a Master Plan for the restoration and refurbishment of the Capitol building. Title 67, Chapter 16, *Idaho Code*

Andrew Erstad	Boise	07/01/2019
Janet Gallimore	Boise	Ex-officio
Stephen Hartgen	Twin Falls	11/30/2014
Brad Little	Emmett	07/01/2018
Teresa Luna	Nampa	Ex-officio
Joy E. Richards	Hayden	07/01/2016
Joe Stegner	Boise	06/30/2017
Mary Symms-Pollot	Boise	07/01/2017
Jeff Youtz	Boise	Ex-officio

Carbon Sequestration, Advisory Committee

2270 Old Penitentiary Road, Boise, ID 83712 (208) 332-8650 swc.idaho.gov

The committee shall advise and assist the chairman of the soil conservation commission in preparing reports, recommend policies or programs to enhance the ability of Idaho agricultural and non-industrial private forest landowners to participate in system of carbon trading, encourage the production of education and advisory material regarding carbon sequestration on agricultural and forest lands and participation in systems of carbon or greenhouse emissions trading, identify and recommend areas of research, research the development of a greenhouse gas inventory and a mitigation action for the state of Idaho, and review the programs and policies of other states).

Karl Bokenkamp	Meridian	SAP
Claude Bruce	Payette	SAP
Don Buehler	Malad	SAP
Richard Furman	St. Maries	SAP
Brian Kummet	Culdesac	SAP
Thomas Lamar	Moscow	SAP
Paul Mann	Caldwell	SAP
Jodi Johnson Maynard	Moscow	SAP
Jacqueline McCloughan	Nampa	SAP
Travis McLing	Idaho Falls	SAP

Carbon Sequestration, A	dvisory Committee	(continued)
-------------------------	-------------------	-------------

Sian Mooney	Boise	SAP
Brian Oakey	Eagle	SAP
Jay O'Laughlin	Moscow	SAP
Randy Purser	Moore	SAP
Charlotte Reid	Firth	SAP
John Welhan	Pocatello	SAP
Dick Wittman	Culdesac	SAP

Catastrophic Health Care Cost Program (CAT Board)

700 W. Washington Street, Boise, ID 83701 (208) 345-9126 www.idcounties.org

Created in 1982 as a state agency, the "CAT Fund" is a 're-insurance' fund which uses state funds to support the county indigent program when healthcare costs exceed county guidelines, pursuant to Idaho statute. It is administered by the Idaho Association of Counties through a contract overseen by the board of directors consisting of 6 county commissioners, 4 legislators, a gov appointee and the director of the Department of Health and Welfare. Counties elect their district representatives for the board every two years on a staggered schedule, even numbered districts in even numbered years, and odd numbers in odd years. Title 57, Chapter 8, *Idaho Code*

Richard "Dick" Armstrong	Boise	CWT
Paul Christensen	Cassia County	
Roger Christensen		
Jim Guthrie	District 28	
Steve Hadley		
Dave High	Bellevue	01/02/2016
Greg Johnson	Lewis County	
Walt Kirby	Boundary County	
Tom Loertscher	District 31	11/30/2016
John Rusche	Disctrict 6	11/30/2016
Dan Schmidt	District 5	
Rick Yzaguirre	Ada County	

Certified Shorthand Reporters Board

700 W State Street, 1st Floor, Boise, ID 83720-0063 (208) 334-3233 www.ibol.idaho.gov

Byrl R. Cinnamon	Coeur d'Alene	07/01/2015
Susan G. Gambee	Boise	07/01/2016
Sue Israel	Ketchum	07/01/2017
Michael F. Peacock	Kellogg	07/01/2015
Darren B. Simpson	Blackfoot	07/01/2016

Cherry Commission, Idaho

PO Box 909, 118 N Second, Parma, ID 83660 (208) 772-5111 www.agri.state.id.us

To conduct a campaign of research, education and publicity. Appointed by the Governor. Title 22, Chapter 37, *Idaho Code*

Larry R. Ball	Caldwell	07/01/2016
Richard Lloyd Kincheloe	Caldwell	07/01/2017
James P. Mertz	Caldwell	07/01/2017
David B. Shaw	Emmett	07/01/2016
John Williamson	Caldwell	07/01/2015

Children at Risk Task Force

450 W State Street, 5th Floor, Boise, ID 83702 (208) 334-6618 www.idcartf.org

To review existing systems and procedures that ensure the protection of children from abuse and neglect. Executive Order No. 2006-30

Barton Adrian	Ketchum	04/01/2018
Tahna Barton	Twin Falls	04/01/2015
James R. Baugh	Boise	04/01/2018
Jennifer R. Bergin	Twin Falls	04/01/2019
Phares Book	Caldwell	04/01/2018
V. Susan Bradford	Boise	04/01/2018
Stephen J. Clark	Salmon	04/01/2017
JoAnn Marie Gemar	Buhl	04/01/2019
Douglas Terry Giddings	White Bird	04/01/2018
Kailamai Hansen	Coeur d'Alene	04/01/2019
Nadine McDonald	Grangeville	04/01/2018
Kirtlan G. Naylor	Boise	04/01/2016
Mark S. Rammell	Rexburg	04/01/2017
Jill S. Robertson	Pocatello	04/01/2018
Jennifer Tachell	Middleton	04/01/2019
Miren Unsworth	Kuna	04/01/2019
Molly Lu Vaughn	Boise	04/01/2019
Joshua M. Wickard	Boise	04/01/2019

Children's Trust Fund Board

PO Box 2015, Boise ID, 83701-2015 (208) 386-9317 idahochildrenstrustfund.idaho.gov

To reduce the occurrence of child abuse and neglect, and facilitate the exchange of information between groups concerned with families and children. Appointed by the Governor. Title 39, Chapter 60, *Idaho Code*.

Jill R. Andrus	Jerome	06/30/2016
Celia R. Asumendi	Caldwell	06/30/2017
S. Kay Christensen	Boise	SAP
Shannon Dunstan	Boise	SAP
Janet Goodliffe	Rexburg	06/30/2016
James Herrmann, Sr.	Sagle	06/30/2017

Children's Trust Fund Board (continued)

Sarah Leeds	Boise	06/30/2017
Amanda Pena	Boise	SAP
Jeanette S. Pinkham	Lapwai	06/30/2016
Brenda S. Stanley	Blackfoot	06/30/2017

Chiropractic Physicians, Board of

700 W State Street, 1st Floor, Boise, ID 83720-0063 (208) 334-3233 www.ibol.idaho.gov

To conduct examinations to ascertain the qualifications and fitness of applicants to practice chiropractic. Appointed by the Governor. Title 54, Chapter 7, *Idaho Code*

Charles H. Coiner	Twin Falls	07/01/2015
John C. Downey	Caldwell	07/01/2017
Michael Troy Henze	Boise	07/01/2015
Kathleen JoAnn McKay	Jerome	07/01/2016
Mary Jo White	Post Falls	07/01/2017

Commission on Uniform State Laws

PO Box 83720, Boise, ID 83720-0080 (208) 334-2814

To attend the national conference on uniform state laws; to report to the legislature an account of its transactions, and its advice and recommendations for legislation. Appointed by the Governor. Title 67, Chapter 17, *Idaho Code*.

Rex Blackburn	Boise	09/30/2017
J. Michael Brassey	Boise	09/30/2017
Bart M. Davis	Idaho Falls	09/30/2017
Dale G. Higer	Boise	09/30/2017

Contractors Board, Idaho

PO Box 83720, Boise, ID 83720-0063 (208) 334-3233 www.ibol.idaho.gov

Accepts and rejects applications for registration; enforces the minimum standards, requirements, qualifications and rules for the registration of contractors. Title 54, Chapter 52, *Idaho Code*

Gary Robert Bond	Twin Falls	07/01/2015
Charles Roy Ellis	Rigby	07/01/2017
Deborah Ann Karren	Rigby	07/01/2016
John Robert "Rob" Pilote	Caldwell	07/01/2018
Scott J. Schriber	Sandpoint	07/01/2016

Correction, State Board of

1299 N Orchard, Ste 110, PO Box 83720, Boise, ID 83720-0018 (208) 658-2000 www.idoc.idaho.gov

To administer the state penitentiary; to appoint a state board of pardons; and to supervise all persons placed on probation or on parole. Appointed by the Governor. Title 20, Chapter 2, *Idaho Code*

Debbie Field	Meridian	01/01/2017
David A. McClusky	Twin Falls	01/01/2019
Cindy P. Wilson	Meridian	01/01/2021

Cosmetology, Board of

700 W State Street, 1st Floor, Boise, ID 83720-0063 (208) 334-3233 www.ibol.idaho.gov

To license qualified cosmetologists. Appointed by the Governor. Title 54, Chapter 8, *Idaho Code*

Merrilyn Cleland	Boise	11/01/2014
Christy L. Duplantie	Lewiston	11/01/2016
Debra J. Hummel	Coeur d'Alene	11/01/2016
Bonnie D. Sermon	Boise	11/01/2015
Linda Swope	Twin Falls	11/01/2015

Council for the Deaf and Hard of Hearing

1720 Westgate Drive, Ste A, Room 134, Boise, ID 83704 (208) 334-0879 www.cdhh.idaho.gov

To coordinate state level programs to assure accommodation and access services for the deaf and hard of hearing. Appointed by the Governor. Title 67, Chapter 73, *Idaho Code*

Deseret Baker	Boise	07/01/2016
Joelynne Ball	Nampa	07/01/2015
Shannon C. Gower	Kuna	07/01/2017
Heidi Tryon Jeffs	Nampa	07/01/2016
Susan Lee Koepnick	Burley	07/01/2014
Ricahrd Garrett Lee	Rigby	07/01/2016
Russell Patterson	Rathdrum	07/01/2015
Steven G. Stubbs	Boise	07/01/2015
David Gerald Wilding	Gooding	07/01/2016

Council on Domestic Violence and Victim Assistance

304 N Eighth Street, Suite 140, Boise, ID 83720-0036 (208) 332-1540 www.icdv.idaho.gov

To serve as an advisory body for State programs and services affecting victims of domestic violence. Appointed by the Governor. Title 39, Chapter 52, *Idaho Code*

Dan Bristol	Burley	07/01/2016
Douglas Lee Graves	Boise	07/01/2015
Len C. Humphries	St. Anthony	07/01/2015
Karen Neill	Pocatello	07/01/2017

Council on Domestic Violence and Victim Assistance (continued)

Maggie Strowd	Caldwell	07/01/2016
Mia Marie Vowels	Moscow	07/01/2015
Sue Welch	Coeur d'Alene	07/01/2017

Council on Indian Affairs, Idaho

Legislative Services, PO Box 83720, Boise, ID 83720-0054 (208) 334-4850

Monitors and reviews legislation and state policies that impact state-tribal relations; advises the Governor, legislature and state departments and agencies on tribal relations between tribes and state government; establishes advisory committees on special subjects or projects; facilitates contracting between tribes and other entities; and makes by-laws for its own governance and procedure consistent with state law and the respective tribes.

Cherie Buckner-Webb	Boise	11/30/2016
Marcus J. Gibbs	Grace	11/30/2016
Jim Guthrie	McCammon	11/30/2016
David Hensley	Boise	SAP
Donna L. Pence	Gooding	11/30/2016

Council on Suicide Prevention, Idaho

450 W State Street, 3rd Floor, Boise, ID 83720-0036 (208) 860-1703/1-800-564-2120 www.spanidaho.org

To oversee the implementation of the Idaho Suicide Prevention Plan, to act as a proponent of prevention and to report progress annually to the Governor and the Legislature. Executive Order 2006-35

Kristy L. Broncho	Pocatello	10/25/2017
Pamela Catt-Oliason	Eagle	10/25/2016
Dieuwke A. Dizney-Spencer	Boise	10/25/2015
Jeni Griffin	Idaho Falls	10/25/2017
Linda C. Hatzenbuehler	Pocatello	10/25/2017
Karen E. Hostetter	Boise	10/25/2015
Kim Kane	Boise	10/25/2017
Ann D. Kirkwood	Meridian	10/25/2016
Heidi Marie Lasser	Boise	10/25/2015
Fred S. Martin	Boise	11/30/2016
Matthew B. Olsen	Pocatello	10/25/2017
Catherine M. Perusse	Sandpoint	10/25/2015
Linda Colleen Peterson	Boise	10/25/2015
Mary Theresa Pierce	Midvale	10/25/2017
John Ray Reusser	Boise	10/25/2016
Neva A. Santos	Eagle	10/25/2016
Laura Debora Senderowicz	Boise	10/25/2015
Amanda G. Wester	Boise	10/25/2015
William Stewart Wilder	Boise	10/25/2015

Credit Rating Enhancement Committee, Idaho

www.sto.idaho.gov

Creates an oversight committee to protect and enhance the credit rating of the State of Idaho by advising the Governor and the Legislature. Title 67, Chapter 12, *Idaho Code*

Ron Crane	Nampa	CWT
Len Crosby	Post Falls	07/01/2015
David Fulkerson	Boise	SAP
Timothy D. Hill	Boise	07/01/2015
Brad Little	Emmett	07/01/2015
Wayne Meuleman	Boise	07/01/2015
John Sager	Eagle	07/01/2015
Charles L. Winder	Boise	11/30/2016
Rick Youngblood	Nampa	11/30/2014

Criminal Justice Commission

PO Box 700, Meridian, ID 83680-0700 (208) 884-7160 www.saferidaho.com

Facilities communication among criminal justice professionals, improves professionalism, creates partnerships and improves cooperation and cooperation at all levels of the criminal justice system. Executive Order No. 2006-29

Richard "Dick" Armstrong	Boise	07/20/2015
Lisa Growette Bostaph	Boise	07/01/2017
Grant Burgoyne	Boise	11/30/2016
James Cawthon	Boise	07/20/2015
Daniel G. Chadwick	Boise	07/20/2015
Denton C. Darrington	Declo	07/01/2017
Elisha D. Figueroa	Eagle	07/01/2015
Margie Gonzalez	Caldwell	07/20/2015
Dan Hall	Jerome	07/20/2015
Sharon Harrigfeld	Boise	07/20/2015
Cassandra Jones	Boise	11/30/2016
Patti Anne Lodge	Caldwell	11/30/2016
Grant Loebs	Twin Falls	07/01/2015
Matt McCarter	Boise	07/01/2015
Mark Nye	Pocatello	11/30/2016
Patrick Owen	Boise	07/01/2017
Paul Panther	Nampa	07/20/2015
Ralph W. Powell	Meridian	11/30/2016
Gary Raney	Meridian	07/20/2015
Brent D. Reinke	Boise	07/20/2015
John Stegner	Moscow	07/01/2015
Sara B. Thomas	Meridian	07/20/2015
Mark Warbis	Meridian	07/20/2015
Rich Wills	Glenns Ferry	11/30/2016

Deaf and Blind, Idaho Bureau of Educational Services For The

1450 Main Street, Gooding, ID 83330 (208) 934-4457 www.isdb.idaho.gov

Executive Order (2009-14)

Diana E. Collins	Nampa	07/01/2016
Teresa Stivers Fritsch	Boise	07/01/2015
Michael Graham	Garden City	07/01/2016
Ramona Lee	Boise	07/01/2017
Cathi Denise Pierson	Gooding	07/01/2017
William James Russell	Eagle	07/01/2017
Steven L. Snow	Boise	07/01/2015
Sherri Ybarra	Mountain Home	CWT

Deferred Compensation Committee

700 W Jefferson, Statehouse, Room E205, Boise, ID 83720-0080 (208) 334-2300

Oversees administration of deferred compensation program for enrolled state employees. Executive Order 2013-05

Tim Hurst	Heyburn	SAP
Brian Kane		SAP
Brandon Woolf	Boise	CWT
Ben Ysursa	Boise	SAP

Dentistry, State Board of

350 N Ninth, Ste M-100, Boise, ID 83702 (208) 334-2369 isbd.idaho.gov

To ascertain the qualifications and fitness of applicants to practice dentistry or dental hygiene. Appointed by the Governor. Title 54, Chapter 9, *Idaho Code*

Carolyn Brammer	Meridian	02/01/2019
Nathan A. Catmull	Heyburn	02/01/2020
Daniel B. Davidson	Dalton Gardens	02/01/2017
Val Garn	Burley	02/01/2016
Richard H. George	Rigby	02/01/2019
Margaret (Meg) Long Woodhouse	Pocatello	02/01/2016
Tina Gustaveson Wilson	Bonners Ferry	02/01/2016
Scott Alan Wright	Boise	02/01/2018

Denturitry, Board of

700 W State Street, 1st Floor, Boise, ID 83720-0063 (208) 334-3233 www.ibol.idaho.gov

To promote competence and excellence in the providing of prosthetic dental appliances and services to the public at reasonable costs. Appointed by the Governor. Title 54, Chapter 33, *Idaho Code*

Richard Howell	Idaho Falls	01/01/2015
Pamela W. Miller	Nampa	01/01/2017
Lisa Penny	Nampa	01/01/2016
Rebecca Westerberg	Boise	01/01/2016
Carla Wolfrum	Priest River	01/01/2015

Developmental Disabilities Council

700 W State Street, 1st Floor, Boise, ID 83702-5868 (208) 334-2178 www.icdd.idaho.gov

Interdepartmental and interagency planning and advisory body for the departments and agencies of the State for the programs and services affecting persons with a developmental disability. Appointed by the Governor. Title 67, Chapter 67, *Idaho Code*

James R. Baugh	Boise	07/01/2017
Shiloh A. Blackburn	Pocatello	07/01/2015
Ian James Bott	Boise	07/01/2017
Dona Butler	Nampa	07/01/2015
Rebekah L. Casey	Coeur d'Alene	07/01/2016
Jean Christensen	Boise	07/01/2015
David L. Dekker	Jerome	07/01/2015
Tisha D. Dillon	Nampa	07/01/2016
Jane Donnellan	Boise	07/01/2015
Raul Enriquez, Jr.	Middleton	07/01/2016
Julie A. Fodor	Moscow	07/01/2015
Louis Sergio Garcia	Boise	07/01/2017
Jenniffer Ann Halladay	Kuna	07/01/2017
Jill Mathews	Boise	07/01/2017
Debra Parsons	Victor	07/01/2015
Natali C. Pellens	Post Falls	07/01/2016
Lance M. Pounds	Nampa	07/01/2016
Joe L. Raiden	Moscow	07/01/2016
TeRonda Robinson	Meridian	07/01/2017
Colleen Irene Sisk	Hayden	07/01/2017
Paul Tierney	Nampa	07/01/2015
Jacquie Watson	Boise	07/01/2016
Denise K. Wetzel	Moscow	07/01/2016

Dormitory Housing Commission

To prepare, carry out, acquire, lease and operate dormitory housing projects. Appointed by the Governor. Title 33, Chapter 21, *Idaho Code*

Fairfield	04/08/2017
Filer	04/08/2018
Jerome	04/08/2016
	Filer

Dormitory Housing Commission (continued)

College of Western Idaho		
Keith Bird	Meridian	05/31/2018
Gerald Hunter	Boise	05/31/2017
Deborah A. Kling	Nampa	05/31/2016
North Idaho College		
Michael "Mic" W. Armon	Coeur d'Alene	06/16/2017
John N. Marcheso	Coeur d'Alene	06/16/2015
Sandra E. Patano	Coeur d'Alene	06/16/2016

Drinking Water and Waste Water Professionals, Board of

700 W State Street, 1st Floor, Boise, ID 83720-0063 (208) 334-3233 www.ibol.idaho.gov

To safeguard the environment and protect the public health and to establish the minimum competency requirements of drinking water and wastewater operators and backflow assembly testers whose duties are prescribed by law.

Brad Don Andersen	Iona	04/23/2016
Jack Vincent Bennion	Filer	04/23/2015
Joan M. Cloonan	Garden City	04/23/2016
Curt Fransen	Garden City	SAP
Dion Ward Holton	Rathdrum	04/23/2015
Bryan A. Lacy	Lewiston	04/23/2017
John R. Lee	Boise	04/23/2017

Driving Businesses Licensure Board

700 W State Street, Boise, ID 83702 (208) 334-3233 www.ibol.idaho.gov

To help the public health, safety and welfare through the licensure and regulation of Driving Businesses. Chapter 54, Title 54, *Idaho Code*

-	-	
Theresa Ann Bradford	Caldwell	07/01/2017
Jason D. Jerome	Athol	07/01/2016
Wayne Patrick Johnson	Laclede	07/01/2015
Sally K. Phillips	Boise	07/01/2015
Lon Arthur Pyper, Sr.	Ammon	07/01/2017

Early Childhood Coordinating Council

450 W State Street, 3rd Floor, Boise, ID 83720-0036 (208) 334-5699 www.healthandwelfare.idaho.gov/

The Early Childhood Coordinating Council shall be responsible for developing a sustainable and coordinated statewide-plan to achieve mutually defined goals for early care and learning with evidence-based outcomes and approval and support from stakeholders and increase public awareness of quality early care and learning programs.

015
015
015
015
016
016
015

Early Childhood Coordinating Council (continued)

	(
Amanda Flores	Nampa	08/01/2015
William "Bill" Foxcroft	Boise	08/01/2015
Kent D. Hobbs	Pocatello	08/01/2017
Sherry Dee Iverson	Boise	08/01/2015
Nancy Lovanos	Nampa	08/01/2015
Fred S. Martin	Boise	11/30/2016
Paula Mason	Filer	08/01/2015
Kathryn A. McGill	Boise	08/01/2016
Ellen Neff	Twin Falls	08/01/2016
Elizabeth "Beth" Corcoran Oppenheimer	Boise	08/01/2015
Natali C. Pellens	Post Falls	08/01/2015
Emily Lyn Petersen	Kimberly	08/01/2015
Gary Rillema	Dillon	08/01/2015
Ericka Jane Rupp	Eagle	08/01/2015
JoLyn E. Sellin		08/01/2015
Omair Shamim	Meridian	08/01/2015
Roger E. Sherman	Boise	08/01/2017
Kristina D. Spain	New Plymouth	08/01/2016
Holly H. Whitworth	Idaho Falls	08/01/2015
Mechelle Wilson	Boise	08/01/2015

Economic Advisory Council, Idaho

700 W State Street, 2nd Floor, Boise, ID 83702 (208) 334-2470 www.commerce.idaho.gov

To advise the Department of Commerce in the preparation and execution of plans, projects and programs in the advertising of the state of Idaho. Appointed by the Governor. Title 67, Chapter 47, *Idaho Code*

Ron Amarel	Middleton	07/01/2016
Kelly C. Anderson	Burley	07/01/2015
Stephen F. Meyer	Hayden Lake	07/01/2015
Margaret Watson	Parma	07/01/2017
Arlen Wittrock	Pocatello	07/01/2017
Robin Woods	Moscow	07/01/2017
Mark Steven Young	Idaho Falls	07/01/2017

Education, State Board of

650 W State Street, Room 307, Boise, ID 83702 (208) 334-2270 www.boardofed.idaho.gov

Responsible for the general supervision of the state educational institutions and public school system. Appointed by the Governor. State Constitution, Article IX, Section 2; Title 33, Chapter 1, *Idaho Code*

Emma Lou Atchley	Ashton	07/01/2015
Deborah Critchfield	Oakley	07/01/2018
William "Bill" Goesling	Moscow	07/01/2016
David John Hill	Boise	07/01/2017
Roderic W. Lewis	Eagle	07/01/2015
Donald J. Soltman	Rathdrum	07/01/2019
Richard D. Westerberg	Preston	07/01/2019
Sherri Ybarra	Mountain Home	CWT

Executive

Electrical Board, Idaho

1090 E Watertower Street, Meridian, ID 83642 (208) 334-7142 dbs.idaho.gov/boards/index.html

To license electrical contractors and examine and license journeymen and to make inspections of electrical installations. Appointed by the Governor. Title 54, Chapter 10, *Idaho Code*

Denis Bryan Duman	Cottonwood	07/01/2017
Gregory Lyle Eagy	Boise	07/01/2016
Alfred Frieze	Boise	07/01/2015
Mark LaBolle	Deary	07/01/2017
Allan Perman	Nampa	07/01/2015
Dale Pippitt	Twin Falls	07/01/2015
Robert D. Scott	Boise	07/01/2015
Richard "Rick" W. Stark	Meridian	07/01/2015
Jeff Wheeler	Idaho Falls	07/01/2018

Electronic Recording Commission

Adopts standards to implement Chapter 31-2905, *Idaho Code*. Keeps the standards and practices of recorders in this state in harmony with the standards and practices of recording offices in other jurisdictions.

Michal Davidson	Boise	07/01/2017
Betty J. Dressen	Fruitland	07/01/2018
Jay Edwards	Weiser	07/01/2015
Joseph W. Larsen	Burley	07/01/2015
Dianna Lords	Boise	07/01/2017
Abbie Dawn Mace	St. Anthony	07/01/2018
Christopher D. Rich	Boise	07/01/2017

Emergency Communications Commission, Idaho

650 W State Street, Room 100, Boise ID, 83720-0003 (208) 332-1841 www.e911.idaho.gov

To determine the status and operability of statewide emergency communications systems and to recommend guidelines and standards of operation for consolidated emergency communications systems and to report the same to the Legislature. Title 31, Chapter 48, *Idaho Code*

Michele Carreras	Boise	07/01/2018
Bruce E. Cheeseman	Eagle	07/01/2018
Kevin Haight	Boise	Ex-officio
R. Scot Haug	Rathdrum	07/01/2016
Len C. Humphries	St. Anthony	07/01/2016
Jodi McCrosky	Meridian	07/01/2016
Garret Nancolas	Caldwell	07/01/2016
Jerry Piper	Cambridge	07/01/2018
William "Brad" Richy	Garden City	SAP
Paul Roberts	Eagle	07/01/2018
Lan Smith	Emmett	07/01/2016
Andy Snook	Boise	Ex-officio
Bryan Taylor	Caldwell	07/01/2016
Rich Wills	Glenns Ferry	07/01/2018

Emergency Medical Services Physician Commission, Idaho

(208) 334-4633

www.emspc.dhw.idaho.gov

To establish standards for scope and practice and medical supervision for certified personnel, ambulance services, and non-transport agencies licensed by the Department of Health and Welfare. Title 56, Chapter 10, *Idaho Code*

James D. Alter	Boise	08/01/2015
Ian Butler-Hall	Boise	08/01/2015
W. Eric Chun	Coeur d'Alene	08/01/2017
Paul W. Johns	Blackfoot	08/01/2015
James Joseph Karambay	Sandpoint	08/01/2017
Michael L. Lemon	Idaho Falls	08/01/2017
Veronica Mitchell-Jones	Coeur d'Alene	08/01/2017
Curtis Sandy	Pocatello	08/01/2017
Keith T. Sivertson	Ketchum	08/01/2015
Mark R. Urban	Boise	08/01/2015

Endowment Fund Investment Board, Idaho

816 W Bannock, Ste 301, Boise, ID 83702 (208) 334-3311 www.efib.idaho.gov

To provide professional investment management of state land grant endowment funds, the financial assets of the State Insurance Fund, the assets of the Judges' Retirement Fund, and the assets of certain state park endowments. Appointed by the Governor. Title 57, Chapter 7, *Idaho Code*

Neil Anderson	Blackfoot	04/11/2019
Warren R. Bakes	Hayden	04/11/2016
M. Dean Buffington	Boise	04/11/2019
Gavin Gee	Boise	04/11/2016
Tom Kealey	Boise	04/11/2017
Gary L. Mahn	Boise	04/11/2016
Susan K. Simmons	Boise	04/11/2017
Richelle Sugiyama	Boise	04/11/2017
Charles L. Winder	Boise	04/11/2019

Endowment Land Transaction Advisory Committee

To review the constitutional language for consistency with modern business practices.

Robert Follett	Meridian	SAP
Bryant Forrester	Boise	SAP
Kurt R. Gustavel	Boise	SAP
Jack Harty	Boise	SAP
George R. Kirk, II	Ketchum	SAP
Al Marino	Eagle	SAP
Robert Phillips	Meridian	SAP

Energy Resources Authority, Idaho

1015 W Hays Street, Boise, ID 83702 (208) 344-3873 www.iera.info

The agency's purpose is to provide for investor-owned, municipal and cooperative electric utilities that will serve Idaho customers. Title 67, Chapter 89, *Idaho Code*

Eric R. Anderson	Priest Lake	06/30/2016
George Eskridge	Dover	06/30/2019
Jackie R. Flowers	Idaho Falls	06/30/2018
Randolph J. Hill	Eagle	06/30/2017
Daniel Kunz	Boise	06/30/2018
Mark William Lliteras	Boise	06/30/2016
E. Robert (Bob) Mooney	Boise	06/30/2015

Environmental Quality, Board of

1410 N Hilton, Boise, ID 83706-1255 (208) 373-0465 www.deq.idaho.gov

To protect human health and preserve the quality of Idaho's air, land, and water for use and enjoyment today and in the future.

Kevin C. Boling	Coeur d'Alene	07/01/2015
Beth Elroy	Meridian	07/01/2016
Kermit Kiebert	Ponderay	07/01/2018
John Randolph MacMillan	Buhl	07/01/2015
Carol Mascarenas	Idaho Falls	07/01/2016
John McCreedy	Boise	07/01/2018
L. N. "Nick" Purdy	Picabo	07/01/2015

Examiners, Board of

700 W State Street 5th Floor, Boise, ID 83702 (208) 334-3100 www.sco.idaho.gov/web/sbe/sbeweb.nsf

To examine all claims against the state, except salaries and compensation fixed by law. Members serve by reason of their elected office. Idaho Constitution Article IV, Section 18; Title 67, Chapters 10 and 20, *Idaho Code*

Lawerence Denney	Midvale	CWT
C.L. "Butch" Otter	Boise	CWT
Lawrence Wasden	Nampa	CWT
Brandon Woolf	Boise	CWT

Examiners of Nursing Home Administrators, Board of

700 W State Street, Boise, ID 83702 (208) 334-3233 www.ibol.idaho.gov

To help protect the health, safety and welfare of the public through the licensure and regulation of nursing home administrators in Idaho. Title 54, Chapter 16, *Idaho Code*

Richard "Rich" F. Cartney	Idaho Falls	07/01/2017
Cathy Hart	Star	07/01/2017

Examiners of Nursing Home Administrators, Board of (continued)

Keith Holloway	Boise	07/01/2016
Zendi Meharry	Emmett	07/01/2016
Joshua R. Thompson	Pocatello	07/01/2015

Examiners of Residential Care Facility Administrators, Board of

700 W State Street, Boise, ID 83702 (208) 334-3233 www.ibol.idaho.gov

To help protect the public health, safety and welfare through the licensure and regulation of residential care facility administrators in Idaho. Title 54, Chapter 42, *Idaho Code*

Heidi Jolene Brough Nye	Nampa	07/01/2017
Benjamin E. Doty	Boise	07/01/2018
Kristen E. Hyde	Star	07/01/2017
Ann L. Moss	Boise	07/01/2016
Linda Simon	Boise	07/01/2015

Fish and Game Commission, Idaho

600 S Walnut Street, Boise, ID 83712 (208) 334-5159 fishandgame.idaho.gov

To provide for the preservation, protection, and perpetuation of Idaho's wildlife. Appointed by the Governor. Title 36, Chapter 1, *Idaho Code*

Kenneth T. Anderson	Rigby	06/30/2015
Lane William Clezie	Pocatello	06/30/2018
Brad Corkill	Cataldo	06/30/2017
Mark David Doerr	Kimberly	06/30/2016
Blake Owen Fischer	Meridian	06/30/2018
William M. Naillon	Challis	06/30/2016
Fred Trevey	Lewiston	06/30/2015

Food Quality Assurance Institute, Idaho

315 Falls Avenue, Twin Falls, ID 83301 (208) 732-5325 www.ifqal.com

Appointed by the Governor to oversee the management and operation of the Idaho Food Quality Assurance Laboratory in Twin Falls. The IFQAL's mission is to support Idaho agriculture. Title 67, Chapter 83, *Idaho Code*

Gayle Batt	Wilder	11/30/2016
Roger Batt	Wilder	07/01/2014
David Bennett	Boise	07/01/2014
Darrell Bolz	Caldwell	07/01/2016
Celia R. Gould	Buhl	CWT
John Hammel	Moscow	07/01/2016
Kelly Henggeler	Fruitland	07/01/2016
Wayne Hurst	Burley	07/01/2014
Phylis King	Boise	11/30/2016
Roy Lacey	Pocatello	12/31/2014
Mike Mason	Kimberly	07/01/2014

Food Quality Assurance Institute, Idaho (continued)

Frank Muir	Meridian	07/01/2014
Robert Naerebout	Twin Falls	07/01/2016
Sheryl Nuxoll	Cottonwood	12/31/2014

Forest Products Commission

PO Box 855, Boise, ID 83701 (208) 334-3292 www.idahoforests.org

To promote the economic and environmental welfare of the state by providing a means for the collection and dissemination of information regarding the management of the state's public and private forest lands and the forest products industry. Title 38, Chapter 15 *Idaho Code*.

Darin Robert Ball	Lewiston	07/01/2015
Michael D. Boeck	Sandpoint	07/01/2016
Jack A. Buell	St. Maries	07/01/2015
Mary Farnsworth	Coeur d'Alene	SAP
Shannon R. Fuchs	Grangeville	07/01/2016
Gerry Ikola	McCall	07/01/2015
Laura Michele Johnson	Eagle	SAP
Shawn Keough	Coeur d'Alene	SAP
Kurt S. Pregitzer	Moscow	SAP
Jake Joseph Reynolds	Boise	SAP
Tom Schultz	Boise	SAP

Grape Growers and Wine Producers Commission

117 N 9th Avenue, Ste 2, Caldwell, ID 83606 (208) 455-8354 www.idahowines.org

To encourage the planting and development of native vineyards and the production of wine. Appointed by the Governor. Title 54, Chapter 36, *Idaho Code*

Gregg P. Alger	Caldwell	07/01/2017
Dale Lee Jeffers	Nampa	07/01/2015
Maurine A. Johnson	Greenleaf	07/01/2016
Stephen R. Meyer	Sandpoint	07/01/2017
Melissa A. Sanborn	Juliaetta	07/01/2015

Hazardous Waste Facility Siting License Application Review Panel

H & W Environmental Quality Division, 1410 N Hilton, Boise, ID 83706 (208) 373-0458

Panel members are named when Hazardous Waste Facility license applications are received by DEQ. 39-5812, *Idaho Code*.

Suzanne Budge	Boise	03/06/2018
Jay F. Kunze	Pocatello	03/06/2018
Mark P. VonLindern	Lewiston	03/06/2018

Health and Welfare, State Board of

450 W State Street, Boise, ID 83702 (208) 334-5500 www.healthandwelfare.idaho.gov

To formulate overall rules and regulations for the Department of Health and Welfare and to advise its director. Appointed by the Governor. Title 39, Chapter 1, *Idaho Code*

		· ·
Richard "Dick" Armstrong	Boise	SAP
James Vincent Giuffre	Boise	01/07/2019
Lee Heider	Twin Falls	CWT
Wendy Jaquet	Ketchum	01/01/2017
Darrell Kerby	Bonners Ferry	01/07/2019
Janet Penfold	Driggs	01/01/2017
Tammy Perkins	Boise	SAP
Richard Roberge	Caldwell	01/07/2019
Tom Stroschein	Moscow	01/07/2017
Stephen Weeg	Pocatello	01/07/2019
Fred Wood	Burley	CWT

Health Facilities Authority, Idaho

1087 W River Street, Ste 250, PO Box 8867, Boise, ID 83707 (208) 342-8772 www.idhfa.org

To improve the health, welfare and living conditions of the people of Idaho through adequate medical care and health facilities. Appointed by the Governor. Title 39, Chapter 14, *Idaho Code*

Sean J. Coletti	Ammon	07/01/2018
John Katovich	St. Maries	07/01/2019
Tom Katsilometes	Meridian	07/01/2019
Ruth Keeth	Boise	07/01/2015
B. J. Swanson	Troy	07/01/2016
Michael P. Wilson	Coeur d'Alene	07/01/2018
Thomas Zabala	Boise	07/01/2017

Health Insurance Exchange Board, Idaho

To establish a state-created, market driven health insurance exchange that will facilitate the selection and purchase of individual and employer health insurance plans.

Jeff Agenbroad	Nampa	04/10/2017
Richard "Dick" Armstrong	Boise	04/10/2017
Jerry Roy Edgington	Boise	04/10/2017
Hyatt Erstad	Boise	04/10/2017
Mark Estess	Boise	04/10/2017
Zelda Geyer-Sylvia	Boise	04/10/2017
Margaret Henbest	Boise	04/10/2017
Scott Kreiling	Boise	04/10/2017
John Livingston	Boise	04/10/2017
Kelley Packer	McCammon	04/10/2017
Jim Rice	Caldwell	04/10/2017
John Rusche	Lewiston	04/10/2017
Kevin Coyne Settles	Boise	04/10/2017
Tom Shores	Boise	04/10/2017
Candace Deann Sweigart	Eagle	04/10/2017

Health Insurance Exchange Board, Idaho (continued)

Karen Vauk	Boise	04/10/2017
Fernando Veloz	Meridian	04/10/2017
Stephen Weeg	Pocatello	04/10/2017

Health Quality Planning Commission

450 W State Street, Boise, ID 83702 (208) 334-5500 www.healthandwelfare.idaho.gov

Title 56, Chapter 10, Idaho Code

-		
Angela Lynne Beauchaine	Boise	07/01/2017
Scott Carrell	Boise	07/01/2016
Tim Dunnagan	Boise	07/01/2015
Ted Epperly	Meridian	07/01/2015
Zelda Geyer-Sylvia	Boise	07/01/2016
Casey Meza	Orofino	07/01/2016
David Pate	Boise	07/01/2016
J. Robert Polk	Boise	07/01/2015
Richard E. Rainey	Boise	07/01/2015
John Rusche	Lewiston	07/01/2015

Heating, Ventilation and Air Conditioning Board, Idaho

1090 E Watertower Street, Meridian, ID 83642 dbs.idaho.gov

To administer and supervise the design, construction and installation, improvement, extension and alteration of heating, ventilation and air conditioning systems in all buildings, residences and structures in the state. Title 54, Chapter 50, *Idaho Code*

Dan Brizee	Twin Falls	05/08/2016
William Andrew Carter	Boise	05/08/2015
Bruce William Graham	Grangeville	05/08/2017
Tim M. LaMott	Eagle	05/08/2017
Ted F. Sermon	Idaho Falls	05/08/2016
Arlyn Jay Tietz	Lewiston	05/08/2015
William Carl VanDeGrift	Boise	05/08/2015

Hispanic Affairs, Commission on

304 N 8th Street, Ste 236, Boise, ID 83720-0006 (208) 334-3776 icha.idaho.gov

To develop policies and programs focusing on the problems and needs of Hispanic people. Title 67, Chapter 72, *Idaho Code*

Juan Alvarez	Idaho Falls	07/01/2016
Raquel Romero Arenz	Twin Falls	07/01/2017
Greg Chaney	Caldwell	11/30/2016
Sue Chew	Boise	11/30/2016
Tim Corder	Mountain Home	07/01/2016
Dan Johnson	Lewiston	11/30/2016
Lucy R. Juarez	Boise	07/01/2015
Roy Lacey	Pocatello	11/30/2016
Carmen Suarez	Moscow	07/01/2015

Historical Records Advisory Board, State

Idaho History Center, 2205 E Old Penitentiary Rd, Boise, 83712 (208) 514-2321 history.idaho.gov/shrab.html

To consider historical records planning and to encourage preservation of historical records. Appointed by the Governor. Title 44 Chapter 24, U.S. Code

Stephen R. Barrett		10/20/2016
Max C. Black	Boise	10/20/2015
Jeffrey Bryant	Idaho Falls	10/20/2013
Debbie K. Geyer	Caldwell	10/20/2015
David R. Matte	Boise	10/20/2016
Jennifer Audrey Stevens	Boise	10/20/2016
Alan K. Virta	Boise	10/20/2015

Honey Advertising Commission, Idaho

55 SW 5th Avenue, Ste 100, Meridian, ID 83642 (208) 888-0988 www.agri.idaho.gov

To plan and conduct a campaign for honey and honey byproduct advertising, publicity, merchandising, sales promotion and research. Appointed by the Governor. Title 22, Chapter 28, *Idaho Code*.

Jay S. Miller	Blackfoot	01/01/2018
Phil Puckett	Kamiah	01/01/2016
Dale Reisinger	Emmett	01/01/2016

Horse Board

803 Canyon Road, Hailey, ID 83333 (208) 788-7111 www.idahohorseboard.com

To promote the horse industry of this state. Appointed by the Governor. Title 25, Chapter 25, *Idaho Code*

Connie Blayney	Caldwell	07/01/2015
A. Mark Brown	American Falls	07/01/2016
Charlene Cooper	Caldwell	07/01/2016
Edward P. Duren	Soda Springs	07/01/2017
Anna Lucy Keller	Pocatello	07/01/2015
Earl A. Lilley	Emmett	07/01/2015
Edward J. McNelis	Nampa	07/01/2017

Housing and Finance Association, Idaho

565 W Myrtle Street, PO Box 7899, Boise ID 83707-1899 (208) 331-4889 www.ihfa.org

To coordinate, between private enterprise and state and local government, housing for low income families. Appointed by the Governor. Title 67, Chapter 62, *Idaho Code*. Formerly Idaho Housing Agency.

Darlene M. Bramon	Eagle	07/01/2016
Ralph G. Cottle	Pocatello	07/01/2018
Mark P. Dunham	Boise	07/01/2016
John Insinger	Boise	07/01/2016

Steven R. Keen	Boise	07/01/2018
Jeff Nesset	Lewiston	07/01/2018
Dave Wilson	Ketchum	07/01/2016

Humanities Council, Idaho

217 W State, Boise, ID 83702 (208) 345-5346 www.idahohumanities.org

Dedicated to increasing the awareness, understanding, and appreciation of the humanities in Idaho

Trent Clark	Soda Springs	10/31/2016
Susan F. Gibson	Boise	10/31/2016
Jo Ann K. Nelson	Coeur d'Alene	10/31/2016
John M. Ysursa	Boise	10/31/2016

Human Rights, Idaho Commission on

317 W Main Street, Suite 400, Boise, ID 83702 (208) 334-2873 humanrights.idaho.gov

To provide for execution within the State policies embodied in the federal Civil Rights Act of 1964. To secure for all individuals within the State freedom from discrimination because of race, color, religion, national origin, or sex. To investigate complaints by any person claiming to be aggrieved by a discriminatory practice. Appointed by the Governor. Title 67, Chapter 59, *Idaho Code*.

· · ·		
Ruthie Johnson	Hayden Lake	07/01/2017
Joe B. McNeal	Mountain Home	07/01/2015
Sheila A. Olsen	Idaho Falls	07/01/2017
Hyong K. Pak	Twin Falls	07/01/2014
Megan Ronk	Meridian	07/01/2016
Brian Scigliano	Boise	07/01/2016
Kevin Coyne Settles	Boise	07/01/2015
Andrea Wassner	Boise	07/01/2015
Estella O. Zamora	Caldwell	07/01/2016

Idaho Code Commission

PO Box 388, Boise, ID 83701 (208) 345-7832 www.sos.idaho.gov/pubs/sospubs.htm

To keep current so far as practicable a compilation known as the *Idaho Code*. Appointed by the Governor. Title 73, Chapter 2, *Idaho Code*

R. Daniel Bowen	Boise	12/1/2020
Lawerence Denney	Midvale	Ex-officio Secretary
Andrew Paul Doman	St. Maries	12/1/2018
Jeremy Pisca	Garden City	12/1/2016
Max Sheils		

Idaho Global Entrepreneurial Mission Council (IGEM)

Steven E. Aumeier	Idaho Falls	SAP
Gayle Batt	Wilder	SAP
William Gilbert, Jr.	Boise	SAP
Howard Grimes	Pocatello	SAP
Von Hansen	Eagle	SAP
David John Hill	Boise	SAP
John "Jack" McIver	Moscow	SAP
Mark Rudin	Boise	SAP
Douglas A. Sayer	Blackfoot	SAP
Jeffery Sayer	Eagle	SAP
Rick Stott	Meridian	SAP
John H. Tippets	Montpelier	SAP

Independent Living Council, State

816 W Bannock Street, Ste 202, Boise, ID 83702 (208) 334-3800 www.silc.idaho.gov/

To assist citizens with disabilities to have a greater voice in obtaining services. Executive Order No. 2992-05 Executive Order No. 2002-05

Eric E. Bjork	Boise	SAP
Sean Scott Burlile	Boise	05/28/2016
Heidi Fae Caldwell	New Plymouth	05/28/2014
Janice Carson	Moscow	05/28/2014
Jane Donnellan	Boise	SAP
Virgil Edwards	Coeur d'Alene	05/28/2016
Raul Enriquez, Jr.	Middleton	SAP
Deana Gilchrist	Boise	05/28/2014
Ruth B. Gneiting	Sterling	05/28/2016
Melva A. Heinrich	Twin Falls	05/28/2015
Rick Lee Huber	Rupert	05/28/2016
Laurie C. Lowe	Boise	05/28/2014
Dean C. Nielson	Idaho Falls	05/28/2016
Natalie Powell Peterson	Meridian	SAP
Hernan Reyes	Caldwell	05/28/2014
Mike G. Smith	Moscow	05/28/2016
James Steed	Pocatello	05/28/2015
Larry Alvin Topp	Coeur d'Alene	05/28/2016
Susan P. Wade	Idaho Falls	05/28/2016
Nancy Wise	Boise	SAP

Industrial Commission, Idaho

317 Main Street, Boise ID, 83702 (208) 334-6000 www.iic.idaho.gov

To administer the Workmen's Compensation Law, to hear and decide all appeals of administrative findings of the Department of Employment involving the Employment Security Law, and to process and administer claims filed against the Firemen's Retirement Fund. Appointed by the Governor. Title 72, Chapters 5, 13, and 14, *Idaho Code*.

Thomas P. Baskin	Boise	01/13/2021
Thomas E. Limbaugh	Fruitland	01/14/2019
R.D. Maynard	Meridian	01/13/2017

Innovation Council, Idaho

Advise the Idaho Department of Commerce, other state agencies and universities on ways to leverage the state's technological innovations into economic growth.

Don Dietrich	Boise	SAP
Kenneth Edmunds	Twin Falls	SAP
Steve Hodges	Boise	SAP
Jefferson Jewell	Boise	SAP
Doublas A. Sayer	Blackfoot	SAP
Jason Stolworthy	Idaho Falls	SAP
Mark Warbis	Meridian	SAP
Michael P. Wilson	Coeur d'Alene	SAP
Robin Woods	Moscow	SAP

Insurance Fund Board, State

1215 W State, PO Box 83720, Boise, ID 83720-0044 (208) 332-2200 www.idahosif.org

To direct the policies and operation of the state insurance fund to assure that the state insurance fund is run as an efficient insurance company, remains actuarially sound and maintains the public purposes for which the state insurance fund was created. Enacted by provisions of HB 774,aa Chapter 428 of the 1998 Legislature

• •	-	-	
Max C. Black		Boise	04/03/2018
Terry Gestrin		Donnelly	12/01/2016
Rod Higgins		Eagle	04/03/2018
Todd Lakey		Nampa	04/30/2016
Steve Landon		Chubbuck	04/30/2016

Judicial Council

PO Box 1397, Boise, ID 83701 (208) 334-2253 www.judicialcouncil.idaho.gov

To conduct studies for the improvement of administration of justice; make reports to supreme court and legislature, recommend the removal, discipline and retirement of judicial officers and such other duties as assigned by law. Title 1, Chapter 21, *Idaho Code*.

Roger Burdick	Boise	CWT
Elizabeth "Liz" Susan Chavez	Lewiston	07/01/2017
Joel P. Hazel	Coeur d'Alene	06/30/2017
Reed Larsen		06/30/2021
J. Philip Reberger	Boise	07/01/2015
Thomas Ryan	Caldwell	06/30/2019
Kathy Simpson	Idaho Falls	06/30/2019
Steven A. Tuft	Burley	06/30/2016

Juvenile Corrections, Board of

954 W Jefferson, Boise, ID 83720-0285 (208) 334-5100 ext 451 www.djc.state.id.us

To advise the governor and the department director on fiscal, policy, and administrative matters concerning Idaho's juvenile correctional system. Executive Order 2006-38

Barry M. Black	Coeur d'Alene	12/31/2015
Denton C. Darrington	Declo	12/31/2017
Shawn L. Hill	Idaho Falls	12/31/2019
Patti Anne Lodge	Caldwell	SAP
Rich Wills	Glenns Ferry	SAP

Juvenile Justice Commission

400 N Tenth Street, 2nd Floor, Boise, ID 83702 (208) 334-5100 ijjc.idaho.gov

To develop the state's three-year Juvenile Justice Plan. To review the federal grant fund applications from the districts. To perform such other duties that the Juvenile Justice & Delinquency Prevention Act requires to be performed by the advisory group referenced in Title 42, Section 5633 (a) (3), *U.S. Code*.

Denise J. Blevins	Moscow	07/01/2017
Darrell Bolz	Caldwell	07/01/2017
Stacy Sharp Brown	Bonners Ferry	07/01/2015
Darin Brent Burrell	Rexburg	07/01/2017
Marurice Archie Canfield	Pocatello	07/01/2017
Susan Delyea	Garden City	07/01/2016
Ismael Ricardo Fernandez	Wilder	07/01/2017
Kyle D. Fisher	Kimberly	07/01/2017
Fernando E. Flores	Nampa	07/01/2016
Tina M. Freckleton	Meridian	07/01/2016
Kailamai Hansen	Coeur d'Alene	07/01/2016
Jazmin Shonderi Hill	Idaho Falls	07/01/2017
Mark Alan Ingram	Shoshone	07/01/2017
Brooke Brittany Jones	Boise	07/01/2017
Dale Alan Kleinert	Boise	07/01/2016
Ashley L. Kuber	Meridian	07/01/2017
Samantha Marie Lahman	Kamiah	07/01/2015
Nancy Lopez	Shelley	07/01/2017
Lorin Nielsen	Arimo	07/01/2017
Chelsi Jo Nygaard	Potlatch	07/01/2016
Matthew B. Olsen	Pocatello	07/01/2017
Chris David Palmer	Meridian	07/01/2016
David E. Peters	Blackfoot	07/01/2017
Carolyn Peterson	Hayden	07/01/2016
Andrew R. Rodriguez	Nampa	07/01/2017
Anna M. Rodriguez	Nampa	07/01/2016
Korey Lynn Solomon	Kimberly	07/01/2017
Lisa Marie Taylor	Lewiston	07/01/2017
William W. Thompson	Moscow	07/01/2015
Beverly Wilder	St. Anthony	07/01/2016

Lake Pend Oreille Basin Commission

1224 Washington Ave., Suite 101, Sandpoint, ID 83864 (208) 263-5310 ext.107 lakescommission.wordpress.com

The Lake Pend Oreille, Pend Oreille River, Priest Lake and Priest River commission shall have the duty to study, investigate and select ways and means of controlling the water quality and water quantity as they relate to waters of Lake Pend Oreille, Pend Oreille River, Priest Lake and Priest River for the communities' interests and interests of the state of Idaho and for the survival of the native species of fish contiguous to the Pend Oreille Priest Basin. Title 39, Chapter 85, *Idaho Code*.

Brent Baker	Athol	07/24/2017
Marc Brinkmeyer	Sandpoint	07/24/2017
Ford Elsaesser	Sandpoint	07/24/2015
Craig Hill	Priest Lake	07/24/2016
Linda Mitchell	Sagle	07/24/2015
Lawrence Wasden	Nampa	CWT

Land Board, State

300 N 6th Street, PO Box 83720, Boise, ID 83720-0050 (208) 334-0200 www.idl.idaho.gov

Headed by the Land Commissioner who is subject to the general regulation and control of the State Board of Land Commissioners with responsibility for the direction, control, and disposition of the public lands of the State. Ex-officio. State Constitution, Article IX, Sections 7 and 8; Title 58, Chapter 1, *Idaho Code*.

Lawerence Denney	Midvale	CWT
C.L. "Butch" Otter	Boise	CWT
Lawrence Wasden	Nampa	CWT
Brandon Woolf	Boise	CWT
Sherri Ybarra	Mountain Home	CWT

Landscape Architects, Idaho Board of

700 W State Street, 1st Floor, Boise, ID 83720-0063 (208) 334-3233 ibol.idaho.gov

To license and supervise landscape architects. Appointed by the Governor. Title 54, Chapter 30, *Idaho Code*.

Jon Fritz Breckon	Boise	07/01/2016
William A. "Fred" Ogram IV	Hayden Lake	07/01/2015
James A. Thomas	Boise	07/01/2018

Lava Hot Springs Foundation

PO Box 669, Lava Hot Springs, ID 83246 (208) 776-5221 www.lavahotsprings.com

To have a general supervision of all personal property and the lands and property of the state situated within and near Lava Hot Springs. Appointed by the Governor. Title 67, Chapter 44, *Idaho Code*.

Irene "Cookie" Bergendorf	Lava Hot Springs	05/01/2019
Steven L. Brown	Pocatello	05/01/2017
Shawnae Hamilton Somsen	Wayan	05/01/2020
Gradyn D. Staley	Inkom	05/01/2018
Lisa Wood	Pocatello	05/01/2019

Legislative Compensation Committee

Legislative Services, PO Box 83720, Boise, ID 83720-0054 (208) 334-2475 www.legislature.idaho.gov

To set the rate of compensation and allowable expenses of legislators. Three members appointed by the Governor, three by the Supreme Court. Title 67, Chapter 4, *Idaho Code*.

Don Martin Burtenshaw	Terreton	06/30/2014
Bill Daniels	Boise	06/30/2015
Debora Kristensen	Boise	06/30/2018
Reed Larsen	Pocatello	06/30/2015
William F. "Bud" Yost	Nampa	06/30/2017
Eve Gay Yost	Meridian	06/30/2017

Lewis and Clark Trail Committee, Idaho

112 W 4th Street, Moscow, ID 83843 (208) 882-1504 www.visitidaho.org/lewisandclark

To promote public awareness of the historical significance of the Lewis and Clark Expedition and encourage the development and protection of historical sites and outdoor recreational resources along the Lewis and Clark Trail. Appointed by the Governor.

Hope Ann Benedict	Salmon	SAP
James R. Fazio	Moscow	SAP
Gina L. Knudson	Salmon	SAP
Brian Miller	Boise	SAP
Keith Petersen	Lewiston	SAP
Patricia A. Rathmann	Moscow	SAP
Robert Allen Russell	Salmon	SAP
Anne Schorzman	Boise	SAP

Libraries, Idaho Commission for

325 W State Street, Boise, ID 83702 (208)334-2150 www.libraries.idaho.gov

To assist libraries in building the capacity for better serve their clientele.

John Held	Payette	06/30/2017
L. David Mecham	Firth	06/30/2015
Pat Raffee	Post Falls	06/30/2018

Libraries, Idaho Commission for (continued)

Sara Staub	Blackfoot	06/30/2016
Larry Weeks	Boise	06/30/2019

Leadership In Nuclear Energy Commission 2.0 (LINE 2.0) line.idaho.gov

Executive Order 2013-02

Steven E. Aumeier	Idaho Falls	SAP
Scott Bedke	Oakley	SAP
Larry Craig	Boise	SAP
Bart M. Davis	Idaho Falls	SAP
Jeff Feeler	Boise	SAP
Howard Grimes		SAP
John Grossenbacher	Idaho Falls	SAP
John Kotek		SAP
Steve Laflin		SAP
Tom Perry	Boise	SAP
John Revier		SAP
Mark Rudin	Boise	SAP
Jeffery Sayer	Eagle	SAP
Nathan Small		SAP
Robert Smith		SAP
Jeff Thompson	Idaho Falls	SAP
Mike Virtue		SAP
Brian Whitlock	Meridian	SAP

Liquefied Petroleum Gas Safety Board, Idaho

700 W State Street, 1st Floor, Boise, ID 83720-0063 (208) 334-3233

www.ibol.idaho.gov

Authorize all disbursements, approve and administer qualifying examinations for license application, supervise the approval and issuance of licenses, renew licenses, accept complaints and conduct investigations, require and conduct inspections of licensed facilities, conduct disciplinary proceedings and make and publish rules not inconsistent with laws of the state which are necessary to carry our provisions.

Edward A. Button	Moscow	07/01/2015
Thomas E. Coates	Challis	07/01/2016
Richard B. Davies	Nampa	07/01/2017
Jay T. Hill	Rexburg	07/01/2018
David J. Summers	Soda Springs	07/01/2017

Lottery Commission, Idaho

1199 Shoreline Lane, Ste 100, Boise, ID 83702 (208) 334-2600 www.idaholottery.com

To establish goals and objectives for the state lottery to generate revenue for the state. Appointed by the Governor. Title 67, Chapter 74, *Idaho Code*.

William Craig Corbett	Grace	01/01/2020
Melville W. Fisher II	Garden City	01/01/2018
Susan D. Kerrick	Lewiston	01/01/2019
David Keyes	Sandpoint	01/01/2016
Gary Glenn Michael	Boise	01/01/2017

Magistrates Commission

451 W. State, Boise, ID 83725 www.isc.idaho.gov

To determine the number and location and appoint the magistrates in each judicial district, to set the salaries of the magistrates based on legislative appropriations, and to conduct studies for the improvement of administration of justice commissioners (or a member appointed by the chairman) of each county in the district, the mayors of three municipalities (at least one of over 10,000 population) located within the district and appointed by the Governor, the administrative judge (or district judge appointed by him) of the district, and two attorneys appointed by the Idaho State Bar in a non-voting capacity. Each member of the commission serves a six year term except the non-voting attorneys who serve two year terms. Title 1, Chapter 22, *Idaho Code*.

District 1 (208)446-1221		
David Anderson	Bonners Ferry	01/01/2016
Ronald G. Jacobson	Post Falls	01/01/2016
Don Pischner	Coeur d'Alene	06/30/2017
Mac Pooler	Kellogg	01/01/2017
Shannon Syth	Sagle	06/30/2017
District 2 (208)799-3050		
David L. Brown	Potlatch	01/01/2020
Robert Coleman	Lewiston	01/01/2017
Ferris Paisano III	Lapwai	06/30/2017
Kevin Poole	Lewiston	01/01/2016
Norm Steadman	Weippe	01/01/2016
District 3 (208)454-7360		
John Bechtel	Wilder	06/01/2019
Robert L. Henry	Nampa	01/02/2016
Penny E. Lancaster	Weiser	06/06/2017
Edward J. McNelis	Nampa	06/06/2017
Gordon W. Petrie	Emmett	01/02/2016
District 4 (208)287-7500		
Tammy De Weerd	Meridian	01/10/2016
Mary Hartung	Boise	06/30/2017
Rayola Jacobsen	Boise	06/30/2017
Nathan Mitchell	Star	01/01/2020
Connie Wills	Glenns Ferry	05/08/2015
District 5 (208)736-4085		
Jon Anderson	Burley	06/30/2017
Michael D. Brown	Rupert	01/02/2020
Jay Darrington	Declo	01/02/2016
Don Hall	Twin Falls	01/02/2016
Marty Orwig	Sun Valley	06/30/2017
District 6 (208)236-7355	•	
Marc G. Beitia	American Falls	06/30/2017
Brian Blad	Pocatello	06/30/2016
Lonna Jean Conroy	McCammon	06/30/2017
Kevin B. England	Chubbuck	06/30/2018
Verna A. Walker	Pocatello	06/30/2017
District 7 (208)529-1350 ext 1341		
Marsha C. Bjornn	Rexburg	06/30/2017
Ray Hart	Idaho Falls	06/30/2017
Leo R. Marshall	Salmon	06/30/2018
Neils Thueson	St. Anthony	06/30/2018
Richard Woodland	Rexburg	06/30/2018

Manufactured Housing Board

1090 E Watertower Street, Meridian, ID 83642 (208) 332-7151 dbs.idaho.gov/boards/index.html

To advise the director of Labor and Industrial Services in the administration and enforcement of manufactured home dealers and brokers licensing. Appointed by the Governor. Title 44, Chapter 21, *Idaho Code*.

Karyn Brown Felix	Eagle	01/01/2015
Kelly L. Gates II	Filer	01/01/2016
Donald R. Kiehl	Nampa	01/01/2017
Brian Mattson	Blackfoot	01/01/2015
Larry A. Skinner	Orofino	01/01/2017

Massage Therapy, Board Of

700 W State Street, 1st Floor, Boise, ID 83720-0063			
(208) 334-3233			
www.ibol.idaho.gov			
Linda Ann Chatburn	Boise	07/01/2015	
Gail L. King	Blackfoot	07/01/2016	
Gayla Nickel	Idaho Falls	07/01/2016	
Ione Springer	Caldwell	07/01/2017	
Paul J. Weston	Moscow	07/01/2017	

Medal of Honor Commission

Office of the Governor, PO Box 83720, Boise, ID 83720-0034 (208) 334-4155 medalofhonor.idaho.gov

To provide for awarding the medal of honor, to provide for posthumous awards, and to set forth the design of the medal and rules establishing the qualifications for the Idaho law enforcement and firefighting medal of honor and the governing protocol.

James Bensley	Boise	07/01/2016
Doug Borah	Boise	07/01/2016
Wayne Denny	Boise	07/01/2017
Dennis L. Doan	Boise	07/01/2016
Victor McCraw		07/01/2016
Blair Olsen	Rigby	07/01/2016
Bryan Taylor	Caldwell	07/01/2016
Lawrence Wasden	Nampa	07/01/2016
Bob Wells	Boise	07/01/2018

Medicine, State Board of

1755 Westgate Drive, Ste 140, PO Box 83720, Boise, ID 83720-0058 (208) 327-7000 www.bom.state.id.us/

To protect the public against unprofessional, improper, unauthorized, and unqualified practice of medicine and surgery and from the unprofessional conduct by persons licensed to practice medicine and surgery. Appointed by the Governor. Title 54, Chapter 18, *Idaho Code*.

John B. Brown III	Moscow	03/17/2019
Michele Sherrer Chadwick	Emmett	07/01/2017
Erich W. Garland		03/17/2021

Steven J. Malek	Post Falls	03/17/2021
B. Joyce McRoberts	Meridian	07/01/2017
Christopher C. Peine	Boise	03/17/2019
Ralph W. Powell	Meridian	SAP
Kathleen R. Sutherland	Boise	03/17/2019
Robert M. Ward	Twin Falls	03/17/2017
Joseph H. Williams	Boise	03/17/2017

Medicine, State Board of (continued)

Midwifery, Board of

700 W State Street, 1st Floor, Boise, ID 83720-0063 (208) 334-3233 www.ibol.idaho.gov

To preserve the rights of families to deliver their children in a setting of their choice, to provide for additional maternity care options, to protect public health, safety and welfare and assure quality care.

Clarence William Blea	Eagle	07/01/2016
Valerie Jean Hall	Ammon	07/01/2018
Barbara N. Rawlings	Bonners Ferry	07/01/2019
Kyndal May Verveckken	Eagle	07/01/2015
Paula Wiens	Boise	07/01/2017

Military Advocacy Commission, Idaho (IMAC)

The Idaho Military Advocacy Commission (IMAC) will advocate for the military assets at Mountain Home Air Force Base and Boise's Gowen Field as the bases respond to changing military needs and Pentagon priorities. It also will support and facilitate the growth of U.S. Department of Defense platforms in Idaho as well as encourage collaboration between the state, cities, counties, federal government, and other advocacy organizations on public awareness and the functionality of military installations in Idaho. Executive Order 2015-01

David Eric Bergh	Mountain Home	SAP
Rebecca L. Hupp	Boise	SAP
Randall Mark Schmidt	Garden City	SAP
William Shawver	Eagle	SAP
Bruce Thomas Wright	Nampa	SAP

Mint Commission, Idaho

55 SW Fifth Avenue, Ste 100, Meridian, ID 83642 (208) 888-0988 www.idahomint.org

To plan and conduct a research program to improve the quality of mint, to develop and improve control measures for disease and pests and to improve mint growing culture and disseminate such information among the growers. To plan and conduct an advertising, publicity and sales promotion campaign to increase the sale and use of mint beneficial to the growers of Idaho. Elected by the Mint Growers. Title 22, Chapter 38, *Idaho Code*.

-	-	-
Tony Weitz	Caldwell	2016
Paul Rasgorshek	Nampa	2014
Cleo Miller		2015

Mint Commission, Idaho (continued)

Leland Earnest	Nampa	2016
Sid Naito		2015
J.P. Lete	Caldwell	2014

Modular Building Advisory Board

(208) 332-7137 dbs.idaho.gov

Title 39, Chapter 32, Idaho Code.

Markus Alley	Eagle	07/01/2017
Jeff M. Chrisman	Boise	07/01/2015
Donald P. Hutchison	Eagle	07/01/2016
Richard Murdock	Meridian	07/01/2017
Kenneth Patrick Roche	Boise	07/01/2015

Morticians, State Board of

700 W State Street, 1st Floor, Boise, ID 83720-0063 (208) 334-3233 www.ibol.idaho.gov

To license embalmers and funeral directors. Appointed by the Governor. Title 54, Chapter 11, *Idaho Code*.

Craig L. Geary	Shelley	05/01/2016
Dave Hutton	Moscow	05/01/2015
James H. Opdahl	Payette	05/01/2017

Motor Vehicle Dealer Advisory Board

3311 W State Street, PO Box 7129, Boise, 83707-1129 (208) 334-8660 itd.idaho.gov/AboutITD/overadvs.htm

To advise and assist the Idaho Transportation Department in the administration of the Dealers and Salesmen Licensing Act. Appointed by the Governor.

Jared K. Burt	Rexburg	07/01/2016
Laine Harbaugh	Jerome	07/01/2017
Ken House	Nampa	07/01/2016
Dennis "Todd" McCurry	Hammett	07/01/2016
Con P. Paulos	Twin Falls	07/01/2015
Bob Petersen	Boise	07/01/2016
Grant Petersen, Jr.	Boise	07/01/2017
Scott Albert Reynolds	Sandpoint	07/01/2016
Thomas Robideaux	Sandpoint	07/01/2015
Tiomthy Philip Sexton	Idaho Falls	07/01/2016
Stafford Smith	Idaho Falls	07/01/2016

Northwest Power & Conservation Council

450 W State Street, 3rd Floor, Boise, ID 83702 (208) 334-6970 www.nwcouncil.org/

Appointed by the Governor in accordance with the Pacific Northwest Electric Power Planning and Conservation Act. Title 61, Chapter 12, *Idaho Code*

William B. Booth	Hayden	1/15/2016
Jim Yost	Meridian	1/15/2018

Nursing, State Board Of

280 N Eighth Street, Ste. 210, Boise, ID 83720-0061 (208) 334-3110 www.ibn.idaho.gov

To set qualifications for the licensing of nurses in order to safeguard the public health, safety and welfare of the citizens of this state. Appointed by the Governor. Title 54, Chapter 14. *Idaho Code*

Shapter 1 , haano oode		
Vicki Allen	Pocatello	04/01/2017
Whitney L. Hunter	Boise	04/01/2017
Christopher David Jenkins	Homedale	04/01/2016
Jan V. Moseley	Coeur d'Alene	04/01/2017
Carrie Nutsch	Jerome	04/01/2016
Susan K. Odom	Moscow	04/01/2016
Rebecca Reese	Coeur d'Alene	04/01/2019
Clayton B. Sanders	Boise	04/01/2019
Marrilee Stevenson	Wendell	04/01/2019

Occcupational Therapy Licensure Board

Michael Spero Corwin Sutherin	Boise Shelly	12/31/2017 12/31/2016
Diann Davis Martin	Boise	12/31/2017
Kristin Guidry	Boise	12/31/2015
Caren DeAngelis	Boise	12/31/2015
700 W State Street, 1st Floor, Boise, I (208)334-3233 www.ibol.idaho.gov	D 83720-0063	

Oil & Gas Conservation Commission

300 N. 6th Street, Ste. 103, Boise, ID 83720 (208) 334-334-0200 www.idl.idaho.gov/oil-gas/commission/

The Oil and Gas Conservation Commission regulates the exploration, drilling and production of oil and gas resources to ensure the conservation of oil and gas and the protection of surface and groundwater. Title 47, Chapter 3, *Idaho Code*

-	-	
Chris Charles Beck	Hayden Lake	07/01/2015
Sidney "Sid" R. Cellan	Soda Springs	07/01/2018
Margaret "Garg" Gail Chipman	Weiser	07/01/2016
James S. Classen	Boise	07/01/2017
Tom Schultz	Boise	SAP
S. Kennard Smith	Boise	07/01/2017

Oilseed Commission, Idaho

55 SW Fifth Avenue, Suite 100, Meridian, ID 83642 (208) 888-0988 www.agri.idaho.gov/

Formerly Canola and Rapeseed Commission. To implement a program of research, promotion and consumer and industry information designed to strengthen the position in the marketplace of the Idaho canola and rapeseed industry, to expand existing markets, and to develop new markets for canola and rapeseed and their products. Title 22, Chapter 47.

Wesley Hubbard	Bonners Ferry	07/01/2015
Cordell R. Kress	Rockland	07/01/2017
Steven Tyler Riggers	Craigmont	07/01/2016

Optometry, State Board of

700 W State Street, 1st Floor, Boise, ID 83720-0063 (208) 334-3233 www.ibol.idaho.gov

To effect the registration and licensing of optometrists. Appointed by the Governor. Title 54, Chapter 15, *Idaho Code*.

James "Rick" Davis	Idaho Falls	07/01/2016
Wayne D. Ellenbecker	Coeur d'Alene	07/01/2017
Robert B. Grill	Twin Falls	07/01/2015
Joy Eld Johnson	Caldwell	07/01/2018
Robert A. Sorensen	Hayden	07/01/2014

Outfitters and Guides Licensing Board

1365 N Orchard, Room 172, Boise, ID 83706 (208) 327-7380 www.oglb.idaho.gov

To conduct examinations to ascertain the qualifications of applicants for outfitter's or guide's licenses, and to issue such licenses to qualified applicants. Title 36, Chapter 21, *Idaho Code.*

Robert "Bob" C. Barowsky	Fruitland	05/31/2017
C. Wayne Hunsucker	Lucile	04/20/2016
Tom Long	Eagle	04/20/2016
George E. McQuiston, Jr.	Challis	04/20/2017
Louise D. Stark	Challis	04/20/2018

Pacific States Marine Fisheries Compact Commission

205 SE Spokane Street, Portland, OR 97202 (503) 595-3100 www.psmfc.org

To promote the better utilization of fisheries in cooperation with California, Oregon and Washington. Title 36, Chapter 20, *Idaho Code*.

Eric R. Anderson	Priest Lake	03/08/2014
Virgil Moore	Boise	03/08/2014
Fred Trevey	Lewiston	03/08/2015

Pardons and Parole, Commission on

3056 Elder Street, Boise, ID 83720-1807 (208) 334-2520 www.parole.idaho.gov

Appointed by the Governor. The Commission is committed to the protection of the public, the rights of victims and to the fair and individualized assessment of each offender. We support the Department of Correction in its effort to provide services, programs and opportunities for offenders to promote their successful reintegration into the community. Title 20, Chapter 2, *Idaho Code*.

Lisa Growette Bostaph	Boise	01/01/2018
Anna Jane "Janie" Dressen	Coeur d'Alene	01/01/2016
Mike H. Matthews	Declo	01/01/2016
Raymond David Moore	Blackfoot	01/01/2017
Gary Scheihing	New Plymouth	01/01/2018

Park and Recreation Board

5657 Warm Springs Avenue, Boise, ID 83716 (208) 334-4199 parksandrecreation.idaho.gov

To be a governing authority for the Department of Parks and Recreation. Appointed by the Governor. Title 67, Chapter 42, *Idaho Code*.

Susan Elizabeth Buxton	Boise	07/01/2018
Charles H. Correll	Jerome	06/30/2019
Thomas M. Crimmins	Hayden Lake	07/01/2016
Randy K. Doman	Cottonwood	06/30/2020
Robert H. Hansen	Menan	06/30/2017
Jean S. McDevitt	Pocatello	06/30/2015

Pea and Lentil Commission, Idaho

2780 W Pullman Rd, Moscow, ID 83843-4024 (208) 882-3023 www.pea-lentil.com

To find new markets for pea and lentil products; to conduct a campaign of research, education and publicity; to show value of peas and lentils for any purpose for which they are found useful and profitable. Appointed by the Governor.

Cory Michael Christensen	Lewiston	06/30/2017
Dennis James Dau	Reubens	06/20/2016
Richard L. Grant	Culdesac	07/01/2016
Leland E. Hawley	Moscow	06/30/2015
Howard Jones	Genesee	06/30/2017
Pat L. Smith	Kendrick	06/20/2016

Peace Officer Standards and Training Council

700 S Stratford, PO Box 700, Meridian. ID 83860-0700 (208) 884-7250 www.post.idaho.gov

To establish minimum requirements for training, education, and probationary periods, and to certify and keep permanent records on peace officers in this state. Appointed by the Governor. Title 19, Chapter 51, *Idaho Code*.

Jan M. Bennetts	Eagle	12/31/2016
Daniel G. Chadwick	Boise	SAP
Kevin Fuhr	Rathdrum	12/31/2016
Seth Grigg		SAP
Sharon Harrigfeld	Boise	SAP
Kevin Kempf	Nampa	SAP
Jeff Allen Lavey	Boise	12/31/2018
Lorin Nielsen	Arimo	12/31/2017
Paul Panther	Nampa	SAP
Ralph W. Powell	Meridian	SAP
Wayne Rausch	Moscow	12/31/2016
Shane Turman	Rexburg	12/31/2017
Ernst H. Weyand		SAP
Greg Wooten	Nampa	SAP

Permanent Building Fund Advisory Council

502 N Fourth St, Boise, ID 83705 (208) 332-1900 dpw.idaho.gov

To review and approve all planning and construction, renovation, remodeling or repairs for buildings financed from the permanent building fund. Appointed by the Governor. Title 67, Chapter 57, *Idaho Code*

Cindy L. Bateman	Meridian	07/01/2016
Stephen Hartgen	Twin Falls	11/30/2016
Ed (Dee) Jameson	Hayden	07/01/2015
Randy S. Steed	Eagle	07/01/2017
John H. Tippets	Montpelier	11/30/2016

Personnel Commission, Idaho

700 W State Street, PO Box 83720, Boise, ID 83720-0066 (208) 334-3900 www.dhr.idaho.gov

To establish and maintain a merit system for state employees. Appointed by the Governor. Title 67, Chapter 53, *Idaho Code*.

Diana M. Bishop	Orofino	07/01/2018
Peter "Pete" J. Black	Pocatello	07/01/2017
J. Michael Brassey	Boise	07/01/2017
John T. Cowden	Boise	07/01/2015
Mark J. Holubar	Idaho Falls	07/01/2017

Petroleum Storage Tank Fund Board (PSTF)

1215 W State Street, Boise, ID 83702 (208) 332-8100 www.idahopstf.org

To direct policies and operation of the fund to assure that it is run as an efficient insurance company, remains actuarially sound and maintains the public purposes for which the Petroleum Clean Water Trust Fund was created.

Gayle Batt	Wilder	12/01/2016
Kirk W. Clarich	Nampa	09/24/2015
Dennis DeRoche	Blackfoot	09/24/2015
Mark Grannis	Coeur d'Alene	09/24/2015
John Jackson	Boise	09/24/2015
Forde Johnson	Idaho Falls	09/24/2015
Bob Nonini	Coeur d'Alene	SAP

Pharmacy, Board of

3380 Americana Terrace, Ste 320, Boise ID 83706 (208) 334-2356 www.idaho.gov/bop

To exercise all the rights, powers, and duties of the Department of Law Enforcement with respect to the regulation of pharmacy and pharmacists. Appointed by the Governor. Title 54, Chapter 17, *Idaho Code*.

Nicole L. Chopski	Pocatello	06/30/2019
Richard Allan deBlaquiere	Sandpoint	06/30/2017
Holly A. Henggeler	Fruitland	06/30/2015
Kristina Marie Jonas	Boise	06/30/2016
Edmund "Ed" L. Sperry	Boise	06/30/2018

Physical Therapy Licensure Board

700 W State Street, 1st Floor, Boise, ID 83720-0063 (208) 334-3233 www.ibol.idaho.gov

To help protect the public health, safety and welfare through the licensure and regulation of physical therapists in Idaho. Title 54, Chapter 22.

Mike D. Bailey	Coeur d'Alene	12/31/2016
Angela Lynn Lippiello	Pocatello	12/31/2016
Gladys B. Schroeder	Boise	12/31/2017
Brian White	Meridian	12/31/2014

Plumbing Board, State

1090 E Watertower Street, Meridian, ID 83642 (208) 334-3442 dbs.idaho.gov

To assist the Director of the Department of Labor and Industrial Services in the administration and enforcement of the Uniform Plumbing Code. Appointed by the Governor. Title 54, Chapter 26, *Idaho Code*.

Matthew N. Gardner	Pocatello	04/01/2016
John Richard "Rick" Garrett	Boise	04/01/2017
Daniel M. Long	Meridian	04/01/2016
Debra K. Oberhofer	Coeur d'Alene	04/01/2016
Gilbert K. Pond	Meridian	04/01/2017

Pacific Northwest Economic Regional Council, Idaho (PNWER)

To increase the economic well-being and quality of life for all citizens of the region, while maintaining and enhancing our natural environment. Executive Order No. 2012-07

Eric R. Anderson	Priest Lake	09/13/2014
Karen Ballard	Boise	09/13/2014
Bill Barton	Boise	09/13/2014
Max C. Black	Boise	09/13/2014
John Chatburn	Boise	09/13/2014
Roy L. Eiguren	Boise	SAP
George Eskridge	Dover	09/13/2014
Mike Golden	Boise	09/13/2014
Russ Hendricks	Boise	09/13/2014
Pamela "Pam" L. Juker	Boise	09/13/2014
Brad Little	Emmett	09/13/2014
Patti Anne Lodge	Caldwell	09/13/2014
Mollie McCarty	Boise	SAP
Curtis McKenzie	Nampa	09/13/2014
Ron Nilson	Coeur d'Alene	SAP
Tom Power	Post Falls	09/13/2014
William "Brad" Richy	Garden City	09/13/2014
John Rusche	Lewiston	09/13/2014
Michelle Stennett	Ketchum	09/13/2016
Mark Warbis	Meridian	09/13/2014
Brian Whitlock	Meridian	09/13/2014

Podiatry, State Board of

PO Box 83720, Boise, ID 83720-0063 (208) 334-3233 ibol.idaho.gov/pod.htm

To examine and license applicants, and to establish requirements and regulations of ethical practice. Appointed by the Governor. Title 54, Chapter 6, *Idaho Code*.

Jeanne Marie Arnold	Post Falls	07/01/2017
Scott Graviet	Nampa	07/01/2016
Stewart O. Jones	Meridian	07/01/2018
Jesse N. Overgard	Boise	07/01/2015
Douglas S. Williams	Blackfoot	07/01/2015

Potato Commission, Idaho

661 S Rivershore Lane, Ste 230, PO Box 1670, Eagle, ID 83616 (208) 334-2350 www.idahopotato.com

To define potato and/or onion grades that may be advertised, and to designate the character of the brands, labels or stencils under which potatoes or onions may be marketed. Appointed by the Governor. Title 22, Chapter 12, *Idaho Code*.

Nickolas Clark Blanksma	Hammett	09/15/2017
Tommy H. Brown	Pocatello	09/15/2016
Michael N. Christensen	Melba	09/15/2017
Boyd Foster	Ririe	09/15/2015
Peggy Sue Grover	Rexburg	09/15/2016
Randy Lloyd Hardy	Oakley	09/15/2017

Potato Commission, Idaho (continued)

Daniel T. Nakamura	Idaho Falls	09/15/2015
Ritchey Toevs	Aberdeen	09/15/2016
Lynn F. Wilcox	Rexburg	09/15/2015

Professional Counselors and Marriage & Family Therapists, State Board of 700 W State Street, 1st Floor, Boise, ID 83720-0063

(208) 334-3233 www.ibol.idaho.gov

To regulate the licensing and practice of professional counselors within the state. Appointed by the Governor. Title 54, Chapter 34, *Idaho Code*

Judith A. Crews	Boise	07/01/2016
Piper Anne Field	Boise	07/01/2015
Jon Glick	Meridian	07/01/2017
Steven I. Lanzet	Boise	07/01/2018
Dorothy Ann Spenner	Boise	07/01/2017
Barbara Sterling	Boise	07/01/2017

Professional Engineers And Land Surveyors, State Board of

1510 E Watertower Ste 110, Meridian, ID 83642-7993 (208) 373-7210) www.ipels.idaho.gov

To safeguard life, health, and property by maintaining standards for the registration of professional engineers, land surveyors, and engineers-in-training. Appointed by the Governor. Title 54, Chapter 12, *Idaho Code*.

Glenn K. Bennett	Boise	05/24/2019
David K. Bennion	Boise	05/24/2018
John T. Elle	Pocatello	07/01/2016
George A. Murgel	Kuna	05/24/2017
George L. Wagner	Boise	05/24/2015

Psychologist Examiners, Board of

700 W State Street, 1st Floor, Boise, ID 83720-0063 (208) 334-3233 www.ibol.idaho.gov

To prescribe rules and regulations concerning the practice of psychology. Appointed by the Governor. Title 54, Chapter 23, *Idaho Code*.

Bill Arnold	Eagle	07/10/2015
Jason D. Gage	Boise	07/01/2016
Linda C. Hatzenbuehler	Pocatello	07/01/2018
Travis Hawkes	Meridian	07/01/2016
Theresa Lynn Ross	Pocatello	07/01/2017

Public Charter School Commission

650 W State Street Room 307, Boise, ID 83720-0037 (208) 332-1583 www.chartercommission.idaho.gov

The commission shall assume the role of the recognized chartering entity as authorized by the State Board of Education.

Gayann DeMordaunt	Eagle	05/12/2019
Kelly A. Murphey	Castleford	05/12/2018
Gayle L. O'Donahue	Nampa	05/12/2016
Wanda Chillingworth Quinn	Coeur d'Alene	05/12/2016
Alan Reed	Idaho Falls	05/12/2018
Brian Scigliano	Boise	05/12/2016
Esther Van Wart	Chubbuck	05/12/2015

Public Defense Commission, State

Title 19, Chapter 8, Idaho Code.		
Darrell Bolz	Caldwell	07/01/2017
Molly J. Huskey	Middleton	06/30/2016
Cristy Perry	Nampa	11/30/2016
Kimber O. Ricks	Sugar City	07/01/2017
Sara B. Thomas	Meridian	07/01/2017
William H. Wellman	Nampa	07/01/2017
Charles L. Winder	Boise	11/30/2016

Public Employee Retirement System of Idaho Board

607 N Eighth Street, Boise ID, 83702 (208) 334-3365 www.persi.idaho.gov

To manage a retirement system and disability benefit system for public employees. Appointed by the Governor. Title 59, Chapter 13, *Idaho Code*.

Jeff Cilek	Boise	07/01/2015
Joy Fisher	Moscow	07/01/2019
Celia R. Gould	Boise	07/01/2018
Jody Olson	Boise	07/01/2017
J. Kirk Sullivan	Boise	07/01/2016

Public Safety & Security Information System, Idaho (formerly ILETS)

PO Box 700, Meridian, ID 83680-0700 (208) 884-7136 www.isp.state.id.us/identification/ilets.html

Formerly ILETS. Providing information and identification services that assist law enforcement agencies and support the criminal justice system.

Ric L. Anderson	Soda Springs	01/01/2016
Shaun Gough	Gooding	01/01/2020
Kevin L. Hudgens	Caldwell	01/01/2018
Craig S. Kingsbury	Nampa	01/01/2019
Jeff Allen Lavey	Boise	01/01/2017
Ralph W. Powell	Meridian	CWT

Public Utilities Commission

472 W Washington Street, Boise, ID 83702 (208) 334-0330 www.puc.idaho.gov

To fix rates which are just and equitable, to maintain a schedule of common carrier's rates, fares and charges open to public inspection, and generally enforce the statutes of this state affecting public utilities. Appointed by the Governor. Title 61, Chapter 2, *Idaho Code*.

Paul Kjellander	Boise	01/10/2017
Mack A. Redford	Boise	01/09/2019
Kristine Alison Sasser	Boise	01/13/2021

Public Works Contractors License Board

1090 E Watertower Street, Meridian, ID 83642 (208) 334-4057 dbs.idaho.gov

To examine and license contractors, builders, and subcontractors interested in bidding on and performing public works construction for the state and its political subdivisions. Appointed by the Governor. Title 54, Chapter 19, *Idaho Code*.

Garry D. Tolley	Boise	01/01/2017
John Sheldon	Boise	01/01/2016
James John Roletto	Hayden	01/01/2016
Joe Jackson	Boise	01/01/2018
Evan H. Goodwin	Idaho Falls	01/01/2018
Brian B. Bailey	Sandpoint	01/01/2017
Robbie Ray Austin	Blackfoot	01/01/2018

Rangeland Resources Commission

PO Box 126, Emmett, ID 83617 (208) 398-7002 www.idrange.org

To provide programs that result in an informed public that understands and supports balanced, responsible management of Idaho's economically vital private and public rangelands. Title 58, Chapter 14 *Idaho Code*

Chris Black	Bruneau	06/30/2018
Ross K. Goddard	Tendoy	06/30/2019
Todd Holbrook	Bancroft	06/30/2015
Royce Alan Schwenkfelder	Cambridge	07/01/2016
Phil Soulen	Weiser	06/30/2017

Real Estate Appraiser Board

700 W State Street, 1st Floor, Boise, ID 83720-0063 (208) 334-3233 www.ibol.idaho.gov

To issue certificates to real estate appraisers. Appointed by the Governor. Title 54, Chapter 41, *Idaho Code*.

Artie Bradford Janoush	Boise	07/01/2017
Darin D. Krier	Coeur d'Alene	07/01/2015
Paul J. Morgan	Idaho Falls	07/01/2017

Real Estate Appraiser Board (continued)

Nancy Jean Sommerwerck	Donnelly	07/01/2016
Douglas D. Vollmer	Twin Falls	07/01/2018

Real Estate Commission

633 N Fourth Street, Boise, ID 83702 (208) 334-3285 www.irec.idaho.gov

To conduct examinations within the state to determine the competency of applicants for license. Appointed by the Governor. Title 54, Chapter 20, *Idaho Code*.

Marvis Brice	Rupert	07/01/2016
Michael Lane Gamblin	Boise	07/01/2017
Michael James Johnston	Idaho Falls	07/01/2018
Kathleen Ann Weber	Moscow	07/01/2015

Registration for Professional Geologists, State Board of

700 W State Street, 1st Floor, Boise, ID 83720-0063 (208) 334-3233 www.ibol.idaho.gov

To examine the qualifications of geologists in order to grant them licenses to practice in Idaho. Appointed by the Governor. Title 54, Chapter 28, *Idaho Code*.

Steven L. Derricott	Boise	07/01/2019
Mickey E. Gunter	Moscow	07/01/2017
John Irvin Monks	Sandpoint	07/01/2015
Dale G. Osterman	Boise	07/01/2018
Rich Reed	Boise	07/01/2016

Roadless Rule Implementation Commission, Governor's

Work with the U.S. Department of Agriculture and U.S. Forest Service in drafting the roadless rule for Idaho, ensure that the spirit and letter of the Governor's petition is achieved in the draft and final federal rule and review the proposed rule and coordinate State comments in response to the draft federal rule. Executive Order No. 2006-44

Jim Caswell	Emmett	SAP
Robert E. Cope	Salmon	SAP
Dan Dinning	Bonners Ferry	SAP
Bradley J. Gilbert	Coeur d'Alene	SAP
John Steven Hadley	Pocatello	SAP
Dale R. Harris	Missoula	SAP
D. William Higgins	Grangeville	SAP
Alex Irby	Orofino	SAP
Richard "Rick" E. Johnson	Boise	SAP
David D. McGraw	Troy	SAP
Jonathan Doherty Oppenheimer	Boise	SAP
Patricia N. Perry	Bonners Ferry	SAP
James S. Riley	Hayden Lake	SAP
Scott C. Stouder	Pollock	SAP

Rural Partnership, Idaho

2270 Old Penitentiary Road, Boise, ID 83712 (208) 332-8687 irp.idaho.gov

Assesses conditions in rural Idaho, advises the Governor and the Legislature on public policy and strategies to improve the quality of life in rural Idaho. Executive Order No. 2004-03

Pat BarclayBoise01/23/2015Art BealTwin FallsS APNancy BergmannIdaho FallsS APDiane BilyeuPocatelloC WTDarrell BolzCaldwellC WTJoyce M. BroadswordCocolallaC WTTrent ClarkSoda SpringsS APBarry Neal DanielsOgden01/23/2015Charlotte EberleinT win FallsS APSteve EllisBoiseS APTom James FaulknerBlissC WTCurt FransenGarden CityS APCord La GouldBuhlC WTBas HargroveBoiseS APKen HarwardBoiseC WTWally HedrickBoiseC WTWally HedrickBoiseS APRick Dwain KellerChubbuck01/23/2015Kay KidderLapwaiS APErik Paul KingstonBoiseS APDorina L. PenceGoodingS APRobin PrichardHaileyS APLorraine RoachGrangevilleS APArkichard RushBoiseS APArkinahS APS APPonna L. PenceGoodingS APArichard RushBoiseS APArkichard RushBoiseS APArkichard RushBoiseS APArkichard RushBoiseS APArichard RushBoiseS APArichard RushBoiseS APArichard RushBoiseS APArichard RushBoise <th></th> <th></th> <th></th>			
Nancy BergmannIdaho FallsSAPDiane BilyeuPocatelloCWTDarrell BolzCaldwellCWTJoyce M. BroadswordCocolallaCWTTrent ClarkSoda SpringsSAPBarry Neal DanielsOgden01/23/2015Charlotte EberleinTwin FallsSAPSteve EllisBoiseSAPTom James FaulknerBlissCWTCurt FransenGarden CitySAPCelia R. GouldBuhlCWTBas HargroveBoiseSAPYeik HarwardBoiseCWTVally HedrickBoiseSAPJoe HerringTwin FallsSAPErik Paul KingstonBoiseSAPErik Paul KingstonBoiseSAPLori OtterStarSAPDonna L. PenceGoodingSAPRobin PrichardHaileySAPLorraine RoachGrangevilleSAPLorraine RoachGrangevilleSAPLorraine RoachKamiahSAPColtarKamiahSAPColtarStarSAPCari FransenGoiseSAPLorraine RoachGrangevilleSAPCari ChubbuckGl/23/2015SAPCari ChubbuckGl/23/2015SAPCari ChubbuckGl/23/2015SAPCari ChubbuckGl/23/2015SAPCari ChubbuckGl/23/2015SAPCari ChubbuckGl/23/2015SAPCari ChubbuckGl/23/2015S	Pat Barclay	Boise	01/23/2015
Diane BilyeuPocatelloCWTDarrell BolzCaldwellCWTJoyce M. BroadswordCocolallaCWTTrent ClarkSoda SpringsSAPBarry Neal DanielsOgden01/23/2015Charlotte EberleinTwin FallsSAPSteve EllisBoiseSAPTom James FaulknerBlissCWTCurt FransenGarden CitySAPCelia R. GouldBuhlCWTBas HargroveBoiseSAPKen HarwardBoiseCWTWally HedrickBoiseSAPJoe HerringTwin FallsSAPFrik Paul KingstonBoiseSAPErik Paul KingstonBoise01/23/2015Roger B. MadsenMeridianCWTBrian NessBoiseSAPLori OtterStarSAPRobin PrichardHaileySAPLorin RoachGrangevilleSAPLorin StarSAPSAPRichard RushBoiseSAPJorine RoachGrangevilleSAPLori StarSAPSAPLori StarSAPSAPLori StarSAPSAPHarty SchmaehlKamiahSAPAshley ThompsonCascade01/23/2015Richard RushBoiseSAPStarin ThompsonCascade01/23/2015Rick TremblayBoiseSAPCascade01/23/2015Rick TremblayBoiseSAPStarin ThompsonCascad	Art Beal	Twin Falls	SAP
Darrell BolzCaldwellCWTJoyce M. BroadswordCocolallaCWTTrent ClarkSoda SpringsSAPBarry Neal DanielsOgden01/23/2015Charlotte EberleinTwin FallsSAPSteve EllisBoiseSAPTom James FaulknerBlissCWTCurt FransenGarden CitySAPCelia R. GouldBuhlCWTBas HargroveBoiseSAPKen HarwardBoiseCWTWally HedrickBoiseSAPJoe HerringTwin FallsSAPRick Dwain KellerChubbuck01/23/2015Kay KidderLapwaiSAPErik Paul KingstonBoise01/23/2015Roger B. MadsenMeridianCWTJorna L. PenceGoodingSAPLori OtterStarSAPJofter PauleKamiahSAPJofter PauleKarianSAPCorile RoachGrangevilleSAPArona L. PenceGoodingSAPLorraine RoachKamiahSAPJoffery SayerEagleSAPHarty SchmaehlKamiahSAPArojorie SchmaehlKamiahSAPAshley ThompsonCascade01/23/2015Rick TremblayBoiseSAPStart ThompsonCascade01/23/2015Rick TremblayBoiseSAPKich TremblayBoiseSAPStartin ThompsonCascade01/23/2015Rick TremblayBo	Nancy Bergmann	Idaho Falls	SAP
Joyce M. BroadswordCocolallaCWTTrent ClarkSoda SpringsSAPBarry Neal DanielsOgden01/23/2015Charlotte EberleinTwin FallsSAPSteve EllisBoiseSAPTom James FaulknerBlissCWTCurt FransenGarden CitySAPCelia R. GouldBuhlCWTBas HargroveBoiseSAPCelia R. GouldBuhlCWTBas HargroveBoiseSAPKen HarwardBoiseCWTWally HedrickBoiseSAPJoe HerringTwin FallsSAPRick Dwain KellerChubbuck01/23/2015Kay KidderLapwaiSAPErik Paul KingstonBoise01/23/2015Roger B. MadsenMeridianCWTDonna L. PenceGoodingSAPLorri OtterStarSAPLorriane RoachGrangevilleSAPJeffery SayerEagleSAPJeffery SayerEagleSAPHarty SchmaehlKamiahSAPCeilia SeesholtzBoiseSAPAshley ThompsonCascade01/23/2015Rick TremblayBoiseSAPStart ThompsonCascade01/23/2015Rick TremblayBoiseSAPStartin ThompsonCascade01/23/2015Rick TremblayBoiseSAPStartin ThompsonCascade01/23/2015Rick TremblayBoiseSAPStartin Thompson <td>Diane Bilyeu</td> <td>Pocatello</td> <td>CWT</td>	Diane Bilyeu	Pocatello	CWT
Trent ClarkSoda SpringsSAPBarry Neal DanielsOgden01/23/2015Charlotte EberleinTwin FallsSAPSteve EllisBoiseSAPTom James FaulknerBlissCWTOurt FransenGarden CitySAPCelia R. GouldBuhlCWTBas HargroveBoiseSAPKen HarwardBoiseCWTWally HedrickBoiseCWTWally HedrickBoiseSAPJoe HerringTwin FallsSAPRick Dwain KellerChubbuck01/23/2015Roger B. MadsenMeridianCWTBrian NessBoiseSAPLori OtterStarSAPDonna L. PenceGoodingSAPRobin PrichardHaileySAPArichard RushBoiseSAPJeffery SayerEagleSAPArtry SchmaehlKamiahSAPMarjorie SchmaehlKamiahSAPArtry SchmaehlKamiahSAPKitrin ThompsonCascade01/23/2015Rick TremblayBoiseSAP	Darrell Bolz	Caldwell	CWT
Barry Neal DanielsOgden01/23/2015Charlotte EberleinTwin FallsSAPSteve EllisBoiseSAPTom James FaulknerBlissCWTCurt FransenGarden CitySAPCelia R. GouldBuhlCWTBas HargroveBoiseSAPKen HarwardBoiseCWTWally HedrickBoiseCWTJoe HerringTwin FallsSAPRick Dwain KellerChubbuck01/23/2015Kay KidderLapwaiSAPErik Paul KingstonBoise01/23/2015Roger B. MadsenMeridianCWTBrian NessBoiseSAPLori OtterStarSAPDonna L. PenceGoodingSAPRobin PrichardHaileySAPLorraine RoachGrangevilleSAPMariyorie SchmaehlKamiahSAPMarjorie SchmaehlKamiahSAPAshley ThompsonCascade01/23/2015Kartin ThompsonCascade01/23/2015Rick TremblayBoiseSAP	Joyce M. Broadsword	Cocolalla	CWT
Charlotte EberleinTwin FallsS APSteve EllisBoiseS APTom James FaulknerBlissCWTCurt FransenGarden CityS APCelia R. GouldBuhlCWTBas HargroveBoiseS APKen HarwardBoiseCWTWally HedrickBoiseS APJoe HerringTwin FallsS APRick Dwain KellerChubbuck01/23/2015Kay KidderLapwaiS APErik Paul KingstonBoise01/23/2015Roger B. MadsenMeridianCWTBrian NessBoiseS APLori OtterStarS APRobin PrichardHaileyS APLorraine RoachGrangevilleS APRichard RushBoiseS APJeffery SayerEagleS APMarjorie SchmaehlKamiahS APMarjorie SchmaehlKamiahS APKatrin ThompsonCascade01/23/2015Rick TremblayBoiseS APKatrin ThompsonCascade01/23/2015Rick TremblayBoiseS AP	Trent Clark	Soda Springs	SAP
Steve EllisBoiseSAPTom James FaulknerBlissCWTCurt FransenGarden CitySAPCelia R. GouldBuhlCWTBas HargroveBoiseSAPKen HarwardBoiseCWTWally HedrickBoiseSAPJoe HerringTwin FallsSAPRick Dwain KellerChubbuck01/23/2015Kay KidderLapwaiSAPFrik Paul KingstonBoise01/23/2015Roger B. MadsenMeridianCWTBrian NessBoiseSAPLori OtterStarSAPDonna L. PenceGoodingSAPRobin PrichardHaileySAPLorraine RoachGrangevilleSAPJeffery SayerEagleSAPHarty SchmaehlKamiahSAPMarjorie SchmaehlKamiahSAPAshley ThompsonCascade01/23/2015Katrin ThompsonCascade01/23/2015Rick TremblayBoiseSAP	Barry Neal Daniels	Ogden	01/23/2015
Tom James FaulknerBlissCWTTom James FaulknerGarden CitySAPCurt FransenGarden CitySAPCelia R. GouldBuhlCWTBas HargroveBoiseSAPKen HarwardBoiseCWTWally HedrickBoiseCWTWally HedrickBoiseSAPJoe HerringTwin FallsSAPRick Dwain KellerChubbuck01/23/2015Kay KidderLapwaiSAPErik Paul KingstonBoise01/23/2015Roger B. MadsenMeridianCWTBrian NessBoiseSAPLori OtterStarSAPDonna L. PenceGoodingSAPRobin PrichardHaileySAPLorraine RoachGrangevilleSAPJeffery SayerEagleSAPHarty SchmaehlKamiahSAPMarjorie SchmaehlKamiahSAPAshley ThompsonCascade01/23/2015Rick TremblayBoiseSAPSaterSapeSAPSaterSapeSAPSaterSapeSAPSaterSapeSAPSaterSapeSAPSaterSapeSAPSaterSapeSAPSaterSapeSAPSaterSapeSAPSaterSapeSAPSaterSapeSapeSaterSapeSapeSaterSapeSapeSaterSape<	Charlotte Eberlein	Twin Falls	SAP
Curt FransenGarden CitySAPCelia R. GouldBuhlCWTBas HargroveBoiseSAPKen HarwardBoiseCWTWally HedrickBoiseCWTJoe HerringTwin FallsSAPRick Dwain KellerChubbuck01/23/2015Kay KidderLapwaiSAPErik Paul KingstonBoise01/23/2015Roger B. MadsenMeridianCWTBrian NessBoiseSAPLori OtterStarSAPDonna L. PenceGoodingSAPLorraine RoachGrangevilleSAPJeffery SayerEagleSAPJeffery SayerEagleSAPMarjorie SchmaehlKamiahSAPMarjorie SchmaehlKamiahSAPAshley ThompsonCascade01/23/2015Rick TremblayBoiseSAP	Steve Ellis	Boise	SAP
Celia R. GouldBuhlCWTBas HargroveBoiseSAPKen HarwardBoiseCWTWally HedrickBoiseSAPJoe HerringTwin FallsSAPRick Dwain KellerChubbuck01/23/2015Kay KidderLapwaiSAPErik Paul KingstonBoise01/23/2015Roger B. MadsenMeridianCWTBrian NessBoiseSAPLori OtterStarSAPDonna L. PenceGoodingSAPRichard RushBoiseSAPJaffery SayerEagleSAPHarty SchmaehlKamiahSAPMarjorie SchmaehlKamiahSAPAshley ThompsonCascade01/23/2015Katrin ThompsonCascade01/23/2015Rick TremblayBoiseSAP	Tom James Faulkner	Bliss	CWT
Bas HargroveBoiseSAPKen HarwardBoiseCWTWally HedrickBoiseSAPJoe HerringTwin FallsSAPRick Dwain KellerChubbuck01/23/2015Kay KidderLapwaiSAPErik Paul KingstonBoise01/23/2015Roger B. MadsenMeridianCWTBrian NessBoiseSAPLori OtterStarSAPDonna L. PenceGoodingSAPRobin PrichardHaileySAPLorraine RoachGrangevilleSAPRichard RushBoiseSAPJeffery SayerEagleSAPMarjorie SchmaehlKamiahSAPAshley ThompsonCascade01/23/2015Katrin ThompsonCascade01/23/2015Rick TremblayBoiseSAP	Curt Fransen	Garden City	SAP
Ken HarwardBoiseCWTWally HedrickBoiseSAPJoe HerringTwin FallsSAPRick Dwain KellerChubbuck01/23/2015Kay KidderLapwaiSAPErik Paul KingstonBoise01/23/2015Roger B. MadsenMeridianCWTBrian NessBoiseSAPLori OtterStarSAPDonna L. PenceGoodingSAPRobin PrichardHaileySAPLorraine RoachGrangevilleSAPRichard RushBoiseSAPJeffery SayerEagleSAPMarjorie SchmaehlKamiahSAPAshley ThompsonCascade01/23/2015Katrin ThompsonCascade01/23/2015Rick TremblayBoiseSAPSaperSaperSaperSaperSaperSaperKatrin ThompsonCascade01/23/2015Rick TremblayBoiseSAP	Celia R. Gould	Buhl	CWT
Wally HedrickBoiseSAPJoe HerringTwin FallsSAPRick Dwain KellerChubbuck01/23/2015Kay KidderLapwaiSAPErik Paul KingstonBoise01/23/2015Roger B. MadsenMeridianCWTBrian NessBoiseSAPLori OtterStarSAPDonna L. PenceGoodingSAPRobin PrichardHaileySAPLorraine RoachGrangevilleSAPPichard RushBoiseSAPJeffery SayerEagleSAPMarjorie SchmaehlKamiahSAPAshley ThompsonCascade01/23/2015Katrin ThompsonCascade01/23/2015Rick TremblayBoiseSAP	Bas Hargrove	Boise	SAP
Joe HerringTwin FallsSAPRick Dwain KellerChubbuck01/23/2015Kay KidderLapwaiSAPErik Paul KingstonBoise01/23/2015Roger B. MadsenMeridianCWTBrian NessBoiseSAPLori OtterStarSAPDonna L. PenceGoodingSAPRobin PrichardHaileySAPLorraine RoachGrangevilleSAPPichard RushBoiseSAPJeffery SayerEagleSAPMarjorie SchmaehlKamiahSAPAshley ThompsonCascade01/23/2015Katrin ThompsonCascade01/23/2015Rick TremblayBoiseSAP	Ken Harward	Boise	CWT
Rick Dwain KellerChubbuck01/23/2015Kay KidderLapwaiSAPErik Paul KingstonBoise01/23/2015Roger B. MadsenMeridianCWTBrian NessBoiseSAPLori OtterStarSAPDonna L. PenceGoodingSAPRobin PrichardHaileySAPLorraine RoachGrangevilleSAPRichard RushBoiseSAPJeffery SayerEagleSAPHarty SchmaehlKamiahSAPMarjorie SchmaehlKamiahSAPAshley ThompsonCascade01/23/2015Katrin ThompsonCascade01/23/2015Rick TremblayBoiseSAP	Wally Hedrick	Boise	SAP
Kay KidderLapwaiSAPErik Paul KingstonBoise01/23/2015Roger B. MadsenMeridianCWTBrian NessBoiseSAPLori OtterStarSAPDonna L. PenceGoodingSAPRobin PrichardHaileySAPLorraine RoachGrangevilleSAPRichard RushBoiseSAPJeffery SayerEagleSAPHarty SchmaehlKamiahSAPMarjorie SchmaehlKamiahSAPAshley ThompsonCascade01/23/2015Katrin ThompsonCascade01/23/2015Rick TremblayBoiseSAP	Joe Herring	Twin Falls	SAP
Erik Paul KingstonBoise01/23/2015Roger B. MadsenMeridianCWTBrian NessBoiseSAPLori OtterStarSAPDonna L. PenceGoodingSAPRobin PrichardHaileySAPLorraine RoachGrangevilleSAPRichard RushBoiseSAPJeffery SayerEagleSAPHarty SchmaehlKamiahSAPMarjorie SchmaehlKamiahSAPAshley ThompsonCascade01/23/2015Katrin ThompsonCascade01/23/2015Rick TremblayBoiseSAP	Rick Dwain Keller	Chubbuck	01/23/2015
Roger B. MadsenMeridianCWTBrian NessBoiseSAPLori OtterStarSAPDonna L. PenceGoodingSAPRobin PrichardHaileySAPLorraine RoachGrangevilleSAPRichard RushBoiseSAPJeffery SayerEagleSAPHarty SchmaehlKamiahSAPMarjorie SchmaehlKamiahSAPAshley ThompsonCascade01/23/2015Katrin ThompsonCascade01/23/2015Rick TremblayBoiseSAP	Kay Kidder	Lapwai	SAP
Roger B. MadsenMeridianCWTBrian NessBoiseSAPLori OtterStarSAPDonna L. PenceGoodingSAPRobin PrichardHaileySAPLorraine RoachGrangevilleSAPRichard RushBoiseSAPJeffery SayerEagleSAPHarty SchmaehlKamiahSAPMarjorie SchmaehlKamiahSAPAshley ThompsonCascade01/23/2015Katrin ThompsonCascade01/23/2015Rick TremblayBoiseSAP	Erik Paul Kingston	Boise	01/23/2015
Lori OtterStarSAPDonna L. PenceGoodingSAPRobin PrichardHaileySAPLorraine RoachGrangevilleSAPLorraine RoachGrangevilleSAPRichard RushBoiseSAPJeffery SayerEagleSAPHarty SchmaehlKamiahSAPMarjorie SchmaehlKamiahSAPCecilia SeesholtzBoiseSAPAshley ThompsonCascade01/23/2015Katrin ThompsonCascade01/23/2015Rick TremblayBoiseSAP		Meridian	CWT
Donna L. PenceGoodingSAPRobin PrichardHaileySAPLorraine RoachGrangevilleSAPLorraine RoachBoiseSAPRichard RushBoiseSAPJeffery SayerEagleSAPHarty SchmaehlKamiahSAPMarjorie SchmaehlKamiahSAPCecilia SeesholtzBoiseSAPAshley ThompsonCascade01/23/2015Katrin ThompsonCascade01/23/2015Rick TremblayBoiseSAP	Brian Ness	Boise	SAP
Robin PrichardHaileySAPLorraine RoachGrangevilleSAPRichard RushBoiseSAPJeffery SayerEagleSAPHarty SchmaehlKamiahSAPMarjorie SchmaehlKamiahSAPCecilia SeesholtzBoiseSAPAshley ThompsonCascade01/23/2015Katrin ThompsonCascade01/23/2015Rick TremblayBoiseSAP	Lori Otter	Star	SAP
Lorraine RoachGrangevilleSAPRichard RushBoiseSAPJeffery SayerEagleSAPHarty SchmaehlKamiahSAPMarjorie SchmaehlKamiahSAPCecilia SeesholtzBoiseSAPAshley ThompsonCascade01/23/2015Katrin ThompsonCascade01/23/2015Rick TremblayBoiseSAP	Donna L. Pence	Gooding	SAP
Richard RushBoiseSAPJeffery SayerEagleSAPHarty SchmaehlKamiahSAPMarjorie SchmaehlKamiahSAPCecilia SeesholtzBoiseSAPAshley ThompsonCascade01/23/2015Katrin ThompsonCascade01/23/2015Rick TremblayBoiseSAP	Robin Prichard	Hailey	SAP
Jeffery SayerEagleSAPHarty SchmaehlKamiahSAPMarjorie SchmaehlKamiahSAPCecilia SeesholtzBoiseSAPAshley ThompsonCascade01/23/2015Katrin ThompsonCascade01/23/2015Rick TremblayBoiseSAP	Lorraine Roach	Grangeville	SAP
Harty SchmaehlKamiahSAPMarjorie SchmaehlKamiahSAPCecilia SeesholtzBoiseSAPAshley ThompsonCascade01/23/2015Katrin ThompsonCascade01/23/2015Rick TremblayBoiseSAP	Richard Rush	Boise	SAP
Marjorie SchmaehlKamiahSAPCecilia SeesholtzBoiseSAPAshley ThompsonCascade01/23/2015Katrin ThompsonCascade01/23/2015Rick TremblayBoiseSAP	Jeffery Sayer	Eagle	SAP
Cecilia SeesholtzBoiseSAPAshley ThompsonCascade01/23/2015Katrin ThompsonCascade01/23/2015Rick TremblayBoiseSAP	Harty Schmaehl	Kamiah	SAP
Ashley ThompsonCascade01/23/2015Katrin ThompsonCascade01/23/2015Rick TremblayBoiseSAP	Marjorie Schmaehl	Kamiah	SAP
Katrin ThompsonCascade01/23/2015Rick TremblayBoiseSAP	Cecilia Seesholtz	Boise	SAP
Katrin ThompsonCascade01/23/2015Rick TremblayBoiseSAP	Ashley Thompson	Cascade	01/23/2015
		Cascade	
Jim Werntz Boise SAP	Rick Tremblay	Boise	SAP
	Jim Werntz	Boise	SAP

Scaling Practices, Idaho Board of

3780 Industrial Avenue South, Coeur d'Alene, ID 83815 (208) 769-1445 www.ibsp.idaho.gov

To accomplish a uniform method of measuring or scaling forest products. Appointed by the Governor. Title 38, Chapter 12, *Idaho Code*.

Brett Thomas Bennett	Moscow	04/01/2018
Robert E. Boeh	Sandpoint	04/01/2018
Jack A. Buell	St. Maries	04/01/2016

Scaling Practices, Idaho Board of (continued)

Gerry Ikola	McCall	04/01/2017
Tom Schultz	Boise	SAP
H. Larry Stewart	Spirit Lake	04/01/2017
Trevor M. Stone	Moscow	04/01/2016

School Building Safety Code Committee

650 W State Street, Room 200, Boise, ID 83702		
(208) 332-6853		
Candis Donicht	Moscow	SAP
Milford Terrell	Eagle	SAP
Tina Gustaveson Wilson	Bonners Ferry	SAP

Serve Idaho, The Governor's Commission on Service and Volunteerism

317 Main Street, Boise ID 83735-0785 (208) 332-3578 or 1-800-588-3334 within Idaho www.serveidaho.org

To advise and assist in the development and implementation of a comprehensive, statewide plan for promoting volunteer involvement and citizen participation in Idaho, as well as to serve as the state's liaison to national, state and community organizations which support the intent of the National and Community Service Trust Act of 1993. Executive Order No. 2006-14.

Emily Rose Baker	Boise	03/01/2016
Clinton Danne Blackwood	Filer	03/01/2016
Kara Hartmann Brascia	Boise	03/01/2016
Douglas James Brown	Garden City	03/01/2017
Georgia Ann Dimick	Oakley	03/01/2017
April S. Durrant	Boise	SAP
Kenneth Edmunds	Twin Falls	SAP
Patricia Lundquist Eriksen	Soda Springs	03/01/2016
Lori Hendon	Boise	SAP
Henry Nicholas Henscheid	Blackfoot	03/01/2018
Michael S. Jensen	Boise	03/01/2018
Charlette P. Kremer	Lewiston	03/01/2017
William John Langer	Coeur d'Alene	03/01/2017
Jesse Alejandro Maldonado	Lewiston	03/01/2017
Pam McGarry	New Meadows	03/01/2017
Lynn A. Muehlfeit	Idaho Falls	03/01/2015
Tina Marie Naillon	Caldwell	03/01/2017
Carrie A. Reese	Hayden Lake	03/01/2016
Randy'L HeDow Teton	Fort Hall	03/01/2016
Kristen H. Tracy	Boise	03/01/2018
Jacqueline Ann-Marie Wright	Boise	03/01/2016

Sexual Offender Management Board

1299 North Orchard, Ste. 110, Boise, ID 83706 (208) 658-2149 www.socb.idaho.gov

To assess the risk of reoffense of any offender convicted or incarcerated for the commission of a crime as set forth in Chapters 15, 40, 45, 61 or 65 of Title 18, *Idaho Code*.

Dolly Ouita Bedal	Boise	01/01/2017
Jeffrey A. Betts	Boise	01/01/2016
Jon Michael Burnham	Sugar City	01/01/2018
Shane Lee Evans	Boise	01/01/2018
Jean M. Fisher	Boise	01/01/2018
Paula K. Garay	Meridian	01/01/2017
Charles "Chad" A. Huff	Fruitland	01/01/2016
Michael David Johnston	Boise	01/01/2016
Kimberly Simmons	Boise	01/01/2017

Sheep And Goat Health Board, Idaho

802 W Bannock, Rm. 205, Boise, ID 83701 (208) 334-3115 www.agri.idaho.gov

To make and supervise rules and regulations concerning sheep and all other matters pertaining to sheep in the state or which may be brought or shipped into the state. Appointed by the Governor. Title 25, Chapter 1, *Idaho Code*.

Marie S. Bulgin	Caldwell	01/01/2016
John R. Peterson	Emmett	01/01/2020
Don Pickett	Oakley	01/01/2018
Kimberly Smith Royer	Cambridge	01/01/2020
Michael Glenn Secrest	Hagerman	01/01/2018

Social Work Examiners, Board of

700 W State Street, 1st Floor, Boise ID 83720-0063 (208) 334-3233 www.ibol.idaho.gov

To protect the public by setting standards of qualification, education, training, experience and professional competence for those who engage in the practice of social work. Appointed by the Governor. Title 54, Section 32, *Idaho Code*.

Joan M. Cloonan	Garden City	07/01/2019
Virginia Dickman	Meridian	07/01/2018
Eleanor Pepi Downey	Lewiston	07/01/2016
Lynnet Renee Kase	Coeur d'Alene	07/01/2015
Robert F. Payne	Hailey	07/01/2014
Kristopher L. Walton	Idaho Falls	07/01/2017

Soil & Water Conservation Commission, State

650 W State Street, Room 145, Boise, ID 83720-0083 (208) 332-1890 www.swc.idaho.gov

To offer such assistance as may be appropriate to the various supervisors of the soil conservation districts in carrying out their duties. Appointed by the Governor. Title 22, Chapter 27, *Idaho Code*

Dave G. Radford	Idaho Falls	07/01/2019
Leon Kyle Slichter	Grangeville	07/01/2018
Roger L. Stutzman	Buhl	07/01/2015
Gerald "Jerry" Trebesch	Boise	07/01/2016
H. Norman Wright	American Falls	07/01/2017

Speech and Hearing Services Licensure Board

700 W State Street, 1st Floor, Boise, ID 83720-0063 (208) 334-3233 www.ibol.idaho.gov

To evaluate qualifications of applicants for licensure, approve and administer examinations for knowledge and proficiency and to act on matters of licensure, revocation and renewal.

Dennis J. Bell	Boise	07/01/2017
Gayle L. Chaney	Gooding	07/01/2015
Kenneth W. Nuhn	Moscow	07/01/2017
Jody S. O'Donnell	Pocatello	07/01/2017
Cynthia Kathleen Olsen	Meridian	07/01/2016
Barbra Fischer Osterhout	Boise	07/01/2016
Kevin C. Woodall	Boise	07/01/2015

State Bar, Idaho

525 W Jefferson Street, PO Box 895, Boise, (208) 334-4500 www.isb.idaho.gov	ID 83701
Trudy Hanson Fouser	Boise
Tim Gresback	Moscow
Michelle R. Points	Boise
Paul B. Rippel	Idaho Falls
Dennis S. Vorhees	Twin Falls

State Historical Society, Idaho

Idaho History Center, 2205 Old Penitentiary Rd, Boise ID 83712 (208) 334-2682 history.idaho.gov

To preserve and protect the state's historic, archaeological, architectural, and cultural heritage resources. Appointed by the Governor. Title 67, Chapter 41, *Idaho Code*.

Hope Ann Benedict	Salmon	12/31/2020
Earl Bennett	Genesee	12/31/2016
Tom Blanchard	Bellevue	12/31/2017
Bill Butticci	Emmett	12/31/2019
Ernest A. Hoidal	Boise	12/31/2020
James "Jim" Johnston	Pocatello	12/31/2019
Don Pischner	Coeur d'Alene	12/31/2020

Executive

State Racing Commission, Idaho

700 S Stratford, PO Box 700, Meridian, ID 83680-0700 (208) 884-7080 www.isp.state.id.us/race

To prepare a complete set of rules and regulations to govern race meets and the parimutuel system. It shall also be the duty of the commission to license, regulate, and supervise all race meets held in the state. Appointed by the Governor. Title 54, Chapter 25, *Idaho Code*.

James C. Hammond	Coeur d'Alene	01/01/2019
Paul J. Schneider	Boise	01/15/2016
Fred H. Snook	Salmon	01/01/2019

Statewide Interoperability Executive Council

4040 Guard St., Bldg 600, Boise, ID 83705 (208) 422-3035 www.bhs.idaho.gov

The purpose of the SIEC is to provide a policy level direction and to promote efficient and effective use of resources for matters related to public safety wireless radio interoperability.

Michael Candelaria		07/01/2010
Michele Carreras	Boise	07/01/2017
Jay Christensen	Meridian	07/01/2010
Brad Coughenour		07/01/2017
David Hyatt Davis	Rexburg	07/01/2017
John G. Evans		07/01/2016
Don Wesley Gardner	Orofino	07/01/2017
Jerry Goetz	Meridian	07/01/2010
Marv Hagedorn	Meridian	11/30/2014
Arthur Keen	Meridian	07/01/2010
Douglas C. Melvin	Boise	07/01/2010
Lorin Nielsen	Arimo	07/01/2012
William "Brad" Richy	Garden City	07/01/2014
Clark A. Rollins	Meridian	07/01/2014
Russell J. Roper	Montpelier	07/01/2016
Bryan D. Smith	Boise	07/01/2017
Donald Lester Wagner	Post Falls	07/01/2017
Mark Wendelsdorf	Caldwell	07/01/2016
Chris Wright	Nampa	07/01/2014

Tax Appeals, Board of

3380 Americana Terrace, Ste 110, Boise, ID 83706 (208) 334-3354 www.bta.idaho.gov

To permit appeals on sales tax matters and, from the Board of County Commissioners, on property tax matters. Appointed by the Governor. Title 63, Chapter 38, *Idaho Code*.

Leland G. Heinrich	Cascade	06/30/2015
David E. Kinghorn	Lewisville	06/30/2016
Linda Pike	Moscow	06/30/2017

Tax Commission, State

800 Park Boulevard. Plaza IV, Boise, ID 83722-0410 (208) 334-7500 tax.idaho.gov

To administer all areas of tax equalization, assessment and collection. Appointed by the Governor. Title 63, Chapter 5, *Idaho Code*.

Richard W. Jackson	Emmett	04/01/2017
Tom Katsilometes	Meridian	03/08/2017
Ken Roberts	Donnelly	04/01/2019
Elliot Werk	Boise	03/08/2021

Technology Authority, Idaho

650 W. State Street, Boise, ID 83702 (208) 332-1876 ita.idaho.gov

The Idaho Technology Authority (ITA) reviews and evaluates the information technology and telecommunications systems presently in use by state agencies, and prepares statewide short and long-range IT and Telecommunications Plans. Title 67, Chapter 57, *Idaho Code*.

Cliff Bayer		11/30/2016
Pat Donaldson		SAP
Jay Engstrom		SAP
David Fulkerson		SAP
John Gannon	Boise	11/30/2016
Dan Goicoechea	Boise	SAP
Cathy Holland-Smith		SAP
Kevin Iwersen		SAP
Anne Kawalec		SAP
Charlene McArthur		SAP
Clark A. Rollins	Meridian	SAP
Mike Rush	Boise	SAP
Gary Sayler	Kuna	SAP
Dave Taylor		SAP
Greg Zickau		SAP

Time Sensitive Emergency System Council

The 2014 Idaho Legislature approved and funded a plan to develop a statewide Time Sensitive Emergency system of care that will include three of the top five causes of deaths in Idaho: trauma, stroke and heart attack. Studies show that organized systems of care improve patient outcomes, reduce the frequency of preventable death and improve the quality of life of the patient.

Harry L. Eccard	Eagle	07/01/2018
Drew S. Forney	Boise	07/01/2016
L. Carl Hanson	Rupert	07/01/2018
Michael J. McGrane	Eagle	07/01/2018
Kelly James McGrath	Orofino	07/01/2016
Bill R. Morgan	Eagle	07/01/2018
Jon David Ness	Coeur d'Alene	07/01/2016
Marshall F. Priest	Boise	07/01/2018
William J. Spencer	Grangeville	07/01/2016
Jami Thomas	Rigby	07/01/2018
Greg Vickers	Pocatello	07/01/2016

Transportation Board, Idaho

3311 W State Street, Boise, ID 83707 (208) 334-8000 www.itd.idaho.gov

To plan, develop, construct and maintain a system of state highways. Appointed by the Governor. Title 40, Chapter 3, *Idaho Code*.

R. James Coleman	Coeur d'Alene	01/31/2019
Julie D. DeLorenzo	Boise	01/31/2021
Lee Gagner	Idaho Falls	01/31/2020
Dwight Horsch	Pocatello	01/31/2017
Jim Kempton	Albion	01/31/2018
Janice B. Vassar	Lewiston	01/31/2016
Jerry Whitehead	Boise	SAP

Travel Council, Idaho

700 W State Street, 2nd Floor, Boise, ID 83720-0093 (208) 334-2470 www.tourism.idaho.gov

To advise the Department of Commerce on matters related to the travel and convention industry. Appointed by the Governor. Title 67, Chapter 47, *Idaho Code*.

Richard C. Andersen	Sun Valley	01/01/2016
Douglas D. Burnett	Rathdrum	01/01/2017
Courtney N. Ferguson	Rexburg	01/01/2018
Matthew J. Hunter	Pocatello	01/01/2018
James Thomas Manion	Boise	01/01/2016
Diane Newman	Burley	01/01/2016
Richard Alan Shaffer	Wallace	01/01/2018
Lara Heidtman Smith	Kooskia	01/01/2016

Treasurer's Investment Advisory Board

700 W. Jefferson, #102, Boise, ID 83720 (208) 332-2942 sto.idaho.gov)	
Cameron Marcus Arial	Eagle	07/01/2018
Ron Crane	Nampa	CWT
Gavin Gee	Boise	07/01/2016
Dennis Lane Johnson	Eagle	07/01/2018
Gary Glenn Michael	Boise	07/01/2016
Kerrie Murray	Boise	07/01/2016

Veterans Affairs Commission

320 Collins Road, Boise, ID 83702 (208) 577-2310 www.veterans.idaho.gov

To manage and operate the Veterans Home at Boise and provide care and financial assistance to honorably discharged servicemen. Appointed by the Governor. Title 65, Chapter 2, *Idaho Code*.

Leo J. Dub	Orofino	01/16/2017
Arthur L. Gimpel	Idaho Falls	01/15/2018
H. Melvin Napier	Boise	01/16/2017
Thomas P. Prewitt	Moscow	01/15/2018
John A. Spurny	Mountain Home	01/16/2017

Veterinary Medicine, State Board of

2270 Old Penitentiary Road, Boise, ID 83702 (208) 332-8588 www.bovm.state.id.us

To conduct examinations to ascertain qualifications of applicants to practice veterinary medicine and prescribe rules and regulations defining what constitutes a school, college or university and its reputability in accordance with such rules and regulations. Appointed by the Governor. Chapter 54, Title 21, *Idaho Code*.

Johnny Ray Coplin	Idaho Falls	09/01/2015
Bruce Matthew Dredge	Rexburg	09/01/2019
Carol A. Eklund	Eagle	09/01/2016
David B. Gerber	Coeur d'Alene	09/01/2017
Jody P. Rockett	Heyburn	09/01/2018
Kathy Simpson	Idaho Falls	09/01/2016

Water Resource Board, Idaho

322 E Front Street, Boise ID 83720-0098 (208) 287-4800 www.idwr.idaho.gov

To prepare a present and continuing inventory of the water resources of the state. Appointed by the Governor. Title 42, Chapter 17, *Idaho Code*.

Vince Alberdi	Kimberly	01/01/2017
Albert P. Barker	Boise	01/01/2017
Roger Chase	Pocatello	01/01/2017
Charles Cuddy	Orofino	01/01/2019
Jeffery D. Raybould	St. Anthony	01/01/2019
John Albert Stevenson	Rupert	01/01/2017
Peter D. Van Der Meulen	Hailey	01/01/2019
Dale W. Van Stone	Норе	01/01/2019

Western Interstate Commission for Higher Education

650 W. State Street, Boise, ID 83720-0027 (208) 332-6800 www.wiche.edu John Anthony "Tony" Fernandez Lewiston 01/24/2018 Wendy Horman Idaho Falls 01/24/2017 Mike Rush Boise 01/24/2016

Western States Water Council

322 E Front Street, PO Box 83720, Boise, ID 83720-0098 (208) 287-4803 www.idwr.idaho.gov

-		
John Chatburn	Boise	SAP
Curt Fransen	Garden City	SAP
C.L. "Butch" Otter	Boise	CWT
Jerry R. Rigby	Rexburg	SAP
John Simpson		SAP
Gary Spackman	Eagle	SAP

Wheat Commission, Idaho

821 W State Street, Boise ID 83702 (208) 334-2353 www.idahowheat.org

To conduct a campaign of research, education and publicity; find new markets for wheat and wheat products; show the value of wheat and wheat products for any purpose for which it is found useful and profitable. Appointed by the Governor. Title 22, Chapter 33, *Idaho Code*.

Joseph R. Anderson	Genesee	06/30/2017
Gerald "Jerry" L. Brown	Soda Springs	06/30/2019
Bill Flory	Culdesac	06/30/2018
Gordon Gallup	Ririe	06/30/2015
Celia R. Gould	Buhl	CWT
Ned R. Moon	Heyburn	06/30/2016

Wolf Depredation Control Board, Idaho

Title 22, Chapter 53, Idaho Code.

Celia R. Gould	Buhl	CWT
Anthony R. McDermott	Sagle	07/01/2016
Virgil Moore	Boise	CWT
Carl Dean Rey	Meridian	07/01/2017
Richard N. Savage	Hamer	07/01/2016

Opposite Page: Sun Valley Ice Skating

Photo courtesy of Idaho Tourism

Workforce Development Council 317 W Main, Boise ID 83735

317 W Main, Boise ID 83735 (208) 332-3570 ext 3318 labor.idaho.gov

Created by Executive Order No. 2004-08.

5		
Richard "Dick" Armstrong	Boise	Ex-officio
Johnathon A. Baker	Pocatello	09/01/2015
Kara Besst	Moscow	09/01/2015
John Chatburn	Boise	SAP
Linda Clark	Boise	09/01/2016
Philip Albin Clifton, Sr.	Pocatello	09/01/2016
Joseph H. Dunlap	Coeur d'Alene	09/01/2017
Kenneth Edmunds	Twin Falls	SAP
Berton L. Glandon	Eagle	09/01/2015
Severina (Sam) Haws	Meridian	SAP
Tim Komberec	Athol	09/01/2017
Brady Kraft	Boise	09/01/2016
Jay W. Larsen	Boise	09/01/2016
Jody Lewis	Pocatello	09/01/2015
Jefferson D. McCray	Burley	09/01/2016
Shirley McFaddan	Athol	09/01/2015
Brad Jay Murray	Rathdrum	09/01/2015
Jan Nielsen	Rexburg	09/01/2015
R. Scott Rasmussen	Pocatello	09/01/2016
Mike Rush	Boise	Ex-officio
Jeffery Sayer	Eagle	Ex-officio
David Schmitz	Eagle	09/01/2015
Jana L. Straubhar	Boise	09/01/2015
B. J. Swanson	Troy	09/01/2015
Aaron White	Meridian	09/01/2015
Kenneth K. Wiesmore, Jr.	Twin Falls	09/01/2016
Sherri Ybarra	Mountain Home	Ex-officio
John Young	Coeur d'Alene	09/01/2015
Arantza Zabala	Idaho Falls	09/01/2015





Kayaking the Lochsa River

Photo courtesy of Idaho Tourism



Idaho International Dance Festival

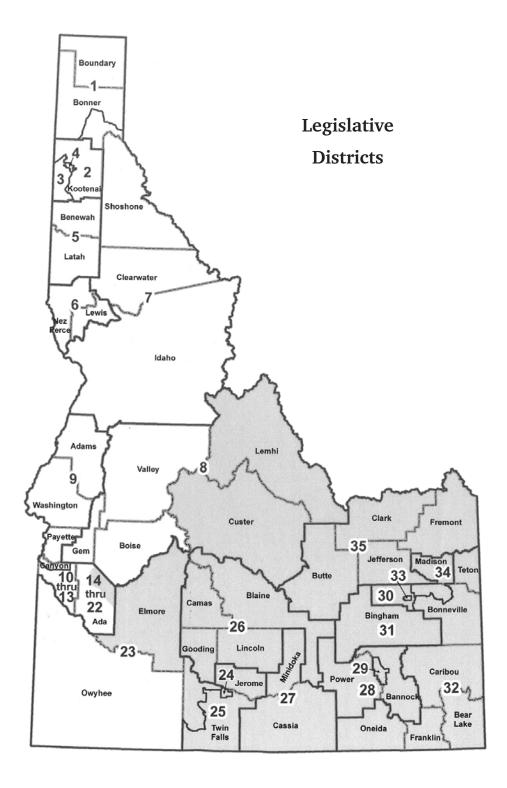
Photo courtesy of Idaho Tourism

Legislative Branch



Chamber and 4th Floor Gallery

Photo Courtesy of Taner Oz



Legislative Branch

The Idaho Legislature is responsible for translating the public will into public policy for the state, levying taxes, appropriating public funds, and overseeing the administration of state agencies. These responsibilities are carried out through the legislative process -- laws passed by elected representatives of the people, legislators. Since statehood in 1890, Idaho's legislators have enjoyed a rich and successful history of charting the state's growth. Much of that

The Legislature's Mission

The Idaho Legislature is committed to carrying out its mission in a manner that inspires public trust and confidence in elected government and the rule of law. The mission of the Legislature is to:

- Preserve the checks and balances of state government by the independent exercise of legislative powers;
- Adopt a system of laws that promote the health, education and well-being of Idaho's citizens;

The Chambers

The Idaho State Capitol, constructed in the same classical style of architecture as our nation's Capitol, was started in 1905 and the central portion was finished in 1911. The east and west wings occupied by the Legislature were finished in 1921. Idaho sandstone was used in facing the outside walls and Alaskan marble was used for the floors, staircases and trimmings. The inside walls are of Vermont marble. The interior of the Capitol Building has been remodeled several times during it's 100-year history. Interior changes were made during the 1950s and 1970s to

The Membership

Presently, the Idaho Legislature is composed of 35 Senators and 70 Representatives elected for two-year terms. The state is divided into 35 legislative districts, each represented by one Senator and two Representatives. Reapportionment, which must take place soon after the U.S. success can be attributed to the fact that Idaho's legislators are "citizen" legislators, not career politicians. They are farmers and ranchers, business men and women, lawyers, doctors, sales people, loggers, teachers. Elected for two-year terms and in session at the Capitol just three months each year, Idaho's citizen legislators are able to maintain close ties to their communities and a keen interest in the concerns of the electorate.

- Preserve the state's environment and ensure wise, productive use of the state's natural resources;
- Carry out oversight responsibilities to enhance government accountability; and
- Raise revenues and appropriate monies that support necessary government services.

accommodate a growing Legislature.

By the 1990s, crowding, outdated mechanical systems, and decades of hard use left their mark on the aging building. Recognizing the need to save the historic Statehouse and keep the building a working seat of government, the Legislature authorized creation of the Idaho Capitol Commission in 1998 to plan for and oversee a complete restoration, refurbishment, and expansion of the Idaho Capitol and its grounds. This massive undertaking was completed in December 2009.

Census figures are published every ten years, realigns legislative districts proportionately with the census population totals. This had been the responsibility of the Legislature prior to 1994, when an amendment to the Idaho Constitution was adopted creating an independent commission to reapportion starting in 2001 and thereafter.

Elections are held in November of evennumbered years, and the newly elected legislators officially take office December 1 following the election. Representatives and senators must be citizens of the United States, electors of the state and residents of their legislative district for at least one year prior to election.

The Sessions

Until 1969, sessions of the Idaho Legislature were held every two years. In November of 1968, the citizens of Idaho approved a Constitutional Amendment which authorized annual sessions. Since 1969, the Idaho Legislature convenes each January

The Officers

Presiding over the Senate is the Lieutenant Governor, who is an elected executive official. When presiding over the Senate, he is designated the President of the Senate. The Senate also has a President Pro Tempore, who is elected each session by the Senate membership. In the House of Representatives, the Speaker of the House presides over the sessions. He is elected at the beginning of the session by the members and is a member of the majority party.

The majority party of both houses also selects majority and assistant majority floor leaders, who assist in the orderly process of the session, along with the minority and Legislative compensation is established by a citizens' committee, subject to rejection by the full Legislature. Legislators receive \$16,684 per year, plus expenses for housing and travel during the session, and a constituent service allowance of \$2,250. The President Pro Tem and Speaker receive an additional \$4,000 per year.

on the Monday on or closest to January 9th.

Extraordinary sessions of the Legislature may be called only by the Governor by proclamation and legislators may then act only upon those subjects specified in the proclamation.

assistant minority floor leaders, who are elected by the members of the minority party.

The Speaker of the House, in cooperation with the members of the majority party, assigns the chairmanships of all committees and the memberships of the committees in the House. In the Senate, the President Pro Tem, with the approval of the Senate, assigns members to committees.

The President of the Senate and the Speaker of the House assign all bills to committees as they are processed "across the desk" during the sessions.

Lt. Governor	Brad Little	(208) 334-2200
President Pro Tempore	Brent Hill	(208) 332-1300
Majority Leader	Bart M. Davis	(208) 332-1305
Assistant Majority Leader	Chuck Winder	(208) 332-1308
Majority Caucus Chair	Todd M. Lakey	(208) 332-1304
Minority Leader	Michelle Stennett	(208) 332-1410
Assistant Minority Leader	Cherie Buckner-Webb	(208) 332-1411
Minority Caucus Chair	Grant Burgoyne	(208) 332-1412

Senate Leadership

Speaker of the House	Scott Bedke	(208) 332-1111
Majority Leader	Mike Moyle	(208) 332-1120
Assistant Majority Leader	Brent J. Crane	(208) 332-1120
Majority Caucus Chair	John Vander Woude	(208) 332-1120
Minority Leader	John Rusche	(208) 332-1130
Assistant Minority Leader	Mat Erpelding	(208) 332-1078
Minority Caucus Chair	Donna Pence	(208) 332-1130

House of Representatives Leadership

Lobbyists

Any person who contacts a legislator or a legislative committee with the intent to influence the approval, modification or rejection of any legislation is a lobbyist. If this person accepts payment for his services as a lobbyist, he must register with the office of the Secretary of State and comply with the "Sunshine Law" for political funds and lobbyist disclosure. Chapter 66, *Idaho Code*), was enacted into law by an initiative in the 1974 general election by 78 percent voter approval. The law was effective upon the Governor's proclamation on November 27, 1974.

Registered lobbyists are required to file periodic reports of their activities which disclose contributions and expenditures. The following tables are from records on file in the Secretary of State's office.

The Sunshine Law for Political Funds and Lobbyist Activity Disclosure, (Title 67,

Year	No. of Registered Lobbyists	Total Expenditures
1974*	28	\$3,812.70
1975	488	\$128,537.32
1976	424	\$140,177.65
1977	298	\$264,143.25
1978	278	\$134,179.01
1979	290	\$105,560.31
1980	274	\$126,950.16
1981	296	\$169,693.58
1982	268	\$150,884.74
1983	258	\$137,924.59
1984	290	\$154,304.95
1985	291	\$165,162.40
1986	289	\$160,120.39
1987	262	\$220,746.88
1988	283	\$233,383.37
1989	284	\$228,539.28
1990	304	\$329,419.01
1991	269	\$293,655.21
1992	300	\$268,455.78
1993	290	\$280,516.82
1994	287	\$272,151.84
1995	296	\$266,523.93
1996	312	\$271,648.14
1997	325	\$278,374.37

1998	322	\$457,151.62
1999	340	\$403,446.49
2000	355	\$368,657.36
2001	331	\$464,249.76
2002	336	\$397,031.48
2003	366	\$492,137.78
2004	309	\$487,340.65
2005	321	\$506,766.91
2006	392	\$869,663.60
2007	372	\$502,528.22
2008	393	\$588,188.18
2009	395	\$505,977.75
2010	408	\$503,862.17
2011	423	\$942,631.35
2012	422	\$650,863.58
2013	414	\$667,047.27
2014	421	\$565,609.34

*The expenditures of lobbyists registered in 1974 were incurred from the effective date of the law, November 27, 1974 through December 31, 1974.

The Legislature at Work

Each daily session of each house of the Legislature begins with the roll call of the members and a prayer by the Chaplain, who is selected by the members the first day of the session.

Traditionally, the sessions begin at 10:00 a.m. each morning and last until all immediate business to be considered is finished. In the early morning and late afternoon, committee meetings are scheduled to prevent any conflict with the sessions. Late in the session, late afternoon sessions are common. The sessions held at the beginning of the year are of a shorter duration as committees are meeting much of the time to consider legislation referred to their committees.

Some of the activity on the floor is necessary daily routine. For this reason,

The Committee Structure

The House of Representatives has 14 committees and the Senate has 10. Committee membership is determined basically by the interest of the individual members. Although no one member can be expected to be an expert in all fields, the vast at times, members will be away from their desks. Some may be in caucuses, which are informal meetings of the members of one political party, or perhaps testifying for their own bills before Senate or House committees. Others may be involved in hurried conferences with other members, or be seeing constituents or groups from their home districts who are visiting the Capitol. Some of the informal conferences on controversial issues will occur on the floor itself.

Press, radio and television correspondents assigned to the Legislature have been allocated desks along the sides of the podium of the chamber floor so they can follow closely the session business. Most of the media quarters are located on the garden level of the Capitol.

majority of the members, through training or inclination, are highly conversant in certain areas. Effort is made to see that each member is assigned the committee of his choice. When appointments of committee chairmanships are made, it is customary to appoint a member of the majority party as chairman.

Once the legislative session gets underway, the committees concern themselves with all bills assigned to them. Those interested in a particular bill are encouraged to testify before the committee to which the bill is assigned.

Committee study guarantees a fair and impartial hearing upon each bill before committee members vote upon its merits and then determine whether

Voting

The members are seated at desks facing the Speaker or President. Their desks have microphones to be used when addressing the session. When members wish to address the House, they request recognition from the presiding officer.

The members of the House of Representatives vote through electric scoreboards at the sides of the chamber. By punching a button on their desk, they indicate "yes" or "no" votes through the lighting up of a green or red bulb alongside their names on the boards. These votes are

Senate and House Staff

The staff, at the desks just below the Speaker and the President, process all bills and resolutions through the Legislature.

The Secretary of the Senate and the Chief Clerk of the House, the parliamentarians of their respective chambers, administer the legislative process. Directly responsible to the presiding officers, they are in charge of keeping a record of all business transacted during the sessions. They are responsible for the distribution of all printed bills and in charge of all documents for the session. They record and process each document for each day's business. A bill is said to be "read across the desk" when this processing has

Secretary of the Senate

Jennifer Novak P.O. Box 83720 Boise, ID 83720-0081 (208) 332-1309 or not it should be sent out to the Senate or House for consideration by the entire body. Much of the decision-making and evaluation of bills, or proposed laws, is done by committees. Usually the respective houses will follow the recommendations of its committees. However, the members who support or oppose bills will often speak on controversial measures in an attempt to influence the final vote by the entire House or Senate.

automatically totalled. The presiding officer announces the vote after the machine has recorded the same. In the Senate, voting is done by voice roll call vote and recorded on a tally sheet by the Secretary of the Senate. The President of the Senate then announces the vote.

A majority vote in the House and the Senate is 51% of the members present at the time of the vote. There is an exception to this rule which applies in certain issues when a two-thirds majority is required.

been completed. In addition, the Secretary of the Senate and the Chief Clerk of the House have general responsibility for all Senate and House employees, including journal clerks, docket clerks, secretaries and committee staff.

The Idaho Legislature employs approximately 70 to 80 people during legislative sessions to fill various support positions. The Sergeant at Arms in the Senate and the House, under the direction of the Secretary of the Senate and the Chief Clerk of the House, oversee security, pages and doorkeepers.

Chief Clerk of the House

Bonnie Alexander P.O. Box 83720 Boise, ID 83720-0038 (208) 332-1141

Publications

Three publications are printed daily by the Legislature. The Senate and House Journals give a chronological account of the daily proceedings, including the roll call vote upon all actions which require a recorded vote.

The Journals are printed during the night and distributed to members before each session in the morning. The Mini-Data, published daily except Monday and available before the session begins each morning, lists House and Senate bills in numerical order, gives an abbreviated description and the last action on each bill. The Weekly Bill Status is published weekly on Monday, lists all bills and resolutions in numerical order, gives more detailed descriptive information and recaps all action on that bill, including roll call votes. The Weekly Bill Status also includes a complete subject index of legislation introduced. Each house of the Legislature prints and distributes all bills, resolutions and memorials introduced the previous legislative day.

Copies of these publications and all bills, resolutions and memorials are available from the Legislative Mail Room located on the garden level of the Capitol.

Legislative Council

The Legislative Council oversees the management responsibilities and permanent staff of the Legislature. The Council, established in 1963, consists of the President Pro Tempore of the Senate, the Speaker of the House of Representatives,

Senate Members

Sen. Brent Hill Sen. Bart Davis Sen. Steve Bair Sen. Clifford Bayer Sen. Michelle Stennett Sen. Cherie Buckner-Webb Sen. Grant Burgoyne the majority and minority leaders of each house, four senators appointed by the parties of the Senate, two from each party, and four representatives chosen in caucus by the parties of the House of Representatives, two from each party.

House Members

Rep. Scott Bedke Rep. Mike Moyle Rep. Gary Collins Rep. Jason Monks Rep. John Rusche Rep. Phylis King Rep. Paulette Jordan

Joint Finance-Appropriations Committee (JFAC)

The Senate Finance Committee and the House Appropriations Committee meet as the Joint Finance-Appropriations Committee (JFAC) to establish the state budget. Meeting daily through most of the legislative session, JFAC members review the executive budget and budget requests of each state department, agency and institution, including requests for construction of capital improvements, as well as other requests for appropriations submitted to the Legislature. JFAC's recommendations on agency budgets are submitted to the Legislature in the form of appropriation bills, and rarely fail to be approved by the full Legislature. JFAC also has been asked by the Legislative Council to review legislative audits of state and local governments.

JFAC Members

Senate Finance

Sen. Dean Cameron Sen. Shawn Keough Sen. Dean Mortimer Sen. Steve Bair Sen. Sheryl Nuxoll Sen. Dan Johnson Sen. Steven Thayne Sen. Jim Guthrie Sen. Dan Schmidt Sen. Roy Lacey

Legislative Services Office

Eric Milstead, Director (208) 334-4858

The Legislative Services Office was created by the Legislature in 1993 to consolidate the nonpartisan staff support to Idaho's citizen legislators. In an effort to coordinate services, a Director of Legislative Services was named to oversee three formerly separate offices. Functions of the Legislative Services Office include:

- Budget and Policy Analysis: assists legislators with the state's budget making process and provides policy advice to individual legislators and legislative committees.
- Legislative Audits: conducts financial post-audits of state agencies -- an effort to ensure state and local government agencies spend funds properly and in accordance with government accounting standards.

House Appropriations

- Rep. Maxine Bell Rep. Marc Gibbs Rep. Steven Miller Rep. Rick Youngblood Rep. Van Burtenshaw Rep. Wendy Horman Rep. Luke Malek Rep. Jason Monks Rep. Phylis King Rep. John Gannon
- Research and Legislation: conducts research for legislators, drafts legislation, staffs legislative study committees, reviews administrative agency rules, and provides information on the legislative process and legislative history to the public and other state agencies.
- Information Technology: maintains the Legislature's comprehensive computer network, which links all legislative and staff offices, and supports other legislative technology initiatives.

Streamlining legislative staff services represents the Legislature's commitment to "reinventing government" and improving the way government works. An effort to modernize services, the team management concept encourages communication and coordination among all areas of legislative support staff.

Office of Performance Evaluations

Rakesh Mohan, Director (208) 332-1470

Under the direction of the Joint Legislative Oversight Committee, a staff of performance evaluators examines the effectiveness of state agency administration, makes recommendations to the Legislature

Senate Members

Sen. Clifford R. Bayer Sen. Steve Vick Sen. Michelle Stennett Sen. Cherie Buckner-Webb about ways in which state agency operations might be improved, and helps legislators ensure that agencies operate as intended, to maximize the quality of state services provided to Idaho citizens.

House Members

Rep. John Rusche Rep. Maxine T. Bell Rep. Gayle L. Batt Rep. Elaine Smith

Definitions

- **Bill:** A proposal created for the enactment of a new law, the amendment or repeal of a law already in existence, or the appropriation of public money. There is no other vehicle for the enactment of an Idaho law by the Legislature.
- **Concurrent Resolution:** A measure not having the force of law, and normally used for one of three purposes -- to manage and regulate the internal affairs of the Legislature, such as providing for the printing of bills; to express appreciation on the part of the Legislature; or to direct interim studies by the Legislative Council or by executive agencies. Essentially, a concurrent resolution is acted upon in the same manner as a bill. It is not signed by the Governor.
- Joint Memorial: A petition usually addressed to the President, the Congress, or some official or department of the federal government, requesting an action that is within the jurisdiction of the official or body addressed. Essentially, a joint memorial is acted upon in the same manner as a bill and must be passed by both houses. It is not signed by the Governor.
- Joint Resolution: A measure requiring approval of two-thirds majority of both houses; does not have to be signed by the Governor; and is used only to

Referendum and Initiative

The people of the State of Idaho have the power to approve or reject at the polls any act or measure passed by the Legislature. This power is known as the referendum and is granted by the State Constitution in Article III, Section 1. This section also grants the people the power to propose laws and enact them at the polls independent of the Legislature. This power is known as the initiative.

Legal voters may, under such provisions

propose amendments to the Idaho Constitution and to ratify amendments to the United States Constitution.

- Simple Resolution: A measure similar to a joint resolution, but passed by one house of the Legislature. Simple resolutions do not deal with the passing of laws. They are used primarily to express appreciation of the Legislature to companies, individuals, etc., or to make a point on some subject more definite than debate on the floor.
- **Proclamation:** A petition that includes, but is not limited to, a vote of thanks, praise or honor for a special achievement, accomplishment, anniversary or birthday. It is voted upon by both houses.
- Session Laws: The published compilation of bills and resolutions that have passed and become law as a result of action by the current Legislature. The volume of session laws is printed in bill format, showing striking and underscoring, and in the order in which the bills became law.
- Idaho Code: A set of books, approximately 28 volumes, containing all laws of the State of Idaho. These volumes are updated at the close of each legislative session with pocket supplements to reflect all recently passed legislation.

set forth in Chapter 18, Title 34, *Idaho Code*, initiate legislation for consideration by the voters, or demand a referendum vote by the people on any act or measure passed by the Legislature. The referendum was first used in 1936; the initiative in 1938.

To date, twenty-eight initiatives have been attempted, fourteen have been approved by popular vote. Seven referendums have been attempted, and six approved.

How a Bill Becomes a Law

A bill is a proposal for the enactment, amendment, or repeal of an existing law, or for the appropriation of public money. A bill may originate in either the House or the Senate, with the exception of revenue measures, which originate in the House of Representatives. Both the House and the Senate must pass the bill by a majority vote, and the Governor must then sign the bill into law. If the Governor vetoes a bill it can become law if both the House and the Senate approve the bill with a two-thirds majority of those present. If the Governor does not sign or veto a bill within five days (Sundays excepted) of receipt, the bill becomes law. Once the Legislature adjours "sine die," the Governor has ten days to act on a bill.

Introduction

A member, group of members, or a standing committee, of the House or Senate, may introduce a bill. After the 20th day of the session in the House and the 12th day in the senate, only a committee can introduce a bill. Only certain committees can introduce bills after the 35th day of the session. In the House: State Affairs, Appropriations, Education, Revenue and Taxation, and Ways and Means. In the Senate: State Affairs, Finance, and Judiciary and Rules.

The original bill and fifteen copies are presented to the Chief Clerk who assigns the bill a number. The bill is then introduced by being read on the Order of Business "Introduction and First Reading of Bills." Bills that have been passed by the other house are received and placed on the same Order of Business and treated in the same manner as new bills.

First Reading

If a bill is introduced in the House of Representatives, the bill is read for the first time, then the Speaker of the House refers it to the Judiciary, Rules, and Administration Committee for printing. Upon printing, the House receives the bill once again, where the Speaker refers it to one of the standing committees. A similar proceedure takes place when a bill is introduced in the Senate.

Reports of Standing Committees

Each committee to which a bill is referred conducts a study of all information that may help the committee determine the scope and effect of the proposed law. Studies may include research, hearings, expert testimony, and statements of interested parties. A bill may report out of committee with one of the following recommendations:

- 1. Do pass.
- 2. Without recommendation.
- 3. To be placed on General Orders for Amendment.
- 4. Do not pass. (Bills are seldom released from committee with this recommendation.)
- 5. Withdrawn with the privilege of introducing another bill.
- 6. Referred to another standing committee.

If a committee reports a bill out and does not recommend an action that keeps it from going to the floor, the bill is then placed on second reading. Many bills are not reported out and "die in committee." Special rules of the House apply when the committee does not desire to report out a bill for consideration by the entire House.

Second Reading

When a bill is reported out of committee, it is placed on the second reading calendar and is read again. The following legislative day, the bill is automatically on third reading unless other action has been taken.

Third Reading

The Clerk is required to read the entire bill section by section when it is on the Order of Business, "Third Reading of Bills." It is normal procedure, however, for the members to dispense with this reading at length.

At the third reading member of the House or Senate debate, then take a final vote on passage of the bill. Each bill is sponsored by a member who is known as the "floor sponsor," who opens and closes debate in favor of passage of the bill. After debate has closed, House members vote on the electronic voting machine. Each member present can cast either an "aye" or "nay" vote. A bill is passed by a majority of those present.

The Chief Clerk files any bills that fail to pass. If a bill passes, it moves on to the Senate where it goes through a similar process.

Senate Action on House Bills

After the final action by the Senate on a House bill, it returns to the House with a message explaining the Senate's action. The message is read to the House. If the bill passed the Senate without amendment, it is enrolled by the House Judiciary, Rules and Administration Committee, signed by the Speaker of the House of Representatives and the President of the Senate and transmitted to the Governor for his action.

Committee of the Whole

When a printed bill is to be amended, it is referred to the Committee of the Whole for amendment. At the proper Order of Business, the House resolves itself into the Committee of the Whole House and the entire membership sits as one committee to consider changes to both House and Senate bills.

On June 05, 2001, Idaho's first Commission on Reapportionment convened to establish legislative and congressional district boundaries to be in effect for the next decade beginning with the 2002 election.

Once every ten years after each census, as required by law, or when directed by the Idaho Supreme Court, Idaho's legislative When a House bill has been amended by the Committee of the Whole, and the amendment(s) accepted by the House, it is referred to the engrossing committee. Amendments are inserted into the bill and the engrossed bill is then placed back on the calendar to be considered as a new bill.

Governor's Action

After receiving a bill passed by both the House and Senate, the Governor may:

- 1. Approve the bill by signing it within five days after its receipt (except Sundays), or within ten days after the Legislature adjourns at the end of the session ("sine die").
- 2. Allow the bill to become law without his approval by not signing it within the five days allowed.
- 3. Disapprove (veto) the bill within five days and return it to the house of origin giving his reason for disapproval, or within ten days after the Legislature adjourns "sine die."

A bill may become law over the Governor's veto if both houses vote to override the veto by a two-thirds majority vote of the members present in each house.

When the Governor approves a bill, or the bill becomes a law without his signature, or after his veto is overturned, the bill is sent to the Secretary of State, who assigns the bill a chapter number in the Idaho Session Laws. Most bills become law on July 1, except in the case of a bill containing an emergency clause or other specific date of enactment. The final step is the addition of new laws to the Idaho Code, which contains all Idaho law.

Source: www.legislature.idaho.gov

History of Reapportionment

and congressional districts are redrawn. For the first time, Idaho used a citizens' commission to redraw legislative and congressional district boundaries. Before Idaho voters amended the state Constitution in 1994 to create a Reapportionment Commission, redistricting was done by a committee of the Idaho Legislature. The original and still primary reason for conducting a national census every ten years is to determine how the 435 seats in the United States House of Representatives are to be apportioned among the 50 states. Each state receives its share of the 435 seats in the U.S. House based on the proportion of its population to that of the total U.S. population. For example, the population shifts during the 1990's resulted in the Northeastern states losing population and therefore seats in Congress to the Southern and the Western states.

Apportionment determines each state's power, as expressed by the size of their congressional delegation, in Congress and, through the electoral college, directly affects the selection of the president (each state's number of votes in the electoral college equals the number of its representatives and senators in Congress). Like all states, Idaho has two U.S. senators. Based on our 1990 population of 1,006,000 people and our 2000 population of 1,293,953, and relative to the populations of the other 49 states, Idaho will have two seats in the U.S. House of Representatives. Even with the state's 28.5% population increase from 1990 to 2000, Idaho will not be getting a third seat in the U.S. House of Representatives. Assuming Idaho keeps growing at the same rate it did through the decade of the 1990's, it will likely be 30 or 40 years (after 3 or 4 more censuses) before Idaho gets a third congressional seat.

Redistricting is the process of redrawing the boundaries of legislative and congressional districts within each state to achieve population equality among all congressional districts and among all legislative districts. The U.S. Constitution requires this be done for all congressional districts after each decennial census. The Idaho Constitution also requires that this be done for all legislative districts after each census. The democratic principle behind redistricting is "one person, one vote." Requiring that districts be of equal population ensures that every elected state legislator or U.S. congressman represents very close to the same number of people in that state, therefore, each citizen's vote will carry the same weight.

The census records population changes and is the legally recognized basis for redrawing electoral districts of equal population. In a democracy, it is important for all citizens to have equal representation.

Based on the 1990 census, each Idaho congressman represented close to 503,400 people after the last redistricting ten years ago. As the decade progressed and Idaho experienced rapid growth, particularly in its urban areas, the population of the two congressional districts have grown unevenly and beyond that ideal size. Based on the 2000 census figures, our two congressmen will each represent about 647,000 people. Unlike in the U.S. House of Representatives, representation in the U.S. Senate is not based on a state's population. Each state gets two Senate seats regardless of how large or small—population wise—they are. Therefore, each state's two U.S. senators represent all of that state's citizens.

Idaho had 35 legislative districts during the 1990's—the Idaho Constitution says that there can be no less than 30 nor more than 35 legislative districts. Each legislative district is represented by one senator and two representatives. The legislative districts are not further divided, however. Like the senator, each representative serves the entire district. Based on the 1990 census, each state legislator represented about 28,800 people after the last redistricting ten years ago. Based on the 2000 census figures, each of the 105 state legislators will represent about 37,000 people to start off the first decade of the third millennium.

2001	Redistricting	Commission
2001	Redistricting	COMMISSION

Kristi Sellers, Chubbuck (Co-chair) Dean Haagenson, Coeur d'Alene Karl Shurtliff, Boise John Hepworth, Twin Falls (resigned 12/04/2001)

Tom Stuart, Boise (Co-chair) Ray Givens, Coeur d'Alene

Derlin Taylor, Burley (appointed 12/05/2001)

Chronology of 2001 Commission

March 23, 2001

The U.S. Census Bureau delivered the Census 2000 population, race and ethnicity data for Idaho. Idaho's 2000 population: 1,293,953, a 28.5% growth rate from 1990. The growth was concentrated primarily in Kootenai, Canyon and Ada counties with the rest of the state experiencing little change in population.

June 5, 2001

Idaho Secretary of State Pete T. Cenarrusa issued order officially forming the Commission.

August 22, 2001

Plan C15, a two district congressional redistricting plan is approved by the commission. Plan L66, a thirty-five district legislative redistricting plan is approved by the commission.

November 29, 2001

In Smith et al v. Idaho Commission

Chronology of 2011 Commission

First Commissioners

Allen Andersen, Co-Chair Julie Kane George Moses

Second Commissioners

Ron Beitelspacher, Co-Chair Shauneen Grange Elmer Martinez

April 11, 2011

The U.S. Census Bureau released the 2010 detailed population data for Idaho.

May 5, 2011

The Idaho Legislative Services Office announces the release of Maptitude Online for Redistricting. The public is invited to begin using the Maptitude program to draw redistricting maps to submit to the Commission.

September 15, 2011

The First Commissioners were unable to agree on a legislative or a congressional redistricting plan and failed to submit any plans to the Secretary of State as required on Redistricting et al, a unanimous Idaho Supreme Court ruled Plan L66 unconstitutional. Court directed the Commission to adopt a new legislative redistricting plan.

January 8, 2002

PlanL91, a 35-district legislative redistricting plan is adopted by the Commission.

March 1, 2002

In *Bingham County et alv. Idaho Commission on Redistricting et al*, the Idaho Supreme Court ruled Plan L91 violated the U.S. Constitution and ordered the Commission to adopt a new legislative redistricting plan. **March 9, 2002**

PlanL97, a 35-district legislative redistricting plan is adopted by the Commission.

April 19, 2002

Idaho Supreme Court denied the final two petitions challenging Plan L97.

Evan Frasure, Co-Chair Lou Esposito Lorna Finman

Dolores Crow, Co-Chair Randy Hansen Sheila Olsen

by law. After their 90-day deadline passed, the Secretary of State filed a lawsuit with the Idaho Supreme Court, as did the GOP commissioners. The Supreme Court held that it lacked jurisdiction because no plan had been filed, and therefore dismissed the GOP commissioners' suit, and denied some of the Secretary of State's requested relief, but held that the Secretary of State could convene a new commission. The Secretary of State issued an order on September 13, 2011, convening a second 2011 Redistricting Commission, and starting the clock on another 90-day period.

Legislative

October 14, 2011

The Second Redistricting Commission unanimously adopted L87 as the plan for Idaho's new legislative districts.

October 17, 2011

The Second Redistricting Commission adopted C52 on a 4-2 vote as the plan for Idaho's new congressional districts.

November 16, 2011

A challenge was filed with the Idaho Supreme Court by Twin Falls County to Plan L87, the legislative redistricting plan adopted by the Redistricting Commission on October 14, 2011.

December 8, 2011

The Idaho Supreme Court schedules arguments to be heard in the Twin Falls challenge to Plan L87 for January 5, 2012. A second lawsuit against L87 was filed with the Idaho Supreme Court on December 7, 2011.

December 21, 2011

The Attorney General's office files a brief in response to the Twin Falls challenge.

December 27, 2011

The Petitioners in the Twin Falls case filed a brief in support of their challenge. The Idaho

Supreme Court schedules oral arguments to be heard in the Benewah County challenge for January 19, 2012.

December 21, 2011

Ada and Canyon Counties file a brief of Amicus Curiae with the Supreme Court.

January 18, 2012

The Idaho Supreme Court rules that the legislative redistricting plan adopted by the Redistricting Commission (L87) violated the Idaho Constitution and was therefore invalid.

January 26, 2012

Pursuant to the order of the Idaho Supreme Court, under Idaho Code 72-1501(2), the Second Commission reconvenes in order to revise Plan L87.

January 27, 2012

The Second Redistricting Commission votes unanimously to adopt Plan L93 as the new legislative redistricting plan.

January 30, 2012

The Redistricting Commission held its final meeting and delivers Plan L93 to the Secretary of State's office. The Plan goes into immediate effect for future elections.



Senate



Steve Bair (R) District 31 (Bingham County) Term: 5 (2006–2016)

947 W. 200 South, Blackfoot, 83221 Phone: (208) 684-5209 Email: sbair@senate.idaho.gov Birthdate: 04/09/1958 Occupation: Agri-service Manager, Retired Farmer

Born in Blackfoot, Idaho; graduated 1976 from Snake River High School in Moreland; attended Ricks College; LDS; agribusiness; 30-year member of Boy Scouts of America;

spouse: Lori; children: Amber, Sheyann, Josh, Katie and Jared; 12 grandchildren.



Clifford R. Bayer (R) District 21 (Ada County) Term: 2 (2012–2016) (Served 5 terms, House 2002-2012)

592 E. St. Kitts Dr., Meridian, 83642 Phone: (208) 362-5058 Email: cbayer@senate.idaho.gov Birthdate: 08/16/1964 Occupation: Medical Research Scientist

1982 graduate of Borah High; B.S. in biology from Boise State University; spouse: Nicki.



Bert Brackett (R) District 23 (Elmore, Owyhee & Twin Falls Counties) **Term:** 5 (2006–2016) (Served 2 terms, House 2005-2008)

48331 Three Creek Highway, Rogerson, 83302 Phone: (208) 857-2217 Email: bbrackett@senate.idaho.gov Birthdate: 10/17/1944 Occupation: Rancher

Born in Twin Falls; 1962 graduate of Hagerman High School; B.S. in agriculture, University of Idaho; 116th Armored Cavalry, Idaho National Guard; spouse: Paula; children: Lori

Blatner, Ira Brackett, Jani Revier, Gus Brackett, and Jake Brackett.

Cherie Buckner-Webb (D) District 19 (Ada County) Term: 2 (2012–2016) (Served 1 term, House 2010-2012)

2304 W. Bella St., Boise, 83702 **Phone:** (208) 343-2650 **Email:** cbucknerwebb@senate.idaho.gov **Birthdate:** 10/20/1951 **Occupation:** Owner/Principal, Sojourner Coaching

Born in Boise, Idaho; bachelor's degree in management and organizational leadership, George Fox University; master's degree in social work, Northwest Nazarene University; spouse: Henry; two sons; one granddaughter.



Grant Burgoyne (D) District 16 (Ada County) Term: 1 (2014–2016) (Served 3 terms, House 2008-2014)

2203 Mountain View Dr., Boise, 83706 Phone: (208) 377-5729 Email: gburgoyne@senate.idaho.gov Birthdate: 08/09/1953 Occupation: Attorney and mediator



Born in Ketchikan, Alaska; B.A. in history from University of Idaho; J.D. from University of Kansas School of Law; Managing Partner of Boise law firm of Mauk & Burgoyne,

1997-2012; adjunct professor of Human Resources Law at Boise State University, 2002-2007; spouse: Christy (36 years); daughters: Crystal and Katherine; three grandchildren.

Dean L. Cameron (R) District 27 (Cassia & Minidoka Counties) Term: 13 (1990–2015)

1101 Ruby Dr., Rupert, 83350 **Phone:** (208) 436-4424 **Email:** dcameron@senate.idaho.gov **Birthdate:** 01/20/1961 **Occupation:** Owner, Insurance & Investment Agency

Born in Burley; graduate of Meridian High School; associate degree in arts and science, majoring in political science from Ricks College (now BYU-Idaho); co-owner Cameron &

Seamons Inc. Insurance and Investments; spouse: Linda Lanovara; children: Carissa, Laci, and Nathan.





Bart M. Davis (R) District 33 (Bonneville County) Term: 9 (1998–2016)

2638 Bellin Circle, Idaho Falls, 83402 Phone: (208) 522-8100 Email: bmdavis@senate.idaho.gov Birthdate: 03/07/1955 Occupation: Attorney

Born in Rapid City, SD; 1973 graduate Idaho Falls HS; B.A. from Brigham Young University; J.D. from University of Idaho; LDS; 2002-present, Majority Leader, Idaho State Senate; 2002, Majority Cacus Chair, Idaho State Senate; 2001-present

commissioner, National Conference of Commissioners on Uniform State Laws.; spouse: Marion Davis; children: Christopher (Kodie), Weston (Brigette), Cameron (deceased), Jil (David), Rebecca (Jesse), and Annie; 13 grandchildren.



Lori Den Hartog (R) District 22 (Ada County) Term: 1 (2014–2016)

P.O. Box 267, Meridian, 83680 Phone: (208) 779-2022 Email: ldenhartog@senate.idaho.gov Occupation: Homemaker

Born in Escondido, CA; graduate of Nampa Christian High School; B.A. in business administration/public administration from Dordt College; spouse: Scott.



Jim Guthrie (R) District 28 (Bannock & Power Counties) Term: 2 (2012–2016) (Served 1 term, House, 2010-2012)

425 W. Goodenough Rd., McCammon, 83250 Phone: (208) 254-3605 Email: jguthrie@senate.idaho.gov Birthdate: 07/13/1955 Occupation: Rancher/Business Owner

Born in Pocatello, Idaho; graduate, Marsh Valley High School; spouse: Barbara; three children; six grandchildren.

Marv Hagedorn (R) District 14 (Ada County) Term: 2 (2012–2016) (Served 3 terms, House, 2007-2012)

5285 W. Ridgeside St., Meridian, 83646 Phone: (208) 867-5643 Email: mhagedorn@senate.idaho.gov Birthdate: 03/02/1956 Occupation: Retired Naval Officer, Business Professional

Born in Omak, Washington; 1974 graduate of Potlatch High School; attended University of Maryland and Pensacola Jr. College; 5 years electronics, Leadership & Management;

U.S. Navy (20 years active duty); retired Navy "Mustang"; 15 years in semiconductor manufacturing and international operations; CEO of a multi-million dollar private company; Presbyterian; co-founder of Wyakin Warrior Foundation; spouse: Patty; two children.

Lee Heider (R) District 24 (Twin Falls County) Term: 3 (2010–2016)

1631 Richmond Dr., Twin Falls, 83301 Phone: (208) 731-1631 Email: lheider@senate.idaho.gov Birthdate: 02/17/1947 Occupation: Retired, Contractor/Broker oung State

Born in Twin Falls; bachelor's degree, Brigham Young University; master's of public administration, Ball State University; Vice Mayor, Twin Falls; Eagle Scout and Silver

Beaver awards, Boy Scouts of America; member, Pacific Fisheries Commission; spouse: Jan; six children; 22 grandchildren.

Brent Hill (R) District 34 (Bonneville & Madison Counties) **Term:** 8 (2000–2016)

1010 S. 2nd E., Rexburg, 83440 **Phone:** (208) 356-7495 **Email:** bhill@senate.idaho.gov **Birthdate:** 04/23/1949 **Occupation:** Certified Public Accountant/Certified Financial Planner (Retired)

Born in Rigby; graduated Madison High School in 1967; B.S. in accounting from Utah State University; spouse: Julie; children: Justin, Ritchie, Michael and Kevin.









Dan G. Johnson (R) District 6 (Lewis & Nez Perce Counties) Term: 3 (2010–2016)

P.O. Box 2117, Lewiston, 83501 Phone: (208) 816-1164 Email: djohnson@senate.idaho.gov Occupation: Solid Waste Manager, City of Lewiston

Appointed December 2011, to fill a Senate vacancy in District 7; born in Salina, Kansas; bachelor's degree in forest management, University of Idaho, 1989; master's degree in forest economics, Virginia Tech, 1991; Leadership Idaho

Agriculture graduate; Idaho Certified Public Managers graduate; spouse: Jean; six children.



Maryanne Jordan (D) District 17 (Ada County) Term: 1 (2015–2016)

312 N. Atlantic St., Boise, 83706 Phone: (208) 859-1931 Email: mjordan@senate.idaho.gov Occupation: Retired small business owner

Appointed March 2015 to fill a Senate vacancy in District 17; bachelor's degree in political science, San Jose State University; President of the Boise City Council; spouse: Rocky; two children, five grandchildren



Shawn Keough (R) District 1 (Bonner & Boundary Counties) Term: 10 (1996–2016)

P.O. Box 101, Sandpoint, 83864 Phone: (208) 263-1839 Email: skeough@senate.idaho.gov Birthdate: 12/30/1959 Occupation: Public Relations

Graduate Walnut Hills High School, Cincinnati, OH; attended North Idaho College and Lewis-Clark State College in business management; Protestant; spouse: Mike; two grown children. Roy Lacey (D) District 29 (Bannock County) Term: 2 (2012–2016) (Served 1 term, House 2010-2012)

13774 W. Trail Creek Rd., Pocatello, 83204 Phone: (208) 232-7053 Email: rlacey@senate.idaho.gov Birthdate: 11/05/1947 Occupation: Retired

Born in Pocatello, Idaho; attended Idaho State University; spouse: Renee; four children; 14 grandchildren.



Todd M. Lakey (R) District 12 (Canyon County) Term: 2 (2012–2016)

34 S. Bingham St., Nampa, 83651 Phone: (208) 465-5897 Email: tlakey@senate.idaho.gov Occupation: Attorney

Born in Portland, Oregon; Bachelor of Science, Brigham Young University; Juris Doctorate, Lewis and Clark Northwestern School of Law; Canyon County Deputy Prosecutor and County Commissioner; Officer U.S. Army Reserve; spouse: Jan; five children.



Legislative

Abby Lee (R) District 9 (Adams, Canyon, Payette & Washington Counties) Term: 1 (2014–2016)

5370 Elmore Road, Fruitland, 83619 Phone: (208) 250-6744 Email: alee@senate.idaho.gov Birthdate: 1971 Occupation: Public Relations

B.A. in communications from Brigham Young University; M.S. from Boise State University; spouse: Brian; children: two daughters.





Patti Anne Lodge (R) District 11 (Canyon County) Term: 8 (2000–2016)

P.O. Box 96, Huston, 83630 **Phone:** (208) 459-7158 **Email:** palodge@senate.idaho.gov **Birthdate:** 07/29/1942 **Occupation:** Agri-Business Owner/ Retired Educator

Born in Pittsburgh, PA; Idahoan since age 4; B.A. in history/ secondary education, Marylhurst University; graduate studies at BSU, University of Idaho, Idaho State University and

Albertson College of Idaho; NNU; Catholic; Chairman Senate Judiciary and Rules Committee 2012 to present; spouse: Edward J. Lodge; children: Mary-Jeanne, Edward R. and Anne-Marie; grandchildren: Cade, Amara, Hadley and twins Giuliana and Declan.



Fred S. Martin (R) District 15 (Ada County) Term: 2 (2012–2016)

3672 Tumbleweed Pl., Boise, 83713 Phone: (208) 447-9000 Email: fmartin@senate.idaho.gov Birthdate: 04/03/1950 Occupation: Retired; Teacher, Businessman and CEO

Born in Tyhee, Idaho; graduated Brigham Young University-Idaho; attended Idaho State University and Utah State University; graduated Medical Training Center, Fort Sam Houston, Texas, NCO School; member of the Idaho National

Guard; Boy Scouts of America: District Commissioner; Scout Master; Eagle Scout, Duty to God Award; Bureau Chief, U.S. Congressman; Sergeant at Arms, Idaho State Senate; spouse: Darla; six children; 16 grandchildren.



Curt McKenzie (R) District 13 (Canyon County) Term: 7 (2002–2016)

412 W. Franklin St., Boise, 83702 Phone: (208) 344-4379 Email: cmckenzie@senate.idaho.gov Birthdate: 02/09/1969 Occupation: Attorney

Born in Corvallis, OR; B.A. in physics/history from Northwest Nazarene University; J.D. from Georgetown University; Nazarene. District 30 (Bonneville County) Term: 4 (2008–2016) (Served 1 term, House 2007-2008)

7403 S. 1st East, Idaho Falls, 83404 Phone: (208) 528-6377 **Email:** dmortimer@senate.idaho.gov Birthdate: 07/07/1951 Occupation: Builder/Developer

Business owner; associate degree, Ricks College; bachelor's degree in communications and master's degree in business administration, Utah State University; retired mortgage

banker; Boy Scouts of America; spouse: Judy Woodbury; four children; seven grandchildren.

Bob Nonini (R) District 3 (Kootenai County) **Term:** 2 (2012–2016) (Served 4 terms, House 2005-2012)

5875 W. Harbor Dr., Coeur d'Alene, 83814 Phone: (208) 659-4643 Email: bnonini@senate.idaho.gov Birthdate: 08/07/1954 **Occupation:** Financial Consulting

Born in Wallace, Idaho; 1972 graduate of Wallace High; attended North Idaho College; Catholic; member Post Falls Chamber of Commerce and Post Falls Rotary Club: Kootenai County Republican Chairman 1998-2004; spouse: Cathyanne.

Sheryl L. "Sherry" Nuxoll (R)

District 7 (Bonner, Clearwater, Idaho, & Shoshone Counties) **Term:** 3 (2010–2016)

P.O. Box 187, Cottonwood, 83522 Phone: (208) 962-7718 Email: snuxoll@senate.idaho.gov Birthdate: 03/07/1951 **Occupation:** Housewife, Mother, Co-manager of farm/ranch

Born in Cottonwood, Idaho; business degree, Gonzaga University; held a CPA license until 1988; Idaho County Republican Central Committee, 2008-2012; spouse: Felix; six children













Jim Patrick (R) District 25 (Jerome & Twin Falls Counties) Term: 2 (2012–2016) (Served 3 terms, House 2006-2012)

2231 E. 3200 N., Twin Falls, 83301 Phone: (208) 733-6897 Email: jpatrick@senate.idaho.gov Birthdate: 07/01/1945 Occupation: Farmer

Born in Twin Falls, Idaho; B.S. in agricultural economics and business management, University of Idaho; 116th National Guard; Director, Salmon River Canal Company; President-IBC; Director-IMCB; Secretary/Treasurer-NDBC; Eagle Scout;

spouse: Afton; children: David and Andrew.



Jim Rice (R) District 10 (Canyon County) Term: 3 (2010–2016)

1011 Teton Ave., Caldwell, 83605 Phone: (208) 891-4178 Email: jrice@senate.idaho.gov Birthdate: 03/02/1966 Occupation: Attorney

Appointed March 1, 2012, to fill a Senate vacancy in District 10; graduated from Melba High School and attended Brigham Young University; law degree from William Howard Taft

University in California; serve as a precinct committeeman; spouse: Tish; eight children; five grandchildren.



Dan J Schmidt (D) District 5 (Benewah & Latah Counties) Term: 3 (2010–2016)

267 Circle Drive, Moscow, 83843 Phone: (208) 882-6328 Email: dschmidt@senate.idaho.gov Birthdate: 08/02/1954 Occupation: Physician

Born in Salem, Oregon; medical degree, University of Washington; family physician; Latah County coroner for 15 years; hospital board member, six years; hospital chief of

staff; spouse: Martha; four daughters.

Jeff C. Siddoway (R) District 35 (Butte, Clark, Fremont, & Jefferson Counties) Term: 5 (2006–2016)

1764 E. 1200 N., Terreton, 83450 Phone: (208) 663-4585 Email: jsiddoway@senate.idaho.gov Birthdate: 10/21/1948 Occupation: Rancher

Born in Rexburg; graduate South Fremont High School in St. Anthony; attended University of Idaho; LDS; rancher of sheep, elk and bison; spouse: Cindy; children: Billie Jean, Jodie and J.C.



Mary Souza (R) District 4 (Kootenai County) Term: 1 (2014–2016)

P.O. Box 2223, Coeur d'Alene, 83816 Phone: (208) 661-4388 Email: msouza@senate.idaho.gov Occupation: Small Business Co-owner

Born in Spokane, WA; graduated from Holy Names Academy; B.S. in nursing from Pacific Lutheran University; M.S. in health education from Whitworth University; former critical care R.N. and nursing instructor; has co-owned a small

business for 30 years; spouse: Rick; four grown children; one grandbaby.

Michelle Stennett (D) District 26, (Blaine, Camas, Gooding & Lincoln Counties) Term: 3 (2010–2016)

P.O. Box 475, Ketchum, 83340 Phone: (208) 726-8106 Email: mstennett@senate.idaho.gov Birthdate: 11/02/1960 Occupation: Self-employed

Born in Sacramento, CA; bachelor's degrees in Latin languages and international studies, University of Oregon; spouse: Clint (deceased).





Steven P. Thayn (R) District 8 (Boise, Custer, Gem, Lemhi & Valley Counties) Term: 2 (2012–2016) (Served 3 terms, House 2007-2012)

5655 Hillview Rd., Emmett, 83617 Phone: (208) 365-6614 Email: sthayn@senate.idaho.gov Birthdate: 01/30/1954 Occupation: Teacher, Farmer

Born in Richland, Washington; 1972 graduate of Emmett High School; Treasure Valley Community College and Boise State University, B.S. Political Science; LDS; author of three books:

"The Thayn Doctrine," "Improving the Rx" and "A Parent's Guide to Idaho Education"; spouse: Sheryll; children: Damon, Derrick, Tyler, Tabor, Micah, Marcus, Chelsey and Carli.



John H. Tippets (R)

District 32 (Bear Lake, Bonneville, Caribou, Franklin, Oneida & Teton Counties) **Term:** 3 (2010–2016) (Served 6 terms, House 1988-2000)

610 Red Canyon Road, Bennington, 83254 Phone: (208) 847-2876 Email: jtippets@senate.idaho.gov Birthdate: 01/16/1952 Occupation: Public Affairs Manager at Agrium

Served as House Majority Caucus Chairman and Chairman of the House State Affairs Committee; bachelor's degree from

Brigham Young University and a master's degree in human resource management from Utah State University; resides in Bennington, Bear Lake County; spouse: Nancy; nine children; 27 grandchildren.



Steve Vick (R) District 2 (Kootenai County) Term: 3 (2010–2016)

2140 E. Hanley Ave., Dalton Gardens, 83815 Phone: (208) 772-2761 Email: sjvick@senate.idaho.gov Birthdate: 05/23/1956 Occupation: Business Owner

Born in Great Falls, Montana; bachelor's degree in engineering, Montana State University; member, Montana House of Representatives, 1994-2001; spouse: Cheryl Ann;

four children; three grandsons.

Janie Ward-Engelking (D) District 18 (Ada County) Term: 2 (2012–2016) (Served 1 term, House 2012-2013)

3578 S. Crosspoint Ave., Boise, 83706 Phone: (208) 385-9564 Email: jwardengelking@senate.idaho.gov Occupation: Retired teacher

Born in Caldwell, Idaho; attended Whittier College; B.S. from Idaho State University; master's degree from Boise State University; classroom teacher for 33 years; active community member, trainer and facilitator for College of Western Idaho; spouse: Kay Frank Engelking.



Chuck Winder (R) District 20 (Ada County) Term: 4 (2008–2016)

5528 N. Ebbetts Ave., Boise, 83713 Phone: (208) 853-9090 Email: cwinder@senate.idaho.gov Occupation: Businessman

Bachelor's degree in political science, College of Idaho; businessman; former chairman, Idaho Transportation Board; former naval aviator; Credit Rating Enhancement Commmittee; Governor's Housing Committee; Endowment

Fund Investment Board; spouse: Dianne; two children; seven grandchildren.

Bridge Near Heyburn State Park



Photo Courtesy of Idaho Tourism



House of Representatives



Neil A. Anderson (R) District 31 (Bingham County) Term: 2 (2012–2016) 71 S. 700 West, Blackfoot, 83221 Phone: (208) 684-3723 Email: nanderson@house.idaho.gov Birthdate: 02/21/1947 Occupation: Retired Financial Advisor, Rancher

Born in Rexburg, Idaho; graduate of Ricks College and Idaho State University; employed by U.S. West in various management roles and by Edward Jones Investments; spouse: Sue; four children; 16 grandchildren.



Robert Anderst (R) District 12 (Canyon County) Term: 2 (2012–2016)

7401 E. Grey Lag Dr., Nampa, 83687 Phone: (208) 440-6565 Email: randerst@house.idaho.gov Birthdate: 03/29/1971 Occupation: Commercial Real Estate Broker

Born in Pocatello, Idaho; graduated from Highland High School and Idaho State University (Business Management and Marketing); Realtor since 1992; spouse: LaDawn; two children.



Ken Andrus (R) District 28 (Bannock & Power Counties) Term: 6 (2004–2016)

6948 E. Old Oregon Trail Rd., Lava Hot Springs, 83246 Phone: (208) 776-5380 Email: kandrus@house.idaho.gov Birthdate: 07/14/1935 Occupation: Cattle & Sheep Rancher

Born in Marion Summit Co., Utah; 1953 graduate of South Summit High in Kamas, UT; B.S. in Animal Husbandry from Brigham Young University; Army veteran; LDS; Marsh Valley School Board five years - vice chair of board for three years:

School Board five years - vice chair of board for three years; spouse: Colleen Lloyd; children: Tonia, Marie, Milo, Melanie, Brent, Leena, Kevin and Joseph. Vito Barbieri (R) District 2 (Kootenai County) Term: 3 (2010–2016)

564 E. Prairie Ave., Dalton Gardens, 83815 Phone: (208) 762-3737 Email: vbar@house.idaho.gov Birthdate: 10/22/1951 Occupation: Retired Attorney

Born in Bexar County, Texas; law degree, Western State University College of Law, Fullerton, CA; spouse: Joy; children: James, Paul, and Tina.

Linden B. Bateman (R) District 33 (Bonneville County) Term: 3 (2010–2016) (Served 5 terms, House 1977-1986)

170 E. 23rd St., Idaho Falls, 83404 Phone: (208) 524-0927 Email: lbateman@house.idaho.gov Birthdate: 07/11/1940 Occupation: Semi-retired Educator

Born in Salt Lake City, Utah; bachelor's degree in political science, Brigham Young University; served five terms in the Idaho House of Representatives, 1977-1986, two terms as

majority caucus chairman; member, Idaho Abraham Lincoln Bicentennial Commission; spouse: Deann; children: Eric, Kirsten, Stefan; nine grandchildren.

Gayle L. Batt (R) District 11 (Canyon County) Term: 3 (2011–2016)

25253 Graphic Lane, Wilder, 83676 Phone: (208) 337-5600 Email: gbatt@house.idaho.gov Birthdate: 02/14/1976 Occupation: Housewife

Appointed to the House of Representatives, November 2011, to fill a vacancy in District 10; 5th generation Idahoan, born in Nampa, Idaho; graduated Wilder High School; B.S.

Agricultural Business Management from Oregon State University; Missouri Synod Lutheran; spouse: Roger.



Legislative







Scott Bedke (R) District 27 (Cassia & Minidoka Counties) Term: 8 (2000–2016)

P.O. Box 89, Oakley, 83346 Phone: (208) 862-3619 Email: sbedke@house.idaho.gov Birthdate: 04/27/1958 Occupation: Rancher

Born in Twin Falls; graduated Oakley High School; bachelor's degree in finance from Brigham Young University; Chair Economic Outlook & Revenue Assessment Committee; Credit Rating Enhancement Committee; Speaker of the House; LDS;

spouse: Sarah; four children; seven grandchildren.



Maxine T. Bell (R) District 25 (Jerome & Twin Falls Counties) Term: 14 (1988–2016)

194 S. 300 E., Jerome, 83338 Phone: (208) 324-4296 Email: mbell@house.idaho.gov Birthdate: 08/06/1931 Occupation: Retired Farmer/Retired School Librarian

Born in Logan, Utah; Jerome High School; College of Southern Idaho and Idaho State University; spouse: H. Jack; son: Jeff; three grandchildren.



Merrill Beyeler (R) District 8 (Boise, Custer, Gem, Lemhi & Valley Counties) Term: 1 (2014–2016)

P.O. Box 62, Leadore, 83464 Phone: (208) 768-2651 Email: mbeyeler@house.idaho.gov Occupation: Rancher

Graduate of Boise State University with a B.A. in education; taught and coached for 21 years in rural Idaho; founding member, Central Idaho Rangeland Network; spouse: Sharal. Judy Boyle (R) District 9 (Adams, Canyon, Payette & Washington Counties) Term: 4 (2008–2016)

2301 Valley Rd., Midvale, 83645 Phone: (208) 355-3225 Email: jboyle@house.idaho.gov Occupation: Rancher/Freelance Writer

Attended Lassen Community College, Boise State University, and University of Idaho; substitute for former state Senator Ric Branch; natural resources director for former Congresswoman Helen Chenoweth; two children; two grandsons.



Van Burtenshaw (R) District 35 (Butte, Clark, Fremont & Jefferson Counties) Term: 1 (2014–2016)

1329 E. 1500 North, Terreton, 83450 Phone: (208) 663-4607 Email: vburtenshaw@house.idaho.gov Occupation: Farmer/Rancher

Graduate of West Jefferson High School and Ricks College, attended BYU; in the agriculture and livestock business for the past 33 years; livestock dealer for B&B Cattle, Burtenshaw Cattle, and Superior Livestock Auction; partnership in North Dakota trucking business; spouse: Joan "Joni" Marie.



Legislative

Greg Chaney (R) District 10 (Canyon County) **Term:** 1 (2014–2016)

11968 Colonial Drive, Caldwell, 83605 Phone: (208) 585-8708 Email: gchaney@house.idaho.gov Occupation: Administrator

Graduate of Kuna High School; B.A. in communications and political science from Boise State University; pursuing J.D. at Concordia University School of Law; spouse: Sarah.





Don Cheatham (R) District 3 (Kootenai County) Term: 1 (2014–2016)

P.O. Box 2011, Post Falls, 83877 Phone: (208) 777-1894 Email: dcheatham@house.idaho.gov Occupation: Retired

B.S. in criminal justice; limited lifetime teaching credential; veteran of U.S. Air Force; has held an ASIS International CPP Certification; retired Regional Director for southwestern United States for the U.S. Department of Homeland Security, National Protection and Programs Directorate; Vice President/

Regional Manager for Protective Services with the Bank of America for southern California, southern Nevada and Arizona; Detective Supervisor for Los Angeles Police Department (24¹/₂ years); spouse: Lynn.



Sue Chew (D) District 17 (Ada County) Term: 5 (2006–2016)

1304 Lincoln Ave., Boise, 83706 Phone: (208) 344-0098 Email: schew@house.idaho.gov Occupation: Adjunct Professor/Licensed Pharmacist

Born in Oakland, CA; bachelor's degree in biology and natural resources, UC Berkeley; Pharm.D., UC San Francisco; professor; member United Vision for Idaho and Women in Government; 2014 Idaho Democratic Party Legislator of the Year.



Lance Clow (R) District 25 (Jerome & Twin Falls Counties) Term: 2 (2012–2016)

2170 Bitterroot Dr., Twin Falls, 83301 Phone: (208) 733-5767 Email: lclow@house.idaho.gov Birthdate: 12/12/1947 Occupation: Retired, Personal Financial Advisor

Born in Los Angeles, California; B.A. in economics, California Lutheran University, 1969; elected to the Twin Falls City Council, 1993; served six years as mayor; ; spouse: DeeDee. Gary E. Collins (R) District 13 (Canyon County) Term: 8 (2000–2016)

2019 E. Massachusetts, Nampa, 83686 Phone: (208) 466-5460 Email: gcollins@house.idaho.gov Birthdate: 09/19/1942 Occupation: Insurance Broker

Born in Boise; Kuna High School; LDS; insurance broker; spouse: Ann; children: Debra, David, Steven, Brent, Merilee, and Kaylee.



Brent J. Crane (R) District 13 (Canyon County) Term: 5 (2006–2016)

P.O. Box 86, Nampa, 83653
Phone: (208) 466-0613
Email: bcrane@house.idaho.gov
Birthdate: 07/02/1974
Occupation: Vice President, Crane Alarm Service

Rep. Crane is the Assistant Majority Leader. As a young leader in the Idaho House, he is known as an advocate for a strong economy and a business friendly environment. A life-long

resident of Canyon County, Rep. Crane graduated from Nampa Christian High School and received a B.A. in political science with an emphasis in public administration from Boise State University. Rep. Crane and his wife, Rochenda, have two children, a son Keaton and a daughter Riley.

Thomas Dayley (R) District 21 (Ada County) Term: 2 (2012–2016)

4892 S. Willandra Way, Boise, 83709 Phone: (208) 562-0276 Email: tdayley@house.idaho.gov Birthdate: 02/15/1944 Occupation: Retired

Born in Burley, Idaho; 5th generation Idahoan; B.A. political science/Spanish, Brigham Young University; M.A. international relations, University of Southern California

international relations, University of Southern California **Control** in Oxford, England; U.S. Air Force veteran; Reagan appointee; worked for the Idaho Congressional Delegation.







Reed DeMordaunt (R) District 14 (Ada County) Term: 3 (2010–2016)

1017 S. Arbor Island Way, Eagle, 83616 Phone: (208) 938-4845 Email: reedd@house.idaho.gov Birthdate: 10/01/1963 Occupation: Businessman/Entrepreneur

Born Rochester, MN; businessman; master's degree in international business, University of South Carolina; master's degree in Middle Eastern studies, American University, Cairo; bachelor's degree, Brigham Young University; served as

chairman, State Board of Education Committee on Teacher Performance Compensation; spouse: Gayann; six children.



Sage Dixon (R) District 1 (Bonner & Boundary Counties) Term: 1 (2014–2016)

P.O. Box 206, Ponderay, 83852 Phone: (208) 265-2547 Email: sdixon@house.idaho.gov Birthdate: 08/12/1969 Occupation: Self-employed

Born Wright-Patterson Air Force Base, Ohio; graduate of Westmont High School; attended San Jose State University, majoring in finance; owner of electrical contracting business; spouse: Veronica; seven children.



Mat Erpelding (D) District 19 (Ada County) Term: 2 (2012–2016)

2519 W. Idaho St., Boise, 83702 Phone: (208) 856-0291 Email: merpelding@house.idaho.gov Occupation: Self-employed

Born in Denver, Colorado; B.A. in psychology from Idaho State University; M.A. in adult and organizational learning from University of Idaho; co-editor of Outdoor Program Administration Principles and Practices. John Gannon (D) District 17 (Ada County) Term: 2 (2012–2016) (Served 1 term, House 1991-1992)

2104 S. Pond Street, Boise, 83705 Phone: (208) 343-1608 Email: jgannon@house.idaho.gov Occupation: Attorney

Born in Ross, California; graduate UC Davis, Hastings College of Law and USAR JAG School; Director, New York Irrigation District 1989-1990 and Boise Project Board of Control 1990; spouse: Bev; two children.



Terry Gestrin (R) District 8 (Boise, Custer, Gem, Lemhi & Valley Counties) **Term:** 3 (2012–2016)

P.O. Box 399, Donnelly, 83615 Phone: (208) 325-8844 Email: tgestrin@house.idaho.gov Occupation: Self-employed

Appointed August 2012, to fill a House vacancy in District 8; born in Cascade, Idaho; B.B.A. in finance from Idaho State University; board member, Idaho Foundation for Parks and Lands; State Insurance Fund; spouse: Sheri.



Marc Gibbs (R) District 32 (Bear Lake, Bonneville, Caribou, Franklin,

Oneida & Teton Counties) Term: 4 (2008–2016)

632 Highway 34, Grace, 83241 Phone: (208) 425-3385 Email: mgibbs@house.idaho.gov Occupation: Farmer

Bachelor's degree, Utah State University; commissioner, Idaho Fish and Game Commission, 1999-2006; spouse: Bonne; children: Tori and Josh; four grandchildren.





Steven Harris (R) District 21 (Ada County) Term: 2 (2012–2016)

851 E. Martinique Dr., Meridian, 83642 Phone: (208) 861-8638 Email: sharris@house.idaho.gov Occupation: Business Owner

Born in Salt Lake City, Utah; M.S. in technology management from Brigham Young University; systems consultant and small business owner; spouse: Wendy; five children; five grandchildren.



Stephen Hartgen (R) District 24 (Twin Falls County) Term: 4 (2008–2016)

1681 Wildflower Lane, Twin Falls, 83301 **Phone:** (208) 733-5790 **Email:** shartgen@house.idaho.gov **Occupation:** Business Consultant/Economic Development

Editor/publisher, The Times News, 1982-2004; Ph.D., University of Minnesota, Minneapolis, Minn.; master's degree, Brandeis University, Waltham, Mass.; bachelor's degree, Amherst College, Amherst, Mass.; spouse: Linda; five children.



Danielle; five children.

Brandon A. Hixon (R) District 10 (Canyon County) Term: 2 (2012–2016)

910 N. Plateau Ave., Caldwell, 83605 Phone: (208) 440-1074 Email: bhixon@house.idaho.gov Birthdate: 10/26/1981 Occupation: Independent Insurance Agent

Born and raised in Salmon, Idaho; 4th generation native Idahoan; graduated from Salmon High School in 2000; Construction Management Tech Program graduate, Idaho State University, 2002; Boise State, 2003-2004; spouse: James Holtzclaw (R) District 20 (Ada County) Term: 2 (2012–2016)

3720 N. Heritage View Ave., Meridian, 83646 Phone: (208) 284-9542 Email: jholtzclaw@house.idaho.gov Occupation: Real Estate Broker

Managment degree from George Fox University; 10 years in the U.S. Air Force; veteran of a foreign war, with four overseas tours; lifetime member VFW and the American Legion; spouse: Michelle; one son.



Wendy Horman (R) District 30 (Bonneville County) Term: 2 (2012–2016)

1860 Heather Circle, Idaho Falls, 83406 **Phone:** (208) 522-4387 **Email:** WendyHorman@house.idaho.gov

Graduate of Roy High School; A.S. Dixie State College; B.A. in political science from BYU-Idaho; Bonneville School Board Trustee and President, Idaho School Boards Association; spouse: Briggs; five children; one grandchild.

Paulette Jordan (D) District 5 (Benewah & Latah Counties) Term: 1 (2014–2016)

945 Q Street, Plummer, 83851 Phone: (208) 819-3773 Email: pjordan@house.idaho.gov Occupation: Private Contractor - Business Strategist

Age 34, a native Idahoan; graduate of Gonzaga Preparatory in 1998 with honors; graduate of University of Washington in 2003 with degrees in communications, comparative literature, and American Indian studies, along with a certificate in

strategic negotiations and conflict resolution from the Washington Center; citizen of the Coeur d'Alene Tribe; resides with her family in Plummer, Idaho; enjoys raising her sons, horseback riding and appreciates the greater mountain area.





Clark Kauffman (R) District 25 (Jerome & Twin Falls Counties) Term: 2 (2012–2016)

3791 N. 2100 East, Filer, 83328 Phone: (208) 326-4131 Email: ckauffman@house.idaho.gov Occupation: Farmer

Born in Twin Falls, Idaho; graduated from Filer High School; U.S. Air Force, Vietnam veteran; graduate of Leadership Idaho Agriculture; spouse: Debbie; two children; two grandchildren.



Ryan Kerby (R)

District 9 (Adams, Canyon, Payette & Washington Counties) **Term:** 1 (2014–2016)

5470 Highway 52, New Plymouth, 83655 Phone: (208) 739-0190 Email: rkerby@house.idaho.gov Occupation: School Superintendent

Native Idahoan; grew up on a dairy on the Clearwater River; attended Lapwai schools 1-12; B.S. in math from Biola College in La Mirada, California; master's degree from College of Idaho; education specialist from University of Idaho; taught for 21 years; New Plymouth School Superintendent for 21

years; spouse: Kathy.



Phylis K. King (D) District 18 (Ada County) Term: 5 (2006–2016)

2107 Palouse, Boise, 83705 Phone: (208) 344-0202 Email: pking@house.idaho.gov Birthdate: 05/08/1946 Occupation: Commercial Photographer

Born in Ogden, UT; 1964 graduate of Grand Junction High School in Grand Junction, Colorado; B.S. in microbiology from Colorado State University, Art Center College of Design-Commercial Photography; Methodist; Registered Medical

Technologist; commercial photographer; Soroptomist International.

Hy Kloc (D) District 16 (Ada County) Term: 2 (2012–2016)


3932 Oak Park Pl., Boise, 83703 Phone: (208) 343-8465 Email: hkloc@house.idaho.gov Birthdate: 02/10/1947 Occupation: Retired, Boise State Public Radio

Born in Germany; grew up in New York City; graduated from New York City Community College with an A.A.S. in marketing management and from Western Michigan

University with a B.S. in business education; spouse: Joan; two dogs.

Thomas F. Loertscher (R) District 32 (Bear Lake, Bonneville, Caribou, Franklin, Oneida & Teton Counties) Term: 6 (2004–2016) (Served 8 terms, House 1986-2002)

1357 Bone Rd., Iona, 83427 Phone: (208) 522-3072 Email: tloertscher@house.idaho.gov Birthdate: 01/04/1944 Occupation: Farmer/Rancher





Born in Park City, UT; Park City High School; B.S. in accounting, University of Utah; six years, U.S. Army Reserve;

farmer/rancher; LDS; spouse: Linda; children: Brent, Wayne, Steven, Reed, Benjamin, Marlena, Brad and Bruce; 33 grandchildren.

Lynn M. Luker (R) District 15 (Ada County) Term: 5 (2006–2016)

514 S. El Blanco Dr., Boise, 83709 Phone: (208) 375-8254 Email: lluker@house.idaho.gov Birthdate: 08/20/1953 Occupation: Attorney

Born 1953 in Idaho Falls, ID; graduate of Lompoc Senior High in Lompoc, CA; A.B. in political science, University of California Berkeley; J.D., College of Law, University of Idaho

in Moscow; LDS; attorney; Law Clerk to Chief Justice Bakes, Idaho Supreme Court (1980-1982); spouse: Helen; children: Daniel, Jean, Rebecca, David, Eric, Rachel, Andrew and Emily; 18 grandchildren.





Luke Malek (R) District 4 (Kootenai County) Term: 2 (2012–2016)

721 N. 8th St., Coeur d'Alene, 83814 Phone: (208) 661-3881 Email: lmalek@house.idaho.gov Occupation: Lawyer and Business Consultant

Raised in North Idaho; graduated from the College of Idaho and University of Idaho, College of Law; regional director under Governor Jim Risch; former deputy prosecuting attorney in Kootenai County.



John McCrostie (D) District 16 (Ada County) Term: 1 (2014–2016)

7820 W. Riverside Drive, Garden City, 83714 Phone: (208) 440-8317 Email: jmccrostie@house.idaho.gov Occupation: Teacher

1988 salutatorian from Mountain Home High School; B.M.E. in music education from Oral Roberts University in Tulsa, OK; M.S. in instructional and performance technology from Boise State University; current third-year law student at Concordia University School of Law; husband: Dave Navarro.



Patrick McDonald (R) District 15 (Ada County) Term: 2 (2012–2016)

13359 West Annabrook Dr., Boise, 83713 Phone: (208) 938-1329 Email: pmcdonald@house.idaho.gov Occupation: Retired Law Enforcement Executive

Associate degree in law enforcement; B.S. in corporate training; M.Ed. in occupational training management; 33 years with Idaho State Police, retiring as District Patrol Commander; 8 years as U.S. Marshall, District of Idaho, appointed by President George W. Bush; 2 years with Burley

Police Dept.; 26 years with U.S. Air Force Reserve, U.S. Army Reserve, Idaho National Guard, Idaho Air Guard.

Shannon McMillan (R)

District 7 (Bonner, Clearwater, Idaho & Shoshone Counties) **Term:** 3 (2010–2016)

P.O. Box 26, Silverton, 83867 **Phone:** (208) 752-1800 **Email:** smcmillan@house.idaho.gov **Birthdate:** 12/16/1960 **Occupation:** Businesswoman

Born in Waupaca, Wisconsin; graduate, Mount Baker High School; pharmacy technician program, Apollo College, Spokane, WA; spouse: Kenneth; one son; three grandchildren.



Ron Mendive (R) District 3 (Kootenai County) Term: 2 (2012–2016)

3732 S. Dusty Ln., Coeur d'Alene, 83814
Phone: (208) 667-9330
Email: rmendive@house.idaho.gov
Birthdate: 12/16/1960
Occupation: Self-employed, Construction and Land Services (semi-retired)

Born in Elko, Nevada; graduate of Kellogg High School and North Idaho College; principle in corporation that developed

first successful self-igniting pellet stove; spouse: Sherlene; three children; three grandchildren.

Steven Miller (R) District 26 (Blaine, Camas, Gooding & Lincoln Counties) **Term:** 2 (2012–2016)

1208 E. 200 North, Fairfield, 83327 Phone: (208) 764-2560 Email: smiller@house.idaho.gov Occupation: Farmer/Rancher

Born in Wendell, Idaho; graduated from Camas County High School; B.S. in agricultural engineering from the University of Idaho; graduate of Leadership Idaho Agriculture; 3rd generation farm and ranch in Camas and Blaine Counties producing organic hay and grain; three children.





Jason A. Monks (R) District 22 (Ada County) Term: 2 (2012–2016)

1002 W. Washington Dr., Meridian, 83642 Phone: (208) 871-7127 Email: jmonks@house.idaho.gov Occupation: Small Business Owner

Born in Ridgecrest, California; graduated from Chaparral High School in Las Vegas, Nevada; bachelor's degree from Brigham Young University in health with a dual emphasis in environmental health and industrial hygiene; construction,

corporate environmental, health and safety experience; spouse: Shelley; eight children.



Mike Moyle (R) District 14 (Ada County) Term: 9 (1998–2016)

480 N. Plummer Rd., Star, 83669 Email: mmoyle@house.idaho.gov Occupation: Agribusiness

1983 graduate of Meridian High School; attended BYU; LDS; farmer/rancher; served four years as House Assistant Majority Leader; serving third term as Majority Leader; spouse: Sue Ann; children: Kelsei, Jacob and Preston.



Ronald Nate (R) District 34 (Bonneville & Madison Counties) Term: 1 (2014–2016)

2139 Ferris Lane, Rexburg, 83440 Phone: (208) 403-3609 Email: nater@house.idaho.gov Occupation: Economics Professor

Born in Salt Lake City, Utah; B.S. in economics from University of Utah; M.A. and Ph.D. in economics from University of Connecticut; economics professor at BYU-Idaho; served on the Idaho Judicial Council; spouse: Maria; four children. Pete Nielsen (R) District 23 (Elmore, Owyhee & Twin Falls Counties) Term: 7 (2002–2016)

4303 S.W. Easy St., Mountain Home, 83647 **Phone:** (208) 832-4382 **Email:** pnielsen@house.idaho.gov **Birthdate:** 03/15/1938 **Occupation:** Life & Health Insurance Agent

Born in Burley; graduated Minico H.S.; attended BYU and Utah State; LDS; part-time farmer; Eagle Scout; spouse: Connie; children: five daughters, Robin Jo, April, Heather, Celeste, Desarae, and three sons, Arlow, Clint, Ivan.



Mark Nye (D) District 29 (Bannock County) Term: 1 (2014–2016)

P.O. Box N, Pocatello, 83205-0040 Phone: (208) 221-6109 Email: mnye@house.idaho.gov Occupation: Country Lawyer

Graduate of Pocatello High School, Harvard University, and University of Idaho College of Law; past president, Idaho State Bar; former Commissioner, Idaho Centennial Commission; spouse: Eva; four children; four grandchildren.

Kelley Packer (R) District 28 (Bannock & Power Counties) Term: 2 (2012–2016)

P.O. Box 147, McCammon, 83250 Phone: (208) 241-3350 Email: kpacker@house.idaho.gov Birthdate: 06/29/1967 Occupation: Office Manager

Graduated from Marsh Valley High School; Associate of Arts in business management from American Intercontinental University; small business owner in McCammon, Idaho; spouse: Duane.





Joe Palmer (R) District 20 (Ada County) Term: 4 (2008–2016)

1524 N. Meridian Rd., Meridian, 83642 Phone: (208) 887-9488 Email: jpalmer@house.idaho.gov Occupation: Self-employed

Business owner; attended Boise State University; served in the Idaho Army National Guard; spouse: Leslie; four children.



Donna Pence (D) District 26 (Blaine, Camas, Gooding & Lincoln Counties **Term:** 6 (2004–2016)

1960 U.S. Highway 26, Gooding, 83330 Phone: (208) 934-5302 Email: dpence@house.idaho.gov Birthdate: 08/23/1942 Occupation: Retired Teacher/Tree Farmer

Born in Joliet, IL; 1960 graduate of Richfield High School; B.S. in education, University of Idaho; majoring in health, physical education and social studies; M.A. in education, Idaho State University; Methodist; spouse: Lew; children: Lynn, Kim and Dusty.



Christy Perry (R) District 11 (Canyon County) Term: 3 (2010–2016)

8791 Elkhorn Lane, Nampa, 83686 Phone: (208) 880-9720 Email: cperry@house.idaho.gov Birthdate: 06/04/1968 Occupation: Businesswoman

Born in Ankara, Turkey; bachelor's degree in political science and a master's degree in public administration, Boise State University; spouse: Matt; three children. Dell Raybould (R) District 34 (Bonneville & Madison Counties) Term: 8 (2000–2016)

3215 N. 2000 W., Rexburg, 83440 Phone: (208) 356-6837 Email: draybould@house.idaho.gov Birthdate: 10/08/1933 Occupation: Farmer/Businessman

Born in Rexburg; graduated Madison High School; attended Ricks College; LDS; past chairman Idaho Potato Commission; spouse: Vera; children: Jeff, Valerie, Kathryn; 13 grandchildren; eight great-grandchildren.



Eric Redman (R) District 2 (Kootenai County) Term: 1 (2014–2016)

P.O. Box 40, Athol, 83801 **Phone:** (208) 623-6383 **Email:** eredman@house.idaho.gov **Occupation:** Retired Insurance Agency Owner

Raised on a farm near Moscow, Idaho; Union Pacific Railroad Agriculture Scholarship to Washington State University; U.S. Air Force Vietnam veteran; Idaho and Washington real estate broker, land developer and home builder (12 years); Rathdrum, Idaho multiline independent insurance agency (24 years); spouse: Sue; five children; 13 grandchildren.



Paul Romrell (R)

District 35 (Butte, Clark, Fremont & Jefferson Counties) **Term:** 2 (2012–2016)

512 Park St., St. Anthony, 83445 **Phone:** (208) 624-4304 **Email:** promrell@house.idaho.gov **Birthdate:** 05/09/1939 **Occupation:** Retired Coroner, County Commissioner, and Rancher

Born in Fremont County; Ricks College; Medical Lab and X-Ray Internship, Boise State/University of Southern

California Hospital Administration Study; Administrator, Fremont General Hospital; by end of this term, will have completed 50 years of elected service (40 years as coroner, 6 years as commisioner, and 4 years as legislator); retired farmer and rancher; spouse: Ellen, six children, 20 grandchildren; six great-grandchildren.





Ilana Rubel (D) District 18 (Ada County) Term: 2 (2014–2016)

2750 Migratory Dr., Boise, 83706 Phone: (208) 866-4776 Email: irubel@house.idaho.gov Occupation: Attorney

Born 1972; graduate of Harvard Law School (J.D. 1997) and Georgetown University (B.A. in American government and English 1994); partner in the Boise office of Fenwick & West; spouse: John; children: Andrew, Claire, Thomas and Evan.



Dan Rudolph (D) District 6 (Lewis & Nez Perce Counties) Term: 1 (2014–2016)

3211 4th Street, Lewiston, 83501 Phone: (208) 413-6337 Email: drudolph@house.idaho.gov Birthdate: 04/22/1955 Occupation: Adjunct Professor/Business Owner

Graduate of Lewiston High School; B.S. from University of Idaho, secondary education, chemistry and biology; M.Ed. from University of Idaho; owner, Rudolph's Auto Services; adjunct professor, Lewis-Clark State College, Lewiston, Idaho;

spouse: Rusanne; children: Jen, Dan Jr., and John; seven grandchildren.



John Rusche (D) District 6 (Lewis & Nez Perce Counties) Term: 6 (2004–2016)

1405 27th Ave., Lewiston, 83501 Phone: (208) 743-1339 Email: jrusche@house.idaho.gov Birthdate: 12/03/1950 Occupation: Physician (retired)

Born in Waukesha, WI; 1969 graduate of Aquinas High in La Crosse, WI; B.S. in chemical engineering from Notre Dame; M.D. from Washington University of Medicine in St. Louis, MO; Christian; physician; House Minority Leader; Idaho

Medical Association; Tau Beta Pi-engineering honor society; spouse: Kay; daughter: Caitlin. Heather Scott (R) District 1 (Bonner & Boundary Counties) Term: 1 (2014–2016)

27091 Highway 41, Blanchard, 83804 Phone: (208) 920-3120 Email: hscott@house.idaho.gov Occupation: Aquatic Biologist

B.S. in biology from University of Akron, Akron, Ohio; aquatic biologist; small business owner; spouse: Andrew.

Paul E. Shepherd (R)

District 7 (Bonner, Clearwater, Idaho, & Shoshone Counties) **Term:** 6 (2004–2016)

P.O. Box 277, Riggins, 83549
Phone: (208) 628-3695
Email: pshepherd@house.idaho.gov
Birthdate: 12/21/1942
Occupation: Partner/Manager, Shepherd Sawmill & Log Homes Inc

Born in Boise; 1961 graduate of Boise High; attended Boise Jr. College; owner/partner of sawmill and log home business;

Protestant; married 54 years; spouse: Dawn; children: Paula, Paul, Aaron, Daniel, Charles, Kristin, Sari, Ronald, and Eugene; 41 grandchildren; 24 great-grandchildren.

Kathleen Sims (R) District 4 (Kootenai County) Term: 3 (2010–2016) (Served 1 term, Senate, 2001-2002)

P.O. Box 399, Coeur d'Alene, 83816 Phone: (208) 640-1154 Email: ksims@house.idaho.gov Birthdate: 06/06/1942 Occupation: Auto & Motorcycle Dealer

Born in Spokane, WA; graduate of North Idaho Junior College in accounting; served on the Idaho Human Rights Commission, and the Idaho Transportation Department Advisory Board; two daughters; four grandchildren.











Elaine Smith (D) District 29 (Bannock County) Term: 8 (2000–2016)

3759 Heron Ave., Pocatello, 83201 Phone: (208) 237-1462 Email: esmith@house.idaho.gov Occupation: Retired

Born in Gooding; graduated Meridian High School; B.A. in education-history, Idaho State University; Methodist; member Rotary, spouse: Rich; children: Camille, Kirk and Brenda; six grandchildren.



Jeff Thompson (R) District 30 (Bonneville County) Term: 4 (2008–2016)

1739 Peggy's Lane, Idaho Falls, 83402 Phone: (208) 524-7367 Email: jthompson@house.idaho.gov Birthdate: 09/16/1963 Occupation: Businessman/Educator

Born in Harlingen, Texas; bachelor's degree in business finance and an MBA from Liberty University, Lynchburg, VA; master's degree in human resource training and development from Idaho, State University, Pocatello, Idaho; Christian;

from Idaho State University, Pocatello, Idaho; Christian; Council of State Governments, Henry Toll Fellow Leadership Program; Council of State Governments-West, Western Leadership Academy; Pacific Northwest Economic Region, Legislative Leadership Academy; Pacific Northwest Economic Region, Legislative Energy Horizon Institute; State Legislative Leaders Foundation, Emerging Political Leaders Program; spouse: Chanin.



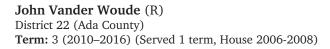
Caroline Troy (R) District 5 (Benewah & Latah Counties) Term: 1 (2014–2016)

2794 Highway 95, Genesee, 83832 Phone: (208) 285-0182 Email: cntroy@house.idaho.gov Occupation: Non-profit Consultant

Born in Lewiston, Idaho; attended St. Stanislaus Grade School, Maru a Pula Secondary School in Botswana; graduate of Orofino High School; B.S. in communications, University of Idaho; owner of non-profit consulting firm Nilsson Advisory Group; spouse: David. Janet Trujillo (R) District 33 (Bonneville County) Term: 2 (2012–2016)

3144 Disney Dr., Idaho Falls, 83404 Email: jtrujillo@house.idaho.gov Occupation: Certified Property Tax Appraiser

Born in Salt Lake City, Utah; graduate of Hillcrest High School; graduate of Jordan Technical College Dental Assisting; attended Salt Lake Community College majoring in business management; spouse: Lowell; four children; five grandchildren.



5311 Ridgewood Rd., Nampa, 83687 Phone: (208) 888-4210 Email: jvanderwoude@house.idaho.gov Occupation: Retail Store Operator

Former board member of the United Dairymen of Idaho, Milk Producers of Idaho and the Idaho Dairy Herd Improvement Association; spouse: Judy; three children; ten grandchildren.

Julie VanOrden (R) District 31 (Bingham County) Term: 2 (2012–2016)

425 S. 1100 W., Pingree, 83262 Phone: (208) 684-4052 Email: jvanorden@house.idaho.gov Birthdate: 03/24/1959 Occupation: Agribusiness co-owner/homemaker

Born in Pocatello, Idaho; graduated from Blackfoot High School; attended College of Southern Idaho and Idaho State University Vocational-Technical School; Idaho PTA State President; spouse: Garth.







CHAPTER 4: Legislative Branch



Richard "Rich" Wills (R) District 23 (Elmore, Owyhee, & Twin Falls Counties) **Term:** 7 (2002–2016)

P.O. Box 602, Glenns Ferry, 83623 Phone: (208) 366-7408 Email: rwills@house.idaho.gov Birthdate: 06/18/1945 Occupation: Business Owner, Opera Theatre/Communications **Consulting Business**

Born in Bassett, NE; graduated Nampa High School; LDS; retired Idaho State Trooper; currently part-time Elmore County Deputy and owner of a communication business; spouse: Connie Wills; four children.



Melissa Wintrow (D) District 19 (Ada County) **Term:** 1 (2014–2016)

1711 Ridenbaugh, Boise, 83702 Phone: (208) 949-0279 Email: mwintrow@house.idaho.gov **Occupation:** Education

Born in Troy, Ohio; B.A. in English literature from Miami University; M.Ed. in higher education from University of Georgia; 25 years' higher education experience in curriculum design, instruction, program development, and leadership.



Fred Wood (R) District 27 (Cassia & Minidoka Counties) Term: 5 (2006–2016)

P.O. Box 1207, Burley, 83318-0828 Phone: (208) 312-1056 Email: fwood@house.idaho.gov Birthdate: 12/01/1945 **Occupation:** Physician - Retired

Born in Washington, D.C.; 1964 graduate of Georgia Military Academy in College Park, GA; B.S. and M.D. from Tulane University in New Orleans, LA; United States Air Force; physician, medical director; spouse: Amy; children: Frederick

IV, Chelsey, Ashley, and Michael.

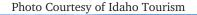
Rick D. Youngblood (R) District 12 (Canyon County) Term: 2 (2012–2016)

12612 Smith Ave., Nampa, 83651 Phone: (208) 412-5107 Email: ryoungblood@house.idaho.gov Birthdate: 08/20/1954 **Occupation:** Banker (community)

Born in Boise, Idaho; graduated from Weiser High School; attended North Idaho College and College of Idaho; graduate NW Ag Credit School-Washington State University; graduate Pacific Coast Banking School-University of Washington; diploma-General Banking,

American Institute of Banking (AIB); spouse: Arlene; two children; five grandchildren.

Horseback Riding, Harriman State Park







Legislature Membership by District

District 1 - Bonner & Boundary Counties Sen. Shawn Keough (R) Rep. Heather Scott (R) Rep. Sage Dixon (R) District 2 - Kootenai County Sen. Steve Vick (R) Rep. Vito Barbieri (R) Rep. Eric Redman (R) District 3 - Kootenai County Sen. Bob Nonini (R) Rep. Ron Mendive (R) Rep. Don Cheatham (R) District 4 - Kootenai County Sen. Mary Souza (R) Rep. Luke Malek (R) Rep. Kathleen Sims (R) District 5 - Benewah & Latah Counties Sen. Dan J Schmidt (D) Rep. Paulette Jordan (D) Rep. Caroline Troy (R) District 6 - Lewis & Nez Perce Counties Sen. Dan G. Johnson (R) Rep. Dan Rudolph (D) Rep. John Rusche (D) District 7 - Bonner, Clearwater, Idaho & Shoshone Counties Sen. Sheryl L. "Sherry" Nuxoll (R) Rep. Shannon McMillan (R) Rep. Paul E. Shepherd (R) District 8 - Boise, Custer, Gem, Lemhi & Valley Counties Sen. Steven P. Thayn (R) Rep. Terry Gestrin (R) Rep. Merrill Beyeler (R) District 9 - Adams, Canyon, Payette & Washington Counties Sen. Abby Lee (R) Rep. Ryan Kerby (R) Rep. Judy Boyle (R) District 10 - Canyon County Sen. Jim Rice (R) Rep. Brandon A. Hixon (R) Rep. Greg Chaney (R) District 11 - Canyon County Sen. Patti Anne Lodge (R) Rep. Gayle L. Batt (R) Rep. Christy Perry (R)

District 12 - Canyon County Sen. Todd M. Lakey (R) Rep. Robert Anderst (R) Rep. Rick D. Youngblood (R) **District 13 - Canvon Countv** Sen. Curt McKenzie (R) Rep. Brent J. Crane (R) Rep. Gary E. Collins (R) District 14 - Ada County Sen. Marv Hagedorn (R) Rep. Mike Moyle (R) Rep. Reed DeMordaunt (R) District 15 - Ada County Sen. Fred S. Martin (R) Rep. Lynn M. Luker (R) Rep. Patrick McDonald (R) District 16 - Ada County Sen. Grant Burgoyne (D) Rep. John McCrostie (D) Rep. Hy Kloc (D) District 17 - Ada County Sen. Maryanne Jordan (D) Rep. John Gannon (D) Rep. Sue Chew (D) District 18 - Ada County Sen. Janie Ward-Engelking (D) Rep. Ilana Rubel (D) Rep. Phylis K. King (D) District 19 - Ada County Sen. Cherie Buckner-Webb (D) Rep. Mat Erpelding (D) Rep. Melissa Wintrow (D) District 20 - Ada County Sen. Chuck Winder (R) Rep. Joe Palmer (R) Rep. James Holtzclaw (R) District 21 - Ada County Sen. Clifford R. Bayer (R) Rep. Steven Harris (R) Rep. Thomas Dayley (R) District 22 - Ada County Sen. Lori Den Hartog (R) Rep. John Vander Woude (R) Rep. Jason A. Monks (R)

Legislature Membership by District (continued)

District 23 - Elmore, Owyhee & **Twin Falls Counties** Sen. Bert Brackett (R) Rep. Richard "Rich" Wills (R) Rep. Pete Nielsen (R) District 24 - Twin Falls County Sen. Lee Heider (R) Rep. Lance Clow (R) Rep. Stephen Hartgen (R) District 25 - Jerome & Twin Falls Counties Sen. Jim Patrick (R) Rep. Maxine T. Bell (R) Rep. Clark Kauffman (R) District 26 - Blaine, Camas, Gooding & **Lincoln Counties** Sen. Michelle Stennett (D) Rep. Steven Miller (R) Rep. Donna Pence (D) District 27 - Cassia & Minidoka Counties Sen. Dean L. Cameron (R) Rep. Scott Bedke (R) Rep. Fred Wood (R) District 28 - Bannock & Power Counties Sen. Jim Guthrie (R) Rep. Ken Andrus (R) Rep. Kelley Packer (R) District 29 - Bannock County Sen. Roy Lacey (D) Rep. Mark Nye (D) Rep. Elaine Smith (D)

District 30 - Bonneville County Sen. Dean M. Mortimer (R) Rep. Jeff Thompson (R) Rep. Wendy Horman (R)

District 31 - Bingham County Sen. Steve Bair (R) Rep. Neil A. Anderson (R) Rep. Julie VanOrden (R)

District 32 - Bear Lake, Bonneville, Caribou, Franklin, Oneida & Teton Counties Sen. John H. Tippets (R) Rep. Marc Gibbs (R) Rep. Thomas F. Loertscher (R)

District 33 - Bonneville County Sen. Bart M. Davis (R) Rep. Janet Trujillo (R) Rep. Linden B. Bateman (R)

District 34 - Bonneville & Madison Counties Sen. Brent Hill (R) Rep. Ronald Nate (R) Rep. Dell Raybould (R)

District 35 - Butte, Clark, Fremont, & Jefferson Counties Sen. Jeff C. Siddoway (R) Rep. Van Burtenshaw (R) Rep. Paul Romrell (R)

Senate Committees

Agricultural Affairs

Chair: Jim Rice Vice Chair: Clifford R. BayerMembers: (R) Bert Brackett, Jim Patrick, Mary Souza, Abby Lee, Lori Den Hartog;(D) Janie Ward-Engelking, Grant Burgoyne

Commerce and Human Resources

Chair: John H. Tippets Vice Chair: Jim PatrickMembers: (R) Dean L. Cameron, Fred S. Martin, Todd M. Lakey, Lee Heider,Abby Lee; (D) Dan J Schmidt, Janie Ward-Engelking

Education

Chair: Dean M. Mortimer Vice Chair: Steven P. Thayn Members: (R) Shawn Keough, Bob Nonini, Jim Patrick, Mary Souza, Lori Den Hartog; (D) Cherie Buckner-Webb, Janie Ward-Engelking

Finance

Chair: Dean L. Cameron Vice Chair: Shawn KeoughMembers: (R) Dean M. Mortimer, Steve Bair, Sheryl L. Nuxoll, Dan G. Johnson,Steven P. Thayn, Jim Guthrie; (D) Dan J Schmidt, Roy Lacey

Health and Welfare

Chair: Lee Heider Vice Chair: Fred S. MartinMembers: (R) Patti Anne Lodge, Sheryl L. Nuxoll, Marv Hagedorn, John H. Tippets,Abby Lee; (D) Dan J Schmidt, Maryanne Jordan

Judiciary and Rules

Chair: Patti Anne Lodge Vice Chair: Marv HagedornMembers: (R) Bart M. Davis, John H. Tippets, Dan G. Johnson, Clifford R. Bayer,Mary Souza; (D) Grant Burgoyne, Maryanne Jordan

Local Government and Taxation

Chair: Jeff C. Siddoway Vice Chair: Dan G. JohnsonMembers: (R) Curt McKenzie, Jim Rice, Steve Vick, Clifford R. Bayer, Jim Guthrie;(D) Michelle Stennett, Grant Burgoyne

Resources and Environment

Chair: Steve Bair Vice Chair: Steve VickMembers: (R) Dean L. Cameron, Jeff C. Siddoway, Bert Brackett, Lee Heider,Sheryl L. Nuxoll; (D) Michelle Stennett, Roy Lacey

State Affairs

Chair: Curt McKenzie Vice Chair: Patti Anne LodgeMembers: (R) Bart M. Davis, Brent Hill, Chuck Winder, Jeff C. Siddoway,Todd M. Lakey; (D) Michelle Stennett, Cherie Buckner-Webb

Transportation

Chair: Bert Brackett Vice Chair: Bob NoniniMembers: (R) Shawn Keough, Chuck Winder, Marv Hagedorn, Steve Vick, Lori Den Hartog; (D) Cherie Buckner-Webb, Roy Lacey

House Committees

Agricultural Affairs

Chair: Ken Andrus Vice Chair: Judy BoyleMembers: (R) Shannon McMillan, Gayle L. Batt, Maxine T. Bell, Thomas Dayley,Steven Miller, Paul Romrell, Julie VanOrden, Van Burtenshaw, Ryan Kerby,Caroline Troy; (D) Donna Pence, Mat Erpelding

Appropriations

Chair: Maxine T. Bell Vice Chair: Marc Gibbs Members: (R) Steven Miller, Rick D. Youngblood, Van Burtenshaw, Wendy Horman, Luke Malek, Jason A. Monks; (D) Phylis K. King, John Gannon

Business

Chair: Vito Barbieri Vice Chair: Lance ClowMembers: (R) Gary E. Collins, Brent J. Crane, Joe Palmer, Jeff Thompson,Gayle L. Batt, Brandon A. Hixon, Clark Kauffman, Jason A. Monks, Robert Anderst,Merrill Beyeler, Reed DeMordaunt, Sage Dixon, Caroline Troy; (D) Elaine Smith,John Rusche, Paulette Jordan

Commerce and Human Resources

Chair: Stephen Hartgen Vice Chair: Neil A. AndersonMembers: (R) Steven Harris, James Holtzclaw, Paul Romrell, Greg Chaney,Wendy Horman, Pete Nielsen, Kelley Packer, Eric Redman; (D) Phylis K. King,Sue Chew, Dan Rudolph

Education

Chair: Reed DeMordaunt Vice Chair: Julie VanOrdenMembers: (R) Paul E. Shepherd, Richard Wills, Judy Boyle, Lance Clow,Terry Gestrin, Steven Harris, Ron Mendive, Patrick McDonald, Sage Dixon,Ryan Kerby; (D) Donna Pence, Hy Kloc, Ilana Rubel

Environment, Energy, and Technology

Chair: Jeff Thompson Vice Chair: Robert AnderstMembers: (R) Dell Raybould, Stephen Hartgen, John Vander Woude, Pete Nielsen, Neil A. Anderson, Ron Mendive, Janet Trujillo, Merrill Beyeler, Greg Chaney, Ronald Nate, Heather Scott; (D) Elaine Smith, John Rusche, Paulette Jordan, Ilana Rubel

Health and Welfare

Chair: Fred Wood **Vice Chair:** Kelley Packer **Members: (R)** Brandon A. Hixon, Christy Perry, Paul Romrell, John Vander Woude, Merrill Beyeler, Eric Redman, Caroline Troy; **(D)** John Rusche, Sue Chew

Judiciary, Rules, and Administration

Chair: Richard Wills Vice Chair: Thomas Dayley

Members: (R) Lynn M. Luker, Shannon McMillan, Christy Perry, Kathleen Sims, Luke Malek, Janet Trujillo, Patrick McDonald, Don Cheatham, Ryan Kerby, Ronald Nate, Heather Scott; **(D)** John Gannon, John McCrostie, Mark Nye, Melissa Wintrow

House Committees (continued)

Local Government

Chair: Lynn M. Luker Vice Chair: Kathleen Sims

Members: (R) Vito Barbieri, Christy Perry, Lance Clow, Wendy Horman, Luke Malek, Gary E. Collins, Don Cheatham, Thomas F. Loertscher, Eric Redman; **(D)** Hy Kloc, John McCrostie, Mark Nye

Resources and Conservation

Chair: Dell Raybould Vice Chair: Terry Gestrin

Members: (R) Mike Moyle, Ken Andrus, Paul E. Shepherd, Fred Wood, Judy Boyle, John Vander Woude, Marc Gibbs, Steven Miller, Linden B. Batemen, Van Burtenshaw, Ron Mendive, Julie VanOrden, Rick D. Youngblood; **(D)** Donna Pence, Mat Erpelding, Ilana Rubel

Revenue and Taxation

Chair: Gary E. Collins Vice Chair: Janet Trujillo

Members: (R) Mike Moyle, Dell Raybould, Neil A. Anderson, Robert Anderst, Thomas Dayley, Stephen Hartgen, Clark Kauffman, Greg Chaney, Ronald Nate, Heather Scott, Jeff Thompson; **(D)** Mat Erpelding, Mark Nye, Dan Rudolph

State Affairs

Chair: Thomas F. Loertscher Vice Chair: Gayle L. Batt

Members: (R) Ken Andrus, Lynn M. Luker, Brent J. Crane, Joe Palmer, Kathleen Sims, Vito Barbieri, James Holtzclaw, Shannon McMillan, Linden B. Bateman, Don Cheatham, Pete Nielsen; **(D)** Elaine Smith, Paulette Jordan, John McCrostie, Melissa Wintrow

Transportation and Defense

Chair: Joe Palmer Vice Chair: Paul E. Shepherd

Members: (R) Richard Wills, Linden B. Bateman, Terry Gestrin, Brandon A. Hixon, Clark Kauffman, Kelley Packer, Rick D. Youngblood, Patrick McDonald, Sage Dixon, Steven Harris, James Holtzclaw, Jason A. Monks; **(D)** Phylis K. King, Dan Rudolph, Melissa Wintrow

Ways and Means

Chair: Christy Perry Members: (R) Mike Moyle, Brent J. Crane, John Vander Woude; (D) John Rusche, Mat Erpelding, Donna Pence

Legislature Leadership 1891 – 2015

Year	President Pro Tem	Speaker of the House
1891	John S. Gray*	Frank A. Fenn (R)
1893	Alexander E. Mayhew*	David T. Miller(R)
1895	Vincent Bierbower (R)	Robert V. Cozier (R)
1897	Joseph C. Rich (P)	Albert H. Alford (D)
1899	Frank R. Gooding (R)	David L. Evans (D)
1901	J.W. Ballantine (P)	Glenn P. McKinley(D)
1903	J.W. Brigham (R)	James F. Hunt (R)
1905	George E. Crum (R)	James F. Hunt (R)
1907	C.H. Nugent (R)	James F. Hunt (R)
1909	John W. Hart (R)	Paul Clagstone (R)
1911	Fred W. Gooding (R)	Charles D. Storey (R)
1913	John W. Hart (R)	C.S. French (R)
1915	John W. Hart (R)	A.H. Connor (R)
1917	Perry W. Mitchell (D)	B. Harvey Allred (D)
1919	E.W. Whitcomb (R)	M.A. Kiger (R)
1921	E.W. Whitcomb (R)	Peter Johnston (R)
1923	L.R. Thomas (R)	M.A. Kiger(R)
1925	John McMurray (R)	W.T. Gillis (R)
1927	John McMurray (R)	W.T. Gillis (R)
1929	John McMurray (R)	Donald S. Whitehead (R)
1931	G.W. Grebe (R)	C.A. Bottolfsen (R)
1933	E.G. Van Hoesen (D)	Robert Coulter (D)
1935	Perry W. Mitchell (D)	Troy D. Smith (D)
1937	James B. Newport (D)	Troy D. Smith (D)
1939	Thomas Heath (R)	M.L. Horsley (R)
1941	Perry W. Mitchell (D)	F.M. Bistline (D)
1943	C.A. Robins (R)	M.L. Horsley (R)
1945	J.E. Williams (R)	Willis C. Moffatt (R)
1947	J.E. Williams (R)	Barney Glavin (R)
1949	O.E. Cannon (D)	John Hohnhorst (R)
1951	E.J. Soelberg (R)	W.L. Mills (R)
1953	William C. Moore (R)	R.H. Young, Jr. (R)
1955	Carl Irwin (R)	R.H. Young, Jr. (R)
1957	O.J. Buxton (D)	Elvon Hampton (R)
1959	O.J. Buxton (D)	Robert Doolittle (D)
1961	A.W. Naegle (R)	W.D. Eberle (R)
1963	Jack M. Murphy (R)	Pete T. Cenarrusa (R)
1965	Jack M. Murphy (R)	Pete T. Cenarrusa (R)
1967	R.H. Young, Jr. (R)	Pete T. Cenarrusa (R)
1969	James Ellsworth (R)	William J. Lanting (R)
1971	James Ellsworth (R)	William J. Lanting (R)
1973	James Ellsworth (R)	William J. Lanting (R)
1975	James Ellsworth (R)	Allan F. Larsen (R)
1977	Philip E. Batt (R)	Allan F. Larsen (R)
1979	Reed Budge (R)	Ralph Olmstead (R)
1981	Reed Budge (R)	Ralph Olmstead (R)
1983	James Risch (R)	Tom W. Stivers (R)

Year	President Pro Tem	Speaker of the House
1985	James Risch (R)	Tom W. Stivers (R)
1987	James Risch (R)	Tom Boyd (R)
1989	Michael Crapo (R)	Tom Boyd (R)
1991	Michael Crapo (R)	Tom Boyd (R)
1993	Jerry Twiggs (R)	Michael K. Simpson (R)
1995	Jerry Twiggs (R)	Michael K. Simpson (R)
1997	Jerry Twiggs (R)	Michael K. Simpson (R)
1999	Jerry Twiggs (R)	Bruce Newcomb (R)
2000	Robert L. Geddes (R)	Bruce Newcomb (R)
2001	Robert L. Geddes (R)	Bruce Newcomb (R)
2003	Robert L. Geddes (R)	Bruce Newcomb (R)
2005	Robert L. Geddes (R)	Bruce Newcomb (R)
2007	Robert L. Geddes (R)	Lawerence Denney (R)
2009	Robert L. Geddes (R)	Lawerence Denney (R)
2010	Robert L. Geddes (R)	Lawerence Denney (R)
2011	Brent Hill (R)	Lawerence Denney (R)
2012	Brent Hill (R)	Lawerence Denney (R)
2013	Brent Hill (R)	Scott Bedke (R)
2014	Brent Hill (R)	Scott Bedke (R)
2015	Brent Hill (R)	Scott Bedke (R)

Legislature Leadership (continued)

Party designation: (R) Republican; (D) Democrat; *party affiliation not available.

Year	Senate Total	Rep.	Dem.	Other	House Total	Rep.	Dem.	Other
1891	18**				36**			
1893	18**				36**			
1895	18	10	2	5(P)1(I)	35	25	1	8(P)1(I)
1897	21	7	7	7(P)	48	17	15	16(P)
1899	21	9	3	2(P), 7(F)	49	12	14	6(P), 17(F)
1901	21	7	10	3(P), 1(SR)	49	20	16	6(P), 7(SR)
1903	21	14	6	1(I)	47	35	11	
1905	21	19	2		50	48	2	
1907	21	15	6		51	38	12	1(I)
1909	23	13	10		53	44	9	
1911	23	14	8		59	35	24	
1913	24	21	3		60	56	4	
1915	33	19	11	2(Pr), 1(S)	61	32	28	1(Pr)
1917	37	16	21		65	29	36	
1919	41	29	12		64	46	18	
1921	44	39	5		54	51	3	
1923	44	25	14	5(Pr)	65	37	22	6(Pr)
1925	44	32	5	7(Pr)	62	45	5	12(Pr)
1927	44	29	11	4(Pr)	68	52	7	8(Pr), 1(I)
1929	44	31	12	1 (I)	50	9		
1931	44	23	21		70	43	27	
1933	44	9	35		63	4	59	
1935	44	8	36		59	6	53	

Political Party Statistics 1891 – 2015

Year	Senate Total	Rep.	Dem.	Other	House Total	Rep.	Dem.	Other
1937	44	11	33		59	9	50	
1939	44	27	17		59	39	20	
1941	44	21	23		64	36	28	
1943	44	31	13		59	32	27	
1945	44	24	20		59	30	29	
1947	44	31	13		59	42	17	
1949	44	20	24		59	35	24	
1951	44	29	15		59	36	23	
1953	44	33	11		59	45	14	
1955	44	24	20		59	36	23	
1957	44	19	25		59	32	27	
1959	44	17	27		59	24	35	
1961	44	23	21		59	31	28	
1963	44	23	21		63	34	29	
1965	44	25	19		79	42	37	
1967	35	22	13		70	38	32	
1969	35	20	15		70	38	32	
1971	35	19	16		70	41	29	
1973	35	23	12		70	51	19	
1975	35	21	14		70	43	27	
1977	35	20	15		70	48	22	
1979	35	19	16		70	50	20	
1981	35	23	12		70	56	14	
1983	35	21	14		70	51	19	
1985	42	28	14		84	67	17	
1987	42	26	16		84	64	20	
1989	42	23	19		84	64	20	
1991	42	21	21		84	56	28	
1993	35	23	12		70	50	20	
1995	35	27	8		70	57	13	
1997	35	30	5		70	59	11	
1999	35	31	4		70	58	12	
2001	35	32	3		70	61	9	
2003	35	28	7		70	54	16	
2005	35	28	7		70	57	13	
2007	35	28	7		70	51	19	
2009	35	28	7		70	52	18	
2011	35	28	7		70	57	13	
2012	35	28	7		70	57	13	
2013	35	28	7		70	57	13	
2014	35	28	7		70	57	13	
2015	35	28	7		70	56	14	

Political Party Statistics (continued)

*Other includes: (P) Populist; (F) Fusion; (SR)Silver Republican; (I) Independent; (S) Socialist; (Pr) Progressive.

** Party affiliation not available.

Legislative Sessions 1890 – 2015

Year	S	ession	Convened	Adjourned	Day in Session
1890		1st	12/08/1890	03/14/1891	82*
1893		2nd	01/02/1893	03/06/1893	64
1895		3rd	01/07/1875	03/09/1895	62
1897		4th	01/04/1897	03/08/1897	64
1899		5th	01/02/1899	03/07/1899	65
1901		6th	01/07/1901	03/12/1901	65
1903		7th	01/05/1903	03/07/1903	62
1905		8th	01/02/1905	03/04/1905	62
1907		9th	01/07/1907	03/08/1907	61
1909		10th	01/04/1909	03/06/1909	62
1911		11th	01/02/1911	03/04/1911	62
1912	1 E.S.	11th	01/15/1912	01/31/1912	17
1913		12th	01/06/1913	03/08/1913	62
1915		13th	01/04/1915	03/08/1915	64
1917		14th	01/08/1917	03/10/1917	62
1919		15th	01/06/1919	03/08/1919	62
1921		16th	01/03/1921	03/05/1921	62
1923		17th	01/08/1923	03/09/1923	61
1925		18th	01/05/1925	03/05/1925	60
1927		19th	01/03/1927	03/03/1927	60
1929		20th	01/07/1929	03/07/1929	60
1930	1 E.S.	20th	02/24/1930	02/25/1930	2
1931	1 BIOT	21st	01/05/1931	03/05/1931	60
1931	1 E.S.	21st	03/06/1931	03/13/1931	8
1933	1 Bior	22nd	01/02/1933	03/01/1933	59
1935		23rd	01/07/1935	03/08/1935	61
1935	1 E.S.	23rd	03/08/1935	03/20/1935	13
1935	2 E.S.	23rd	07/08/1935	07/10/1935	3
1936	3 E.S.	23rd	07/28/1936	07/31/1936	4
1937	0 1.0.	24th	01/04/1937	03/06/1937	62
1937	1E.S.	24th	11/28/1937	11/30/1937	3
1939	11.0.	25th	01/02/1939	03/02/1939	60
1941		26th	01/06/1941	03/08/1941	62
1943		27th	01/04/1943	02/28/1943	56
1944	1 E.S.	27th	02/28/1944	03/01/1944	2
1944	2 E.S.	27th	03/01/1944	03/04/1944	4
1945	2 1.0.	29th	01/08/1945	03/09/1945	61
1946	1.E.S.	28th	02/25/1946	03/07/1946	11
1946	2 E.S.	28th	03/07/1946	03/07/1946	1
1947	2 1.0.	29th	01/06/1947	03/07/1947	61
1949		30th	01/03/1949	03/04/1949	61
1949	1.E.S.	30th	02/06/1950	02/25/1950	20
1950	1.E.O.	31st	01/08/1951	03/12/1951	64
1952	1 E.S.	31st	01/15/1952	01/16/1952	2
1953	1 1.0.	32nd	01/05/1953	03/06/1953	61
		3211d 33rd			
1955		33rd 34th	01/03/1955 01/07/1957	03/05/1955	62
1957 1959		34th 35th	01/05/1959	03/16/1957 03/09/1959	69 64
					64 60
1961	1 5 6	36th	01/02/1961	03/02/1961	60
1961	1 E.S.	36th	08/03/1961	08/04/1961	2

Legislative Sessions (continued)

Year	S	ession	Convened	Adjourned	Day in Session
1963		37th	01/07/1963	03/19/1963	72
1964	1 E.S.	37th	07/29/1964	08/01/1964	4
1965		38th	01/04/1965	03/18/1965	74
1965	1 E.S.	38th	03/19/1965	03/25/1965	7
1966	2 E.S.	38th	02/14/1966	03/05/1966	20
1966	3 E.S.	38th	03/07/1966	03/17/1966	11
1967		39th	01/02/1967	03/31/1967	89
1967	1 E.S.	39th	06/19/1967	06/23/1967	5
1968	2 E.S.	39th	01/29/1968	02/09/1968	12
1969	1 Ses.	40th	01/13/1969	03/27/1969	74
1970	2 Ses.	40th	01/12/1970	03/07/1970	55
1971	1 Ses.	41st	01/11/1971	03/20/1971	69
1971	1 E.S.	41st	03/22/1971	04/08/1971	18
1972	2 Ses.	41st	01/10/1972	03/25/1972	75
1973	1 Ses.	42nd	01/08/1973	03/13/1973	65
1974	2 Ses.	42nd	01/14/1974	03/30/1974	76
1975	1 Ses.	43rd	01/13/1975	03/22/1975	68
1976	2 Ses.	43rd	01/05/1976	03/19/1976	75
1977	1 Ses.	44th	01/10/1977	03/21/1977	73
1978	2 Ses.	44th	01/09/1978	03/18/1978	69
1978	1 Ses.	45th	01/08/1979	03/26/1979	78
1980	2 Ses	45th	01/07/1980	03/31/1980	85
1980	1 E.S.	45th	05/12/1980	05/14/1980	3
1980	1 E.S. 1 Ses.	46th	01/12/1981	03/27/1981	75
1981	1 E.S.	46th	07/07/1981	07/21/1981	15
	2 Ses.	46th			73
1982			01/11/1982	03/24/1982	
1983	1 Ses	47th	01/10/1983	04/14/1983	95
1983	1 E.S.	47th	05/09/1983	05/11/1983	3
1984	2 Ses.	47th	01/09/1984	03/31/1984	83
1985	1 Ses.	48th	01/07/1985	03/13/1985	66
1986	2 Ses.	48th	01/06/1986	03/28/1986	82
1987	1 Ses.	49th	01/12/1987	04/01/1987	80
1988	2 Ses.	49th	01/11/1988	03/31/1988	81
1989	1 Ses.	50th	01/09/1989	03/29/1989	80
1990	2 Ses.	50th	01/08/1990	03/30/1990	82
1991	1 Ses.	51st	01/07/1991	03/29/1991	82
1992	2 Ses.	51st	01/06/1992	04/03/1992	89
1992	1 E.S.	51st	07/27/1992	07/28/1992	2
1993	1 Ses.	52nd	01/11/1993	03/27/1993	76
1994	2 Ses.	52nd	01/10/1994	04/01/1994	82
1995	1 Ses.	53rd	01/09/1995	03/17/1995	68
1996	2 Ses.	53rd	01/08/1996	03/15/1996	68
1997	1 Ses.	54th	01/06/1997	03/19/1997	73
1998	2 Ses.	54th	01/12/1998	03/23/1998	71
1999	1 Ses.	55th	01/11/1999	03/19/1999	68
2000	2 Ses.	55th	01/10/2000	04/05/2000	87
2000	1 E.S.	55tth	12/08/2000	12/08/2000	1
2001	1 Ses.	56th	01/08/2001	03/30/2001	82
2002	2 Ses.	56th	01/07/2002	03/14/2002	68
2003	1 Ses.	57th	01/06/2003	05/03/2003	118

Legislative Sessions (continued)

Year	S	ession	Convened	Adjourned	Day in Session
2004	2 Ses.	57th	01/12/2004	03/20/2004	69
2005	1 Ses.	58th	01/10/2005	04/06/2005	87
2006	2 Ses.	58th	01/09/2006	04/11/2006	93
2006	1 E.S.	58th	08/25/2006	08/25/2006	1
2007	1 Ses.	59th	01/08/2007	03/30/2007	82
2008	2 Ses.	59th	01/07/2008	04/02/2008	87
2009	1 Ses.	60th	01/12/2009	05/08/2009	117
2010	2 Ses.	60th	01/11/2010	03/29/2010	78
2011	1 Ses.	61st	01/10/2011	04/07/2011	88
2012	2 Ses.	61st	01/09/2012	03/29/2012	81
2013	1 Ses.	62nd	01/07/2013	04/04/2013	88
2014	2 Ses.	62nd	01/06/2014	03/20/2014	74
2015	1 Ses.	63rd	01/12/2015	04/11/2015	89
2015	1 E.S.	63rd	05/18/2015	05/18/2015	1

* The first session adjourned for Christmas recess on December 21, 1890 and reconvened January 4, 1891, a period of 15 days. Even though the first session spanned a period of 97 days it was officially in session only 82 days.

Legislation Summary 1959 – 2015

				roductions	Enactments			
Year	Ses	sion	Bills	Resolutions	Bills	Resolutions	Vetoes	
1959		35th	638	68	303	42	13	
1961		36th	651	77	331	47	4	
1961	1 E.S.	36th	11	4	4	4	0	
1963		37th	734	71	429	55	21*	
1964	1 E.S.	37th	7	10	6	9	0	
1965		38th	608	76	321	48	15	
1965	1 E.S.	38th	27	8	5	3	0	
1966	2 E.S.	38th	67	39	21	28	0	
1966	3 E.S.	38th	27	12	6	7	0	
1967		39th	799	77	437	54	39	
1967	1 E.S.	39th	30	14	18	12	0	
1968	2 E.S.	39th	52	20	29	12	0	
1969	1 Ses.	40th	796	91	473	53	8	
1970	2 Ses.	40th	511	55	264	36	3	
1971	1 Ses.	41st	660	103	365	38	6	
1971	1 E.S.	41st	43	4	10	0	2	
1972	2 Ses.	41st	766	127	409	54	10	
1973	1 Ses.	42nd	589	103	348	66	6	
1974	2 Ses.	42nd	637	126	325	56	5	
1975	1 Ses.	43rd	563	115	270	52	10	
1976	2 Ses.	43rd	738	92	367	41	6	
1977	1 Ses.	44th	645	77	326	49	15	
1978	2 Ses.	44th	654	60	375	34	12	
1979	1 Ses.	45th	599	71	325	39	13	
1980	2 Ses.	45th	714	68	396	53	12	
1980	1 E.S.	45th	15	8	1	5	0	
1981	1 Ses.	46th	701	74	366	34	16*	

	6			roductions		actments	T T -
Year		sion	_	Resolutions	_	Resolutions	Vetoes
1981	1 E.S.	46th	16	6	2	1	1
1982	2 Ses.	46th	617	66	370	35	11
1983	1 Ses.	47th	589	61	282	35	23
1983	1 E.S.	47th	8	0	5	0	1
1984	2 Ses.	47th	586	48	289	27	14
1985	1 Ses.	48th	466	63	274	28	3*
1986	2 Ses.	48th	691	68	348	26	8
1987	1 Ses.	49th	619	70	361	43	7
1988	2 Ses.	49th	732	80	376	36	9
1989	1 Ses.	50th	752	110	426	59	8
1990	2 Ses.	50th	804	63	439	27	3
1991	1 Ses.	51st	687	64	338	30	9
1992	2 Ses.	51st	726	76	342	18	8
1992	1 E. S.	51st	4	5	3	1	0
1993	1 Ses.	52nd	752	79	416	36	14
1994	2 Ses.	52nd	958	79	456	30	16*
1995	1 Ses.	53rd	679	66	369	27	5
1996	2 Ses.	53rd	772	67	433	40	8
1997	1 Ses.	54th	695	66	404	41	5
1998	2 Ses.	54th	708	73	428	36	10
1999	1 Ses.	55th	666	87	397	47	4
2000	2 Ses.	55th	737	82	487	48	3
2001	1 Ses.	56th	662	80	397	54	3
2002	2 Ses.	56th	605	72	371	40	2
2003	1 Ses.	57th	678	81	381	47	8
2004	2 Ses.	57th	617	75	389	44	5
2005	1 Ses.	58th	642	84	405	47	9
2006	2 Ses.	58th	735	100	459	71	0
2006	1 E.S.	58th	1	0	1	0	0
2007	1 Ses.	59th	581	69	369	49	6*
2008	2 Ses.	59th	633	58	410	32	3
2009	1 Ses.	60th	624	48	344	34	36
2010	2 Ses.	60th	549	69	359	40	0
2011	1 Ses.	61st	565	55	335	30	1
2012	2 Ses.	61st	552	71	342	38	0
2013	1 Ses.	62nd	545	76	357	53	2
2014	2 Ses.	62nd	542	66	357	43	0
2015	1 Ses.	63rd	523	72	346	48	4
2015	1 E.S.	63rd	1	0	1	0	0

Legislative Summary (continued)

* Includes veto(es) overridden by both chambers to become law.

Legislative Roster Territorial Council 1863 – 1889

Ainalia Caanaa	1065 1066	Januall E C	1000
Ainslie, George	1865, 1866	Jewell, E.S. Johnson, R.Z.	1888 1880
Allen, R.G. Anderson, V.S.	1868, 1870 1868	Johnson, E.P.	1880
Anderson, W.F.	1808	Jordon, E.A.	1886
Baker, W.T.	1876	Langford, W.G.	1876
Beatty, E.T.	1874, 1876	Larimer, Robert	1886
Beatty, James H.	1886	Lynch, W.	1870
Biggs, H.C.	1865	Manning, Geo. A.	1879
Bingham, J.W	1888	Martin, Henry	1874
Bohannon, E.	1865	Mattox, H.A.	1870, 1872
Boomer, A.J.	1868	Mayhew, Alexander E.	1886
Brearley, E.C.	1884	Mayhew, R.E.	1888
Brown, L.P.	1866, 1874	McNab, A.J.	1886
Budge, William	1876, 1880	McNally, John	1870, 1872, 1874
Call, C.C.	1870	McPherson, Chas.	1888
Callaway, A.E.	1865	Miller, Joseph	1863, 1864
Campbell, Fred	1888	Miller, R.T.	1866
Cannady, John M.	1874	Miller, R. Emmett	1872
Capps, Stanford	1863, 1864, 1872	Monroe, D.G.	1870
Carter, M.A.	1866	Moody, S.W.	1884
Clough, J.P.	1888	Morrison, L.C.	1880
Cobb, Chas	1880	Murray, James	1880
Coston, I.N.	1870, 1872, 1876	Negley, J.S.	1888
Cowen, I.B.	1880, 1882	Nelson, T.F.	1888
Crawford, Geo. N.	1884	Nordyke, B.J.	1870, 1872, 1879
Cruther, James I.	1886	Odle, James	1882
Cummings, John	1864	Parsons, Geo. M.	1879
Dilley, S.B.	1864, 1865, 1880	Paul, G.W.	1868
Dudley, C.C.	1868	Peck, Henry	1880, 1882
Dunwell, D.W.C.	1876	Perkins, W.Y.	1888
Edwards, A.J.	1863	Pettingill, George	1879, 1884
Ensign, F.E.	1868	Pierce, J.B.	1879
Fenn, S.S.	1864, 1865, 1866	Poage, S.C.	1884
Foote, R.E.	1874	Poe, J.W.	1880
Galloway, Thos. C.	1882, 1884	Porter, F.C.	1876
Goulder, W.A.	1874	Prickett, H.E.	1874
Hailey, John	1880	Regan, P.A.	1879, 1882
Hart, Jas. H.	1879, 1884	Rheem, Wm. C.	1863
Hawley, James H.	1874	Riggs, H.C.	1866
Hays, Gilmore	1870, 1872	Robb, R.H.	1886
Helfrich, E.C.	1886	Robie, A.H.	1874
Higbee, L.P.	1872, 1876	Robinson, C.E.	1882
High, J.N.	1879	Scaniker, S.P.	1865, 1866
Himrod, Chas.	1886	Shoup, Geo. L.	1879
Howard, S.P.C.	1868 – 1876	Sidebotham, R.A.	1876
Hudson, W.H.	1866	Smith, Ephraim	1863, 1864
Hughes, P.L.	1886	Smith, H.W.	1884, 1886
Ireland, J.N.	1888	Sparks, Thos.	1888
Isaman, S.G.	1884	Stalker, Alexander	1874
Jenkins, M.R.	1879	Stanford, Lyman	1863

Territorial Council (continued)

Stevenson, E.A.	1866, 1876	Waterbury, E.B.	1863, 1864
Street, H.C.	1865, 1866	Watson, Charles	1886
Stump, J.H.	1870, 1872	Webster, W.L.	1882
Taylor, J.M.	1868	Wiley, N.B.	1879
Taylor, J.S.	1868	Willmot, L.P.	1880
Taylor, William S.	1882	Wilson, Benj.	1872, 1884
Taylor, S.F.	1888	Witt, J.V.R.	1872, 1876, 1882
Travis, Joseph	1879, 1882	Wood, Chas. A.	1884
Tregaskis, R.	1876	Wood, R.L.	1884
Vance, W.M.	1868, 1870	Wright, J.B.	1872
Wall, E.A.	1882	Yantes, B.F.	1868, 1870

Territorial House of Representatives 1863 – 1889

Abbott, J.A.	1866	Campbell, Fred	1865 - 1882
Adams, Peter	1872	Carr, James	1865
Adams, David	1884	Carter, J.W.	1865
Adams, Geo. W.	1884	Catlin, Seth	1868
Agnew, J.D.	1865	Caton, H.T.	1866
Allen, H.	1865	Cave, Josiah	1874,1886
Allison, William	1879	Chaney, A.S.	1886,1888
Anderson, A.B.	1872	Chapin, George	1879
Anderson, V.S.	1874	Clark, Perry	1870
Apperson, James J.	1872	Clay, H.H.	1888
Bacon, L.	1863	Cleary, Philip	1870,1874,1876,1884
Baddock, J.H.	1874	Clemens, Wm.	1874
Badley, D.L.	1886, 1888	Clouch, J.P.	1886
Bailey, Hayden	1868	Cobb, Charles	1886
Baldwin, G.B.	1874, 1879, 1884	Cooper, William	1879
Barnes, D.P.	1865	Coston, I.N.	1882
Bassett, C.J.	1882	Cough, J.P.	1884
Beatty, E.T.	1865, 1868	Cox, J.C.	1886
Bell, F.W.	1866	Cozad, John	1866
Bell, G.W.	1868	Crafts, G.W.	1872
Bennett, Jas. A.	1872	Crawford, J.R.	1870
Biddy, Moses J.	1872	Crosson, B.	1865
Birdseye, J.W.	1879	Crow, W.H.B.	1888
Blakley, Alexander	1864,1865	Culp, Isaac	1874
Bodfish, C.P.	1863	Cummings, J.W.	1880
Bonner, J.J.	1879	Curtis, T.J.	1876
Brown, M.C.	1863	Davis, Nelson	1866
Brumback, J.	1880	Davis, Matt	1872
Bruner, J.A.	1888	Davis, C.K.	1876
Buckanan, A.	1882	Davis, R.H.	1888
Burke, John M.	1886	Day, C.M.	1888
Burkhart, H.Z.	1888	DeHaven, James	1886,1888
Burnett, E.G.	1886	Dean, A.	1872
Butler, W.H.	1879	Dempsey, Stephen	1876,1880
Cahalan, T.D.	1870	Dodge, O.A.	1882
Calloway, A.E.	1870,1872,1879,1880	Dudley, Joseph	1880
Calloway, Thomas H.	1868	Duval, John	1864
Campbell, R.P.	1863	Edwards, S.P.	1876
Campbell, Patrick	1868,1870	Elder, Thomas	1872

Territorial House of Representatives (continued)

remember mouse of representatives (continued)							
Elyea, W.A.	1886	Hughes, J.G.	1870				
Emery, Geo. W.	1888	Hull, C.M.	1884				
Englis, A.	1866	Humphrey, C.B.	1879				
Evans, D.L.	1882	Hunt, F.M.	1874				
Everett, P.	1870	Hunter, Geo. W.	1886				
Fay, Thomas	1868	Hussman, S.T.	1868				
Fenn, S.S.	1872	Jeffey, Thomas M.	1880				
Fenn, F.A.	1886	Jeffreys, S.M.	1872				
Flournoy, A.W.	1866	Jenkins, M.R.	1865				
Fouch, D.W.	1882,1884	Jones, David R.	1879,1880,1884				
Fox, J.C.	1884	Jordon, E.A.	1888				
Froman, F.K.	1876	Keithly, W.R.	1863				
Garrett, I.W.	1872,1880	Kelley, Meridith	1868				
Gee, R.W.	1886	Kelly, Milton	1863				
Gilmore, G.W.	1876	Kilborn, Marion	1888				
Gilson, J.J.	1880	King, William	1879,1884				
Girton, J.W.	1880	Knight, J.W.	1866				
Goodnough, S.	1868	Kurtz, M.A.	1888				
Goodrich, George	1886	Lamme, D.S.	1884				
Goodwin, M.H.	1884,1886	Langdon, S.J.	1880				
Gorton, G.W.	1888	Larimer, Robert	1882				
Goulder, W.A.	1864,1868	Larson, K.	1882				
Gray, Thomas	1876,1879	Latta, E.C.	1864				
Gray, A.S.	1880	Law, W.L.	1866				
Green, W.B.	1884	Leland, Alonzo	1863				
Griffin, J.F.	1876	Lewis, John S.	1886				
Groat, Wm.	1874	Linbeck, Lewis	1868				
Grunell, M.L.	1882	Luney, M.G.	1865,1874,1876,1884				
Guheen, J.J.	1886	Lyons, James	1888				
Hall, E.B.	1870	Marshall, R.W.	1870				
Hall, Harvey B.	1872	Martin, J.M.	1888				
Hammond, Ed	1876	Martindale, W.C.	1882,1884				
Harbour, J.M.	1882	Marx, V.	1868				
Hardin, M.G.	1879	Maxon, H.J.G.	1879				
Harley, W.S.	1868	McCaleb, Jessie	1876				
Harris, J.C.	1866	McCarty, J.H.	1874				
Hart, Thomas B.	1868	McDonald, A.	1866				
Hart, James H.	1876,1880	McGrew, D.M.	1868				
Hartley, H.K.	1876,1882	McIntosh, J.	1864				
Hartwell, T.A.	1886	McKern, W.F.	1884				
Harvey, R.S.	1886	McMahon, P.	1872				
Hasbrouch, Solomon	1864	McMillen, W.F.	1866				
Hatch, L.H.	1872	Meyer, A.L.	1879				
Hawley, J.H.	1870	Mickey, F.M.	1882				
Hays, Gilman	1870	Miller, L.C.	1863				
Haywood, James A.	1882	Mintzer, O.W.	1888				
Hedrick, J.M.	1880	Mitcham, J.I.	1888				
Hibbs, I.N.	1880	Mitchell, A.P.	1866				
High, J.N.	1876	Monroe, D.G.	1866				
Himrod, Chas.	1870	Mooney, D.B.	1868,1870				
Howard, W.H.	1872	Moore, E.M.	1808,1870				
Hoyt, M.L.	1886	Moore, Ed H.	1874				
Huffaker, A.T.	1880	Morgan, J.W.	1870				
11u11unc1, 11.1.	10/2	101gan, J. W.	10/0				

Territorial House of Representatives (continued)

	-		
Morse, Leonard D.	1876	Stalker, A.R.	1884
Mulkey, E.	1868	Sterling, E.C.	1864
Myer, John H.	1876	Stevenson, E.A.	1874
Nelson, C.T.	1874	Steward, C.W.	1874
Newsom, G.W.	1879	Taylor, J.S.	1866
Nichols, William	1879,1880	Thatcher, J.B.	1882
Norcross, W.T.	1876	Thayer, W.W.	1866
Nordyke, B.J.	1866	Thews, William B.	1886
Ohle, Henry	1866	Tiner, I.L.	1865
Onderdonk, James L.	1880	Tomer, G.W.	1872,1882
Orr, James A.	1863	Tompkins, J.J.	1870
Parkinson, W.H.	1864,1865,1866	Trauger, J.H.	1872
Parsons, G.M.	1872	True, E.B.	1880
Paul, G.W.	1866	Tufts, James	1863
Pearson, Wm. C.	1879,1882	Tuthill, F.C.	1874
Pefly, P.J.	1880	Tutt, P.A.	1876
Pierce, John B.	1864,1865,1870,1874	Usher, W.P.	1870
Points, F.	1876	Van Slyke, W.H.	1870
Pool, L.	1874	Varney, D.B.	1879
Porter, W.T.	1870	Waldrip, I.S.	1874
Quarles, J.P.	1884	Ward, John	1876
Quinn, P.S.	1868	Waring, Ira S.	1888
Reed, T.M.	1864	Warriner, B.L.	1876
Rett, W.H.	1874	Watson, J.K.	1884
Rich, Joseph C.	1879,1880	Weatherman, P.	1879
Richards, Geo. W.	1876	Webster, W.B.	1880
Riggs, H.C.	1864	Weiler, I.S.	1876
Ripson, J.A.	1865	West, John	1870
Robb, R.H.	1879,1882	Wheeler, H.H.	1870
Robbins, Orlando	1874	Wheeler, C.B.	1886
Rohrer, John S.	1886	Wheeler, Geo. P.	1888
Sampson, Geo. W.	1888	White, C.R.	1874
Sanburn, J. Rand	1888	White, J.W.	1874,1879
Sargent, I.C.	1888	Wickersham, J.H.	1870
Sayrs, C.D.	1865	Willey, N.B.	1872
Van Schaick, J.H.	1888	Williams, Jefferson	1870
Shaw, T.B.	1886	Williams, W.S.M.	1884
Sheperd, W.N.B.	1884	Wilmot, L.P.	1884
Shoemaker, F.M.	1868	Wilson, E.M.	1882
Short, J.M.	1872	Wilson, J.P.	1882
Shoup, Geo. L.	1874	Wood, John	1863
Shoup, J.C.	1882	Wood, R.L.	1876,1880
Sidebotham, R.A.	1874	Wooley, H.S.	1882
Silverwood, J.P.	1870	Worky, E.J.	1865
Simmondi, A.L.	1872	Wright, S.B.	1868
Simpson, Chas. J.	1884	Wright, Amos R.	1882,1884
Sissins, J.B.	1872	Yantis, B.J.	1870
Smith, Julian	1870	Yantis, W.B.	1870
Smythe, M.	1865	Yantis, R.T.	1879
Spencer, Robt.	1879	Yates, W.A.	1870
Stafford, George	1866	Zeigle, V.S.	1868
Stalker, Alexander	1879,1880	Ziegle, George	1864
crancer, r nexunaer	10/ /,1000	210810, 000180	1004

Members of the Idaho Legislature 1890 – 2016 SENATE

		1 1	
Abrahams, W. Dean	1973-1982	Barton, Edward M.	1913-1914
Adams, W. Lloyd	1919-1920	Bassett, Thomas E.	1897-1898
Adamson, D.E.	1935-1938	Bastian, Stan	2007-2008
Adamson, W.L.	1925-1926	Batt, Philip E.	1967-1970,
Aikele, Andreas	1935-1936,	_	1973-1978,1985-1988
	1945-1946,1953-1958	Baumann, Dave	2004-2006
Ainslie, Wm.	1899-1901	Baumhoff, Fred	1947-1950
Albertini, John	1951-1954	Bayer, Clifford R.	2012-2016
Albrethsen, Holger	1955-1960	Beal, J. Burns	1963-1968
Albrethsen, Martin	1923-1924	Bean, Woodrow W.	1965-1968
Alexander, Ray	1951-1952	Beck, Rod	1985-1990, 1995
Allen, Edward	1901-1904	Beers, Charles A.	1945-1946
Allen, Joe F.	1971-1972	Beitelspacher, Ronald J.	1980-1992
Ambrose, George L.	1941-1946	Bell, John J. "Jock"	1977-1980
Amestoy, Art M.	1959-1960	Benham, John	1909-1910
Amonson, A.C.	1923-1924	Bennett, Bash L.	1925-1926
Anderson, E.H.	1937-1938	Bennett, John T.	1897-1898
Anderson, Larrey	1985-1990	Benson, Betty	1991-1992
Andreason, John C.	1969-1970,	Bergeson, F.W. "Bill"	1957-1960
Alluleason, John C.	1995-2012	Beymer, A.F.	1931-1932
Andrus, Cecil D.	1961-1966,1969-1970	Bierbower, Vincent	1895-1896
Andrus, S. Reed	1949-1950	Bilyeu, C.E. "Chick"	1971-1994
Archibald, R.G.	1923-1924	Bilyeu, Diane	1969-1970, 2007-2012
Armstrong, E.P.	1919-1922	Bivens, David W.	1967-1974
Atherton, S.P.	1917-1918	Black, Michael S.	1977-1980
Atwood, J.P.	1937-1938	Blackbird, Gerald V.	1979
Auld, James M.	1981-1982	Blackbird, Mike	1986-1992
Ausich, Joseph L. "Joe'		Blackstock, Adam H.	1949-1958
Bagley, Frederick R.	1967-1970	Blair, Garrison G.	1931-1932
Bahr, John H.	1941-1954	Blake, J. Bruce	1935-1938
Bailey, Jeremiah W.	1899-1901	Blick, George L.	1959-1966
Bailey, Kent M.	2003-2004	Boatright, Clyde	1995-2002
Bailey, Robert G.	1941-1942	Bock, Les	2009-2014
Bair, R. Steven	2006-2016	Bolton, W.E.	1949-1952
Baird, E.D.	1939-1942	Booth, C.W.	1919-1920
Durit, E.D.	1903-1904,	Borden, C.F.	1913-1914
Baker, Charles F.	1917-1922,	Bottolfsen, C.A.	1959-1962
Buker, Ghuries I.	1925-1932,1935-1936	Boughton, E.V.	1921-1924
Baldridge, H.C.	1913-1914	Bowen, Arthur M.	1909-1910
Ballentine, James M.	1897-1898	Bowman, Earl W.	1909-1910
Ballantine, James W.	1897-1898,1901-1904	Boyce, Edward	
	1945-1950,		1895-1896
Bandelin, Glenn E.	1953-1954,1959-1960	Brackett, Bert	2006-2016
Bane, S.P.	1917-1918	Bradbury, W.A.	1917-1918
Barker, John M.	1967-1984	Bradshaw, Kenneth	1977-1982
	1933-1936,	Branch, Milton	1958
Barlow, Kimber C.	1939-1944,1953-1962	Branch, W. Ric	1995-2002
Barnum, Guy C.	1897-1898	Brandt, R. Skipper	2001-2006
Barrett, George G.	1925-1930	"Skip" Breinend Debert I	
Barron, Chas. C.	1931-1932	Brainard, Robert L.	1943-1944
Barron, Lloyd F.	1951-1952	Branstetter, H.C.	1890-1893
Darron, Eloya F.	1737-1700	Brassey, Vernon K.	1969-1978,1981-1982

Bray, Gail Etheridge	1983-1989	Cardiff, Leonard	1939-1940,1953-1960
Breier, Jr., C.J.	1943-1944	Carey, Michael	1899-1901
Bremer, George A.	1915-1916	Carlson, Herb	1983-1993
Brenn, Harry A.	1939-1940	Carson, Wm.	1947-1948
Brigham, John Warrer	1890-1893, 1899-1901,1903-1904	Carter, D.L.	1915-1916
	1899-1901,1903-1904	Carter, Ronald G.	1979-1980
Broadsword, Joyce M	2005-2012	Caseman, R.H.	1941-1942
Brocke, G.F.	1949-1950	Cathcart, E.O.	1945-1946
Brookman, E.A.	1935-1938	Caton, Elijah F.	1903-1904
Brooks, Karl B.	1987-1992	Chamberlain, Barbara	1993-1994
Brooks, Mary T.	1965-1970	Chapman, Gary	1983-1986
Brown, Baldwin F.	1939-1940,1945-1948	Chase, Cyril C. "Cy"	1961-1966,1971-1980
Brown, Carl E.	1923-1924,1937-	Chase, George	1947-1948
Drown, Garr E.	1940,1945-1948	Childers, Phil	1993-1994
Brown, Geo. L.	1959-1960	Choules, Albert	1935-1936
Brown, John G.	1893-1894	Christenson, Andrew	1919-1922,1925-1926
Brown, Robert S.	1895-1896	Christiansen, H.J. "Jim"	1987-1990
Brown, Warren H.	1969-1974	Church, Daniel W.	1899-1901
1969-1974	1909-1974	Clapp, Frank	1923-1924,1927-1930
Buckner-Webb, Cherie	2012-2016	Clark, Chase A.	1933-1936
Budge, Reed W.	1969-1986	Clark, Edward M.	1923-1924
Budge, William	1899-1901	Clark, Louis	1901-1902
Buller, Reginald F.	1907-1908	Clark, S.K.	1921-1922,1927-1934
Bunderson, Harold R.	1993-2006	Clark, Solon B.	1923-1924
"Hal"	1993-2000	Clark, T.E.	1949-1950
Bundy, Wm. H.	1915-1916	Clark, W.W.	1921-1922
Burgan, Fred L.	1893-1894	Clark, Wilford W.	1903-1904
Burge, Ray O.	1961-1964	Clemm, Lester V.	1979-1982
Burgher, Charles H.	1941-1946	Coates, George T.	1911-1912
Burgoyne, Grant	2014-2016	Cobbs, Lyle R.	1971-1978
Burkett, Michael	1989-1992,	Coe, John Knox	1937-1938
burkett, Michael	2003-2008	Coffin, J.C.	1923-1928
Burkey, C.R.	1921-1922	Coiner, Charles H.	2005-2010
Burns, J.K.	1951-1952	Collett, Harold	1965-1966
Burstedt, Seth	1949-1956	Collin, Charles	1947-1948,1951-1954
Burt, Carl R.	1959-1960	Compton, Richard	
Burtenshaw, Claude	1959-1960	"Dick"	2003-2006
Burtenshaw, Don M.	1997-2006	Conner, T. Dan	1933-1938
Burtenshaw, L.L.	1935-1938	Cook, Eldon W.	1949-1956,1961-1962
Buxton, O.J.	1947-1962	Cooke, Karen	1989
Bybee, Robert L.	1901-1902	Cooper, Fred M.	1953-1962
Cady, Dale	1947-1948	Corder, Tim Sr.	2005-2012
Calabretta, Martha	1985-1992,	Corey, I.N.	1925-1926
"Marti"	2003-2004	Coryell, George	1897-1898
Call, Bert	1949-1950,1957-1958	Costley, Wm. J.	1949-1954
Callahan, Donald A.	1923-1934	Coughanour, W.A.	1897-1898
Cameron, Dean L.	1990-2015	Cowles,, C.F.	1923-1924
Campbell, Arthur	1949-1950	Cox, Jr., J. Ray	1957-1962
Campbell,	1047 1059	Craig, Larry E.	1975-1980
Marguerite A.	1947-1952	Crapo, Michael D.	1984-1992
Campbell, Robert	1893-1894	Crawford, Harold J.	1965-1966
Campbell, Rollie L.	1961-1962	Crea, William J.	1941-1946
Cannon, O.E.	1939-1950	Crockett, Geo. E.	1925-1928
		,	-,, 20

Crookham, William	1971-1972	Dow, Robert E.	1935-1936
Crooks, E.A.	1923-1924	Drevlow, W.E.	1955-1958
Crow, Gordon	1995-2000	Driggs, Don C.	1917-1918
Crum, George E.	1903-1906	Dunklin, Betsy	1997-2002
Crutcher, William G.	1967-1972	Dunn, Lloyd C.	1965-1966
Crystal, Vearl C.	1977-1988	Dunning, Dow	1913-1914
Cummings, B.A.	1917-1918	Durst, Branden J.	2013-2014
Cunningham, John W.	1895-1896	Duvall, O.P.	1925-1926
Cunningham, M.F.	1933-1934	Eames, David G.	1917-1918,1923-1924
Curtis, George H.	1917-1918	Easton, Charles F.	1899-1901
Daniel, Vernon R.	1955-1960	Eckersell, A.B.	1937-1940
Daniels, J.E.	1919-1920	Eckert, Jacob L.	1903-1904,1911-1912
Daniels, Russell O.	1959-1966	Edgington, George	1913-1914
Danielson, Judi	1995-2001	Egbert, Richard A.	1963-1980
Darrah, Joseph S.	1905-1906	Eimers, G.W.	1953-1954
Darrington, Denton	1983-2012	Elliott, E.E.	1915-1916
Davis, A.W.	1939-1940,1943-1946	Elliott, Thos.	1917-1918
Davis, Bart M.	1998-2016	Ellsworth, James	1965-1976
Davis, Carl A.	1909-1910	Ellsworth, W. Fisher	1969-1972
Davis, David William	1913-1914	Erb, R.S.	1935-1940
Davis, Dennis	1989-1994	Eskelin, Dave	1973-1974
Davis, Elmer	1919-1920,1933-1934	Evans, Blaine F.	1957-1958
Davis, Nora L.	1957-1960	Evans, David L.	1903-1904,1923-1924
Davis, Ray J.	1951-1954	Evans, F.B.	1933-1934
Davis, Samuel T.	1897-1898	Evans, John V.	1953-1958,1967-1974
Davis, Thomas A.	1897-1898	Evans, Sr., L.L.	1917-1918,1931-1934
Day, Cassius M.	1895-1896	Fairchild, Roger	1980-1990
Day, George A.	1903-1908	Fairchild, Sherman D.	1913-1914
Day, Jerome J.	1909-1912,1915-1916	,	1919-1920,
DeLamar, J.R.	1890-1893	Faraday, Charles B.	1927-1928,1931-1932
DeVoe, Carl W.	1931-1934,1937-1940	Farthing, Glenn	1951-1952
Deal, Edson H.	1941-1950	Featherstone, A.H.	1921-1922
Dee, William J.	1961-1966	Field, J.R.	1939-1940
Defenbach, Bryon S.	1913-1914	Fields, George	1913-1914
Defenbach, Will S.	1967-1968	Finch, John A.	1890-1893
Deide, Darrel	1997-2002	Fisher, George H.	1911-1912
Dempsey, Stephen	1890-1893	Fisher, J.T.	1921-1922
Den Hartog, Lori	2014-2016	Fitz, G.G.	1915-1916
Denman, Alvin	1937-1938	Floan, Leonard K.	1943-1948
	1937,1939-1942,	Floyd, William L.	1981-1983
Derr, Alfred M.	1955-1958	Fogg, Frank E.	1899-1901
Derr, Hattie	1937-1938	Foreman, D.I.	1941-1944
Detweiler, W.H.	1951-1954	Forsgren, J. Clifford	1963-1966
Dewey, E.H.	1895-1896	Fox, Nelson D.	1901-1902
Disney, Frank T.	1921-1924	Frasure, Evan	1993-2002
Dissmore, W.A.	1929-1932	Frazier, Jas. H.	1995-2002
Dobler, Norma	1977-1986	Fredericksen, Don G.	1959-1966,1969-1972
Dolman, Peter R.	1903-1904	Freehafer, A.L.	1909-1912,1929-1934
Donahue, Dennie	1903-1904	Freeman, Frank	1909-1912,1929-1934 1953-1954
Donart, George	1933-1940,1943-1946	Friend, C.H.	1935-1934
Donart, James B.	1953-1940,1945-1940 1959-1962	Fulcher, Russell	2005-2014
Donesley, Brian N.	1939-1902	Fuller, Hiram G.	1915-1916
Donnelly, Simon P.	1897-1898,1901-1902	Furness, Rex L.	1915-1916
Donneny, onnon r.	1077-1070,1701-1702	1 0111030, INTA L.	1707-1792

Gannon, Tom	2003-2008	Hanson, Alma	1925-1932,1939-1940
Gaffney, Ernest F.	1953-1954,1957-1960	Hanson, H. Max	1955-1958
Gardner, David I.	1935-1936	Hanson, Ivan A.	1973-1974
Gardner, H.G.	1925-1928	Hanson, Jerry J.	1986-1988
Garry, Joseph R.	1967-1968	Hanson, Walter	1913-1914
Geaudreau, Guy L.	1951-1952	Harding, Ralph J.	1915-1918,1921-1922
Geddes, Robert L.	1995-2010	Hargrove, C.C.	1925-1926
Geddes, W. Stewart	1945-1948	Harn, Harry R.	1937-1944,1965-1966
Gibson, Wesley	1929-1936	Harris, Frank	1897-1898,1923-1924
Gilbert, Rachel S.	1985-1990	Harris, Frank W.	1939-1948
Gilchrist, Robert	1919-1922	Harris, Simon	1911-1912
Giles, Charles	1937-1938	Harrison, Benjamin F.	1933-1934
Gillette, Francis C.	1937-1938,1941-1946	Hart, Alfred A.	1919-1920,1933-1934
Glauner, Wm.	1935-1938	Hart, Jr., John W.	1905-1910,1913-1916
Glenn, Fred	1963-1966	Hartung, Mary	1990-1995
Glennon, L.E.	1925-1926	Hartvigsen, Lester A.	1975-1980
Goedde, John W	2001-2014	Hasbrouck, Herman J.	1909-1910
Goff, Abe	1941-1942	Hastings, Charles	1927-1928
Golden, George D.	1895-1896	Hastings, Fred W.	1905-1906
Gooding, Frank R.	1899-1901	Haun, Terry A.	1991-1994
Gooding, Fred W.	1901-1902,1911-1912	Hawkins, Stan	1991-2002
Goodnight, Jacob L.	1909-1910,1913-1914	Hayden, Norman	1937-1938
Goodwin, Frank E.	1951-1956	Hayes, E.K.	1915-1916
Gould, Gary H.	1981-1983	Hays, Charles M.	1899-1901
Graham, Guy	1923-1924	Heagle, Lawrence F.	1939-1948
Graham, James E.	1941-1950	Heath, Albert	1903-1904
Graham, W.E.	1915-1916		1937-1942,
Grant, Ernest M.	1915-1918	Heath, Thomas	1953-1958,1961-1962
Graves, Fred C.	1929-1932	Hechtner, Howard D.	1953-1962
Gray, John S.	1890-1893	Hedrick, Joseph G.	1913-1914
Grebe, George W.	1927-1932	Hegsted, Victor C.	1899-1902,1919-1922
Greene, R.T.	1947-1948	Heider, Lee	2010-2016
Greenwood, Chas. O.	1947-1948	Heinrich, Leland G.	2010-2010
Gunn, James		"Lee"	2007-2010
Gustafsen, Fred	1890-1893	Heiss, W.A.	1917-1920
Gustaisen, Fied Guthrie, Jim	1947-1948	Heitfeld, Henry	1895-1898
· · · · · · · · · · · · · · · · · · ·	2012-2016	Henderson, Ben W.	1933-1936,1943-1944
Haddock, D.E.	1947-1948	Henderson, J.W.	1925-1928
Hagan, Chris A.	1925-1930	Herndon, Steve	1923-1928
Hagedorn, Marv	2012-2016	Herrick, W.H.	
Haggerty, Geo.	1931-1932	Hersley, George	1947-1948 1945-1946
Haight, Charles C.	1945-1948	Hiatt, Walter F.	1945-1940
Haight, Hector C.	1909-1914	Hicks, Orla	
Hailey, O.E.	1919-1926	High, Richard S.	1949-1950
Halferty, R.B.	1925-1932		1967-1980
Hall, W. Scott	1939-1942	Hill, Brent	2000-2016
Hamilton, Clark	1949-1954	Hill, Geo. E.	1917-1918
Hammond, Jim	2007-2012	Hinkleman, Adolph	1939-1940
Hanrahan, James	1895-1896	Hinton, Walter J.	1925-1926,1935-1936
Hansen, Dennis S.	1987-1995	Hitt, Houston T.	1937-1938
Hansen, John D.	1987-1998	Hoff, Jr., Theodore	1953-1958
Hansen, N.W.	1937-1942	Hoggan, J. Reid	1959-1960
Hansen, Orval	1967-1968	Holden, J. Wesley	1931-1932
Hansen, Rodney A.	1955-1966	Holden, Wm. S.	1939-1940

Senare (continue)	u)		
Hooper, James	1899-1901	Jones, D.P.	1947-1952
Hoopes, George A.	1931-1934	Jones, Henry	1905-1906
Horfman, Frank F.	1943-1944	Jones, Louis D.	1901-1902
Hornibrook, Wm. H.	1911-1912	Jones, Seth D.	1921-1924
Horsch, Dwight W.	1985-1986	Jones, T.D.	1923-1924
Horsman, W. Sam	1931-1934	Jorgenson, Michael	2005-2010
Houlahan, Alexander	1901-1902	"Mike"	2003 2010
Houtz, K.D.	1915-1916	Jordan, Fred W.	1909-1910
Howard, Mack	1931-1934	Jordan, Maryanne	2015-2016
Howarth, Geo. W.	1921-1922	Judd, Claud R.	1975-1978
Howe, C. Fred	1927-1928	Judd, F.H.	1919-1920
Howe, Don	1965-1966	Just, James	1935-1938
Howe, J. Morris	1893-1894	Kaline, Axel	1915-1916
Howell, Glenn	1941-1942	Katseanes, George	1973-1974
Huffman, Claude	1923-1924	Kaufman, Sam	1967-1968
Hughes, J.H.	1917-1918	Keith, James R.	1921-1924
Hulbert, H.W.	1967-1968	Keith, John E.	1927-1934
Hull, John J.	1905-1906	Keithly, Tom J.	1955-1958
Humphreys, W.R.	1945-1946	Keller, Luis S.	1897-1898
Hunt, Frank W.	1893-1894	Kelley, A.D.	1937-1940
Hunt, George W.	1931-1932	Kelly, Kate	2005-2010
Hunt, James Frank	1909-1910,1913-1914	Kennedy, Fred	2003-2004
Hunt, Ralph S.	1921-1922	Keough, Shawn A.	1996-2016
Hunter, C.S.	1921-1922	Kerns, Abner G.	1909-1912
Hurlburt, H.M.	1925-1926	Kerrick, David E.	1991-1996
Hutton, Angus P.	1915-1916	Kerrick, J.E.	1919-1922
Hyde, Norris J.	1987-1990	Kidwell, Wayne L.	1969-1972
Ingalls, James L.	1949-1952	Kiebert, Kermit V.	1975-1987
Ingard, D.L.	1917-1918	Kiefer, Henry W.	1903-1904
Ingram, Cecil D.	1993-2004	King, O.W.	1921-1922
Ipsen, Grant R.	1993-2002	King-Barrutia, Robbi	1997-2002
Irwin, Carl D.	1945-1958	Kinghorn, Robert C.	1973-1977
Isaacson, J.M.	1925-1926,1929-1932	Kinkaid, John	1901-1902
Jackson, Roscoe N.	1917-1918	Kinsolving, C.J.	1917-1918
Jackson, William A.	1951-1952,1955-1958	Kirkpatrick, Ed. H.	1923-1926,1933-1934
Jacobs, E.E.	1907-1908	Klein, Edith Miller	1969-1982
James M., Ballentine	1897-1898	Knox, Walter	1925-1928
Jenny, J.F.	1935-1936	Korter, W.L.	1933-1934
Jensen, A.I.	1933-1934	Kress, Stan	1975-1976
Jensen, Denmark	1907-1908	LaValle, Victor	1925-1926
Jensen, J.Peter	1927-1928,1937-1938	Lacy, Ralph E.	1983-1990
Jensen, Marion "Pete"		Lacey, Roy	2012-2016
Jensen, Parley P.	1945-1946	Lafrenz, Frank H.	1935-1936,1939-1940
Jeppson, Royal M.	1927-1928	Lakey, Todd M.	2012-2016
Jewell, Edward S.	1890-1893	Lamb, John	1905-1906
Johnson, A.R.	1919-1922	Lamme, W.J.	1929-1930
Johnson, Adams G.	1913-1914	Langhorst, David	2005-2008
Johnson, Dan G.	2011-2016	Langrish, J.S.	1890-1893
Johnson, Hannibal F.	1893-1894	Lannen, Vernon T.	1979-1986
Johnson, James	1915-1916	Larsen, Allan F.	1991-1992
Johnson, P.W.	1913-1910	Larsen, C.W.	1937-1938
Johnson, Peter	1913-1914	Lau, Daniel J.	1923-1934,1937-1938
Johnston, W. Evert	1949-1952,1955-1960	Lee, Abby	2014-2016
Johnston, W. Event	1777-1752,1755-1700	Lee, moby	2017-2010

Schare (continued	1)		
Lee, Robert R.	1995-2002	McCloud, A.F.	1915-1916
Lee, Wm. A.	1919-1920	McClure, James A.	1961-1966
Lee, Worth S.	1911-1914	McCutcheon, O.E.	1907-1908
Leese, James A.	1977-1980	McDermott, Patricia L.	1991-1992
LeFavour, Nicole	2009-2012	McDevitt, John A.	1909-1910
Leisy, Williard	1943-1944	McDonald, James J.	1899-1901
Lenz, J.G.	1915-1916	McGee, John T.	2005-2012
Leslie, W.A.	1931-1932	McIntosh, Ewen	1907-1908
Lewis, Maris E.	1905-1906,	McKague, Shirley	2007-2012
Lewis, Maris E.	1917-1918,1923-1924	McKenzie, Curt	2002-2016
Line, Geo. A.	1925-1926	McKinney, John	1921-1922
Lippincott, J.A.	1899-1901	McKown, John	1919-1920
Little, Brad	2001-2008	McLaughlin, Marguerite	1983-2000
Little, David	1975-1986	McLeod, Donald	1959-1964
Litton, Ralph	1955-1958	McMillan, John	1907-1908
Lloyd, Mary Ellen	1991-1994	McMurray, John	1919-1930
Lodge, Patti Anne	2000-2016	McMurrin, James L.	1899-1901
Logue, Fred S.	1917-1918	McPherson, James	1893-1894
Loosli, Dimond	1935-1936	McPherson, Murd	1943-1944
Lough, Harold	1957-1968	McPherson, W.M.	1890-1893
Loveland, Don C.	1963-1968	McRoberts, B. Joyce	
Lowe, J.F.	1917-1920	McRoberts, Darrel S.	1989-1996
Lowe, S.T.	1917-1920	McWilliams, Ron	1985-1988 2003-2004
,		WICWIIIIailis, Roll	
Lowe, Sylvester T.	1915-1916	Meadows, Vard W.	1947-1950,
Lowry, L. Cotty	1949-1952		1953-1960,1965-1966
Luck, Charles W.	1913-1914	Means, M.A.	1923-1924
Luekenga, R.E.	1953-1954	Meek, Benjamin A.	1951-1952
MacDonald, James A.	1963-1964	Meffan, Geo. A.	1931-1932
Macbeth, Ravenel	1901-1902,1905-1916	Melcher, Glee	1941-1942
Mackin, Don	1987-1990	Mendenhall, Wm. H.	1915-1916
Madsen, Roger B.	1988-1990,	Merrill, Israel "Is"	1977-1983
	1993-1995	Metcalf, Frank	1933-1936
Malapeai, Edgar J	2003-2012	Middlemist, Edward S.	
Manley, Art	1967-1972,1975-1980	Miller, Josiah E.	1893-1894
Manning, Darrell V.	1971-1972	Miller, Neil J.	1971-1972
Manwill, F.L.	1941-1948	Miller, Tannis E.	1895-1896
Manz, Henry O.	1907-1908	Miller, W.A.	1951-1952
Marley, Bert W.	1981-1990	Miller, W.G.	1935-1936
Marley, Bert C.	2001-2006	Mills, Robert H.	1959-1960
Martin, Fred S.	2012-2016	Mitcham, J.I.	1893-1894
Mason, Ross	1919-1920	Mitchell, Mike P.	1971-1982
Mason, Tracy R.	1919-1920,	Mitchell, Perry W.	1911-1912,1917-1918,
	1937-1938,1941-1942	· · ·	1933-1936,1939-1948
May, Joseph E.	1925-1926,1935-1936	Mitchell, W.B.	1929-1930
May, R.C.	1939-1940	Mix, John P.	1969-1972
Mayhew, Alexander E.		Mix, Ulysses S.	1921-1922
Mays, Robert G.	1931-1934	Monroe, Finley	1929-1930
McAteer, Thomas F.	1967-1970	Monson, Ezra P.	1921-1922
McBride, Jack	1955-1956	Montgomery,	1915-1916
McBride, Robt. W.	1905-1906	Alexander B.	
McCabe, A.R.	1947-1948	Moody, Chas. S.	1901-1902
McCann, Dorothy	1977-1978	Moody, George	1955-1956
McClear, J.L.	1907-1908	Moore, Carl C.	1963-1966

benate (continued	u)		
Moore, Frank L.	1901-1902	Paddock, E.A.	1921-1922
Moore, John L.	1933-1934	Page, Alfred	1905-1906
Moore, William C.	1947-1948,1951-1954	Page, O.F.	1911-1912,1927-1928
Moore, William E. "Bill		Palmer, Lester C.	1955-1960
Morgan, J.I.	1953-1954	Parkins, Arlie L.	1959-1964
Morris, B.F.	1893-1894	Parkinson, George C.	1895-1896
Morris, Victor T.	1945-1946	Parry, Atwell J. "At"	1981-2000
Mortimer, Dean M.	2008-2016	Parsley, Merle D.	1967-1968
Moss, Frank C.	1893-1894	Patrick, Jim	2012-2016
Moss, Hyrum T.	1953-1956	Patterson, Elmo	1955-1956
Mulliner, Joseph S.	1899-1901	Pearce, Monty J.	2001-2014
Murdock, Leo D.	1951-1956	Pearson, B.A.	1919-1920
Murphy, Arthur P.	1957-1977	Peavey, John T.	1971-1976,1981-1994
Murphy, Jack M.	1953-1954,1957-1966	Pence, Arthur	1903-1904,1907-1908
Murray, Dave	1931-1932	Peters, Wm. A.	1935-1936
Myer, Charles A.	1895-1896	Pettibone, Nathaniel B.	1917-1920,1931-1934
Myers, Maurice M.	1927-1928	Philbrick, W.H.	1929-1930
Naegle, A.W.	1953-1962	Phillips, Clarence H.	1949-1952
Nally, Vincent A.	1961-1966	Pierce, James M.	1897-1898
Nash, I.H.	1919-1920	Pike, Walter F.	1923-1924,1927-1928
Neagle, A.W.	1957-1958	Pincock, John E.	1917-1918
Neale, Floyd W.	1939-1944	Platt, O.D.	1933-1934
-	1931-1932,	Poage, Frank I.	1927-1928
Neil, James H.	1935-1938,1943-1944	Pollard, O.W.	1923-1924
Neill, Robert	1893-1894	Poole, Charles W.	1911-1912
Nelson, Edwin	1925-1930	Poole, John T.	1943-1944,1961-1962
Nelson, Gus	1933-1934	Porter, E.W.	1919-1922
Nelson, Perry Albert	1941-1942	Potts, C.H.	1911-1912
Nelson, Ralph S.	1917-1920,1927-1932	Prather, Watt E.	1961-1964
Nelson, Thomas F.	1897-1898	Preston, Joe	1969-1970
Newcomb, Russell W.	1991-1992	Preston, Thomas	1909-1912
Newcomb, Walter	1925-1930	Price, J.D.	1943-1946
Newell, E.L.	1939-1940	Price, Joseph R.	1899-1901
Newell, Warren	1903-1904	Proctor, George R.	1915-1918
Newport, James B.	1933-1940	<i>,</i> C	1901-1902,1909-
Nichols, Walter C.	1943-1944,1947-1948	Pugmire, Edward M.	1912,1915-1916
Noble, Jack	2003-2005	Pugmire, George	1939-1942
Nock, Harry	1949-1952,1955-1964	Purcell, L.I.	1935-1938
Noggle, G.E.	1921-1922	Purtill, James A.	1901-1904
Noh, Laird	1981-2004	Rabdau, Joe	1933-1936
Nonini, Bob	2012-2016	Radford, George R.	1955-1956
Nugent, Charles H.	1905-1908	Rakozy, Bernie R.	1985-1986
Nuxoll, Sheryl L.		Randall, F.S.	1917-1918
"Sherry"	2010-2016	Ransom, Richard	1951-1954
Nye, John A.	1929-1930	Rasmussen, John A.	1959-1964
O'Neil, Bernard F.	1903-1904	Rasor, John W.	1953-1956
O'Neill, Thomas B.	1917-1918	Rath, Wm. E.	1937-1940
Olsen, Martha E.	1939-1940	Ray, D.C.	1937-1938
Orme, E. Dean	1947-1950	Reed, Bert A.	1925-1926
Orme, S.W.	1919-1922	Reed, Don	1923-1920
Osborne, F. Edward	1991-1992	Reed, J. Loe	1913-1914
Owen, E.A.	1941-1942	Reed, Mary Lou	1921-1924
Owens, R.T.	1919-1920	Reed, T.B.	1925-1934
0.10110, 10.1.	1/1/ 1/20	псси, т.р.	1725-1954

Schare (continued	1)		
Reents, Sue	1989-1996	Sandberg, J. Cecil	1961-1970
Rees, John E.	1895-1898	Sandy, John	1995-2002
Rehberg, F.H.	1921-1924	Saxvik, Robert	1971-1976
Reid, J.W.	1925-1926	Scanlin, Cynthia	1991-1992
Reilly, Terry	1983-1984	Schmidt, Dan J	2010-2016
Reineke, H.	1925-1926	Schouweiler, Austin	1943-1946
Reynolds, Fred O.	1927-1930,1933-1940	Schroeder, Gary J.	1994-2010
Rhodes, James M.	1941-1946	Schwendiman, Harvey	1951-1954,1963-1966
Rice, Jim	2010-2016	Schwiebert, Erwin	1951-1952
Rich, Ed. C.	1935-1942	Schwieder, A.W.	1943-1944
Rich, Joseph C.	1897-1898	Seaver, Joseph H.	1919-1922
Rich, Roscoe C.	1931-1932	Seeley, J.R.	1961-1966
Rich, William L.	1905-1908	Severson, Hyrum	1923-1924,1927-1928
Richards, A.A.	1907-1908	Shafer, W. Porter	1929-1934
Richardson, Melvin M.		Shawhan, Benj. P.	1909-1912
"Mel"	1993-2008	Shawver, Ellis	1955-1958
Richmond, R.R.	1925-1926	Shawver, Ralph E.	1945-1948
Ricks, Mark G.	1979-1994	Shepherd, Joseph R.	1913-1914,1917-1918
Ricks, Nathan	1915-1916	Shields, Jas. W.	1917-1918
Rigby, Lorenzo Y.	1927-1928,1935-1940	Shimp, Harry C.	1935-1936
Rigby, Ray W.	1965-1972	Shoup, James M.	1890-1893
Riggs, Jack	1997-2001	Shoup, Walter C.	1909-1910
Riggs, Sam D.	1933-1934	Shuldberg, Wm. A.	1931-1932
Rigney, J.D.	1923-1926	Siddoway, J.C.	1939-1940
Ringert, William F.		Siddoway, Jeff C.	2006-2016
"Bill"	1983-1988	Sims, Henry	1919-1920
Ririe, James E.	1945-1948	Sims, Howard	1937-1942,1955-1964
	1975-1988, 1995-	Sims, Kathy	2001-2002
Risch, James E.	2002	Sims, Ray	1941-1942
Roberts, T.J.	1949-1950	Sinclair, E.W.	1925-1930
Robertson, Alexan-		Slusser, K.P.	1951-1952
der S.	1895-1896	Smith, E.W. "Dick"	1951-1952
Robertson, John D.	1919-1920,1927-1932	Smith, Edward C.	1890-1893
Robins, C.A.	1939-1944	Smith, Garfield	1941-1942
Robinson, C.A.	1913-1914	Silliui, Gailleiu	1895-1896,
Robison, Kenneth L.	1979-1980	Smith, Gilbert F.	1899-1901,1903-1904
Rockwell, Irvin E.	1915-1918,1929-1930	Smith, John L.	1901-1902
Roden, William C.	1961-1968	Smith, Leander W.	1901-1902
Rogers, George B.	1890-1893	Smith, M.W.	1903-1900
Roholt, Chris	1947-1948	Smyser, C.A. "Skip"	1921-1922
Rounds, Ruel	1895-1896	Smyser, Melinda	
Rowe, Burton C.	1931-1932	Snodgrass, Sally E.	2009-2012
Rowett, Robert M.	1967-1970	Snook, Frederick E.	1991-1992 1937-1938
Rowton, Joshua G.	1/0/ 1//0	SHOOK, FIEUEIICK E.	1937-1930
,	1000-1010	Cuast Matrin	1040 1052
Rudd George	1909-1910 1941-1942	Snook, Melvin	1949-1952
Rudd, George Ruick, Norman M	1941-1942	Snow, Orval M.	1973-1976
Ruick, Norman M.	1941-1942 1893-1894	Snow, Orval M. Soelberg, E.J.	1973-1976 1947-1952
Ruick, Norman M. Russell, William A.	1941-1942 1893-1894 1905-1906	Snow, Orval M. Soelberg, E.J. Solberg, Nels L.	1973-1976 1947-1952 1967-1972
Ruick, Norman M.	1941-1942 1893-1894 1905-1906 1963-1966	Snow, Orval M. Soelberg, E.J. Solberg, Nels L. Sonner, W.I.	1973-1976 1947-1952 1967-1972 1921-1924
Ruick, Norman M. Russell, William A.	1941-1942 1893-1894 1905-1906 1963-1966 1935-1936,	Snow, Orval M. Soelberg, E.J. Solberg, Nels L. Sonner, W.I. Sorensen, Harry D.	1973-1976 1947-1952 1967-1972 1921-1924 1949-1952
Ruick, Norman M. Russell, William A. Ryan, Harold L. Ryan, Philip	1941-1942 1893-1894 1905-1906 1963-1966 1935-1936, 1939-1940,1945-1946	Snow, Orval M. Soelberg, E.J. Solberg, Nels L. Sonner, W.I. Sorensen, Harry D. Sorensen, Sheila	1973-1976 1947-1952 1967-1972 1921-1924 1949-1952 1993-2004
Ruick, Norman M. Russell, William A. Ryan, Harold L. Ryan, Philip Rydalch, Ann	1941-1942 1893-1894 1905-1906 1963-1966 1935-1936, 1939-1940,1945-1946 1983-1990	Snow, Orval M. Soelberg, E.J. Solberg, Nels L. Sonner, W.I. Sorensen, Harry D. Sorensen, Sheila Souza, Mary	1973-1976 1947-1952 1967-1972 1921-1924 1949-1952 1993-2004 2014-2016
Ruick, Norman M. Russell, William A. Ryan, Harold L. Ryan, Philip	1941-1942 1893-1894 1905-1906 1963-1966 1935-1936, 1939-1940,1945-1946 1983-1990	Snow, Orval M. Soelberg, E.J. Solberg, Nels L. Sonner, W.I. Sorensen, Harry D. Sorensen, Sheila	1973-1976 1947-1952 1967-1972 1921-1924 1949-1952 1993-2004

benute (continued	1)		
St. Clair, Clency	1911-1912	Tominaga, Lynn S.	1985-1991
St. Clair, John	1919-1920	Toryanski, Mitch	2011-2012
Stacey, Morris	1933-1934	Transtrum, Ola	1923-1932
Stacy, James N.	1899-1901	Transtrum, Whitney J.	1963-1964
Staker, E. Lee	1985-1992	Treiber, William	1927-1930
Stanger, A.E.	1923-1924	Trounson, Wes	1983-1984
Starr, Clyde	1947-1954	Truitt, Warren	1907-1908
Steele, James E.	1905-1906,1915-1916	Tucker, Tim	1989-1996
Steen, John E.	1895-1896	Turner, C.E.	1919-1920
Steen, J. Wilson	1953-1954,1971-1982	Turner, Frederick H.	1897-1898
Steenson, Nellie Cline	1945-1950,1955-1962	Turner, John W.	1897-1898
Stegner, Joe	1999-2012	Turner, Theo	1901-1902
Stennett, Michelle	2010-2016	Twiggs, Jerry T.	1985-2000
Stennett, W. Clinton	1995-2010	Twilegar, Ron J.	1977-1982
Stephens, Jos. C.	1901-1902	Tyler, J.W.	1919-1920
Stevenson, Andrew B.	1903-1904	Underwood, John L.	1890-1894
Stevenson, Robert H.	1917-1918	Urdohl, Alexander	1897-1898
Stewart, George H.	1893-1894	Vaillancourt, L.J.	1923-1924
Stocks, John	1989-1989	Van Engelen, Dean	1977-1982
Stoicheff, James F.	1969-1974	Van Hoesen, D.W.	1921-1922
Storey, Ray F.	1955-1956	Van Hoesen, E.G.	1925-1934
Stratton, Owen T.	1931-1936	Van Irons, William	1907-1908
Summers, H. Dean	1967-1976	Van Sicklin, Edward A.	
Sutcliffe, Ray L.	1921-1928	VanWinkle, Roy	1931-1932
Sutphen, D.H.	1923-1924	VanHoesen, D.W.	1923-1924
Sverdsten, Terry	1981-1988	Vance, George	1988-1992
Swanstrum, W.P.	1929-1934	Verner, Reese E.	1979-1980
Sweeley, Marlin J.	1909-1910	Vick, Steve	2010-2016
Sweeney, Bruce L.	1983-1998	Vincent, J.F.	1929-1930
Sweet, Edward S.	1915-1916	Von Harten, Rust	1909-1910
Sweet, Gerry	2003-2006	Waldrip, Elmer	1909-1910
Sweet, Hiram	1913-1914	Walker, John W.	1907-1908
Swenson, Leon H.		Walker, W.S.	
	1969-1982	Walker, W.S. Wall, Harry	1917-1920
Swisher, Perry Tacke, E.H. "Jack"	1963-1966 1973-1976	Wallington, Hal L.	1945-1950
			1961-1964
Talboy, W.E.	1941-1942	Walters, L.R.	1907-1908
Tallman, A.V.	1925-1926	Ward-Engelking, Janie	
Tanner, G.L.	1943-1944	Ward, Ray O.	1953-1954
Tapper, W.J.	1935-1940	Ward, Willis R.	1967-1968
Tate, David G.	1951-1952	Warren, George W.	1957-1960
Taylor, Fred M.	1943-1950	Watkins, Dane	1971-1986
Taylor, Herman H.	1905-1906	Watt, William D.	1895-1896
Thatcher, J. Kenneth	1951-1958	Watts, James G.	1893-1894,1899-1901
Thayn, Steven P.	2012-2016	Wayman, W.M.	1905-1906
Thomas, L.R.	1915-1918,1921-1924	Webster, Bill	1965-1966,1969-1970
Thompson, John B.	1943-1948	Webster, James W.	1929-1930
Thompson, W.W.	1921-1922	Wedgewood, George W.	
Thorne, J.L. "Jerry"	1985-2002	Weiler, I.S.	1890-1893
Thornton, W.C.	1949-1950	Welker, Herman	1949-1950
Thorpe, S.L.	1941-1944	Wellard, Jerry	1983-1984
Thrailkill, Louis W.	1919-1920	Wells, J.M.	1890-1893
Tibbitts, Wayne E.	1963-1966	Werk, Elliott	2003-2015
Tippits, John H.	2010-2016	Wetherell, R. Claire	1983-1984, 1987-1996

Wetherell, Robert M. "Bob"	1951-1952,1955-1964	Winder, Chuck Wing, Wm.	2008-2016 1890-1893
Wheeler, Ralph "Moon		Wisner, George	1939-1940
Wherry, J. Ben	1951-1954	Witty, Wm. H.	1919-1922
Whitaker, Will F.	1909-1910	Wolfe, W.H.	1943-1944
Whitcomb, Enoch W.	1911-1912,1915-1922	Wood, Thomas E.	1923-1926
White, Alfred L.	1971-1974	Wood, Jr., Jack A.	1963-1966
White, Gilbert J.	1929-1930	Woodward, Frank E.	1929-1930,1933-1936
White, Greene	1890-1894	Worthman, Harry S.	1901-1902
White, Raymond L.	1953-1956	Wright, Earl S.	1945-1958
White, W.W.	1943-1946	Wright, Frank S.	1899-1901
Whitewell, William C.	1907-1908	Wright, Lee A.	1937-1938
Whitlow, W.W.	1945-1946	Wunderlick, A.C.	1927-1928
Whitman, E.D.	1921-1922	Wurtz, C.J.	1923-1924
Whitten, R.E.	1921-1930,1935-1938	Yarbrough, Walter H.	1965-1986
Whitwell, William C.	1901-1904	Yates, John E.	1911-1912
Whitworth, Herbert K.	1963-1968	Yeaman, M.B	1919-1922,1925-1930
Whitworth,Lin	1995-2001	Yensen, J.E.	1961-1966
Wiley, H.K.	1929-1932	Yost, Harry L.	1933-1936
Williams, D.I.	1949-1950	Yost, James A.	1973-1976
Williams, Frank M.	1943-1946	Yost, John F.	1903-1904
Williams, J. Marsden	1967-1984	Young, Cy	1959-1962
Williams, Joseph E.	1939-1950	Young, Grant L.	1959-1960
Williams, J. Stanley	2003-2006	Young, Jack	1943-1944
Williams, W.R.	1911-1912	Young, James D.	1897-1898
Williams, Walter W.	1933-1936,1941-1942	Young, James H.	1941-1948
Wilson, R.B.	1935-1938	Young, R.H. "Bill"	1957-1968
Wilson, Robert L.	1941-1942	Zuck, O.G.	1915-1916
Wilson, W.J.	1943-1944		

HOUSE OF REPRESENTATIVES

Abbott, Asa S.	1907-1908	Alford, Albert H.	1897-1898
Abbott, James	1975-1976	Allan, Sr., John F.	1897-1898
Abercrombie, K.L.	1923-1924	Allan-Hodge,	1985-1990
Adam, F.S.	1927-1928	Elizabeth "Liz"	1903-1990
Adams, Louis R.	1909-1910,1913-1914	Allard, William	1915-1916,1919-1920
Adams, Richard L.	1980-1992	Allen, Andrew A.	1901-1902
Adams, W. Edward	1899-1902	Allen, Ernest	1955-1972
Adamson, William L.	1917-1920	Allen, George B.	1919-1920
Adkison, J. Loyal	1905-1906	Allen, H.C.	1947-1950
Adkison, John R.	1909-1910	Allen, Howard E.	1923-1926
Agee, Harold	1965-1970	Allen, Kenneth	1939-1940
Agenbroad, James	1941-1942	Allen, Orien V.	1905-1906
Agidius, Lucinda L.	2012 2014	Alley, Wm.	1901-1902
"Cindy"	2013-2014	Allington, John F.	1893-1894
Ahrens, Pamela I.	1081 1005	Allison, William	1893-1894
Bengson	1981-1995	Allred, B. Harvey	1917-1918
Ainey, D.W.	1905-1906	Allred, Edgar M.	1911-1912
Aikele, Janet	2001-2002	Alltus, Jeff	1995-2000
Albrethsen, Adolph	1933-1938	Alvord, Adelbert A.	1909-1910
Albrethsen, Martin	1915-1918	Andersen, Allen	2003-2004
Alexander, John A.	1991-1998	Andersen, James H.	1931-1932
		,	

-	continue		
Andersen, Rudy A.	1967-1976	Ballentine, James M.	1890-1893
Anderson, Alfred	1921-1922	Bangs, Henry H.	1893-1894,1901-1902
Anderson, Alfred S.	1917-1926	Bangs, Henry M.	1909-1910
Anderson, Andrew S.	1901-1902	Barbee, J.H.	1923-1924
Anderson, Axel B.	1915-1918	Barber, Sidman I.	1931-1932
Anderson, Charles E.	1923-1924	Barbieri, Vito	2010-2016
Anderson, Christian	1907-1908,1923-1930	Barker, Norman	1917-1918
Anderson, Eric	2005-2014	Barlogi, James	1957-1958
Anderson, Ernest	1915-1918	Barlow, Rampton	1965-1966
Anderson, Eugene H.	1929-1930	Barlow, W. Rusty	1977-1982
	1943-1944,1947-1948	Barnes, Lee	1989-1992
Anderson, Jesse	1939-1940	Barraclough, Jack T.	1993-2006
Anderson, Joseph	1927-1932	Barrett, George G.	1949-1954
Anderson, Leonard W	1935-1936,1939-1942	Barrett, John S.	1893-1894
Anderson, Lyle	1947-1948	Barrett, Lenore Hardy	1993-2014
Anderson, Neil A.	2012-2016	Barron, Charles L.	1973-1974
Anderson, Ole A.	1903-1904,1907-1908	Barron, Lloyd F.	1939-1942,1945-1946
Anderson, Randall L.	1939-1946	Barry, Geo. W.	1907-1908,1917-1918
Anderson, Rufus J.	1905-1906,1909-1910	Barry, Harry W.	1933-1936
Anderson, Swan A.	1893-1894	Bastian, Stan	2005-2006
Anderst, Robert	2012-2016	Bateman, Linden B.	1977-1986,2010-2016
Andreason, Roy C.	1945-1948	Bates, Mark A.	1899-1901
Andrews, DeForest H.	1897-1898	Bates, Ross W.	1917-1918
Andrus, Cowles	1927-1930	Batt, Gayle L.	2011-2016
Andrus, Ken	2004-2016	Batt, Phil	1965-1966
Andrus, R. Howard	1949-1950,1963-1964	Batt, Jr., John W.	1963-1964
Andrus, S. Reed	1935-1938,1941-1944	Bauer, Gary	2003-2004
Annest, James	1953-1956	Bauer, Gus E.	1945-1946
Antone, Steve	1969-1992	Baumann, Dave	1995-1996
Appel, W.H.	1925-1928	Baumgartner, John	1927-1928
Arbuckle, Charles H.	1899-1901	Baxter, J.L.	1925-1928
Armstrong, Henry	1890-1893	Baxter, John L.	1895-1896
Arnzen, Dennis F.	1969-1972	Bayer, Clifford R.	2002 2012
Arstein, Oscar	1967-1968	"Cliff"	2002-2012
Arthur, Edw. B.	1911-1912	Bayer, Dieter W.	1985-1986
Ashley, Jr., William	1903-1906	Beal, J. Burns	1955-1958
Atkins, Frank L.	1937-1938	Beamer, D.L.	1923-1924
Atkins, Thomas J.	1925-1926	Bean, Harry R.	1937-1940
Aulbach, Adam	1905-1906	Bean, Woodrow	1050 1062
Averill, W.S.	1949-1950	"Woody"	1959-1962
Averitt, Philetus	1899-1901	Beardmore, Lucy	1923-1924
Avery, Harry	1905-1906	Beary, William H.	1897-1898
Bagley, Fred	1965-1966	Beasley, A.H.	1925-1926
Bailey, R.H.	1921-1922	Beaudette, Edward	1899-1901
Bailey, Robert G.	1935-1940	Beaudoin, Monica	1989-1993
Baillie, Daniel	1917-1918	Beck, Ward L.	1941-1942
Baird, W.G.	1919-1920	Bedke, Scott C.	2000-2016
Baldridge, H.C.	1911-1912	Bedwell, J.B.	1923-1924
Baldridge, M. Claire	1939-1940	Beers, Charles A.	1943-1944
Baldwin, L.W.	1937-1938	Beitelspacher, Ronald J.	1979-1980
Bales, J.F.	1915-1916	Belcher, Norman	1905-1906
Ballantine, James W.	1893-1894	Belknap, H.P.	1939-1940
Ballantyne, Sam'l	1907-1908	Bell, James K.	1911-1912
		Bell, Maxine T.	1988-2016

mouse of hepre	continues	u)	
Bell, Olney D.	1905-1906	Bradley, Lawson G.	1907-1908
Bell, Tom	1943-1952	Brainard, Robert L.	1923-1932
Bennett, John T.	1895-1896	Brandt, John W.	1923-1928
Bennett, T.E.	1917-1920	Branson, Dale R.	1972-1976
Bennion, Wilford	1905-1908	Brassey, Barton A.	1957-1960
Benson, Alvin B.	1959-1966	Brassey, Vernon K.	1961-1964
Benson, John D.	1893-1894	Brauer, Gus E.	1947-1948
Berain, Jesse S.	1993-1995	Braun, Carl P.	1975-1990
Bergeson, Bonnie	1972	Brauner, William J.	1065 1066 1060 1070
Bernard, Myrtle	1931-1932	"Bill"	1965-1966,1969-1970
Berry, Frank C.	1911-1912	Brennan, Don	1971-1972
Beyeler, Merrill	2014-2016	Brennan, J. Tim	1957-1958
Bieter, J. Patrick	1997-1999	Brennan, John R.	1901-1902
Bieter, David	1999-2004	Brewer, Glen	1949-1952
Bilbao, Carlos	2005-2012	Briggs, J.B.	1890-1893
Bishop, Russell	1973-1974	Brimhall, Preston B.	1983-1988
Bistline, Beverly B.	1975-1976	Brimm, Joseph A.	1897-1898
Bistline, F.M.	1937-1942,1945-1946	Brocke, Sr., George F.	1959-1972
Bixby, G.L.	1899-1901	Brocksome, Brent	1985-1990
Bivens, Dave	1993-1998	Brooks, E.R.	1925-1926
Black, Max C.	1993-2012	Brooks, John H.	1975-1984
Black, Pete	1983-1996	Brooks, Seneber S.	1907-1908
Black, Ronald L.	1987-1998		1909-1910,1929-1930
Black, Roy L.	1911-1912	Brown, Charles G.	1929-1930
Black, William A.	1897-1898,1903-1904	Brown, Charles M.	1895-1896
Blaser, Ernest	1949-1950	Brown, DeWitt E.	1903-1904
Blick, George L.	1951-1956	Brown, G.M.	1961-1968
Block, Sharon	2001-2012	Brown, H.E.	1941-1942
Bock. Les	2007-2008	Brown, L. Ed	1985-1990
Boe, Donna	1997-2010	Brown, Lorenzo D.	1897-1898
Boellwood, O.J.	1943-1944	Brown, Wm. R.	1913-1914
Bogard, William J.	1893-1894	Browning, Curtis	1919-1920
Bohman, Ole	1915-1918	Bruce, Walter S.	1923-1924
Bolz, Darrell	2001-2014	Bruneel, Frank C.	1995-2002
Bonin, Anthony	1947-1948	Brunt, A.W.	1941-1944
Bonnell, A.L.	1919-1920	Brunzell, Sr., J.M.	1903-1904
Boomer, H.R.	1921-1924	Bryan, Daniel W.	1897-1898
Booth, C.E.	1913-1914	Buckner-Webb, Cherie	
Bottolfsen, C.A.	1921-1924,1929-1932	Budge, Hamer H.	1939-1942,1949-1950
Bourne, John T.	1919-1922	Budge, Keith	1947-1950
Bower, Vernon V.	1911-1912	Buehler, E.R.	1955-1956
Bowers, Curtis	2007-2008	Buhler, Harold	1943-1946
Bowerman, Guy	1913-1914	Bunting, Peggy	1973-1984
Boyd, Tom	1977-1992	Burgoyne, Grant	2008-2014
Boyle, John P.	1923-1926	Burke, William	1903-1904
Boyle, Judy	2008-2016	Burleigh, A.W.	1921-1922
Boyle, Neil F.	1931-1936	Burns, J. Keith	1943-1944
Brackett, Bert	2005-2008	Burns, Wm. H.	1933-1934
Brackett, Noy E.	1975-1986	Burrell, David	1911-1912
Bradbury, Fred H.	1975-1988		1955-1958,1961-1962,
Bradford, B.P.	1935-1938	Burt, Carl R.	1955-1958,1901-1902, 1965-1966
Bradford, Larry	2001-2008	Burt, Cyril O.	1985-1990
Bradley, Henry C.	1911-1914	Burtenshaw, Claude J.	1953-1954
brauley, nellity G.	1711-1714	Burtenshaw, Van	2014-2016
		Burtensnaw, van	2017-2010

mouse of hepre	Schuter (continue		
Bush, D.D.	1905-1906	Christiansen, Jim	1993-1996
Bush, Eugene L.	1965-1968	Christensen, Moses	1941-1944
Busmann, Charles L.	1939-1948	Christenson, F.L.	1935-1936
Butler, F.G.	1931-1932	Church, H. Floyd	1913-1914
Butler, Leo A.	1973-1974	Clagett, Thomas	1897-1898
Caldwell, Rufus A.	1890-1894	Clagstone, Paul	1909-1910
Call, C.J.	1923-1924	Claiborn, Sr., Jack D.	1961-1972
Callahan, Donald	1921-1922	Clampbell, Clara L.	1899-1901
Callaway, Mary	1933-1936	Clark, A.J.	1923-1924
Callen, Jerry	1985-1988	Clark, Charles S.	1947-1948
Callister, David	1997-2002	Clark, Chase A.	1913-1916
Cameron, J.F.	1890-1893	Clark, Columbus	1913-1914
Cammack, Wilbert	1965-1972	Clark, James W.	1997-2010
Camp, Jas G.	1901-1902	Clark, J.M.	1915-1916
Campbell, John L.	1997-2004	Clark, Nathan H.	1907-1908
Campbell, O.H.	1921-1926	Clark, S.K.	1915-1916
Campbell, Stewart	1913-1914	Clark, Sam	1987-1988
Canfield, Homer	1919-1920	Clark, W.W.	1927-1928
Cannon, Joseph S.	2003-2006	Clark, Wilford W.	1895-1896
Cannon, Oscar E.	1915-1918,1921-1922	Clawson, Calvin C.	1897-1898
Capp, Luther M.	1897-1898	Clay, Herbert H.	1893-1894
Carey, Jack W.	1965-1966	Clements, Maurice L.	1973-1976
Carl, Fred	1939-1940	Clemm, Lester V.	1974-1978
Carlson, Johnny	1959-1960,1963-1964	Clevenger, Walter	1893-1894
Carpenter, N.B.	1919-1922	Clouchek, Emma	1931-1932
Carr, Walter H.	1967-1972	Clow, Lance	2012-2016
Carratt, H.B.	1915-1916	Coats, George T.	1909-1910
Carter, William C.	1897-1898	Cobbley, George T.	1927-1930
Cartmell, Palmer G.	1893-1894	Cobbs, Lyle R.	1965-1970
Case, Sherman	1913-1914	Coiner, Charles W.	1945-1958
Casey, H.M.	1890-1893	Coker, Tracy	1935-1938
Cassell, John U.	1907-1908	Coleman, Marion	1953-1954
Cavanagh, Dan J.	1935-1938	Collins, Charles S.	1917-1918
Cavanah, Charles C.	1907-1908	Collins, Gary E	2000-2016
Ceaser, Charles G.	1911-1912	Combs, A.T.	1933-1934
Cellan, Merle	1978	Commons, Elvin G.	1951-1952
Cenarrusa, Pete T.	1951-1967	"Sonny" Conont, Edward	1000 1001
Chadband, J.F. "Chad'		Conant, Edward	1899-1901
Chalderdon, Marge	2005-2012	Condie, Angus	1969-1976
Chalfant, Frank E. Chamberlain, Barbara K	1927-1928,1951-1952 . 1991-1992	Congdon, J.P. Conlin, T.J.	1923-1924 1933-1934
,		,	1933-1934
Chandler, J.T.	1943-1944	Conner, Albert H. Conover, J.B.	1907-1908,1913-1910 1919-1920
Chandler, Wm. M.	1913-1914,1931-1932		
Chaney, Greg	2014-2016	Cook, Charles F. Copple, E. Don	1953-1956
Chapman, A.B.	1925-1926 1997-2002	Cornforth, Leonard	1969-1974
Chase, Roger Chatburn, J. Vard	1997-2002	Cosho, Maude L.	1959-1960 1931-1934,1937-1938
Chatburn, J. vard Chavez. Liz		Cossitt, H.H.	
	2007-2010	Coughlin, C.T.	1925-1926
Cheatham, Don Cheirrett, Clair	2014-2016 2000	Coulter, Robert W.	1915-1916 1923-1934
Chew, Susan B.	2000	Cowden, Ralph A.	1923-1934 1893-1896
Chew, Susan B. Childers, Phil		Cowles, C.F.	
Christensen, Alfred	1985-1992	Cowles, C.F. Cox, A. Ira	1917-1920 1945-1946
Gillistensen, Allied	1905-1906	сол, л. IId	1940-1940

Cox, Harrison 1941-1942 Dewey, Linda 1983-1985 Cozier, Robert V. 1895-1896 Dickenson, A.S. 1913-1914 Crane, A.A. 1893-1896 Dilckenson, A.S. 1913-1914 Crane, Ron 1983-1998 Dill, C.W. Jr. 1933-1940 Crane, Ron 1983-19940 Dilk. C.W. Jr. 1933-1940 Crane, Ron 1985-1962 Dilnison, Walter 1944-1954 Crawford, Harold J. 1965-1962 Doane, David 1951-1955 Crookham, Jr., 1955-1962 Donaldson, Chas. R. 1973-1976 Crowken, C.E. 1925-1962 Donaldson, Chas. R. 1939-1900 Crowler, C.E. 1929-1200 Dordittle, Robert L. 1949-1962 Crowker, C.E. 1991-2004 Dredge, Wilford J. 1955-1966 Cuddy, Charles D. 1991-2004 Dredge, Wilford J. 1971-1918 Cuddy, Charles D. 1991-2004 Dredge, Wilford J. 1971-1918 Cuddy, Charles D. 1991-1902 Druchan, Freeman B. 1989-1992 Cuddy, Charles D. 1993-19940 Durcan, F	incluse of mopro			
Crane, A.A. 1993-1896 Dickenson, A.S. 1913-1914 Crane, Rent J. 2006-2016 Dilaush, Chas., 1899-1901,1903-1904 Crane, Ron 1983-1998 Dill, C.W. Jr 1939-1914 Crapo, Terry L. 1967-1972 Dinnison, Walter 1947-1914 Crapo, Terry L. 1967-1972 Dinnison, Walter 1947-1914 Crookham, Jr., 1965-1970 Dobler, Norma 1973-1976 Crowkham, Jr., 1955-1962 Donaldson, Chas. R. 1955-1956 George L. 1985-1962 Donaldson, Chas. R. 1995-1996 Crowkey, C.E. 1929-1930 Dorr, Torm 1995-1996 Croudey, C.E. 1929-1901 Drekde, Wilford J. 1935-1966 Cuddy, Charles D. 1991-1912 Drekde, Wilford J. 1955-1962 Cuddy, Charles D. 1991-1904 Drekde, Wilford J. 1955-1966 Cuddy, Charles D. 1991-1904 Drekde, Wilford J. 1959-1960 Curkishank, Fred 1907-1904 Drekde, Wilford J. 1959-1960 Curumerford, Patrick 1907-1904 D	,	1941-1942		
Crane, Brent J. 2006-2016 Dilatush, Chas., 1899-1901,1903-1904 Cranston, J.C. 1947-1948 Dill, C.W. Jr. 1939-1940 Cranston, J.C. 1947-1948 Dills, N.S. 1915-1916 Crawford, Harold J. 1965-1972 Dinnison, Walter 1949-1954 Crawford, Harold J. 1965-1970 Dobler, Norma 1973-1976 Crookham, William 1969-1970 Dobler, Norma 1973-1976 Crookham, Jr., 1955-1956 Donaldson, Chas. R. 1955-1956 Grow, Benj, S. 1911-1912 Donohue, Emmett 1939-1960 Crowley, C.E. 1929-1930 Dorr, Tom 1995-1960 Crozier, Vivian 1985-1986 Douglas, Bonnie 2003-2004 Cuddy, Charles D. 1991-2004 Dreke, Emma 1919-1920 Cudris, George H. 1933-1938 Drisckl, D.W. 1947-1948, 1951-1954 Curningham, Arch 1907-1908 Drisckl, D.W. 1901-1902 Cushman, Thomas R 1983 1984 1981-1954 Curvi, L., Edward V. 1937-1940 Durcan, Freem	,			
Crane, Ron 1983-1998 Dill, C.W. Jr. 1933-1940 Cranston, J.C. 1947-1948 Dils, N.S. 1915-1916 Crapo, Terry L. 1967-1972 Dinnison, Walter 1949-1954 Cronin, Brian 2009-2012 Doane, David 1951-1954 Crookham, Jr., 1955-1962 Donaldson, Samuel J. 1905-1906 Crow, Benj, S. 1911-1912 Donoluce, Emmett 1939-1940 Crowk, Oblores J. 1983-2006 Doolittle, Robert L. 1949-1962 Crowk, C.E. 1929-1930 Dorr, Torn 1995-1996 Cuddy, Charles D. 1991-2004 Dredge, Wilford J. 1959-1960 Cummerford, Patrick 1909-1910 Drevlow, W.E. 1947-1948, 1951-1954 Cunningham, Arch 1907-1908 Driscoll, Dean 1917-1918 Curtis, George H. 1933-1938 Driscoll, Dean 1963-1960 Custmam, Thomas R. 1983 Dredge, Wilford J. 1989-1990 Dyrden, John Q. 1898-1990 Duncan, Freeman B. 1989-1992 Daggett, George W. 1996-1962 Durah	,	1893-1896		
Cranston, J.C. 1947-1948 Dik, N.S. 1915-1916 Crapor, Terry L. 1967-1972 Dinnison, Walter 1949-1954 Crawford, Harold J. 1963-1964 Dixon, Sage 2014-2015 Crookham, William 1969-1970 Dobler, Norma 1973-1976 Crookham, William 1969-1970 Donaldson, Chas. R. 1935-1956 Grow, Benj, S. 1911-1912 Donohue, Emmett 1939-1940 Crow, Dolores J. 1983-2006 Doolittle, Robert L. 1949-1962 Crouky, C.E. 1929-1930 Dorr, Tom 1995-1960 Culmmerford, Patrick 1907-1908 Drake, Emma 1911-1912 Culmmerford, Patrick 1907-1908 Driscell, Dean 1917-1918 Curmerford, Patrick 1907-1908 Driscell, Dean 1917-1918 Cursinan, Thomas R. 1937-1940 Duncan, Freeman B. 1989-1890 Ouffin, Mark 1985-1990 Durach, Verne A. 1963-1964 Day, Joseph D. 1895-1896 Dunn, Ing, Dow 1909-1910 Darickon, George G. 1969-1932 Durac	-			
Crapo, Terry L. 1967-1972 Dinnison, Walter 1949-1954 Crawford, Harold J. 1963-1964 Dixon, Sage 2014-2016 Cronin, Brian 2009-2012 Doane, David 1951-1954 Crookham, William 1965-1970 Dobler, Norma 1973-1976 George L. 1935-1962 Donaldson, Chas. R. 1955-1956 Crow, Benj, S. 1911-1912 Donoluce, Emmett 1939-1940 Crow, Benj, S. 1915-1916 Doolitte, Robert L. 1949-1952 Crowley, C.E. 1929-1930 Dort, Tom 1995-1996 Cruikshank, Fred 1915-1916 Drake, Emma 1919-1920 Cuddy, Charles D. 1991-2004 Dredge, Wilford J. 1959-1960 Cummerford, Patrick 1909-11901 Drekolew, W.E. 1947-1948,1951-1954 Cunningham, Arch 1907-1908 Drigken, John Q. 1899-1992 Cushman, Thomas R. 1983 Dryden, John Q. 1899-1992 Daggett, George W. 1895-1956 Dunn, Lloyd 1971-1974 Dargett, George W. 1895-1966 Durah, Kar	· ·	1983-1998		
Crawford, Harold J. 1963-1964 Dixon, Sage 2014-2016 Crookham, William 2009-2012 Doane, David 1951-1954 Crookham, Jr., 1955-1962 Donaldson, Chas. R. 1953-1956 George L. 1995-1962 Donaldson, Chas. R. 1953-1956 Crow, Benj, S. 1911-1912 Donaldson, Chas. R. 1995-1996 Crozler, Vivian 1983-2006 Doolite, Robert L. 1949-1962 Crody, C.E. 1929-1930 Dorr, Tom 1995-1996 Crudy, Charles D. 1991-12004 Dredge, Wilford J. 1959-1960 Cundy, Charles D. 1991-12004 Dredge, Wilford J. 1959-1960 Curtis, George H. 1907-1908 Driskel, DW. 1917-1918 Curtis, George H. 1937-1940 Drevlow, W.E. 1947-1948, 1951-1954 Curtis, George W. 1899-1901 Duncan, Freeman B. 1989-1992 Daggett, George W. 1899-1901 Duncan, Verne A. 1963-1964 Dariy, Joseph D. 1885-1896 Dunning, Dow 1909-1912 Darielson, George G. 1969-1982		1947-1948		
Cronin, Brian 2009-2012 Doane, David 1951-1954 Crookham, William 1969-1970 Dobler, Norma 1973-1976 Grookham, Jr., 1955-1962 Donaldson, Chas. R. 1955-1956 George L. 1911-1912 Donaldson, Chas. R. 1939-1940 Crow, Benj. S. 1911-1912 Donlitle, Robert L. 1949-1962 Crowkey, C.E. 1925-1986 Douglas, Bonnie 2003-2004 Cruikshank, Fred 1915-1916 Drake, Emma 1919-1920 Cuddy, Charles D. 1991-2004 Dredge, Wilford J. 1959-1960 Curningham, Arch 1907-1908 Driscoll, Dean 1917-1918 Curs, George H. 1933-1938 Driskel, D.W. 1901-1902 Custman, Thomas R. 1983 Dryden, John Q. 1989-1890 Cry, Jr., Edward V. 1937-1940 Duncan, Freeman B. 1989-1892 Day, Joseph D. 1895-1896 Dunn, Lioyd 1971-1974 Dance, D., Theron 1961-1964 Dunn, Lioyd 1971-1974 Dardeson, Judi 1989-1992 Duryden, John Q.		1967-1972	Dinnison, Walter	1949-1954
Crookham, William 1969-1970 Dobler, Norma 1973-1976 Crookham, Jr., 1955-1962 Donaldson, Chas. R. 1955-1956 Crow, Benj, S. 1911-1912 Donohue, Emmett 1939-1940 Crow, Dolores J. 1983-2006 Doorlite, Robert L. 1949-1962 Crowley, C.E. 1929-1930 Dort, Tom 1995-1996 Crozier, Vivian 1995-1986 Douglas, Bonnie 2003-2004 Curdkshank, Fred 1915-1916 Drake, Emma 1919-1920 Cuddy, Charles D. 1991-1004 Dredge, Wilford J. 1959-1960 Curningham, Arch 1907-1908 Driskel, D.W. 1947-1948, 1951-1954 Curningham, Arch 1907-1908 Driskel, D.W. 1901-1902 Cushman, Thomas R. 1983 1976 Duncan, Freeman B. 1989-1992 Daggett, George W. 1899-1901 Duncan, Verne A. 1963-1964 Dalaybers, T.A. 1917-1918 Durant, Thos. H. 1901-1902 Darioson, George G. 1969-1982 Durant, Thos. H. 1901-1902 Darioson, George G. <	,	1963-1964	, 0	
Crookham, Jr., George L. 1955-1962 Donaldson, Chas. R. 1955-1956 George L. 1911-1912 Donaldson, Samuel J. 1905-1956 Crow, Benj. S. 1911-1912 Donohuc, Emmett 1939-1940 Crow, Dolores J. 1983-2006 Doolittle, Robert L. 1949-1962 Crowley, C.E. 1929-1930 Dorr, Tom 1995-1956 Cruikshank, Fred 1915-1916 Drake, Emma 1917-1920 Cuddy, Charles D. 1991-2004 Dredge, Wilford J. 1959-1960 Cummerford, Patrick 1907-1908 Driscoll, Dean 1917-1918 Curningham, Arch 1907-1908 Driscoll, Dean 1917-1918 Cursing, Thomas R. 1983-1930 Durcan, Freeman B. 1989-1990 Org, Jr., Edward V. 1937-1940 Duncan, Freeman B. 1989-1990 Daggett, George W. 1899-1901 Duncan, Verne A. 1963-1964 Danielson, George G. 1966-1982 Dural, Harry 1947-1974 Danielson, George G. 1969-1982 Dural, Harry 1947-1948 Danielson, George G. 1969	-		,	
George L. 1995-1902 Donaldson, Samuel J. 1905-1906 Crow, Benj. S. 1911-1912 Donohue, Emmett 1939-1940 Crow, Benj. S. 1929-1930 Dool'ite, Robert L. 1949-1962 Crowley, C.E. 1929-1930 Dorr, Tom 1995-1996 Cruikshank, Fred 1915-1916 Drake, Emma 1919-1920 Cuddy, Charles D. 1991-2004 Dredge, Wilford J. 1959-1960 Curningham, Arch 1907-1908 Driscoll, Dean 1917-1918 Curius, George H. 1933-1938 Driscoll, Dean 1917-1918 Curs, George W. 1997-1940 Durcan, Verne A. 1963-1960 Cyr, Jr., Edward V. 1937-1940 Duncan, Verne A. 1963-1964 Dargo, T., Edward V. 1989-1901 Duncan, Verne A. 1963-1964 Dargo, George G. 1969-1982 Durant, Thos. H. 1901-1902 Darielson, Marion 1961-1946 Dunning, Dow 1909-1910 Davis, Claude R. 1925-1928, 1931-1932 Durst, Branden J. 2007-2010 Davis, Graude R. 1925-1928, 1931-1932	,	1969-1970		
George L. Donaldson, Samuel J. 1905-1906 Crow, Benj. S. 1911-1912 Donohue, Emmett 1939-1940 Crow, Dolores J. 1983-2006 Doolittle, Robert L. 1949-1962 Crowley, C.E. 1929-1930 Dor, Tom 1995-1996 Crozier, Vivian 1985-1986 Douglas, Bonnie 2003-2004 Crukshank, Fred 1911-1912 Drake, Emma 1915-1926 Cuddy, Charles D. 1991-2004 Dredge, Wilford J. 1955-1960 Cummerford, Patrick 1907-1908 Driscoll, Dean 1917-1918 Curtis, George H. 1933-1938 Driskel, D.W. 1901-1902 Cyr, Jr., Edward V. 1937-1940 Duncan, Freeman B. 1989-1992 Daggett, George W. 1899-1901 Duncan, Verne A. 1963-1964 Danielson, George G. 1969-1982 Durahl, Harry 1947-1948 Darielson, George G. 1969-1982 Durahl, Harry 1947-1948 Darielson, Marion 1961-1982 Durake, George A. 1927-1928 Davighters, T.A. 1917-1918 Durham, Beth		1955-1962		
Crow, Dolores J. 1983-2006 Doolittle, Robert L. 1949-1962 Crovier, Vivian 1985-1986 Douglas, Bonnie 2003-2004 Cruikshank, Fred 1915-1916 Drake, Emma 1919-1920 Cuddy, Charles D. 1991-2004 Dredge, Wilford J. 1959-1960 Cummerford, Patrick 1909-1910 Drevlow, W.E. 1947-1948, 1951-1954 Cunningham, Arch 1907-1908 Driscell, Dean 1917-1918 Cursing, George H. 1933-1938 Driskel, D.W. 1901-1902 Cushman, Thomas R. 1983 Durfin, Mark 1985-1990 Cyr, Jr., Edward V. 1937-1940 Duncan, Freeman B. 1989-1992 Daggett, George W. 1899-1982 Durnan, Verne A. 1963-1964 Danielson, George G. 1964-1964 Dunning, Dow 1901-1902 Darrow, T.H. 1923-1928 Durfae, George A. 1927-1928 Daughters, T.A. 1917-1918 Durham, Beth 1957-1958 David, Earl 1931-1932 Durst, Branden J. 2007-2010 Daviss, Marion 1961-1982	0		-	
Crowley, C.E. 1929-1930 Dorr, Tom 1995-1996 Crozier, Vivian 1985-1986 Douglas, Bonnie 2003-2004 Cruikshank, Fred 1911-1916 Drake, Emma 1919-1920 Cuddy, Charles D. 1991-2004 Drevlow, W.E. 1947-1948, 1951-1954 Curningham, Arch 1907-1908 Driscoll, Dean 1917-1918 Curtis, George H. 1933-1938 Diske, D.W. 1901-1902 Cushman, Thomas R. 1983 Dirskel, D.W. 1991-1902 Cushman, Thomas R. 1983 Durden, John Q. 1890-1893 Tom" 1933-1938 Dirke, Emma 1985-1990 Ourcan, Verne A. 1985-1896 Dunn, Lloyd 1971-1974 Danec, D. Theron 1961-1964 Dunning, Dow 1909-1912 Darielson, George G. 1969-1822 Durahl, Harry 1947-1948 Darioton, Karion 1961-1964 Durnian, Beth 1957-1958 Davik, Earl 1925-1928,1931-1932 Durka, George A. 1927-1928 Daviso, Glaude R. 1925-1928,1931-1932 Durest, George A.			,	
Crozier, Vivian1985-1986Douglas, Bonnie2003-2004Cruikshank, Fred1915-1916Drake, Emma1919-1920Cuddy, Charles D.1991-2004Dredge, Wilford J.1959-1960Cummerford, Patrick1907-1908Driscoll, Dean1917-1918Curningham, Arch1907-1908Driskel, D.W.1901-1902Cushman, Thomas R.1983Driskel, D.W.1901-1902Cyr, Jr., Edward V.1937-1940Duncan, Freeman B.1989-1893Daggett, George W.1899-1901Duncan, Verne A.1963-1964Daly, Joseph D.1895-1896Dunn, Lloyd1971-1974Dance, D. Theron1961-1964Dunning, Dow1909-1912Darielson, Judi1989-1994Durath, Thos. H.1901-1902Darrow, T.H.1923-1928Durfee, George A.1927-1928David, Earl1931-1932Durfee, George A.1927-1928Davis, Claude R.1925-1928,1931-1932Duys, Isranden J.2007-2010Davis, S., Ca.1911-1912Eames, John S.1917-1918Davis, Fred H.1901-1902,1915-1916Eastman, Sam1951-1952Davis, Nora L.1943-1956Eberle, W.D. "Bill"1955-1962Davis, R.L. "Dick"1983-1934Eckles, William H.1911-1912Davis, R.L. "Dick"1983-1934Eckles, William H.1911-1912Davis, Gaude R.1991-1902Edwards, John A.1965-1966,1969-1972Davis, Nora L.1943-1936Edunuson, Clete2003-2008Davis, R.L. "Dick"1983			,	
Cruikshank, Fred 1915-1916 Drake, Emma 1919-1920 Cuddy, Charles D. 1991-2004 Dredge, Wilford J. 1959-1960 Cummerford, Patrick 1909-1910 Drevlow, W.E. 1947-1948,1951-1954 Cunningham, Arch 1907-1908 Driscoll, Dean 1917-1918 Curtis, George H. 1933-1938 Driskel, D.W. 1901-1902 Cushman, Thomas R. 1983 Dryden, John Q. 1890-1893 Tom" 1983 Durcan, Freeman B. 1988-1992 Daggett, George W. 1895-1896 Dunn, Lloyd 1971-1974 Dance, D. Theron 1961-1964 Dunning, Dow 1909-1912 Danielson, George G. 1969-1982 Durath, Harry 1947-1948 Darielson, Judi 1989-1994 Durath, Thos. H. 1901-1902 Darok, T.H. 1923-1928 Durfee, George A. 1927-1928 David, Larl 1931-1932 Durst, Branden J. 2007-2010 Davis, Glaude R. 1925-1928,1931-1932 Dwyer, P.J. 1901-1902 Davis, Fed H. 1901-1902,1915-1916 Eastma				
Cuddy, Charles D. 1991-2004 Dredge, Wilford J. 1959-1960 Cummerford, Patrick 1907-1908 Drevlow, W.E. 1947-1948,1951-1954 Cunningham, Arch 1907-1908 Driscoll, Dean 1917-1918 Curtis, George H. 1933-1938 Driskel, D.W. 1901-1902 Cushman, Thomas R. 1983 Dryden, John Q. 1890-1893 Ory, Jr., Edward V. 1937-1940 Duncan, Verme A. 1963-1964 Daggett, George W. 1895-1896 Dunn, Lloyd 1971-1974 Dance, D. Theron 1961-1964 Dunning, Dow 1909-1912 Darielson, George G. 1969-1982 Durath, Harry 1947-1948 Darielson, Judi 1989-1994 Durant, Thos. H. 1901-1902 Darikon, Marion 1961-1982 Durst, Branden J. 2007-2010 Davis, Claude R. 1925-1928,1931-1932 Dwyer, P.J. 1901-1902 Davis, Nora L. 1943-1936 Eberle, Charles 2003-2004 Davis, Nora L. 1943-1936 Eberle, Charles 2003-2004 Davis, Nora L. 1943-1932				2003-2004
Cummerford, Patrick 1909-1910 Drevlow, W.E. 1947-1948,1951-1954 Cunningham, Arch 1907-1908 Driscoll, Dean 1917-1918 Curtis, George H. 1933-1938 Driscell, Dean 1917-1918 Cushman, Thomas R. 1983 Driskel, D.W. 1890-1892 "Tom" 1983 Durden, John Q. 1890-1892 Daggett, George W. 1897-1940 Duncan, Freeman B. 1983-1992 Daggett, George W. 1895-1896 Dunn, Lloyd 1971-1974 Dance, D. Theron 1961-1964 Dunnan, Dow 1909-1912 Danielson, George G. 1969-1982 Durafe, George A. 1927-1928 Darde, F.A. 1917-1918 Durham, Beth 1957-1958 Davids, Marion 1961-1962 Duval, Claud H. 1900-1902 Davis, Claude R. 1925-1928,1931-1932 Dwyre, P.J. 1901-1902 Davis, Fred H. 1901-1902,1915-1916 Eastman, Sam 1917-1918 Davis, Nora L. 1943-1956 Eberle, W.D. "Bill" 1955-1962 Davis, Nora L. 1943-1952 Edelbut	·			
Cunningham, Arch 1907-1908 Driscoll, Dean 1917-1918 Curtis, George H. 1933-1938 Driskel, D.W. 1901-1902 Cushman, Thomas R. 1983 Drikel, D.W. 1990-1893 Tom" 1983 Dright, Mark 1985-1890 Cyr, Jr., Edward V. 1937-1940 Duncan, Freeman B. 1985-1990 Daggett, George W. 1899-1901 Duncan, Verne A. 1963-1964 Dance, D. Theron 1961-1964 Dunn, Lloyd 1971-1974 Danielson, George G. 1969-1982 Durahl, Harry 1947-1948 Danielson, Judi 1989-1994 Durant, Thos. H. 1901-1902 Darrow, T.H. 1923-1928 Durfee, George A. 1927-1928 David, Earl 1931-1932 Durst, Branden J. 2007-2010 Davis, Claude R. 1925-1928,1931-1932 Duryer, P.J. 1901-1902 Davis, Fred H. 1901-1902,1915 Eastman, Sam 1917-1918 Davis, Nora L. 1943-1956 Eberle, Charles 2003-2004 Davis, Nora L. 1943-1952 Edelblute, Wm. H.				
Curtis, George H. 1933-1938 Driskel, D.W. 1901-1902 Cushman, Thomas R. 1983 Driskel, D.W. 1901-1902 Cushman, Thomas R. 1983 Drighen, John Q. 1890-1893 "Tom" 1937-1940 Duncan, Freeman B. 1985-1990 Daggett, George W. 1899-1901 Duncan, Verne A. 1963-1964 Danielson, George G. 1969-1982 Durahl, Harry 1947-1974 Danielson, George G. 1969-1982 Durah, Harry 1947-1948 Danielson, Judi 1989-1994 Durah, Thos. H. 1901-1902 Dariow, T.H. 1923-1928 Durfee, George A. 1927-1928 David, Earl 1931-1932 Durst, Branden J. 2007-2010 Davis, Claude R. 1925-1928,1931-1932 Dwyer, P.J. 1901-1902 Davis, Fred H. 1901-1902,1915-1916 Eastman, Sam 1951-1952 Davis, Nora L. 1943-1934 Echol Hawk, Larry 1983-1986 Davis, P.M. 1933-1934 Echol Hawk, Larry 1983-1986 Davis, Nora L. 1945-1962 Edignton, Ge	2			
Cushman, Thomas R. 1983 Dryden, John Q. 1890-1893 "Tom" 1983 Duffin, Mark 1985-1990 Cyr, Jr., Edward V. 1937-1940 Duncan, Freeman B. 1989-1992 Daggett, George W. 1899-1901 Duncan, Verne A. 1963-1964 Daly, Joseph D. 1895-1896 Dunn, Lloyd 1971-1974 Dance, D. Theron 1961-1964 Dunning, Dow 1909-1912 Danielson, George G. 1969-1982 Durahl, Harry 1947-1948 Darios, T.H. 1923-1928 Durfee, George A. 1927-1928 Davidson, Marion 1961-1982 Durst, Branden J. 2007-2010 Davis, Claude R. 1925-1928,1931-1932 Dwyer, P.J. 1901-1902 Davis, Fred H. 1901-1902,1915-1916 Eastman, Sam 1951-1952 Davis, Nora L. 1943-1956 Eberle, Charles 2003-2004 Davis, R.M. 1933-1934 Eckles, William H. 1911-1912 Davis, Nora L. 1943-1956 Eberle, W.D. "Bill" 1955-1962 Davis, Nora L. 1935-1984 Edgar, R.T. <td>0 ,</td> <td></td> <td>-</td> <td></td>	0 ,		-	
"Tom"1983Duffin, Mark1985-1990Cyr, Jr., Edward V.1937-1940Duncan, Freeman B.1989-1992Daggett, George W.1899-1901Duncan, Verne A.1963-1964Daly, Joseph D.1895-1896Dunn, Iloyd1971-1974Dance, D. Theron1961-1964Dunning, Dow1909-1912Danielson, George G.1969-1982Durahl, Harry1947-1948Danielson, Judi1989-1994Durant, Thos. H.1901-1902Darow, T.H.1923-1928Durfae, George A.1927-1928David, Earl1931-1932Durst, Branden J.2007-2010Davis, Claude R.1925-1928,1931-1932Dwyer, P.J.1901-1902Davis, Claude R.1925-1928,1931-1932Dwyer, P.J.1901-1902Davis, Fred H.1901-1902,1915-1916Eastman, Sam1951-1952Davis, Nora L.1943-1956Eberle, Charles2003-2004Davis, Nora L.1937-1938EchoHawk, Larry1983-1986Davis, R.L.1937-1938EchoHawk, Larry1983-1986Davis, Nora A.1901-1902Edigington, Geo. W.1911-1912Davis, Nora A.1901-1902Edigington, Geo. W.1911-1912Davis, P.M.1933-1938Edmunson, Clete2003-2008Davis, P.M.1913-1912Edwards, Gene1981-1982Davis, Thomas A.1901-1902Edwards, John A.1965-1966,1969-1972Davis, Wm. A.1901-1902Edwards, John A.1965-1966,1969-1972Davis, Wm. A.1901-1902Edwards, Mary<		1933-1938	,	
Tom Duffn, Mark 1985-1990 Cyr, Jr., Edward V. 1937-1940 Duncan, Freeman B. 1989-1992 Daggett, George W. 1899-1901 Duncan, Verne A. 1963-1964 Daly, Joseph D. 1895-1896 Dunn, Lloyd 1971-1974 Dance, D. Theron 1961-1964 Dunning, Dow 1909-1912 Danielson, George G. 1969-1982 Durahl, Harry 1947-1948 Danielson, Judi 1989-1994 Duratn, Thos. H. 1901-1902 Darrow, T.H. 1923-1928 Durfee, George A. 1927-1928 David, Earl 1931-1932 Durst, Branden J. 2007-2010 Davison, Marion 1961-1982 Duval, Claud H. 1909-1910 Davis, Claude R. 1925-1928,1931-1932 Dwyer, P.J. 1901-1902 Davis, Fred H. 1901-1902,1915-1916 Eastman, Sam 1951-1952 Davis, Nora L. 1943-1956 Eberle, M.D. "Bill" 1955-1962 Davis, Nora L. 1943-1956 Eberle, W.D. "Bill" 1913-1912 Davis, Nora L. 1943-1956 Edelblute, Wm. H. 1911-1912 Davis, Nora L. 1943-1956 Edelblute,		1983		
Daggett, George W.1899-1901Duncan, Verne A.1963-1964Daly, Joseph D.1895-1896Dunn, Lloyd1971-1974Dance, D. Theron1961-1964Dunning, Dow1909-1912Danielson, George G.1969-1982Durahl, Harry1947-1948Danielson, Judi1989-1994Durant, Thos. H.1901-1902Darrow, T.H.1923-1928Durfee, George A.1927-1928David, Earl1931-1932Durst, Branden J.2007-2010Davidson, Marion1961-1982Duval, Claud H.1901-1902Davis, Claude R.1925-1928,1931-1932Dwyer, P.J.1901-1902Davis, Fred H.1901-1902,1915-1916Eastman, Sam1951-1952Davis, Nora L.1943-1956Eberle, Charles2003-2004Davis, Nora L.1943-1956Eberle, W.D. "Bill"1953-1962Davis, P.M.1933-1934Eckles, William H.1911-1912Davis, P.M.1933-1934Eckles, William H.1913-1916Davis, P.M.1933-1934Edelblute, Wm. H.1913-1912Davis, Thomas A.1895-1896Edgar, R.T.1931-1932Davis, Wm. A.1901-1902Edwards, Gene1981-1982Davis, Wm. A.1991-2007Edwards, Gene1981-1982Davis, Wm. A.1991-2007Edwards, John A.1965-1966,1969-1972Deal, Carroll W.1971-1984Edwards, John A.1965-1966,1969-1972Deckard, Jerry1983-1984,1987-1990Edwards, Thomas H.1909-1910Dermining, Jas. J.1901-1902 <td< td=""><td></td><td></td><td>,</td><td></td></td<>			,	
Daly, Joseph D.1895-1896Dunn, Lloyd1971-1974Dance, D. Theron1961-1964Dunning, Dow1909-1912Danielson, George G.1969-1982Durahl, Harry1947-1948Danielson, Judi1989-1994Durant, Thos. H.1901-1902Darrow, T.H.1923-1928Durfee, George A.1927-1928David, Earl1931-1932Durst, Branden J.2007-2010Davis, Claude R.1925-1928,1931-1932Duvyer, P.J.1901-1902Davis, Fred H.1901-1902,1915-1916Eastman, Sam1957-1958Davis, Nora L.1943-1956Eberle, Charles2003-2004Davis, Nora L.1943-1956Eberle, W.D. "Bill"1955-1962Davis, R.L. "Dick"1985-1892Edelblute, Wm. H.1911-1912Davis, Thomas A.1895-1896Edgar, R.T.1931-1932Davis, Wm. A.1901-1902Edgington, Geo. W.1911-1912Davis, Wm. A.1901-1902Edwards, Gene1981-1982Davis, Wm. A.1901-1902Edwards, Gene1981-1932Davis, Nora L.1933-1938Edmunson, Clete2003-2008Davis, R.L. "Dick"1983-1992Edwards, John A.1965-1966,1969-1972Davis, Wm. A.1991-2007Edwards, John A.1965-1966,1969-1972Deal, W.W. "Bill"1991-2007Edwards, John A.1965-1966,1969-1972Deal, W.W. "Bill"1991-2007Edwards, John A.1965-1966,1969-1972Deal, R.T.1983-1984Edwards, John A.1965-1966,1969-1972Deal, R.T. <t< td=""><td></td><td></td><td>-</td><td></td></t<>			-	
Dance, D. Theron 1961-1964 Dunning, Dow 1909-1912 Danielson, George G. 1969-1982 Durahl, Harry 1947-1948 Danielson, Judi 1989-1994 Durant, Thos. H. 1901-1902 Darrow, T.H. 1923-1928 Durfee, George A. 1927-1928 Daughters, T.A. 1917-1918 Durham, Beth 1957-1958 David, Earl 1931-1932 Durst, Branden J. 2007-2010 Davis, Claude R. 1925-1928,1931-1932 Duvel, Claud H. 1909-1910 Davis, Claude R. 1925-1928,1931-1932 Dwyer, P.J. 1901-1902 Davis, Fred H. 1901-1902,1915-1916 Eastman, Sam 1951-1952 Davis, Nora L. 1943-1956 Eberle, Charles 2003-2004 Davis, Owen T. 1933-1934 EckoHawk, Larry 1983-1986 Davis, Owen T. 1933-1934 Eckles, William H. 1911-1912 Davis, R.L. "Dick." 1985-1992 Edelblute, Wm. H. 1913-1932 Davis, Wm. A. 1901-1902 Edgington, Geo. W. 1911-1912 Davis, Nora L. 1933-1938	00 / 0		,	
Danielson, George G. 1969-1982 Durahl, Harry 1947-1948 Danielson, Judi 1989-1994 Durant, Thos. H. 1901-1902 Darrow, T.H. 1923-1928 Durfee, George A. 1927-1928 Daughters, T.A. 1917-1918 Durham, Beth 1957-1958 David, Earl 1931-1932 Durst, Branden J. 2007-2010 Davidson, Marion 1961-1982 Duval, Claud H. 1909-1910 Davis, Claude R. 1925-1928,1931-1932 Dwyer, P.J. 1901-1902 Davis, Fred H. 1901-1902,1915-1916 Eastman, Sam 1951-1952 Davis, Nora L. 1943-1956 Eberle, Charles 2003-2004 Davis, Nora L. 1943-1956 Eberle, W.D. "Bill" 1915-1962 Davis, Nora L. 1943-1956 Eberle, W.D. "Bill" 1913-1916 Davis, R.M. 1933-1934 Eckles, William H. 1911-1912 Davis, R.M. 1933-1934 Eckles, William H. 1911-1912 Davis, Wm. A. 1901-1902 Edgington, Geo. W. 1911-1912 Davis, Wm. A. 1901-1902 Edgington, Geo. W. 1911-1912 Davis, Wm. A. 1901				
Danielson, Judi1989-1994Durant, Thos. H.1901-1902Darrow, T.H.1923-1928Durfee, George A.1927-1928Daughters, T.A.1917-1918Durham, Beth1957-1958David, Earl1931-1932Durst, Branden J.2007-2010Davidson, Marion1961-1982Duval, Claud H.1909-1910Davis, Claude R.1925-1928,1931-1932Dwyer, P.J.1901-1902Davis, F.G.1911-1912Eames, John S.1917-1918Davis, Fred H.1901-1902,1915-1916Eastman, Sam1951-1952Davis, Nora L.1943-1956Eberle, Charles2003-2004Davis, Nora L.1943-1956Eberle, W.D. "Bill"1955-1962Davis, P.M.1933-1934Eckles, William H.1911-1912Davis, R.L. "Dick"1985-1992Edelblute, Wm. H.1913-1916Davis, Wm. A.1901-1902Edgington, Geo. W.1911-1912Day, Joe H.1933-1938Edmunson, Clete2003-2008Dayley, Thomas2012-2016Edwards, Gene1981-1982Deal, W.W. "Bill"1991-2007Edwards, Gene1981-1982Deal, W.W. "Bill"1991-2007Edwards, Lydia Justice1982-1986Decelle, Paul A.1991-1992Edwards, Mary1972Deckard, Jerry1983-1984,1987-1990Edwards, Mary1972Deckard, Jerry1983-1984,1987-1990Edwards, Mary1972Deckard, Jerry1983-1984,1987-1990Edwards, Mary1972Deckard, Jerry1983-1984,1987-1990Edwards, Mary				
Darrow, T.H.1923-1928Durfee, George A.1927-1928Daughters, T.A.1917-1918Durham, Beth1957-1958David, Earl1931-1932Durst, Branden J.2007-2010Davidson, Marion1961-1982Duval, Claud H.1909-1910Davis, Claude R.1925-1928,1931-1932Dwyer, P.J.1901-1902Davis, Fed H.1901-1902,1915-1916Eastman, Sam1951-1952Davis, Nora L.1941-1922Eberle, Charles2003-2004Davis, Nora L.1943-1956Eberle, W.D. "Bill"1955-1962Davis, Rent.1937-1938EchoHawk, Larry1983-1986Davis, P.M.1933-1934Eckles, William H.1911-1912Davis, Thomas A.1895-1892Edelblute, Wm. H.1911-1912Davis, Wm. A.1901-1902Edgar, R.T.1931-1932Davis, Wm. A.1901-1902Edwards, Gene1981-1982Davis, Thomas2012-2016Edwards, Gene1981-1982Dayley, Thomas2012-2016Edwards, John A.1965-1966,1969-1972Dean, Carroll W.1971-1984Edwards, Lydia Justice1982-1986Decelle, Paul A.1991-1902Edwards, Mary1972Deckard, Jerry1983-1984,1987-1990Edwards, W.H.1933-1934Demming, Jas. J.1901-1902Edwards, W.H.1933-1934Defordaunt, Reed2010-2016Egan, Horace F.1899-1901Denney, Lawerence1991-1992,1997-2014Egbert, J.H.1921-1928Derr, A.R.1921-1922Egbert, Richard A.				
Daughters, T.A.1917-1918Durham, Beth1957-1958David, Earl1931-1932Durst, Branden J.2007-2010Davidson, Marion1961-1982Duval, Claud H.1909-1910Davis, Claude R.1925-1928,1931-1932Dwyer, P.J.1901-1902Davis, E.G.1911-1912Eames, John S.1917-1918Davis, Nora L.1901-1902,1915-1916Eastman, Sam1951-1952Davis, Nora L.1943-1956Eberle, Charles2003-2004Davis, Nora L.1943-1956Eberle, W.D. "Bill"1955-1962Davis, Nora L.1937-1938EchoHawk, Larry1983-1986Davis, P.M.1933-1934Eckles, William H.1911-1912Davis, R.L. "Dick"1985-1992Edelblute, Wm. H.1913-1916Davis, Thomas A.1895-1896Edgar, R.T.1931-1932Davis, Vm. A.1901-1902Edwards, Gene1981-1982Davis, Wm. A.1901-2007Edwards, John A.1965-1966,1969-1972Deal, W.W. "Bill"1991-2007Edwards, Lydia Justice1981-1982Deal, W.W. "Bill"1991-1902Edwards, Mary1972Deckard, Jerry1983-1984,1987-1990Edwards, Thomas H.1909-1910Demming, Jas. J.1901-1902Edwards, W.H.1933-1934DeMordaunt, Reed2010-2016Egan, Horace F.1899-1901Denney, Lawerence1991-1992,1997-2014Egbert, J.H.1921-1928Derr, A.R.1921-1922Egbert, Richard A.1941-1948,1961-1962			,	
David, Earl1931-1932Durst, Branden J.2007-2010Davidson, Marion1961-1982Duval, Claud H.1909-1910Davis, Claude R.1925-1928,1931-1932Dwyer, P.J.1901-1902Davis, E.G.1911-1912Eames, John S.1917-1918Davis, Fred H.1901-1902,1915-1916Eastman, Sam1951-1952Davis, Nora L.1943-1956Eberle, Charles2003-2004Davis, Nora L.1943-1956Eberle, W.D. "Bill"1955-1962Davis, Nora L.1937-1938EchoHawk, Larry1983-1986Davis, P.M.1933-1934Eckles, William H.1911-1912Davis, R.L. "Dick"1985-1992Edelblute, Wm. H.1913-1916Davis, Thomas A.1895-1896Edgar, R.T.1931-1932Davis, Joe H.1933-1938Edmunson, Clete2003-2008Dayley, Thomas2012-2016Edwards, Gene1981-1982Deal, W.W. "Bill"1991-2007Edwards, John A.1965-1966,1969-1972Dean, Carroll W.1971-1984Edwards, Lydia Justice1982-1986Decelle, Paul A.1991-1992Edwards, Mary1972Deckard, Jerry1983-1984,1987-1990Edwards, W.H.1933-1934DeMordaunt, Reed2010-2016Egan, Horace F.1899-1901Denney, Lawerence1991-1992,1997-2014Egbert, J.H.1921-1928Derr, A.R.1921-1922Egbert, Richard A.1941-1948,1961-1962				
Davidson, Marion1961-1982Duval, Claud H.1909-1910Davis, Claude R.1925-1928,1931-1932Dwyer, P.J.1901-1902Davis, E.G.1911-1912Eames, John S.1917-1918Davis, Fred H.1901-1902,1915-1916Eastman, Sam1951-1952Davis, Nora L.1943-1956Eberle, Charles2003-2004Davis, Nora L.1943-1956Eberle, W.D. "Bill"1955-1962Davis, Owen T.1937-1938EchoHawk, Larry1983-1986Davis, R.H.1933-1934Eckles, William H.1911-1912Davis, R.L. "Dick"1985-1992Edelblute, Wm. H.1913-1916Davis, Thomas A.1895-1896Edgar, R.T.1931-1932Davis, Wm. A.1901-1902Edgington, Geo. W.1911-1912Day, Joe H.1933-1938Edmunson, Clete2003-2008Dayley, Thomas2012-2016Edwards, Gene1981-1982Deal, W.W. "Bill"1991-2007Edwards, John A.1965-1966,1969-1972Dean, Carroll W.1971-1984Edwards, Lydia Justice1982-1986Decelle, Paul A.1991-1992Edwards, Mary1972Deckard, Jerry1983-1984,1987-1990Edwards, W.H.1933-1934DeMordaunt, Reed2010-2016Egan, Horace F.1899-1901Denney, Lawerence1991-1992,1997-2014Egbert, J.H.1921-1928Derr, A.R.1921-1922Egbert, Richard A.1941-1948,1961-1962			-	
Davis, Claude R.1925-1928,1931-1932Dwyer, P.J.1901-1902Davis, E.G.1911-1912Eames, John S.1917-1918Davis, Fred H.1901-1902,1915-1916Eastman, Sam1951-1952Davis, Nora L.1943-1956Eberle, Charles2003-2004Davis, Nora L.1943-1956Eberle, W.D. "Bill"1955-1962Davis, Owen T.1937-1938EchoHawk, Larry1983-1986Davis, P.M.1933-1934Eckles, William H.1911-1912Davis, R.L. "Dick"1985-1992Edelblute, Wm. H.1913-1916Davis, Thomas A.1895-1896Edgar, R.T.1931-1932Davis, Wm. A.1901-1902Edgington, Geo. W.1911-1912Day, Joe H.1933-1938Edmunson, Clete2003-2008Dayley, Thomas2012-2016Edwards, Gene1981-1982Deal, W.W. "Bill"1991-2007Edwards, John A.1965-1966,1969-1972Dean, Carroll W.1971-1984Edwards, Mary1972Deckard, Jerry1983-1984,1987-1990Edwards, Thomas H.1909-1910Demming, Jas. J.1901-1902Edwards, W.H.1933-1934DeMordaunt, Reed2010-2016Egan, Horace F.1899-1901Denney, Lawerence1991-1992,1997-2014Egbert, J.H.1921-1928Derr, A.R.1921-1922Egbert, Richard A.1941-1948,1961-1962			-	
Davis, E.G.1911-1912Eames, John S.1917-1918Davis, Fred H.1901-1902,1915-1916Eastman, Sam1951-1952Davis, J.H.1921-1922Eberle, Charles2003-2004Davis, Nora L.1943-1956Eberle, W.D. "Bill"1955-1962Davis, Owen T.1937-1938EchoHawk, Larry1983-1986Davis, P.M.1933-1934Eckles, William H.1911-1912Davis, R.L. "Dick"1985-1992Edelblute, Wm. H.1913-1916Davis, Thomas A.1895-1896Edgar, R.T.1931-1932Davis, Wm. A.1901-1902Edgington, Geo. W.1911-1912Day, Joe H.1933-1938Edmunson, Clete2003-2008Dayley, Thomas2012-2016Edwards, Gene1981-1982Deal, W.W. "Bill"1991-2007Edwards, John A.1965-1966,1969-1972Dean, Carroll W.1971-1984Edwards, Mary1972Deckard, Jerry1983-1984,1987-1990Edwards, Thomas H.1909-1910Demming, Jas. J.1901-1902Edwards, W.H.1933-1934DeMordaunt, Reed2010-2016Egan, Horace F.1899-1901Denney, Lawerence1991-1992,1997-2014Egbert, J.H.1921-1928Derr, A.R.1921-1922Egbert, Richard A.1941-1948,1961-1962				
Davis, Fred H.1901-1902,1915-1916Eastman, Sam1951-1952Davis, J.H.1921-1922Eberle, Charles2003-2004Davis, Nora L.1943-1956Eberle, W.D. "Bill"1955-1962Davis, Owen T.1937-1938EchoHawk, Larry1983-1986Davis, P.M.1933-1934Eckles, William H.1911-1912Davis, R.L. "Dick"1985-1992Edelblute, Wm. H.1913-1916Davis, Thomas A.1895-1896Edgar, R.T.1931-1932Davis, Wm. A.1901-1902Edgington, Geo. W.1911-1912Day, Joe H.1933-1938Edmunson, Clete2003-2008Dayley, Thomas2012-2016Edwards, Gene1981-1982Deal, W.W. "Bill"1991-2007Edwards, John A.1965-1966,1969-1972Dean, Carroll W.1971-1984Edwards, Mary1972Deckard, Jerry1983-1984,1987-1990Edwards, Thomas H.1909-1910Demming, Jas. J.1901-1902Edwards, W.H.1933-1934DeMordaunt, Reed2010-2016Egan, Horace F.1899-1901Denney, Lawerence1991-1992,1997-2014Egbert, J.H.1921-1928Derr, A.R.1921-1922Egbert, Richard A.1941-1948,1961-1962				
Davis, J.H.1921-1922Eberle, Charles2003-2004Davis, Nora L.1943-1956Eberle, W.D. "Bill"1955-1962Davis, Owen T.1937-1938EchoHawk, Larry1983-1986Davis, P.M.1933-1934Eckles, William H.1911-1912Davis, R.L. "Dick"1985-1992Edelblute, Wm. H.1913-1916Davis, Thomas A.1895-1896Edgar, R.T.1931-1932Davis, Wm. A.1901-1902Edgington, Geo. W.1911-1912Day, Joe H.1933-1938Edmunson, Clete2003-2008Dayley, Thomas2012-2016Edwards, Gene1981-1982Deal, W.W. "Bill"1991-2007Edwards, John A.1965-1966,1969-1972Dean, Carroll W.1971-1984Edwards, Lydia Justice1982-1986Decelle, Paul A.1991-1992Edwards, Mary1972Deckard, Jerry1983-1984,1987-1990Edwards, Thomas H.1909-1910Demming, Jas. J.1901-1902Edwards, W.H.1933-1934DeMordaunt, Reed2010-2016Egan, Horace F.1899-1901Denney, Lawerence1991-1992,1997-2014Egbert, J.H.1921-1928Derr, A.R.1921-1922Egbert, Richard A.1941-1948,1961-1962	, ,		·	
Davis, Nora L.1943-1956Eberle, W.D. "Bill"1955-1962Davis, Owen T.1937-1938EchoHawk, Larry1983-1986Davis, P.M.1933-1934Eckles, William H.1911-1912Davis, R.L. "Dick"1985-1992Edelblute, Wm. H.1913-1916Davis, R.L. "Dick"1985-1896Edgar, R.T.1931-1932Davis, Wm. A.1901-1902Edgington, Geo. W.1911-1912Day, Joe H.1933-1938Edmunson, Clete2003-2008Dayley, Thomas2012-2016Edwards, Gene1981-1982Deal, W.W. "Bill"1991-2007Edwards, John A.1965-1966,1969-1972Dean, Carroll W.1971-1984Edwards, Mary1972Deckard, Jerry1983-1984,1987-1990Edwards, Thomas H.1909-1910Demming, Jas. J.1901-1902Edwards, W.H.1933-1934DeMordaunt, Reed2010-2016Egan, Horace F.1899-1901Denney, Lawerence1991-1992,1997-2014Egbert, J.H.1921-1928Derr, A.R.1921-1922Egbert, Richard A.1941-1948,1961-1962	· · ·		· ·	
Davis, Owen T.1937-1938EchoHawk, Larry1983-1986Davis, P.M.1933-1934Eckles, William H.1911-1912Davis, P.M.1985-1992Edelblute, Wm. H.1913-1916Davis, R.L. "Dick"1985-1992Edelblute, Wm. H.1913-1912Davis, Thomas A.1895-1896Edgar, R.T.1931-1932Davis, Wm. A.1901-1902Edgington, Geo. W.1911-1912Day, Joe H.1933-1938Edmunson, Clete2003-2008Dayley, Thomas2012-2016Edwards, Gene1981-1982Deal, W.W. "Bill"1991-2007Edwards, John A.1965-1966,1969-1972Dean, Carroll W.1971-1984Edwards, Lydia Justice1982-1986Decelle, Paul A.1991-1992Edwards, Mary1972Deckard, Jerry1983-1984,1987-1990Edwards, Thomas H.1909-1910Demming, Jas. J.1901-1902Edwards, W.H.1933-1934DeMordaunt, Reed2010-2016Egan, Horace F.1899-1901Denney, Lawerence1991-1992,1997-2014Egbert, J.H.1921-1928Derr, A.R.1921-1922Egbert, Richard A.1941-1948,1961-1962	, ,			
Davis, P.M.1933-1934Eckles, William H.1911-1912Davis, R.L. "Dick"1985-1992Edelblute, Wm. H.1913-1916Davis, Thomas A.1895-1896Edgar, R.T.1931-1932Davis, Wm. A.1901-1902Edgington, Geo. W.1911-1912Day, Joe H.1933-1938Edmunson, Clete2003-2008Dayley, Thomas2012-2016Edwards, Gene1981-1982Deal, W.W. "Bill"1991-2007Edwards, John A.1965-1966,1969-1972Dean, Carroll W.1971-1984Edwards, Lydia Justice1982-1986Decelle, Paul A.1991-1992Edwards, Mary1972Deckard, Jerry1983-1984,1987-1990Edwards, Thomas H.1909-1910Demming, Jas. J.1901-1902Edwards, W.H.1933-1934DeMordaunt, Reed2010-2016Egan, Horace F.1899-1901Denney, Lawerence1991-1992,1997-2014Egbert, J.H.1921-1928Derr, A.R.1921-1922Egbert, Richard A.1941-1948,1961-1962	· · ·			
Davis, R.L. "Dick"1985-1992Edelblute, Wm. H.1913-1916Davis, Thomas A.1895-1896Edgar, R.T.1931-1932Davis, Wm. A.1901-1902Edgington, Geo. W.1911-1912Day, Joe H.1933-1938Edmunson, Clete2003-2008Dayley, Thomas2012-2016Edwards, Gene1981-1982Deal, W.W. "Bill"1991-2007Edwards, John A.1965-1966,1969-1972Dean, Carroll W.1971-1984Edwards, Lydia Justice1982-1986Decelle, Paul A.1991-1992Edwards, Mary1972Deckard, Jerry1983-1984,1987-1990Edwards, Thomas H.1909-1910Demming, Jas. J.1901-1902Edwards, W.H.1933-1934DeMordaunt, Reed2010-2016Egan, Horace F.1899-1901Denney, Lawerence1991-1992,1997-2014Egbert, J.H.1921-1928Derr, A.R.1921-1922Egbert, Richard A.1941-1948,1961-1962	· · ·		, j	
Davis, Thomas A.1895-1896Edgar, R.T.1931-1932Davis, Wm. A.1901-1902Edgington, Geo. W.1911-1912Day, Joe H.1933-1938Edmunson, Clete2003-2008Dayley, Thomas2012-2016Edwards, Gene1981-1982Deal, W.W. "Bill"1991-2007Edwards, John A.1965-1966,1969-1972Dean, Carroll W.1971-1984Edwards, Lydia Justice1982-1986Decelle, Paul A.1991-1992Edwards, Mary1972Deckard, Jerry1983-1984,1987-1990Edwards, Thomas H.1909-1910Demming, Jas. J.1901-1902Edwards, W.H.1933-1934DeMordaunt, Reed2010-2016Egan, Horace F.1899-1901Denney, Lawerence1991-1992,1997-2014Egbert, J.H.1921-1928Derr, A.R.1921-1922Egbert, Richard A.1941-1948,1961-1962			,	
Davis, Wm. A.1901-1902Edgington, Geo. W.1911-1912Day, Joe H.1933-1938Edmunson, Clete2003-2008Dayley, Thomas2012-2016Edwards, Gene1981-1982Deal, W.W. "Bill"1991-2007Edwards, John A.1965-1966,1969-1972Dean, Carroll W.1971-1984Edwards, Lydia Justice1982-1986Decelle, Paul A.1991-1992Edwards, Mary1972Deckard, Jerry1983-1984,1987-1990Edwards, Thomas H.1909-1910Demming, Jas. J.1901-1902Edwards, W.H.1933-1934DeMordaunt, Reed2010-2016Egan, Horace F.1899-1901Denney, Lawerence1991-1992,1997-2014Egbert, J.H.1921-1928Derr, A.R.1921-1922Egbert, Richard A.1941-1948,1961-1962	,			
Day, Joe H.1933-1938Edmunson, Clete2003-2008Dayley, Thomas2012-2016Edwards, Gene1981-1982Deal, W.W. "Bill"1991-2007Edwards, John A.1965-1966,1969-1972Dean, Carroll W.1971-1984Edwards, Lydia Justice1982-1986Decelle, Paul A.1991-1992Edwards, Mary1972Deckard, Jerry1983-1984,1987-1990Edwards, Thomas H.1909-1910Demming, Jas. J.1901-1902Edwards, W.H.1933-1934DeMordaunt, Reed2010-2016Egan, Horace F.1899-1901Denney, Lawerence1991-1992,1997-2014Egbert, J.H.1921-1928Derr, A.R.1921-1922Egbert, Richard A.1941-1948,1961-1962	· · ·		0 ,	
Dayley, Thomas2012-2016Edwards, Gene1981-1982Deal, W.W. "Bill"1991-2007Edwards, John A.1965-1966,1969-1972Dean, Carroll W.1971-1984Edwards, Lydia Justice1982-1986Decelle, Paul A.1991-1992Edwards, Mary1972Deckard, Jerry1983-1984,1987-1990Edwards, Thomas H.1909-1910Demming, Jas. J.1901-1902Edwards, W.H.1933-1934DeMordaunt, Reed2010-2016Egan, Horace F.1899-1901Denney, Lawerence1991-1992,1997-2014Egbert, J.H.1921-1928Derr, A.R.1921-1922Egbert, Richard A.1941-1948,1961-1962				
Deal, W.W. "Bill"1991-2007Edwards, John A.1965-1966,1969-1972Dean, Carroll W.1971-1984Edwards, Lydia Justice1982-1986Decelle, Paul A.1991-1992Edwards, Mary1972Deckard, Jerry1983-1984,1987-1990Edwards, Thomas H.1909-1910Demming, Jas. J.1901-1902Edwards, W.H.1933-1934DeMordaunt, Reed2010-2016Egan, Horace F.1899-1901Denney, Lawerence1991-1992,1997-2014Egbert, J.H.1921-1928Derr, A.R.1921-1922Egbert, Richard A.1941-1948,1961-1962				
Dean, Carroll W.1971-1984Edwards, Lydia Justice1982-1986Decelle, Paul A.1991-1992Edwards, Mary1972Deckard, Jerry1983-1984,1987-1990Edwards, Thomas H.1909-1910Demming, Jas. J.1901-1902Edwards, W.H.1933-1934DeMordaunt, Reed2010-2016Egan, Horace F.1899-1901Denney, Lawerence1991-1992,1997-2014Egbert, J.H.1921-1928Derr, A.R.1921-1922Egbert, Richard A.1941-1948,1961-1962	• •		,	
Decelle, Paul A. 1991-1992 Edwards, Mary 1972 Deckard, Jerry 1983-1984,1987-1990 Edwards, Thomas H. 1909-1910 Demming, Jas. J. 1901-1902 Edwards, W.H. 1933-1934 DeMordaunt, Reed 2010-2016 Egan, Horace F. 1899-1901 Denney, Lawerence 1991-1992,1997-2014 Egbert, J.H. 1921-1928 Derr, A.R. 1921-1922 Egbert, Richard A. 1941-1948,1961-1962				
Deckard, Jerry1983-1984,1987-1990Edwards, Thomas H.1909-1910Demming, Jas. J.1901-1902Edwards, W.H.1933-1934DeMordaunt, Reed2010-2016Egan, Horace F.1899-1901Denney, Lawerence1991-1992,1997-2014Egbert, J.H.1921-1928Derr, A.R.1921-1922Egbert, Richard A.1941-1948,1961-1962				
Demming, Jas. J. 1901-1902 Edwards, W.H. 1933-1934 DeMordaunt, Reed 2010-2016 Egan, Horace F. 1899-1901 Denney, Lawerence 1991-1992,1997-2014 Egbert, J.H. 1921-1928 Derr, A.R. 1921-1922 Egbert, Richard A. 1941-1948,1961-1962				
DeMordaunt, Reed 2010-2016 Egan, Horace F. 1899-1901 Denney, Lawerence 1991-1992,1997-2014 Egbert, J.H. 1921-1928 Derr, A.R. 1921-1922 Egbert, Richard A. 1941-1948,1961-1962		,		
Denney, Lawerence1991-1992,1997-2014Egbert, J.H.1921-1928Derr, A.R.1921-1922Egbert, Richard A.1941-1948,1961-1962			-	
Derr, A.R. 1921-1922 Egbert, Richard A. 1941-1948,1961-1962				
0				
Detweiler, william H. 1927-1928,1939-1942			Egbert, Richard A.	1941-1948,1961-1962
	Detwener, winnam H.	172/-1720,1737-1742		

mouse of nepre			
Eichelberger, Albert V		Fisher, E.E.	1929-1930
Eimers, John P.	1911-1912	Fisher, George H.	1899-1901
Eismann, Samuel	1967-1968	Fitz, Herbert G.	1973-1980
Elam, Laurel E.	1929-1930	Fitzpatrick, John J.	1903-1904
Elder, John C.	1897-1898	Fitzwater, Beth	1975-1976
Elder, Thomas	1895-1896	Flandro, Millie	1991-1996
Elgin, James H.	1971-1974	Flannigan, Edward J.	1897-1898
Elison, John A.	1923-1926	Fletcher, Francis	1895-1896
Elkington, W.H.	1945-1946	Fletcher, G.F.	1893-1894
Elliott, E.E.	1913-1914	Flint, Warren	1903-1904
Ellis, Kris	2001-2002	Fogg, Bob H.	1963-1964
Ellsworth, Frank D.	1899-1901	Fogg, James E.	1907-1908
Ellsworth, Julie	1997-2006,2011-2012	Fogg, Russell	1953-1956,1969-1974
Elrod, David J.	1915-1916	Foley, P.J.	1919-1920
Der Der D	1951-1956,	Ford, Vic	1947-1948
Emery, Dan D.	1975-1976,1979-1982	Foreman, D.I.	1931-1938
Emery, George E.	1890-1893	Foresman, Charles A.	1909-1910
Erhart, Milt	1995-1996	Forrey, Robert M. "Bob"	
Ericson, Isaac	1899-1902	Foster, George	1905-1906
Erpelding, Mat	2012-2016	France, Hugh	1905-1906
Eskridge, George E.	2001-2014	Frasure, Evan	1991-1992
Ethel, D.B.	1890-1893	Frazier, Arthur	1933-1934
Evans, David L.	1899-1901	Fredricksen, Peter	1890-1893
Evans, E. Ralph	1913-1916	Freehafer, Albert L.	1907-1908
Evans, Fred	1913-1914	French, Burton L.	1899-1902
Evans, Isaac B.	1909-1910	French, C.S.	1903-1904,1913-1914
Evans, Sr., L.L.	1929-1930	Friend, Eugene	1913-1914
Everett, Russell	1947-1948,1951-1952	Friend, Samuel	1913-1912
Eyre, John R.	1973-1974	Frome, William M.	1953-1960,1963-1966
Fails, Herman P.	1927-1928,1931-1932	Fry, Daniel P.	1935-1900,1905-1900
Fairman, Percy	1927-1928,1931-1932	Fry, Robert	1933-1938
Fallon, Joseph P.		•	
Faris, John W.	1907-1908 1915-1916	Fuld, Joseph W.	1925-1928
Faris, Robert Wesley		Fuld, Sidney C.	1905-1906
· · ·	1953-1954	Fuller, Charles C.	1897-1898
Farmer, Mark M.	1959-1960	Fullmer, E. Cameron	1981-1982
Farmin, Earl D.	1911-1914	Fulton, Robert F.	1897-1898
Farner, Virgil	1965-1966,1969-1972	Funk, Peter F.	1937-1938
Farraday, Charles B.	1909-1910	Gaffney, Edward	1937-1940,1945-1946
Farrell, Garret H.	1903-1904	Gaffney, Ernest	1949-1952
	. 1909-1914,1919-1920	Gaffney, Frank	1893-1894
Fenn, Frank A.	1890-1893,1897-1898	Gagner, Lee	1997-2004
Fenn, Lloyd A.	1921-1930	Galbreaith, W.S.	1921-1926
Ferguson, H.V.A.	1913-1914	Gallant, E.H.	1945-1946
Feuerstein, F.S.	1933-1934	Galloway, James W.	1911-1912
Fiat, H.F.	1921-1922	Galloway, Thomas C.	1903-1904
Field, Debbie S.	1995-2006	Gamble, Daniel	1895-1896
Field, Frances	1985-2006	Gannon, John	1991-1992,2012-2016
Findlay, Frank	1983-1984	Garbutt, James	1919-1920
Findley, Alma	1915-1918	Gardner, C.M.	1919-1920
Finke, George	1913-1914	Gardner, Frank	1913-1914
Finkel, Ben	1937-1946,1949-1950	Gardner, H. Grant	1945-1963
Finney, William	1903-1904	Gardner, Jos. S.	1947-1950
Finstad, J.C.	1907-1908	Garn, Royal	1921-1924

Garner, Dale B.	1961-1966	Green, Kenyon	1949-1950
Garrett, Kathie	2003-2006	Green, Robert W.	1963-1964,1967-1968
Garrett, Oscar W.	1939-1940	Greenawalt, Earl C.	1971-1974
Garry, Joseph R.	1957-1960	Greenwood, C.O.	1919-1920
Geddes, Robert C.	1977-2000	Greer, James R.	1903-1904
George, John H.	1969-1970	Grice, Charles L.	1915-1918
George, Mary	1923-1924	Griffin, Frank	1933-1934
Gerner, Fred	1941-1946	Griffith, Albert R.	1931-1932
Gestrin, Terry	2012-2016	Grimmett, John H.	1907-1908
Gibbs, Marc	2008-2016	Grimmett, Orson H.	1955-1958
Gibson, Wesley	1911-1912	Gudmundsen, Irel	1919-1922
Gifford, M.P.	1921-1922	Guernsey, Roger L.	1979-1980
Gilbert, Rachel S.	1981-1984	Gunnell, Earl	1949-1954
Gilchrist, Robert	1913-1916	Gurnsey, Kathleen W.	1975-1996
Giles, Charles	1917-1918	"Kitty"	17/5-1770
Gillis, W.D.	1923-1928	Gustafson, Fred	1925-1926
Gines, Ralph J.	1973-1976,1995-1996	Guthrie, Jim	2010-2012
Giovanelli, Thomas	1007 1000	Gwartney, J. Michael	1977-1982
Joseph	1987-1988	Gwartney, L.N.	1947-1952
Girton, Thomas W.	1893-1894	Gwin, Fred F.	1921-1922
Givens, Jeanne	1985-1988	Haagenson, D. Dean	1983-1990
Givens, Raymond	1919-1920	Haakenson, Robert M.	1967-1972
Glahe, John D.	1899-1901	Hackney, Charles A.	1927-1930
Glavin, Barney	1945-1948	Haddock, D.E.	1945-1946
Gleason, W.L.	1907-1908	Haddock, Max T.	1967-1968
Gleed, J. Guy	1939-1940	Hadley, J. Steven	1997-2002
Glennon, John	1933-1934	Hadley, Julius C.	1897-1898
Glennon, Lawrence E.	1911-1912	Hagan, Chris A.	1923-1924
Goehry, Jacob L.	1917-1918	Hage, Theodore	1901-1902
Goldensmith, W.R.	1897-1898	Hagedorn, Marv	2007-2012
Golder, James Dean	1977-1984	Hale, Ernest A.	1971-1990
Gooch, J. Orlando	1949-1952	Hale, R.T.	1945-1946
Goodnight, Jacob L.	1890-1893,1905-1906	Haley, R. Graham	1933-1934
Goodwin, C.G.	1929-1931	Hall, Orvis W.	1899-1901
Goodwin, John	1001 1000	Hall, W. Scott	1919-1922,1925-1926
Howard	1931-1932	Hall, Wayne	1986-1992
Goodwin, Robt. J.	1921-1922	Halliwell, J. P.	1939-1940
Goodwin, Virgil C.	1933-1936	Hamer, Thomas R.	1897-1898
Gorby, Robert D.	1905-1906	Hamill, G.T.	1905-1906
Gossett, Charles C.	1933-1936	Hammond, F. Melvin	1969-1984
Gough, T. McParlin	1919-1920	Hammond, Todd	1999-2002
Gould, Celia	1987-2002	Hampton, Elvon	1945-1946,1949-1958
Gould, Gary	1978-1980	Hampton, Hyrum S.	1897-1898
Gowey, Allen	1949-1954,1957-1958	Hampton, Wayne	1947-1948
Graham, Guy	1931-1936	Hancey, Douglas A.	2013-2014
Gray, Chas. W.	1915-1916	Handy, J.A.	1935-1940
Gray, Clark	1931-1932	Handy, Leo J.	1957-1960
Gray, George R.	1897-1898	Hanley, John	1890-1893
Gray, Grove C.	1905-1906	Hanlon, Redmond J.	1903-1904
Grayot, Don C.	1951-1952	Hanlon, Thomas O.	1899-1901
Grayson, Carl M.	1921-1922	Hanmer, Edw. J.	1911-1912
Greaves, John C.	1893-1894	Hansen, Charles W.	1911-1912
Green, Andrew		Hansen, Jim	1931-1932
Jackson	1890-1893	110110011, 01111	1/0/-1/94
5400011			

1			
Hansen, Lawrence	1917-1918	Henbest, Margaret	1997-2008
Honoop M Dood	1984-1992,	Henderlider, Robert	1953-1954
Hansen, M. Reed	1995-2000	Hendershot, E.C.	1933-1934
Hansen, Orval	1957-1962,1965-1966	Henderson, Adelbert	1913-1914
Hansen, Randy	1999-2000	Henderson, Frank N.	2005-2014
Hanson, E.N.	1927-1928	Hendricks, Milo A.	1911-1912
,			
Hanson, H. Max	1949-1954	Hendricks, Orval E.	1931-1938,1943-1944
Harchelrode, Abe L.	1913-1916	Hendrix, W.L. "Bill"	1955-1964
Harding, Ralph R.	1955-1956	Heney, Thomas	1901-1902
Harlow, Ronald V.	1975-1980	Henry, Samuel E.	1895-1896
Harn, Harry R.	1931-1932,1935-1936	Herndon, Roy B.	1913-1914
Harrington, Fred N.	1931-1938	Herndon, Steve	1985-1987
Harrington, J.A.	1921-1922	Herrick, Coit E.	1935-1936
Harris, Eli M.	1907-1910	Hersley, George	1935-1938
Harris, Frank W.	1933-1934	Heseman, E.	
· ·		-	1937-1938
Harris, Larry W.	1977-1986	Hess, Alma C.	1899-1901
Harris, Steven	2012-2016	Hiatt, Walter F.	1901-1902
Harris, William McGee	1897-1898	Hibbard, A.E.	1929-1930
Harrison, Frank	1919-1920	Hicks, A.R.	1915-1916
Harrison, L.S.	1919-1920	Hicks, Mellin S.	1895-1896
Harrison, Ralph	1955-1958	Higer, C.H.	1957-1962
Harsh, J.A.	1927-1932	Higgins, Elfreda	2009-2012
Hart, John W.	1901-1902	Higgins, Jim S.	1981-1982
Hart, Mark	1963-1964,1969-1970	Higgins, Kent A.	2001-2002
Hart, Phil	2005-2012	Hill, Boyd	1985-1990
Hartgen, Stephen	2008-2012	Hill, George E.	1911-1912
Hartung, Mary	1987-1989	Hill, Jay	1967-1968
Hartvigsen, Lester A.	1967-1974	Hill, Theo.	1939-1940
Harwood, Pat K.	1965-1968	Hillier, George C.	1903-1904
Harwood, R.J. "Dick"	2001-2012	Hintze, A.F.	1957-1958
Hasbrouck, Eltinge	1949-1950	Hirschi, Frank W.	1961-1966
Hatch, C.M.	1927-1928,1931-1932	Hitchcock, Beecher	1917-1920
Hatch, L.W.	1925-1932	Hixon, Brandon A.	2012-2016
Hawkes, Ezra M.	1953-1954	Hixon, C.M.	1890-1893
Hawkes, Raymond	1947-1948	Hoagland, Glenna L.	1985-1986
Hawkins, Joseph	1890-1893	Hodgin, J.L.	1929-1932
Hawkins, Stan	1985-1990	Hoff, H.H.	1919-1920
Hawkley, Dan	1993-1994	Hoffman, Jesse	
Hawley, Jack		· ·	1925-1932
	1953-1954	Hofman, Elaine	1991-1996
Hawley, Jess B.	1947-1948	Hogan, Nels	1923-1924
Hawley, Jr., James H.	1931-1932	Hohnhorst, John	1943-1950
Hay, Janet S.	1985-1990	Holland, Joseph	1915-1916
Hayes, James C.	1955-1956	Hollifield, Gordon R.	1975-1984
Hayford, L.G.	1913-1914	Halm Davil C	1943-1944,1947-1948,
Hays, John W.	1897-1898	Holm, Paul C.	1951-1954
Head, Kitchener E.	1965-1966	Holmberg, Axel E.	1911-1912
Healy, Wm.	1913-1914	Holt, Charles E.	1897-1898
Hechtner, Howard D.	1943-1950	Holtzclaw, James	2012-2016
Hedges, Ed	1969-1972	Holzheimer, Edward	1909-1910
Hedlund, Emery E.	1961-1982	Hooper, Andrew J.	1893-1894
Heikkila, Norman S.	1953-1956	Hooper, Christopher R.	
		Hopkins, Marl C.	
Heim, Charles	1893-1894	1 /	1969-1970
Hellekson, Oscar	1911-1912	Horman, Wendy	2012-2016

)	
Hornbeck, Twila	1995-2002	Jenkins, Griff L.	1929-1932
Horsch, Dwight W.	1979-1984	Jenkins, Janet	1991-1996
Horsley, Milton L.	1937-1944	Jenny, Jacob	1927-1928,1931-1934
Horton, Anitalouise	1988	Ferdinand	
Horvath, Jr., Louis J.	1977-1994	Jensen, Christian	1911-1912
Hosack, Robert E.	1975-1978	Jensen, Denmark	1901-1906
Hove, Fred E.	1933-1936	Jensen, Grover	1949-1954
Howe, Charles R.	1941-1944	Jensen, Junius C.	1933-1934
Howell, Emmett J.	1901-1902	Jensen, Lorenzo	1933-1936
Howell, George W.	1959-1964	Jensen, Parley P.	1941-1942
Hubbard, D.R.	1917-1918	Jensen, W.H. "Pete"	1967-1968
Hubbard, Robert W.	1963-1966	Jessup, Ed. L.	1931-1932
Hudelson, Archibald B.		Johness, Frank E.	1899-1901
Hudelson, James A.	1933-1934,1937-1938	Johnson, Adams G.	1911-1912
Hudelson, R.C.	1931-1932	Johnson, Albert M.	1983-1996
Huffaker, W.D.	1923-1924	"Al"	
Hughes, Harley L.	1895-1896	Johnson, Alph W.	1961-1962
Hugo, C.J.	1919-1922	Johnson, Charles A.	1919-1920,
Hull, Clair B.	1963-1964	· 1 · · · · · · · · ·	1923-1924,1927-1928
Hull, H.J.	1915-1916	Johnson, Ellis	1965-1968
Hull, Harold B.	1921-1926	Johnson, Ervin W.	1895-1896,1905-1906
Hulse, Joseph B.	1899-1901	Johnson, George F.	1981-1986
Hunsinger, J.D.	1915-1916	Johnson, James	1913-1914
Hunt, J.C.	1915-1916	Johnson, Kurt L.	1967-1984
Hunt, James F.	1895-1896,1901-1908	Johnson, Michael T.	1993-1995
Hunt, Ralph S.	1913-1914,1917-1920	Johnson, Richard H.	1897-1898
Hunter, William	1901-1902,1915-1916	Johnson, S. Albert	1967-1976
Huntley, Robert C., Jr.		Johnson, Sadie	1955-1956
Hussman, William B.	1917-1918,1935-1938	Johnston, Peter G.	1907-1918,1921-1922
Hutchison, Thomas	1929-1930	Joines, Hugh S.	1897-1898
Hutton, Angus P.	1911-1912	Jones, Benjamin J.	1907-1908
Hyde, Aden	1965-1972	Jones, Charles D.	1965-1966
Hyde, John	1911-1912	Jones, Donna	1987-1998
Hyde, Wm. A.	1899-1901	Jones, Douglas R.	1985-2006
Hynes, W.J.	1933-1936	Jones, Earl D.	1917-1918
Infanger, Ray E.	1973-1992	Jones, Egbert W.	1890-1893,1899-1901
Infelt, James S.	1975-1976	Jones, Frank A.	1931-1932
Ingard, D.L.	1915-1916	Jones, George R.	1941-1946
Ingling, Wm. J.	1901-1902	Jones, Harry F.	1941-1948
Ingram, Gary J.	1973-1980	Jones, Hugh W.	1933-1936
Irwin, Bertha V.	1921-1922	Jones, J.E.	1925-1928
Irwin, Isaac	1890-1893	Jones, Jim	1997-1998
Isaac, Arthur D.	1981-1982	Jones, Lewis D.	1907-1908
Isaacson, J.M.	1951-1954	Jones, R.O.	1913-1914
Jackson, Larry	1971-1978	Jones, Seth D.	1919-1920
Jacobs, Judd D.	1911-1912	Jones, Thomas R.	1907-1908
Jaquet, Wendy	1995-2012	Jones, Thos. J.	1911-1912
Jarnagin, M.L.	1923-1924	Jones, W.H.	1951-1952
Jarvis, Rich	2009-2010	Jones, William R.	1909-1910
Jayme, J.M.	1911-1912	Jones Jr., Myron	1977-1982,
Jenifer, Joel	1933-1934	-	1985-1986,1989-1992
Jenkins, E.G.	1969-1972	Jordan, L.B.	1947-1948
Jenkins, Francis	1903-1904	Jordan, Paulette Jorgensen, Geo. M.	2014-2016
		Julgensen, Geo. M.	1927-1930

mouse of nepre	benicatives (continu	cu)	
Jorgensen, Kay L.	1959-1960	Kirkland, Buford	1949-1950
Joslyn, Alvin W.	1961-1970	Kirkpatrick, Orin E.	1905-1906
Judd, Claud	1973-1974,1983-1992	Kirtley, Jr., James L.	1907-1908
Judd, June	1991-2000	Kisling, Floyd O.	1955-1962
Kaline, Axel	1909-1910	Kistler, Ira W.	1959-1960
Kasberg, Alex	1927-1930	Kjellander, Paul	1995-1999
Kaschmitter, Joseph	1949-1954	Klein, Edith Miller	1965-1968
Katerndahl, R.W.	1923-1930	Klepfer, S.J.	1933-1936
Kauffman, Clark	2012-2016	Klingler, Karl C.	1959-1968
Kauffman, Joseph	1943-1944	Kloc, Hy	2012-2016
Kaufman, Jr., Sam	1957-1960	Klonick, Ed	1943-1944
Kearnes, Elaine	1972-1982	Knigge, Lawrence	1977-1985
Keat, James A.	1897-1898	Knipe, George D.	1927-1930
Keating, James W.	1927-1932	Knox, Walter	1923-1924
Keetch, Elijah C.	1903-1904	Koch, H. Ferd	1963-1974
Keeton, Paul C.	1981-1986,1993-1994	Koch, Jr., Karl E	1984
Keeton, Wm. D.	1923-1924	Koch, Sr., Karl E	1965-1972,1975-1976
Keim, Wallace B.	1943-1948	Koelsch, Charles F.	1913-1916
Keith, John E.	1907-1908	Koenig, Harold	1941-1942
Keithly, Clyde R.	1967-1972	Koontz, Robert J.	1967-1968
Kelley, John	1901-1902	Kraus, Virgil L.	1971-1981
Kellogg, Hilde	1983-1990,1993-2004	Kren, Steve	2007-2010
Kelly, Dan	1977-1984	Kribs, Edwin P.	1915-1918
Kemp, Jana M.	2005-2006	Krumsick, Harry	1947-1948
Kempfer, W.H.	1949-1950	Kugler, John B.	1955-1956
Kempton, Jim D.	1991-2001	Kulczyk, Henry	2003-2004
Kendell, Max E.	1969-1972,1977-1978	Kunz, Kent S.	1997-2002
Kendell, Wayne	1997-2002	LaForest, T.J.	1915-1918
Kennevick, Jack C.	1971-1988	LaTurner, E.E.	1951-1958
Kent, A.J.	1917-1920	LaValle, Victor	1919-1920
Kent, Pernecy D.	1959-1960	Labrador, Raul	2007-2010
Kerby, F.M.	1903-1904	Lacy, Ralph E.	1981-1983
Kerby, Ryan	2014-2016	Lacey, Roy	2010-2012
Kerl, T.P.	1909-1910	Lafferty, A.B.	1947-1948
Kersey, Sr., William A.		Laird, Roy M.	1955-1964
Kershaw, Thomas D.	1984	Lake, Dennis M.	1997-2012
Kiger, M.A.	1915-1920,1923-1926	Lake, Lynn	1955-1956
Kilborn, Marvin	1901-1902	Lamson, G.W.	1931-1932
Killen, Bill	2007-2012	Lance, Alan G.	1991-1994
Killpack, Jr., John D.	1903-1904,1907-1908	Lane, B.G.	1933-1934
Kimpton, Clarence W.	1953-1956	Langford, Eulalie	
King, Clarence	1931-1938	Teichert	2001-2004
King, James	1915-1916	Langhorst, David	2003-2004
King, Martin	1890-1893	Lansberry, W.A.	1939-1940
King, Phylis K.	2006-2016	Lanting, William J.	1959-1974
King, Robbi	1993-1996	Larsen, Allan F.	1967-1978,1993-1996
King, William	1893-1894	Larsen, C.W.	1931-1932
King, William J.	1915-1916	Larson, J. Berkley	1951-1952
Kingsford, Willard	1923-1924	Larson, John	1929-1932
Kingsley, Chas. S.	1899-1901	Larson, Mark A.	1983-1984
Kinney, Wm. A.	1937-1938	Lasuen, Leanna	1987-1992
Kirby, Daniel	1919-1920,1923-1924	Lattimer, Willard	1969-1970
Kirby, Frank M.	1911-1912	Lau, Daniel J.	1913-1916,1921-1922
iarby, i funk ivi.	1/11-1/12	Luu, Duiter D.	1,10 1,10,1/21 1/22

mouse of hepre	Sentatives (continued	u)	
Lau, Heber J.	1947-1948	Luttropp, Fred	1933-1934,1941-1942
Lauridsen, Melvin	1949-1950	Lynes, Charles S.	1899-1901
Lawson, H.A.	1913-1914	Lyons, James	1890-1893
Lawson, Paul P.	1893-1894	Lytle, William F.	1979-1982
Lazechko, Molly	1991-1992	Machen, Harry E.	1949-1950
Leaf, Charles W.	1911-1912	Mackintosh, Daniel T.	1909-1910
Leavitt, Charles C.	1931-1938	Madden, Roscoe S.	1899-1901
Lechelt, Ronald	1977-1978	Mader, Dan	1993-2002
Lee, Eldred	1957-1958,1961-1962	Magee, Lewis J.	1915-1916
Leese, James A.	1977	Magill, Len	1905-1906
LeFavour, Nicole	2005-2008	Magleby, Jacob	1925-1928
Lehrbas, L.A.	1917-1918	Magleby, Stering	1947-1948
Leighton, R.E.	1939-1940	Mahana, David F.	1893-1894
Lenaghen, Robert	1959-1960	Mahoney, Con	1986-1994
Leonardson, Elmer C.	1965-1966	Malek, Luke	2012-2016
Leonardson, Ken K.	1943-1944	Mandell, Frank C.	1901-1902
Lewis, B.E. "Bud"	1973-1982	Manifold, J.B.	1927-1928
Lewis, Charles H.	1917-1918	Manley, Art	1965-1966
Lewis, Harry	1913-1914	Manning, Darrell V.	1961-1968
Lewis, Hyrum S.	1935-1940,1943-1946	Marineau, W.T.	1927-1930
Lewis, George J.	1893-1894	Markel, J.M.	1923-1924
Limbaugh, Thomas F.	1998-1999	Marley, Bert W.	1979-1980
Lincoln, Ray	1965-1974	Marley, Bert C.	1998-2001
Lind, O.J.	1935-1936	Marlow, Gilbert	1933-1934
Lindburg, Leland	1965-1966	Marriott, Jim	2007-2012
Linder, J.I.	1915-1916	Martens, Waldo	1985-1988
Lindley, Roy	1941-1942	Martin, J.C.	1890-1893
Lindsay, D.K.	1931-1936	Martin, James G.	1961-1964,1969-1970
Line, Geo. A.	1923-1924	Martinez, Elmer T	2003-2006
Linford, Golden C.	1985-2000	Mason, Wm. H.	1913-1914
Little, David	1973-1974	Mathewson, Chester G	. 1903-1904
Little, Walter E.	1965-1986	Mathews, Russ	2005-2010
Litton, Ralph	1961-1962,1967-1972	Maxwell, Don	1933-1934
Lloyd, Mary Ellen	1987-1990	May, Andrew	1917-1918,1921-1922,
Lloyd, T.J.	1923-1924	• *	1939-1940,1943-1946
Loertscher, Thomas F.	1986-2002,2004-2016	Mayes, Gil	1939-1940
Logue, Fredrick S.	1905-1906	Maynard, Don L.	1941-1942,1963-1972,
Longeteig, I.J.	1929-1930	•	1975-1978
Looney, Larry	1969-1972	McAffee, John	1933-1934
Loosli, Dimond	1931-1932	McAllister, Michael E.	1973-1974
Loosli, S. Lynn	1991-1996	McArthur, P.D.	1945-1946
Lott, Darrell	1953-1954	McBee, Edwin	1899-1901
Loveland, Don C.	1983-1992	McBirney, J.H.	1923-1932
Loveless, Wayne	1971-1974	McBirney, William S.	1909-1910
Lovesy, W.H.	1907-1908	McBratney, William	1905-1906,1909-1910
Lowe, Mathias W.	1945-1950	McBride, Howard R.	1903-1904
Lowell, J.H.	1903-1904	McBride, Robert W.	1903-1904
Lowry, L. Cotty	1947-1948	McCabe, A.R.	1941-1946
Lucas, A.B.	1917-1918	McCabe, Thos.	1911-1912
Lucas, James R. "Doc"	1981-1992	McCann, Dorothy H.	1973-1977,1983-1990
Luker, Lynn M.	2006-2016	McCarter, Claude C.	1929-1932
Lundberg, Joe J.	1945-1946	McCarter, Hugh F.	1893-1894
Lusk, James R.	1935-1938	McCarthy, John J.	1893-1898
		McClurg, C.W.	1923-1926

mouse of nepre	bentatives (continu	eu)	
McCollum, Joe	1974	Merrill, R. Dee	1967-1970
McCombs, George	1923-1928,1931-1932	Merrill, Rodney	1913-1914
McCracken, Robert M.	1907-1910	Merrill, W. Israel	1971-1976
McCrostie, John	2014-2016	Metcalf, Frank	1927-1928
McCutcheon, O.E.	1909-1910	Metcalf, Wm. D.	1901-1902
McDermott, Patricia L.	1969-1990	Meyer, Henry	1915-1916
McDermott, T.H.	1913-1914	Meyer, Wayne	1995-2004
McDevitt, Charles F.	1963-1966	Mickels, Arnold	1913-1914
McDevitt, Herman J.	1951-1952,1959-1966	Miles, Charles C.	1907-1910,1915-1918
McDonald, Allen C.	1931-1932	Millar, Arvil	1955-1958,1961-1966
McDonald, Charles A.	1909-1910,1919-1922	Miller, C. Wendell	1973-1980
McDonald, Charles F.	1925-1930	Miller, Carl J.	1919-1922
McDonald, Patrick	2012-2016	Miller, David T.	1893-1894
McDougal, Ralph	1945-1946	Miller, Edith I.	1949-1950
McEvoy, Mike	1991-1992	Miller, Helen J.	1937-1938,1943-1960
McFadden, Lettie J.	1909-1910	Miller, Janet J.	2003-2006
McGeachin, Janice	2003-2012	Miller, John W.	1901-1902
McGillivray, Ally	1909-1910	Miller, Maynard	1993-1998
McGinley, J.H.	1927-1928	Miller, Neil J.	1967-1970
McGowan, Fred C.	1915-1918	Miller, Steven	2012-2016
McGowan, Geo. L.	1917-1920	Miller, W.J. "Bill"	1949-1950
McHan, Ellis V.	1971-1976	Miller, William A.	1899-1901
McIntosh, J.W.	1917-1918	Milliken, W.T.	1925-1926
McKague, Shirley	1997-2007	Millo, W.L.	1951-1952
McKeeth, Sylvia	1993-1996	Mills, F.J.	1893-1894
McKinlay, Alexander D.	1905-1906,1909-1910	Mills, George E.	1890-1893
McKinlay, Glenn P.	1901-1902	Mills, J.C. Jr.	1925-1926
McKinney, Helen	1965-1972	Mills, Robert H.	1945-1956
McLaughlin,	1979-1982	Mills, Ward A.	1963-1966
Marguerite P.	17/7=1702	Mills, William Larry	1941-1942,1947-1952,
McLeod, A.A. "Art"	1955-1956		1963-1966
McLeod, Donald	1957-1958	Minden, Chester C.	1943-1948
McLeod, Geo. A.	1907-1908	Miner, Doyle C.	1973-1980
McMahon, A.I.	1919-1920	Misenhimer, P.W.	1931-1932
McMillan, John	1895-1896,1925-1926	Mitchell, John	1897-1898
McMillan, Shannon	2010-2016	Mitchell, Mike P.	1969-1970, 2003-2006
McMullen, J.C.	1917-1918	Mitchell, Perry W.	1903-1904
McMurray, John	1915-1918	Moffatt, Willis C.	1943-1946
McMurrin, James L.	1897-1898	Molyneaux, John A.	1957-1958,1961-1972
McNeal, James R.	1903-1904	Monks, Jason A.	2012-2016
McNeil, A.W.	1937-1938,1941-1942	Monlux, Charles W.	1941-1946
Meade, Owen	1931-1936	Monroe, James W.	1951-1966
Meeker, J.R.	1933-1948	"Jim"	
Mehlhoff, J.P.	1925-1928	Monroe, Richard J.	1895-1896
Meikle, Sr., Steve M.	1955-1958	Monson, Ezra P.	1917-1920
Meline, Carolyn	2013-2014	Monson, Hiram	1915-1918
Mendenhall, Vernon H.	. 1949-1952	Montgomery, Bev	1999-2002
Mendenhall, Wm. H.	1913-1914,1927-1930	Montgomery, E.C.	1921-1922,1929-1930
Mendive, Ron	2012-2016	Montgomery, Gary L.	1981-1992
Merrill, E.S.	1890-1892	Moody, Charles Stuart	1899-1901,1917-1920,
Merrill, F.M.	1890-1893	•	1925-1920
Merrill, Jay M.	1949-1956	Moore, Andrew W.	1901-1902
Merrill, John	1893-1894	Moore, Avery C.	1903-1904
		Moore, Carl C.	1959-1962

mouse of hepre	Sentatives (continue	(u)	
Moore, Charles C.	1903-1906	Nielsen, Cantril	1951-1952
Moore, Don C.D.	1941-1946	"Flash"	
Moore, L.L.	1921-1922	Nielsen, Pete	2002-2016
Morebeck, George C.	1909-1910	Nielsen, Thos. C.	1911-1912
Morgan, A.H.	1919-1920	Nielson, James	1913-1914
Morgan, George L.	1905-1906	Nielson, L.J.	1919-1920
Morgan, Vern E.	1941-1944	Nihart, Fred	1911-1914
Morgan, William M.	1897-1898,1911-1912	Noble, Hattie F.	1899-1901
Morris, R.W.	1937-1938	Nonini, Bob	2005-2012
Morris, Victor T.	1939-1944	Northrup, William N.	1915-1916
Morrison, Thomas L.	1989-1990	Norton, Charles	1913-1914
"Tom"	1,0, 1,,0	Nye, Mark	2014-2016
Morse, Ed	2013-2014	O'Connell, John L.	1937-1938
Mortensen, H. Grant	1991-1992	O'Dwyer, George	1919-1922
Mortensen, Max C.	1993-2002	O'Leary, Henry C.	1941-1942,1947-1950
Mortimer, Dean M.	2007-2008	O'Meara, J.J.	1931-1932
Moss, J. Henry	1933-1934,1937-1938	Oakes, Ralph W.	1911-1914
Moss, Thomas	2001	Olberding, Darwin	1990
Mounce, Eben	1901-1902	Olmstead, Ralph E.	1973-1982
Moyle, Mike	1998-2016	Olsen, O.A.M.	1929-1930
Mulkey, Wm. L.	1899-1901	Olsen, Wallace	1941-1942
Mullaley, James J.	1905-1908	Onweiler, William C.	1969-1976
Mulliner, Joseph S.	1897-1898	Oppenheim, Benj. W.	1927-1930
Munger, Morgan	1975-1982	Orme, Rich E.	1980-1984
Munk, Lewis	1951-1952	Osborn, Ralph W.	1899-1901
Munro, D.R.	1890-1893	Osborne, F. Edward	1989-1990
Munsey, C.M.	1939-1942	Osmond, Alfred	1899-1901
Munson, Charles J.	1899-1902	Otter, C.L. "Butch"	1973-1976
Murdock, Leo D.	1939-1940,1943-1950	Oversmith, August H.	1913-1914,1927-1930
Mumber Arthur D	1937-1938,1941-1944,	Owen, William F.	1903-1904
Murphy, Arthur P.	1951-1952	Oxley, Edmond R.	1901-1902
Murphy, Ira G.	1939-1940	Packer, Kelley	2012-2016
Murphy, William J.	1959-1972	Page, Alfred	1903-1904
Murray, Joseph H.	1899-1901	Paine, John D.	1939-1940
Naccarato, Mike	2003-2004	Paisley, Oscar C.	1925-1928
Nafziger, Pattie	1991-1994	Palmer, Jenkin L.	1957-1972
Nate, Ronald	2014-2016	Palmer Joe	2008-2016
Neibaur, Mack Wm.	1977-1990	Palmer, W. Dean	1953-1962
Neider, C.W.	1965-1966,1973-1976	Paris, Ralph	1953-1958
Neill, Robert	1895-1896	Parish, Fred T.	1927-1932
Nelsen, Fred	1965-1968	Parker, Ernest L.	1911-1912,1923-1924
Nelson, Adrian	1899-1901	Parks, John S.	1913-1914
Nelson, Bert G.	1911-1912	Parks, Raymond G.	1979-1992
Nelson, Enoch	1943-1944	Parrish, Jay M.	1921-1922
Nelson, Fred	1933-1938	Parsley, Merle D.	1965-1966
Nelson, James S.	1903-1906	Parsons, Charles A.	1909-1910
Nesset, Jeff	2011-2012	Pasley-Stuart, Anne	2003-2010
Newcomb, Bruce	1987-2006	Patch, L.V.	1909-1910
Newcomb, Russell W.	1987-1988	Patrick, Jim	2006-2012
Newman, Allen D.	1937-1942	Patterson, Geo.	1919-1920
Newport, James B.	1917-1918	Patterson, Homer G.	1899-1901
Nichalson, James A.	1899-1901	Patterson, Horace J.	1965-1968
Nichols, DeWitt L.	1915-1916	Patterson, Mark	2013-2014

-	actives (continue		
Paulson, C.O.	1951-1954	Pugh, H.A.	1919-1920
Paxman, Gary L.	1979-1983	Pugmire, Edward M.	1897-1898
Payton, W.O.	1951-1952	Pyeatt, Thomas	1890-1893
Pearce, Monty J.	1999-2002	Pyke, Francis A.	1901-1904
Pearson, Art C.	1927-1928	Pyle, Wm.	1951-1956
Pearson, Harry P.	1939-1940	Quinlan, John T.	1917-1918
Peck, Arthur B.	1937-1942	Quinn, John J.	1965-1966
Peck, W.H.	1921-1924	Rambeau, Edward C.	1955-1956
Peckham, Cecil R.	1917-1920	Rambeau, Ione E.	1957-1960
Peede, Frank	1903-1904	Ramey, Louis F.	1933-1938
Pence, Arthur	1901-1902	Rammell, Max H.	1963-1964
Pence, Donna	2004-2016	Ramsey, F.C.	1890-1893
Pence, Peter	1901-1902	Randall, Fred S.	1915-1916
Penfold, B.	1939-1940	Randleman, C.W.	1941-1942
Penford, V.	1937-1938	Randolph, John S.	1895-1898
Pennington, J.H.	1927-1928	Rasmussen, John A.	1937-1942
Perkins, William Y.	1897-1898	Ravenscroft, Vernon F	
Permann, Ernest L.	1961-1968	Ray, D.C.	1933-1936
Perry, Christy	2010-2016	Raybould, Dell	2000-2016
Peters, Ralph B.	1987-1992	Raymond, W.L.	1923-1924
Petersen, Clyde C.	1961-1962	Reardon, John F.	1969-1980
Peterson, Ephraim	1899-1901	Redman, Eric	2014-2016
Pettibone, N.B.	1945-1946	Redman, James	1907-1908
Pettygrove, E.N.	1927-1932	Redwine, Hyram G.	1899-1901
Philbrick, W.H.	1909-1910	Reed, Wm. T.	1931-1932
Phillips, M.E.	1929-1930	Reich, Fred	1951-1952
Pieper, Don	1929-1930	Reid, Harold W.	1959-1962,1965-1992
Pietsch, Carol	1995-1996	Reid, James	
		/	1903-1904
Pincock, George A.	1911-1912	Reinke, H.C.	1939-1942
Pino, John Hardy	1967-1970	Remsberg, Jr., John	1941
Pischner, Don	1995-2002	Reynolds, Boyd L.	1921-1924
Plye, William	1949-1950		1975-1980,1983-2000
Pomeroy, Horace B.	1989-2002	Reynolds, Samuel M.C.	
"Hod"	1001 1000	Rhodes, James L.	1955-1956
Pond, L. Sumner	1921-1922	Riblett, Frank	1903-1904,1909-1910
Pond, M.A.	1925-1926	Rice, Edward W. "Ed"	1971-1976
Porter, Arthur	1943-1946	Rice, John C.	1897-1898
Porter, C.D.	1890-1893	Rich, A.M. "Kay"	1959-1960
Porter, L.J.	1905-1906	Rich, Edward C.	1909-1910
Posnick, John Vernon	1963-1966	Rich, R.C.	1929-1930
Potter, Grant	1953-1954	Richards, A.A.	1905-1906
Potvin, Gregg	1957-1960	Richards, James H.	1905-1906
Powell, B.H.	1935-1936	Richards, Jesse H.	1917-1918
Powell, Henry F.	1901-1902	Richards, Wilford W.	1905-1906
Powell, S.C.	1933-1934	Richards, Wm.	1901-1902
Powers, Charles	1961-1964	Richardson, Melvin M.	1989-1992
Powers, H.E.	1935-1938	"Mel"	1/0/ 1//2
Powers, Harvey B.	1905-1906	Richman, Diana	1995-1998
Preston, Elford Chilcote 1923-	1926, 1941-1942	Siddoway	1775-1990
Preston, Joe	1965-1968	Ricks, Nathan	1909-1910
Preston, Thomas 1903-	1904,1921-1924	Ricks, Peter J.	1951-1952
Price, Lyttleton	1890-1893	Ridinger, Tim	1995-2004
Price, Richard	1903-1904	Rieman, Elmer W.	1931-1932
		Ries, K. Jim	1977-1979


)	
Rigby, William F.	1897-1898	Schwiebert, Erwin H.	1943-1950
Ring, Robert "Bob"	2003-2007	Scofield, A.L.	1890-1893
Ringo, Shirley G.	1999-2000,2003-2014	Scoresby, Clifford N.	1967-1976
Ritchie, S.W.	1939-1944	Scott, Donna	1983-1986
Robbins, Gary	1985-1990	Scott, Heather	2014-2016
Robbins, Lewis	1919-1920	Scott, J.T.	1901-1902
Robbins, Ray	1953-1956	Scott, Ted	1959-1960
Roberts, Ken A.	2001-2012	Scrivner, W.D.	1931-1932
Roberts, William	1965-1976	Sears, C.L.	1941-1942
Robertson, Alexander		Seat, William J.	1897-1898
S.	1893-1894	Seawell, J.L.	1907-1908
Robertson, J.D.	1933-1934	Self, Kenneth	1957-1958
Robertson, James	1919-1920	Selix, C.M.	1925-1926
Robison, Kenneth L.	1987-2004	Sellman, Sher	1999-2002
Roche, O.G.	1951-1952	Sessions, John O.	1967-1992
Rockwood, A.J.	1913-1914	Severson, Hyrum	1919-1922
Rogers, James J.	1897-1898	Sewell, W.J.	1949-1960
Rogers, Max D.	1963-1966	Sharp, J.M.	1935-1936
Romrell, Paul	2012-2016	Sharp, Michael T.	1981-1983
Rosenkranz, Joe	1949-1950	Shattuck, Warren	1913-1916
Rosevear, Joseph	1913-1914	Shaw, D.D.	1913-1910
Ross, Hugh P.	1917-1918	Shearer, Wm. S.	1917-1920
Rossi, Herman J.	1907-1908	Sheean, Charles	1909-1910
Rowton, Joshua G.	1895-1896	Shepard, Allan G.	1959-1962
Rubel, Ilana	2014-2016	Shepherd, F.T.	1937-1938
Rudd, George F.	1929-1934	Shepherd, Mary Lou	1999-2010
Rudolph, Dan	2014-2016	Shepherd, Paul E.	2004-2016
Ruchti, James D.	2014-2010	Shinnick, J.D.	
Rusche, John	2007-2010	Shirley, Mack G.	1939-1944 2003-2012
Ryan, Frank		•	
•	1913-1914	Shively, Jerry	2007-2008
Ryan, Wm. J.	1949-1950	Shurtliff, M. Karl	1963-1964
Rydalch, Ann	2003-2006	Shutt, John	1905-1906
Sage, A.A.	1905-1906	Siddoway, J.C.	1935-1936
Sali, William T. "Bill"	1991-2006	Siddoway, James	1915-1916
Sallaz, Daryl S.	1977-1978	Simpson, Erik	2009-2012
Sanborn, H.M.	1909-1912	Simpson, Michael K.	1985-1998
Sanborn, John C.	1921-1930	Sims, H.M.	1917-1918
Sanders, John J.	1895-1896	Sims, Kathleen	2010-2016
Sanderson, L. Devon	1963-1964	Sinclair, M.J.	1913-1914
Sanderson, T.A.	1927-1928	Sisson, Nathan G.	1897-1898
Sargent, Wm.	1913-1914	Skattaboe, K.O.	1890-1893
Satterfield, A.Y.	1933-1936	Skippen, Kathy	2003-2006
Sauer, Wm.	1927-1930	Slater, Ron	1985-1988
Sayler, George C	2003-2010	Slavin, Ted	1955-1958
Scanlin, Steven F.	1977-1980	Small, L.E.	1929-1930
Scates, Robert M. "Bob"		Smith, B.H.	1890-1893
Schaefer, Robert E.	1985-2012	Smith, Elaine	2000-2016
Schmitt, Julius	1945-1948	Smith, Frank E.	1925-1926
Schroeder, August	1919-1920	Smith, Fred J.	1967-1968
Schroeder, Bert	1945-1948	Smith, John L.	1895-1896
Schultz, David	1945-1946	Smith, Leander W.	1903-1904
Schutt, John	1909-1910	Smith, Leon E	1999-2012
Schwendiman, Sam	1941-1944	Smith, Lester P.	1905-1906

Smith, Lindol	1899-1901	Stephan, Frank L.	1925-1926
Smith, Louis	1901-1902	Stephens, David C.	1893-1894
Smith, M.W.	1911-1912	Stephens, George W.	1911-1912
Smith, Samuel N.	1905-1906	Stephens, George W.	1933-1934
Smith, Sherman H.	1917-1918	Stephens, Joseph C.	1899-1901
Smith, Troy D.	1931-1938	Stephens, William N.	1905-1906
Smith, Victor	1933-1934	Stephenson, Kenneth	1977-1982
Smith, Virginia D.	1976-1983	Stephenson, Wm. D.	1901-1902
Smith, W.T.	1923-1924	Steunenberg, Frank	1890-1893
Smith, Walter H.	1890-1891	Stevens, Dean	1993-1994
Smith, William A.	1933-1934,1937-1938	Stevenson, John A.	1997-2012
Smith, William C.	1945-1946,1949-1952	"Bert"	1777-2012
Smith, Wyckliffe R.	1905-1908	Stevenson, Thyra	2013-2014
Smock, Emerson	1985-1990	Stewart, Donald	1931-1932
Smylie, Steve	1999-2006	Stinson, C.C.	1921-1922
Smyser, C.A. "Skip"	1981-1982	Stivers, T.W.	1975-1986
Sneddon, T.N.	1943-1944	Stodghill, Howard C.	1949-1950
Snodgrass, Mark A.	2003-2008	Stoicheff, James F.	1979-2000
Snook, Jr., John W.	1909-1910,1921-1922	Stoker, Jeff	1985-1986
	1931-1932,1935-1936,	Stone, Harry A.	1985-1986
Snow, Arthur	1939-1946	Stone, Ruby R.	1986-2002
Snow, Edwin A.	1947-1950	Storey, Charles D.	1909-1914,1917-1922
Snow, George M.	1901-1902	Storey, Jas. J.	1893-1894
Snow, Harold	1953-1974	Storey, Ray F.	1951-1954
Snow, Wm.	1919-1920	Strasser, Mike	1981-1987
Snyder, Theodore	1967-1968	Streitz, E.E.	1917-1918
Snyder, Thomas M.	1973-1978	Strode, Amos M.	1911-1912
Sonner, Milo G.	1923-1924	Stroschein, Roy	1965-1966
Sorensen, Dean E.	1985-1987	Struthers, Charles E.	1917-1918
Sorensen, J.C.	1929-1930	Stubbs, Mark	1991-1998
Sorensen, Sheila	1987-1992	Stucki, Eugene B.	1979-1988
Sorenson, James P.	1911-1912	Stucki, Willard W.	1979
Space, C.W.	1923-1924	Sullivan, J.E.	1937-1938
Spaulding, J.H.	1905-1906	Sullivan, W.E.	1939-1942
Speck, Robert W.	1985-1986	Summers, H. Dean	1963-1966
Speerry, I.S.	1890-1893	Summers, Harry L.	1925-1928
Spoor, Charles E.	1927-1930	Suplee, F.B.	1925-1928
Spurgeon, L.C. "Jack"		Surridge, James	1923-1928
Stainton, Wallace B.	1899-1901	Sutcliffe, R.L.	1919-1920
Staley, W.A.	1907-1908	Sutton, A.O.	1919-1920
Stamm, L.E.		Sutton, W. Clay	
Stanford, Thomas C.	1929-1930	Sutton, Wayne	1955-1968 1983-1991
	1907-1908	· •	
Stanger, A.E.	1919-1922	Sutton, Gertrude	1991-1996
Stanger, Marilyn Stark, John F	1985-1986	Suydam, Eli S.	1890-1894
Stark, John F.	1899-1901	Swan, George	2001
Starr, Clyde	1941-1942	Swanger, S.A.	1890-1893
Stebbins, Naomi E.	1957-1962	Swank, Gladys	1965-1968
Steele, James E.	1903-1904	Sweeney, Bruce L.	1971-1974
Steele, Ralph J.	1987-1996	Sweet, W.N.	1915-1916
Steenson, Nellie C.	1943-1944	Sweetser, Lewis	1901-1902,1905-1906
Steger, Herm	1987-1992	Swenson, Leon H.	1965-1968
Steinkopf, Harold	1927-1928	Swenson, Royal	1945-1946
Stennett, W. Clinton	1991-1994	Swift, Owen	1923-1924

mouse of hepre	bennetiveb (continu	cu)	
Swisher, Perry	1953-1958,1975-1976	Trillhaase, Martin B.	1981-1984
Symour, Walter R.	1917-1918	Trotter, Frank E.	1915-1916
Takasugi, Pat	2009-2012	Troy, Caroline	2014-2016
Talboy, Walter E.	1923-1932,1935-1936	Trujillo, Janet	2012-2016
Tapper, W.J.	1925-1930	Tucker, Ed	1939-1940
Tarnagin, M.L.	1921-1922	Tucker, Tim	1983-1989
Tate, David G.	1939-1942,1947-1950	Tueller, Ed	1939-1940
Taylor, A.E.	1925-1926	Tufts, Leland	1947-1948
Taylor, Bryan E.	1941-1946	Turk, Joe R.	1935-1938
Taylor, C.G.	1941-1942	Turner, Ed J.	1893-1894
Taylor, David A.	1911-1914	Turner, Frank D.	1929-1932
Taylor, E.T.	1923-1932	Turner, Fred J.	1905-1906
Taylor, Edith	1947-1948	Turner, Harry B.	1957-1964
Taylor, Ira J.	1931-1934,1939-1940	Turner, W.H.	1933-1934
Taylor, LaVaughn	1945-1946,1959-1960	Twilegar, Ron J.	1975-1976
Taylor, S.D.	1907-1908	Tyer, W.H.	1919-1920
Taylor, Sam F.	1909-1910	Tyler, Ed	1939-1940
Taylor, W. Wm.	1915-1916	Tyler, J.W.	1915-1918
Taylor, W.H.	1909-1910	Ungricht, Wendy A.	1977-1981
Taylor, W.O. "Bill"	1987-2000	Van de Steeg, Geo.	1921-1922
Taylor, Wilford J.	1935-1938,1941-1942	Vance, Charles C.	1895-1896
Terrel, T.F. "Tommy"	1955-1966	Vandenberg, Marvin	1951-1960,1989-1996
Terrell, Robert M.	1911-1912	Vander Woude, John	2006-2008,2010-2016
Thatcher, Henry K.	1917-1918	VanOrden, Julie	2012-2016
Thatcher, John B.	1899-1901	Vaughn, George	1939-1944
Thayn, Steven	2007-2012	Verbeck, Lyell E.	1895-1896
Thomas, Charles D.	1903-1906	Vernon, Paul	1947-1954
Thomas, D. Cornell	1982-1984	Vetter, Jesse	1943-1954
Thomas, John R.	1897-1898	Vickers, Deanna	1987-1992
Thomas, Lorenzo R.	1895-1896	Vieselmeyer, Ron	1989-1990
Thomas, R.E.	1919-1924	Vincent, Larry R.	1987-1992
Thomason, Lewis M.	1925-1928	Vincent, Wilbur D.	1943-1948,1951-1952
Thompson, Clarence E.		Waddoups, T.C.	1935-1936,1939-1950
Thompson, Frank M.	1931-1932	Wagner, Joe N.	1967-1980
Thompson, James M.	1909-1910	Waite, John C.	1897-1898
Thompson, Jeff	2008-2016	Walker, Charles H.	1937-1938
Thompson, L.A.	1919-1920	Walker, Chas. H.	1911-1912
Thompson, Robert C.	1911-1912	Walker, J.P.	1921-1922
Thompson, William L.	1895-1896	Walker, Joseph W.	1979-1981
Thoreson, Edward	1925-1926	Walker, Kent S.	1977-1978
Thornburg, L.H.	1935-1936	Walker, William A.	1895-1896
Thorne, Oliver J.	1917-1918	Wallace, F.H.	1947-1948
Thornton, W.C.	1933-1938	Wallentine, Christian	1897-1900
Thrailkill, L.W.	1915-1916	Walters, Edward A.	1901-1902
Tibbitts, Wayne E.	1969-1982	Walton, Fred	1955-1966
Tilman, Fred	1991-2004	Wanick, Chas. L.	1911-1912
Timm, William D.	1905-1906	Ward, LaVell G.	1953-1954
Tippets, John H.	1988-2000	Ward-Engelking, Janie	
Toomer, Harold R.	1931-1932	Waring, Ira S.	1895-1896
Trail, Tom	1997-2012	Warner, Floyd	1947-1948
Transtrum, Ola	1917-1918	Warnick, Charles	1913-1914
Tregoning, Margot	1967-1972	Waters, J.A.	1915-1916,1921-1922
Triesch, Peter	1901-1902	Waters, Julius S.	1897-1898
, - 5001	1,01 1,01		10,, 10,0

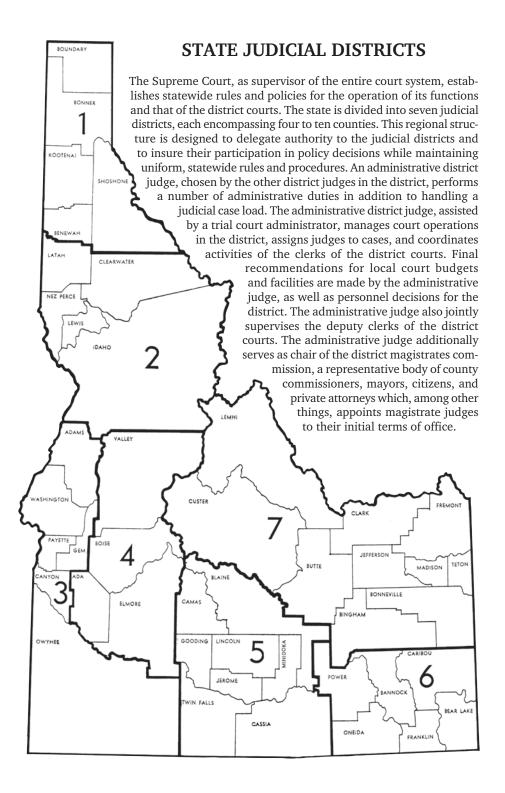
incluse of hope			
Watson, Larry C.	1997-1999	Willis, Henry	1903-1904
Wearne, Roger	1913-1914	Wills, Richard "Rich"	2002-2016
Weaver, I.A.	1939-1946	Willoughby, James M.	1909-1910
Weaver, Lawrence J.	1907-1908	Wilson, Arthur	1939-1940,1943-1953
Webb, Jay L.	1967-1970	Wilson, Ben F.	1933-1936
Webb, M.N.	1915-1916	Wilson, C.B.	1923-1932,1935-1936
Webster, Bill	1957-1962	Wilson, Henry G.	1911-1912
Webster, James O.	1905-1906,1909-1910	Wilson, Reil E.	1897-1898
Webster, James W.	1907-1910	Winchester, Lyman	1973-1986
Weeks, Cecil	1919-1922	Gene	1775-1700
Welsh, Thomas	1917-1918	Winder, Don	1967-1968
Werner, Albert E.	1903-1904	Windship, F.M.	1909-1910
Wesche, Percival A.	1973-1980	Winkler, Charles	1951-1964
Wessels, Martin J.	1907-1908	Wintrow, Melissa	2014-2016
Wessels, Tony	1955-1968	Wodward, James	1909-1910
West, Harry T.	1907-1908	Wolfe, Guy W.	1925-1926
Westcott, W. Rex	1947-1948	Wolters, Albert	1895-1896
Westerberg, Russell A.		Wood, Fred	2006-2016
Westerlund, B.A.	1949-1950	Wood, JoAn E.	1983-2014
Westfall, Frank L.	1951-1958	Wood, John J.	1911-1912
Wheeler, Cameron	1997-2002	Wood, Thomas B.	1939-1946
Wheeler, Earl L.	1957-1958	Woodings, Hollli	2013-2014
Wheeler, Jr., Ralph	1973-1976	Woodward, Frank E.	1915-1916
Wherry, Benjamin	1963-1964	Workman, Louis E.	1893-1894,1897-1898
Whiffin, C.W.	1903-1904	Worthen, Paul W.	1969-1974,1977-1978
,	1963-1966,1971	,	1909-1974,1977-1978 1913-1914
White, Alfred L. White, Carrie H.	,	Wright, Chas.	
,	1919-1920	Wright, Gustavus J.	1905-1906
White, Fred	1903-1904	Wright, Junius B.	1897-1898
White, Eugene "Gino"	1987-1994	Wright, Mary A.	1899-1901
White, J.C.	1901-1902	Wright, S.B.	1939-1940
White, Rush J.	1925-1932	Wright, Silas L.	1933-1936,1939-1942
White, Willard	1907-1908	Wright, Wally	1991-1994
White, Sr., Albert	1937-1938	Wyatt, D.J.	1925-1926
	1923-1924,1927-1930	Wyman, Frank T.	1895-1896,1907-1908
Whitlow, W.W.	1939-1944	Yates, John E.	1901-1902
Whitman, E.D.	1919-1920	Yearian, Emma R.	1931-1932
Whitney, J.F.	1925-1928	Yearian, Gilbert F.	1893-1894,1901-1902
Whittier, R.M.	1953-1954	Yorgensen, Soren	1919-1920
Whittle, Cyril M.	1937-1938	York, George W.	1915-1916
Whittle, Perry D.	1935-1936	Yost, C. Robert	1957-1960
Whitworth, Herbert K.	1961-1962	Young, D.L.	1917-1922
Wickberg, Ralph H.	1953-1956	Young, Darwin L.	1977-1981
Wickham, R.E.	1917-1918	Young, Gary F.	2001-2002
Widdison, J.H.	1933-1934	Young, James D.	1895-1896
Wilde, Gayle Ann	1987-1996	Young, Merlin S.	1953-1954
Willes, R.S.	1949-1954	Young, Norman H.	1895-1896
Williams, Arnold	1937-1942	Young, Jr., R.H. "Bill"	1949-1956
Williams, Edward V.	1963-1972	Youngblood, Rick D.	2012-2016
Williams, Luke	1923-1926	Youngkin, Walter	1931-1932
Williams, Stanley J.	1999-2000	Ziemann, Dan	1941-1942
Williams, W.J.	1923-1924	Zimmermann, Christian	
Williams, William S.M			
	1/0/ 1/00		

Judicial Branch



Idaho Supreme Court

Photo courtesy of Bill Farnsworth



IDAHO COURTS

Idaho's court system today is recognized as a model for other states. Constitutional amendments in the early 1960's gave the Idaho Supreme Court management authority over the trial courts, firmly establishing the Supreme Court's rule making powers and providing a method of supervising trial operations. The judicial

Supreme Court

The history of the Supreme Court of Idaho begins with the history of the Idaho Territory. Idaho was made a territory in 1860 and the first Justices of the Territorial Supreme Court were appointed by President Abraham Lincoln. When Idaho became a state in 1890, the Constitution provided for three Justices. By an amendment in 1919, the number of Justices was fixed at five, composed of a Chief Justice and four Justices. That is the present size of the Court.

The Supreme Court of Idaho is the State's court of last resort. The Court hears appeals from final decisions of the district courts, as well as from orders of the Public Utilities Commission and the Industrial Accident Commission. It has original jurisdiction to hear claims against the state and to issue writs of review, mandamus, prohibition, and habeas corpus, and all writs necessary for complete exercise of its appellate jurisdiction. The Court may also review decisions of the Court of Appeals upon petition of the parties or its own motion. For the convenience of litigants, the Idaho Supreme Court is one of the few "circuit riding" supreme courts in the country, and holds terms of court in Boise, Coeur d'Alene, Moscow, Lewiston, Pocatello, Rexburg, Idaho Falls, Caldwell and Twin Falls.

The Supreme Court is also responsible for the administration and supervision of the trial courts and Court of Appeals, as well as the operations of the Administrative Office of the Courts, the combined Supreme Court and Court of Appeals Clerk's Office and the State Law Library. The latter operations are located, along with the reform efforts which culminated on January 11, 1971, streamlined Idaho's trial courts by consolidating the various probate, justice and municipal courts into a general jurisdiction District Court, with a division for special types of actions. Thus unified, Idaho's court system is one of the nation's most modern in design.

Justices' offices and courtroom, in the Supreme Court Building in Boise.

The Justices of the Supreme Court are elected at large, on a non-partisan ballot, for a term of six years with their terms being staggered so continuity on the Court will be maintained. A candidate for Justice must be a qualified elector and a duly qualified attorney-at-law. The Chief Justice is selected by a majority of the members of the court to serve a four year term, with the responsibility of presiding over the Court activities during this term.

Since the primary judicial work of the Idaho Supreme Court consists of hearing appeals and motions, procedures in the Supreme Court are much different from those in the trial courts. The appellant, usually the losing party in the trial court, attempts to convince the Supreme Court that error was committed in the court below, and that judgment against him or her is erroneous. The respondent, usually the winning party below, argues that the judgment below was correct. No witnesses are heard at a regular session of the Court and there is no jury.

A case on appeal is presented to the Court upon the record of a lower court or administrative agency and upon the briefs and arguments of attorneys for the parties. The briefs are the written explanations of the appellants' and respondents' versions of the case prepared by their attorneys. During the sessions, attorneys for the parties present their arguments and the Justices of the Court may ask questions on their own if they feel that a particular point of law needs clarifying.

239

Court of Appeals

The Idaho Court of Appeals hears appeals from the district courts which are assigned by the Supreme Court. While review of decisions of the Court of Appeals may be sought from the Supreme Court, the Supreme Court is not required to grant

The district court is the trial court of general jurisdiction. A magistrate division exercises limited jurisdiction. The magistrate division, in turn, has a small claims department. While individual judges may serve either in district court cases or magistrate division cases, it is one integrated court.

The district court judges have original jurisdiction in all cases and proceedings. They may issue extraordinary writs, and may also hear appeals from the magistrate division, and certain agencies and boards. There are 42 district court judges, who sit in each of the 44 counties. They are Idaho attorneys, elected by nonpartisan ballot within the judicial district in which they serve. Each district court judge is served by a court reporter who makes a record of all proceedings and testimony in a case.

Judges of the magistrate division may hear civil cases where the amount of damages requested does not exceed \$10,000; proceedings in a forcible entry, forcible detainer and unlawful detainer; for the limited enforcement and foreclosure of common law and statutory liens on real or personal property; proceedings in the

Administrative Director of the Courts

The Administrative Director of the Courts, acting under the supervision and direction of the Chief Justice of the Supreme Court, has a number of statutory duties which are specified in Idaho Code Section 1-612, including collecting statistical information about court operations, reporting the need for assistance in the handling of pending cases in the trial courts, preparing an annual report for the Supreme Court and Governor, examining the administrative and business methods and systems employed in the offices of the judges, clerks and other offices of the courts, and making recommendations to the Supreme Court for the improvement the appeal. In most cases, decisions by the Court of Appeals are final.

The Court of Appeals has four judges who review cases as a panel. While chambered in Boise, the judges may hear appeals arguments anywhere in the state.

Trial Courts

probate of wills and the administration of estates of decedents and incapacitated persons; juvenile proceedings; criminal misdemeanor offenses; proceedings to prevent the commission of crimes; may issue warrants for the arrest or for searches and seizures; and may conduct preliminary hearings to determine probable cause on felony complaints.

There are 87 magistrate judges, with at least one magistrate judge resident within each county. Magistrate judges also hear small claims cases. These are minor civil cases where \$4,000 or less is involved. The small claims department is designed to provide a quick, inexpensive solution to such claims, including cases to recover possession of personal property up to a value of \$4,000. No attorneys are allowed in small claims cases, nor are there jury trials. Appeals from small claims decisions are taken to a lawyer magistrate judge. Additionally, seven district trial court administrators assist the Administrative District Judge and the Administrative Director of the Courts with the administration of the district court.

of the judicial system. The Supreme Court prescribes the following additional duties to be performed under the supervision and direction of the Chief Justice, which include:

- 1. Compile and prepare the annual judicial appropriations request for consideration and approval by the Court;
- 2. Develop and administer judicial training seminars and educational programs for the judges and court clerks of Idaho.
- 3. Review and recommend to the Court calendar management policies.

Advise the news media and the 4. public of official functions of the Court and matters of general interest concerning the courts in

Idaho.

5. Liaison for the court system as a whole with the legislature.

Supreme Court Clerk

The constitutional office of the Clerk of the Supreme Court performs a variety of important tasks for the judiciary. The clerk's office administers the processing of appeals, special writs, petitions, and provides other clerical functions of the Supreme Court and the Court of Appeals. The Supreme Court Clerk manages the calendars of both appellate courts, maintains an automated register of actions, which assures proper flow of cases and distribution of final opinions. The Supreme Court Clerk's Office is a

The Idaho State Law Library was established in 1869 under an Idaho territorial statute. It is operated by the State Law Librarian and is open to the public. The Law Library is a research library not a lending library, that is widely used by the judiciary, public officials, lawyers, students, researchers and the general public. The state law library contains more than 130,000 bound volumes and thousands of pamphlets and unbound publications. In addition, the library

Judicial Council

The Idaho Judicial Council is empowered by statute to nominate to the Governor persons for appointments to vacancies in the Supreme Court, Court of Appeals, and district courts. It may make recommendations to the Supreme Court for the removal, discipline and retirement of judicial officers. It is comprised of seven members: the Chief Justice of the Supreme Court, who is chairman, a district court judge and two lawyers appointed by the governing board of the Idaho bar with the consent of the state senate and three non-attorney members appointed by the Governor with the consent of the senate. Sitting in its disciplinary capacity, the Council may investigate complaints against justices, court of appeals judges or judges of the district courts or magistrate divisions, and in appropriate cases it may valuable resource to district court clerks in providing assistance and advice regarding the preparation of the clerk's record and other relevant documents associated with an appeal of a trial court decision. The publication of the Idaho Reports is coordinated by the Supreme Court Clerk's office. Opinions of both the Supreme Court and the Court of Appeals are posted on the internet within 24 hours of their release, these opinions can be found at: www.isc. idaho.gov/judicial.html

State Law Library is a depository for U.S. government publications.

The bound volume collection includes the reported cases of all federal and state courts of last resort, the statutes and session laws for each of the 50 states, together with some statutes and case reports of other English-speaking peoples. The State Law Library offers access to automated legal research tools such as WESTLAW and LEXIS. The internet address for the State Law Library is www.isll.idaho.gov/

recommend to the Supreme Court the removal, discipline or retirement of a justice, judge, or magistrate judge. For additional information contact:

Robert G. Hamlin, Executive Director; Website: www2.state.id.us/ijc

Administrative Director and Court Staff

Supreme Court Building, 451 W. State, Boise 83720-0101

Administrative Director-Patricia Tobias Director of Court Management - Janica Bisharat, Staff Attorney - Cathy Derden 947-7490

A complete directory can be found at: http://isc.idaho.gov/files/judicial directory.pdf



Chief Justice of the Idaho Supreme Court Roger S. Burdick

Justice Burdick received his Bachelor's of Science degree in Finance from the University of Colorado in 1970 and graduated from the University of Idaho School of Law with a Juris Doctorate in 1974. From 1970 to 1971, he worked as a bank examiner with the Department of Finance. From 1974 to 1980, he worked with the law firm of Webb, Pike, Burton & Carlson in Twin Falls, Idaho, then as Deputy Prosecuting Attorney in Ada County, and finally as a partner with the law firm of Hart and Burdick, in Jerome, Idaho.

While with Hart and Burdick from 1976 to 1980, he served as a Public Defender in Camas, Lincoln,

Jerome and Gooding Counties, as well as a general law practice. In November 1980, he was elected as Prosecuting Attorney for Jerome County. From September 1981 to September 1993, he served as Magistrate Judge in Jerome County. During that time, he was appointed the first Magistrate Member of the Idaho Judicial Council, President of Idaho Magistrate Association and Chairman of Juvenile Rules Committee, and served on numerous other committees.

In September 1993, he was appointed District Judge in Twin Falls County and has served on various Idaho Supreme Court advisory committees, including Chairman of I.A.R. 32 Rules Committee. He again served on the Idaho Judicial Council from 1995 to 2001 as the District Court member. He served as President of the District Judges Association from 2001 to 2003. In 2001, he was assigned to preside over the Snake River Basin Adjudication.

In January 2001, he was appointed the Administrative Judge for the Fifth Judicial District. Finally, in August, 2003 he was appointed to be the fifty-third Justice of the Idaho Supreme Court by Governor Dirk Kempthorne. He was reelected to that position in 2004 and in 2010. Judge Burdick was elected Chief Justice in 2011.

Salary: \$137,000

Idaho Supreme Court Justice Daniel T. Eismann

Justice Eismann was raised in Owyhee County and graduated in 1965 from Vallivue High School near Caldwell, Idaho. He enrolled at the University of Idaho, and in 1967 he left the University to enlist in the United States Army. He served two consecutive tours of duty in Vietnam where, as a crew chief/door gunner on a Huey gunship, he was awarded two purple hearts for being wounded in combat and three medals for heroism.

After being honorably discharged from the military, he returned to the University of Idaho where he received his undergraduate degree and then graduated cum laude from law school in 1976. After practicing law for ten years, Justice Eismann was appointed as the Magistrate Judge in Owyhee



County. As a magistrate judge, he was a member of the Region III Council for Children and Youth; he helped create Children's Voices, Inc., an organization to recruit, train and oversee guardians ad litem to represent the interests of neglected and abused children in court proceedings; he organized and served upon a community diversion board to handle outside the judicial system first-time juvenile offenders who committed minor crimes; and he chaired the Canyon County Juvenile Justice Task Force.

In 1995, he was appointed as a district judge in Ada County. Convinced that there must be a more effective way to deal with the burgeoning drug problem, Justice Eismann began working to set up a drug court in Ada County. In 1998, Ada County was awarded a federal grant, and the drug court began receiving participants in February 1999. Justice Eismann presided over that drug court until just prior to taking office as a Justice of the Idaho Supreme Court. The Ada County Drug Court has proved effective in reducing recidivism and getting addicts off drugs so that they can restore their lives, rebuild their family relationships, and become productive members of the community. In 1998, the other district judges elected Justice Eismann as the Administrative District Judge for the Fourth Judicial District, consisting of Ada, Boise, Elmore, and Valley Counties. While a district judge, he also served on the Ada County Domestic Violence Task Force.

In 2000, the people of Idaho elected Justice Eismann to the Idaho Supreme Court, where he began serving on January 2, 2001. He also serves as chair of the statewide Drug Court and Mental Health Court Coordinating Committee, and has served on and chaired various other Supreme Court committees. He is a member and past-president of the Boise Chapter of the Inns of Court and has served on the boards of the Idaho State Bar Lawyers Assistance Program, which provides assistance to lawyers with substance abuse or mental health problems, and of the Idaho Law Foundation. He also served as co-chair of Idaho Partners Against Domestic Violence and on the Criminal Justice Commission, and is a member of the Law Advisory Council for the University of Idaho College of Law. Justice Eismann served as the Chief Justice of the Idaho Supreme Court from August 1, 2007, to July 31, 2011, and he also served on the Board of Directors for the Conference of Chief Justices. In 2009, he was inducted into the National Association of Drug Court Professionals Stanley M. Goldstein Hall of Fame, and in 2013 he received the Faith, Family, and Freedom Award from the God & Country Association, Inc.

Salary: \$135,000



Idaho Supreme Court Justice Joel Horton

Joel Horton was born in Nampa, Idaho in 1959. He graduated from Borah High School in Boise before attending the University of Washington. He received a B.A. in Political Science in 1982 and his J.D. from the University of Idaho College of Law in 1985.

Justice Horton practiced law in Lewiston for one year before marrying future Ada County Magistrate Carolyn Minder and moving to Twin Falls. He was a deputy prosecuting attorney in Twin Falls from 1986 - 1988. He worked as a criminal deputy with the Ada County Prosecutor for three years before becoming a Deputy Attorney General in 1991. He returned to the Ada County Prosecutor's Office in 1992, serving as a deputy criminal prosecutor until 1994.

In 1994, Justice Horton was appointed Ada County magistrate, serving as a family law judge until his appointment to the district court in 1996 by Governor Phil Batt. He served as a district judge until his appointment to the Idaho Supreme Court. In September of 2007, Governor C. L. "Butch" Otter appointed Justice Horton to succeed Justice Linda Copple Trout. Justice Horton was re-elected to his current term in 2014.

Salary: \$135,000

Idaho Supreme Court Justice Jim Jones

Justice Jim Jones is an Idaho native, who grew up on his family's farm in Eden. He attended his first year of college at Idaho State University in Pocatello (1960-61), transferring to the University of Oregon in Eugene, where he received a Bachelor of Arts Degree in Political Science in 1964. He attended Northwestern University School of Law in Chicago, receiving a Juris Doctor Degree in 1967.

Justice Jones served as an artillery officer in the U.S. Army, including a 13-month tour in Vietnam. He was honorably discharged as a captain in August, 1969. In addition to a number of combat decorations, Justice Jones received an Army Commendation Medal for his civic action work with an orphanage




run by the Cao Dai Church in Tay Ninh Province, Vietnam.

Justice Jones served as legislative assistant to former U.S. Senator Len B. Jordan for three years, commencing in 1970. He started a law practice in Jerome in 1973 and maintained it until he was elected as Idaho Attorney General in 1982. Justice Jones served two elected terms as Attorney General. Following the completion of his second term, he established a private law practice in Boise, which he maintained until being elected to the Idaho Supreme Court in 2004. Justice Jones was re-elected to his current term in 2010.

Justice Jones has served as a member of the board of Magic Valley Rehabilitation Services in Twin Falls (1975-1978), the advisory committee for Boise State Radio (1995-2000), the Idaho Vietnam Veterans Leadership Program (1983-1986), chairman of the Special Committee on Governmental Ethics, Lobbying and Political Campaign Financing (1987), chairman of the Attorney General's Advisory Committee on Gasoline Pricing (1999), General Counsel of the Better Business Bureau Inc., Serving Southwest Idaho and Eastern Oregon (1995-2004), and Army Reserve Ambassador for Idaho (2002-2003). He received the Torch of Liberty Award from the Anti-Defamation League of B'nai B'rith in 1987 and the Idaho Water Statesman of 1990 Award from the Idaho Water Users' Association. During his tenure as Idaho Attorney General, he argued three cases before the United States Supreme Court.

Justice Jones is married to Boise author, Kelly Jones. They have three children, Katherine Montgomery, Jon Edes, and Kristi MacDonald, as well as eight grandchildren.

Salary: \$135,000



Idaho Supreme Court Justice Warren E. Jones

Justice Warren E. Jones is an Idaho native who was born in Montpelier, Idaho in 1943. He attended grade school in Ogden, Utah, spending summers with his grandparents on a farm in Burley, Idaho. He attended high school at Butte County High School in Arco, Idaho, graduating as valedictorian in 1961. He then attended the College of Idaho in Caldwell, Idaho, where he received his B.A. degree, Magnum Cum Laude, in political science in 1965. He then attended the University of Chicago Law School where he received his J.D. degree in 1968. After his second year of law school, he received a Ford Foundation Fellowship for advanced study in criminal law and procedure at Northwestern University School of Law

in Chicago. Following graduation from the University of Chicago in 1968, he returned to Idaho to work as a law clerk in 1968-1970 for the Honorable Joseph J. McFadden, Chief Justice of the Idaho Supreme Court. Justice Jones joined the law firm of Eberle, Berlin, Kading, Turnbow, McKlveen & Jones in 1970 where he later became the firm's senior litigator and a member of the American Board of Trial Advocates, specializing in litigation of all types, including negligence, products liability, professional malpractice and commercial litigation. For 37 years with the Eberle Berlin firm, Justice Jones tried over 122 jury cases to a verdict in 38 of the State's 44 counties.

In July, 2007, he was appointed to be the 55th Justice of the Idaho Supreme Court by Governor C.L. "Butch" Otter. He was elected to his current term in 2008.

Salary: \$135,000

Supreme Court Justices 1891 – 2015

First Position

Name / Party	Term of Office	Remarks
Sullivan, Isaac N. (R)	01/05/1891 to 01/01/1917	Elected 1890, 1892, 1898, 1904, 1910
Rice, John C. (NP)	01/01/1917 to 01/01/1923	Elected 1916
Lee, William E.	01/01/1923 to 01/17/1930	Elected 1922, 1928; resigned 01/17/2013
McNaughton, W.F.(R)	01/10/1930 to 12/31/1931	Appointed; resigned 12/31/1931
Leeper, Robert D. (D)	01/02/1932 to 12/19/1932	Appointed; died in office
Wernette, N.D. (D)	02/10/1933 to 01/07/1935	Appointed
Ailshie, James F.	01/01/1935 to 05/27/1947	Elected 1934, 1940, 1946; died in office
Hyatt, Paul W.	08/30/1947 to 03/01/1949	Appointed; resigned 03/01/1949
Keeton, William D.	03/30/1949 to 01/04/1959	Appointed; elected 1952
Knudson, E.T.	01/05/1959 to 12/31/1965	Elected 1958, 1964; resigned 12/31/1965
Spear, Clay V.	01/01/1966 to 10/21/1971	Appointed; elected 1970; resigned 10/21/1971
Bakes, Robert E.	12/30/1971 to 02/01/1993	Appointed; elected 1976, 1982, 1988; resigned 02/01/1993
Silak, Cathy R.	02/25/1993 to 12/31/2000	Appointed; elected 1994
Eismann, Daniel T.	01/01/2001 to present	Elected 2000, 2006, 2012

Second Position

Huston, Joseph W. (R)	01/05/1891 to 01/07/1901	Elected 1890, 1894
Stockslager, Charles (D)	01/07/1901 to 01/07/1907	Elected 1900
Stewart, George H. (R)	01/07/1907 to 09/25/1914	Elected 1906, 1912; died in office
Budge, Alfred (R)	11/28/1914 to 01/03/1949	Appointed; elected 1918, 1924, 1930, 1936, 1942
Porter, James W.	01/03/1949 to 12/09/1959	Elected 1948, 1954; died in office
Joseph J. McFadden	12/18/1959 to 09/30/1982	Appointed; elected 1960, 1966, 1972, 1978; resigned 09/30/1982
Huntley, Robert C., Jr.	10/01/1982 to 08/07/1989	Appointed; elected 1984; resigned 08/07/1989
Boyle, Larry	08/22/1989 to 03/31/1992	Appointed; elected 1990; resigned 03/31/1992
Trout, Linda Copple	09/01/1992 to 08/31/2007	Appointed; elected 1996, 2002
Horton, Joel	09/18/2007 to present	Appointed; elected 2008, 2014

Supreme Court Justices (cont.)

Third Position

Name / Party	Term of Office	Remarks
Morgan, John T. (R)	01/05/1891 to 01/04/1897	Elected 1890
Quarles, Ralph P. (P-D)	01/04/1897 to 01/05/1903	Elected 1896
Ailshie, James F. (R)	01/05/1903 to 07/20/1914	Elected 1902, 1908
Truitt, Warren (R)	09/14/1914 to 01/04/1915	Appointed
Morgan, William M. (NP)	01/04/1915 to 01/03/1921	Elected 1914
Dunn, Robert N. (R)	01/03/1921 to 01/17/1925	Elected 1920; died in office
Taylor, Herman H. (R)	01/03/1925 to 02/22/1929	Appointed; elected 1926; died in office
Varian, Bertram S. (R)	03/04/1929 to 01/02/1933	Appointed
Morgan, William M. (D)	01/02/1933 to 10/16/1942	Elected 1932, 1938; died in office
Dunlap, S. Ben	12/31/1942 to 01/01/1945	Appointed
Miller, Bert H.	01/01/1945 to 12/21/1948	Elected 1944; resigned 12/21/1948
Taylor, C.J.	03/30/1949 to 01/06/1969	Appointed; elected 1950, 1956, 1962
Donaldson, Charles R.	01/06/1969 to 10/09/1987	Elected 1968, 1974, 1980, 1986; died in office
Johnson, Byron	02/01/1988 to 01/03/1999	Appointed; elected 1992
Kidwell, Wayne	01/04/1999 to 12/31/2004	Elected 1998
Jones, Jim	01/03/2005 to present	Elected 2004, 2010
Fourth Position*		
McCarthy, Charles P. (R)	01/03/1921 to 01/05/1925	Elected 1920
Givens, Raymond L. (R)	01/05/1925 to 01/03/1955	Elected 1924, 1930, 1936, 1942, 1948
Anderson, Donald B.	01/03/1955 to 12/16/1956	Elected 1954; died in office
McQuade, Henry F.	12/22/1956 to 03/17/1976	Appointed; elected 1960, 1966, 1972; resigned 03/17/1976
Bistline, Stephen	05/20/1976 to 12/01/1994	Appointed; elected 1978, 1984, 1990; resigned 12/01/1994

Fifth Position*

Schroeder, Gerald F.

Jones, Warren

Lee, William A. (R)	01/03/1921 to 09/07/1926	Elected 1920; died in office
Lee, T. Bailey (R)	10/04/1926 to 01/02/1933	Appointed; elected 1926
Holdon, Edwin M.	01/02/1933 to 07/17/1950	Elected 1932, 1938, 1944
Thomas, Darwin W.	01/01/1951 to 11/22/1954	Elected 1950; died in office
Smith, E.B.	12/10/1954 to 01/06/1969	Appointed; elected 1956, 1962
Shepard, Allan G.	01/06/1969 to 05/27/1989	Elected 1968, 1974, 1980, 1986; died in office
McDevitt, Chas. F.	08/31/1989 to 08/31/1997	Appointed; elected 1992; resigned 08/31/1997
Walters, Jesse R.	09/02/1997 to 07/31/2003	Appointed; elected 1998; resigned 07/31/2003
Burdick, Roger S.	08/01/2003 to present	Appointed; elected 2004, 2010

01/20/1995 to 07/31/2007

06/26/2007 to present

Appointed; elected 1996, 2002

Appointed; elected 2008, 2014

* Fourth and fifth positions were added to the Supreme Court by constitutional amendment in 1920. Note: Judges were elected on nonpartisan ballots from 1913 to 1918, and from 1934 to date.

Idaho Court of Appeals

Chief Judge John M. Melanson

Judge John M. Melanson is a 1966 graduate of Blackfoot High School, a 1978 graduate of Idaho State University (B.B.A.), and a 1981 graduate of the University of Idaho College of Law (J.D.). He is a U.S. Army veteran having served in Vietnam with the 9th Infantry Division as a hovercraft operator. He practiced law in Buhl, Idaho, from 1981 through 1994. He received the Idaho State Bar Pro Bono Publico Award in 1994. In 1995, he was appointed Magistrate Judge for Lincoln County, a position in which he served until December 2000 when Governor Kempthorne appointed him District Judge for the Fifth Judicial District with chambers in Minidoka County. He was elected to that position



in 2002 and reelected 2006. The Idaho Supreme Court appointed him presiding judge of the Snake River Basin Adjudication in 2003. In 2009, he was appointed to the Idaho Court of Appeals by Governor Otter. He was elected to an additional term in 2012. He resides in Boise with his wife Pamela.

Salary: \$132,000

Term Expires: January 2019

Judge David W. Gratton

Judge Gratton was born and raised in Emmett, Idaho. He attended Boise State University, graduating in 1982 with a B.A. in political science. Judge Gratton received a Juris Doctor from the University of Idaho, College of Law in 1985. He served as an intern law clerk for Ninth Circuit Judge J. Blaine Anderson in 1984 and law clerk to United States District Court Judge Harold L. Ryan from 1985 to 1987. Judge Gratton joined the law firm of Evans Keane LLP in 1987, becoming a partner in 1993, until his appointment to the Idaho Court of Appeals in 2009. He and his wife, Robin, have three children, John (deceased), Kevin and Breanne.

Salary: \$130,000



Term Expires: January 2019



Judge Sergio A. Gutierrez

Judge Gutierrez earned a Bachelor of Arts degree, cum laude, in Elementary Education from Boise State University and a Juris Doctor degree from the University of California, Hastings Law School.

As a young lawyer, Judge Gutierrez practiced in southwest Idaho. In November of 1993, Governor Cecil D. Andrus appointed him as a district judge. He was then twice elected to retain this position by the voters and also served as Administrative District Judge in the Third Judicial District. Governor Dirk Kempthorne appointed Judge Gutierrez to serve on the Idaho Court of Appeals beginning in January 2002, and he subsequently has been elected to serve two full terms.

Salary: \$130,000

Term Expires: January 2021



Judge Karen L. Lansing

Judge Lansing was born and raised in Clearwater County, Idaho. She received a B.A. degree in Political Science from the University of Idaho in 1972. She was employed by the Idaho Personnel Commission as a personnel analyst in 1972 and 1973, and served as a planner in the Idaho State Planning Agency from 1973 to 1975. Judge Lansing received a Juris Doctor degree from the University of Washington in 1978. After serving as an assistant city attorney for the City of Boise in 1978 and 1979, she joined the Boise-based law firm of Hawley Troxell Ennis & Hawley in 1979, becoming a partner in 1985. She was appointed to the Court of Appeals in June 1993, and was elected for additional terms in 1998, 2004, and 2010. She

served several terms as Chief Judge of the Court and has been appointed to numerous Supreme Court committees, including the Appellate Rules Committee, the Judicial Recruitment Committee, and the Evidence Rules Advisory Committee, which she chairs.

Salary: \$130,000

Term Expires: January 2017

Court of Appeals Judges 1982 – 2015

Created in 1980, funded in 1981, and began operation on January 4, 1982

First Position		
Name / Party	Term of Office	Remarks
Walters, Jesse R.	01/04/1982 to 09/02/1997	Appointed 1982; elected 1984, 1990, 1996; appointed to Idaho Supreme Court 09/02/1997
Schwartzman, Alan	10/02/1997 to 01/15/2002	Appointed; resigned 01/15/2002
Gutierrez, Sergio A.	01/16/2002 to present	Appointed; elected 2002, 2008, 2014
Second Position		
Burnett, Donald	01/04/1982 to 01/16/1990	Appointed 1982; elected 1986; resigned 01/16/1990
Silak, Cathy R.	09/01/1990 to 02/25/1993	Appointed; elected 1992; appointed to Idaho Supreme Court 02/25/1993
Lansing, Karen	06/07/1993 to present	Appointed; elected 1998, 2004, 2010
Third Position		
Swanstrom, Roger	01/04/1982 to 01/31/1993	Appointed 1982; elected 1988; resigned 01/31/1993
Perry, Darrel R.	08/06/1993 to 09/29/2009	Appointed; elected 1994, 2000, 2006; resigned 09/30/2009
Melanson, John M.	09/30/2009 to present	Appointed; elected 2012
Fourth Position		
Gratton, David W.	01/05/2009 to present	Appointed to newly added seat 2009; elected 2012

Idaho Black History Museum

Photo Courtesy of Idaho Tourism



Administrative District Judges

First Judicial District

Lansing Haynes PO Box 9000 Coeur d'Alene, ID 83816-9000

Second Judicial District

Jeff M. Brudie Nez Perce County Courthouse PO Box 896 Lewiston, ID 83501

Third Judicial District

Bradley Ford 1115 Albany Street Caldwell, ID 83605

Fourth Judicial District

Timothy Hansen Ada County Courthouse 200 W. Front Street Boise, ID 83702-7300

Fifth Judicial District

G. Richard Bevan PO Box 126 Twin Falls, ID 83303-0126

Sixth Judicial District

Stephen Dunn 624 E. Center, Room 220 Pocatello, ID 83201

Seventh Judicial District

Darren Simpson 501 N. Maple #310 Blackfoot, ID 83221-1700

Trial Court Administrators

First Judicial District

Karlene Behringer PO Box 9000 Coeur d'Alene, ID 83816-9000

Second Judicial District

Jay Gaskill Nez Perce County Courthouse PO Box 896 Lewiston, ID 83501

Third Judicial District

Dan Kessler Canyon County Courthouse 1115 Albany Street Caldwell, ID 83605

Fourth Judicial District

Larry D. Reiner Ada County Courthouse 200 W. Front Street Boise, ID 83702-7300

Fifth Judicial District

Linda Wright Twin Falls County Courthouse PO Box 126 Twin Falls, ID 83303-0126

Sixth Judicial District

Suzanne H. Johnson Bannock County Courthouse 624 E. Center, Room 220 Pocatello, ID 83201

Seventh Judicial District

Burton W. Butler Bonneville County Courthouse 501 N. Maple #310 Blackfoot, ID 83221-1700

District Court Judges

First Judicial District

Lansing Haynes - Administrative Judge	PO Box 9000, Coeur d'Alene, ID 83816
Barbara Buchanan	215 South 1st Ave., Sandpoint, ID 83864
Richard Christensen	PO Box 9000, Coeur d'Âlene, ID 83816
Fred M. Gibler	PO Box 527, Wallace, ID 83873
John T. Mitchell	PO Box 9000, Coeur d'Alene, ID 83816
Benjamin Simpson	PO Box 9000, Coeur d'Alene, ID 83816

Second Judicial District

Jeff M. Brudie - Administrative Judge	PO Box 896, Lewiston, ID 83501
Gregory FitzMaurice	320 W. Main St., Grangeville, ID 83530
Jay Gaskill	PO Box 896, Lewiston, ID 83501
John R. Stegner	PO Box 8068, Moscow, ID 83843

Third Judicial District

Bradley Ford - Administrative Judge	1115 Albany St., Caldwell, ID 83605
Molly Husky	1115 Albany St., Caldwell, ID 83605
Juneal Kerrick	1115 Albany St., Caldwell, ID 83605
Christopher Nye	1115 Albany St., Caldwell, ID 83605
Thomas Ryan	1115 Albany St., Caldwell, ID 83605
George W. Southworth	1115 Albany St., Caldwell, ID 83605
Susan Wiebe	1130 3rd Ave. N., Payette, ID 83661

Fourth Judicial District

Timothy Hansen - Administrative Judge	200 W. Front St., Boise, ID 83702
Deborah A. Bail	200 W. Front St., Boise, ID 83702
Cheri C. Copsey	200 W. Front St., Boise, ID 83702
Richard Greenwood	200 W. Front St., Boise, ID 83702
Steven Hippler	200 W. Front St., Boise, ID 83702
Samuel Hoagland	200 W. Front St., Boise, ID 83702
Melissa Moody	200 W. Front St., Boise, ID 83702
Thomas F. Neville	200 W. Front St., Boise, ID 83702
Lynn Norton	200 W. Front St., Boise, ID 83702
Patrick Owen	200 W. Front St., Boise, ID 83702
Jason Scott	200 W. Front St., Boise, ID 83702

Fifth Judicial District

G. Richard Bevan - Administrative Judge	PO Box 126, Twin Falls, ID 83303
Jonathan Brody	PO Box 368, Rupert, ID 83350
John K. Butler	233 W. Main St., Jerome, ID 83338
Michael Crabtree	1459 Overland Ave., Burley, ID 83318
Robert Elgee	201 2nd Ave S., Ste 110, Hailey, ID 83333
Randy Stoker	PO Box 126, Twin Falls, ID 83303
Eric Wildman	PO Box 2707, Twin Falls, ID 83303

Sixth Judicial District

Stephen Dunn - Administrative Judge	624 E. Center, Rm. 220, Pocatello, ID 83201
Mitchell Brown	PO box 775, Soda Springs, ID 83276
Robert C. Naftz	624 E. Center, Rm. 220, Pocatello, ID 83201
David C. Nye	624 E. Center, Rm. 220, Pocatello, ID 83201

Seventh Judicial District

Darren Simpson - Administrative Judge	501 N. Maple, #310, Blackfoot, ID 83221
Gregory Moeller	PO Box 389, Rexburg, ID 83440
Bruce Pickett	605 N. Capital Ave., Idaho Falls, ID 83402
Alan Stephens	210 Courthouse Way, Ste. 120, Rigby, ID 83442
Joel Tingey	605 N. Capital Ave., Idaho Falls, ID 83402
Dane Watkins, Jr.	605 N. Capital Ave., Idaho Falls, ID 83402

Magistrate Judges

First Judicial District

riist suule	la District	
County	Name	Address
Benewah	Patrick R. McFadden	701 College Ave., St. Maries, ID 83861
Bonner	Debra A. Heise	215 S. 1st Ave., Sandpoint, ID 83864
Bonner	Lori Meulenberg	215 S. 1st Ave., Sandpoint, ID 83864
Boundary	Justin W. Julian	PO Box 419, Bonners Ferry, ID 83805
Kootenai	Robert Caldwell	PO Box 9000, Coeur d'Alene, ID 83816
Kootenai	James Combo	PO Box 9000, Coeur d'Alene, ID 83816
Kootenai	Anna Eckhart	PO Box 9000, Coeur d'Alene, ID 83816
Kootenai	Clark Peterson	PO Box 9000, Coeur d'Alene, ID 83816
Kootenai	James Stow	PO Box 9000, Coeur d'Alene, ID 83816
Kootenai	Scott L. Wayman	PO Box 9000, Coeur d'Alene, ID 83816
Shoshone	Daniel J. McGee	700 Bank St., Wallace, ID 83873
Second Ju	dicial District	
Clearwater	Randall W. Robinson	PO Box 586, Orofino, ID 83544
Idaho	Jeff P. Payne	320 W. Main, Grangeville, ID 83530
Latah	John Judge	PO Box 8068, Moscow, ID 83843
Lewis	Stephen L. Calhoun	510 Oak St., Rm. 1, Nezperce, ID 83543
	cial District	
Adams	John Meienhofer	DO Doy 49 Council ID 92612
		PO Box 48, Council, ID 83612
Canyon	Gary D. DeMeyer F. Randall Kline	1115 Albany St., Caldwell, ID 83605 1115 Albany St., Caldwell, ID 83605
Canyon		
Canyon	Frank Kotyk	1115 Albany St., Caldwell, ID 83605
Canyon	Jerold W. Lee	1115 Albany St., Caldwell, ID 83605
Canyon	Dayo O. Onanubosi	1115 Albany St., Caldwell, ID 83605
Canyon	Debra A. Orr	120 9th Ave. S., Nampa, ID 83651
Canyon	James A. (J.R.) Schiller	1115 Albany St., Caldwell, ID 83605
Gem	Tyler D. Smith	414 E. Main, Rm. 300, Emmett, ID 83617
Owyhee	Dan Grober	PO Box 128, Murphy, ID 83650
Payette	Robert Jackson	1130 3rd Ave. N., Rm 106, Payette, ID 83661
Payette	Brian Lee	1130 3rd Ave. N., Rm 106, Payette, ID 83661
Washington		485 E. 3rd St., Weiser, ID 83672
	licial District	
Ada	Christopher M. Bieter	200 W. Front St., Boise, ID 83702
Ada	James Cawthon	200 W. Front St., Boise, ID 83702
Ada	Russell A. Comstock	200 W. Front St., Boise, ID 83702
Ada	Andrew Ellis	200 W. Front St., Boise, ID 83702
Ada	Laurie Fortier	200 W. Front St., Boise, ID 83702
Ada	Theresa Gardunia	200 W. Front St., Boise, ID 83702
Ada	William Harrigfeld	6300 W. Denton, Boise, ID 83704
Ada	John Hawley	200 W. Front St., Boise, ID 83702
Ada	Joanne Kibodeaux	200 W. Front St., Boise, ID 83702
Ada	Cathleen MacGregor Irby	200 W. Front St., Boise, ID 83702
A .1 .	D! J D M!1	COOLINE Deuten Deine ID 00704

6300 W. Denton, Boise, ID 83704

6300 W. Denton, Boise, ID 83704

200 W. Front St., Boise, ID 83702 200 W. Front St., Boise, ID 83702

Ada

Ada Ada

Ada

David D. Manweiler Lynette McHenry

Carolyn M. Minder

Michael Oths

Magistrate Judges (cont.)

County	<u>Name</u>	Address	
Ada	Michael J. Reardon	200 W. Front St., Boise, ID 83702	
Ada	Daniel Steckel	200 W. Front St., Boise, ID 83702	
Ada	L. Kevin Swain	200 W. Front St., Boise, ID 83702	
Ada	Diane Walker	200 W. Front St., Boise, ID 83702	
Ada	Thomas P. Watkins	200 W. Front St., Boise, ID 83702	
Boise	Roger Cockerille	PO Box 126, Idaho City, ID 83631	
Elmore	David C. Epis	150 S. 4th E., Mountain Home, ID 83647	
Elmore	George Hicks	150 S. 4th E., Mountain Home, ID 83647	
Valley	Monty Berecz	PO Box 1350, Cascade, ID 83611	
	cial District		
Blaine	Jennifer Haemmerle	201 2nd Ave. S., Ste. 106, Hailey, ID 83333	
Camas	Daniel Dolan	PO Box 430, Fairfield, ID 83327	
Cassia	Mick Hodges	1459 Overland Ave., Burley, ID 83318	
Cassia	Blaine Cannon	1459 Overland Ave., Burley, ID 83318	
Gooding	Casey U. Robinson	PO Box 477, Gooding, ID 83330	
Jerome	Thomas H. Borresen	233 W. Main St., Jerome, ID 83338	
Lincoln	Mark A. Ingram	PO Drawer A, Shoshone, ID 83352	
Minidoka	Rick Bollar	PO Box 368, Rupert, ID 83350	
Twin Falls	Roger Harris	PO Box 126, Twin Falls, ID 83303	
Twin Falls	Calvin Campbell	PO Box 126, Twin Falls, ID 83303	
Twin Falls	Thomas Kershaw	PO Box 126, Twin Falls, ID 83303	
Sixth Judi	cial District		
Bannock	Scott Axline	624 E. Center, Ste. 220, Pocatello, ID 83201	
Bannock	Rick Carnaroli	624 E. Center, Ste. 220, Pocatello, ID 83201	
Bannock	Thomas W. Clark	624 E. Center, Ste. 220, Pocatello, ID 83201	
Bannock	Bryan K. Murray	624 E. Center, Ste. 220, Pocatello, ID 83201	
Bannock	Steven Thomsen	624 E. Center, Ste. 220, Pocatello, ID 83201	
Bear Lake	R. Todd Garbett	PO Box 190, Paris, ID 83261	
Caribou	David R. Kress	PO Box 775, Soda Springs, ID 83276	
Franklin	Eric Hunn	39 W. Oneida, Preston, ID 83263	
Oneida	David L. Evans	10 Court St., Malad, ID 83252	
Power	Paul Laggis	543 Bannock, American Falls, ID 83211	
Seventh Ju	udicial District		
Bingham	Ryan W. Boyer	501 N. Maple, #402, Blackfoot, ID 83221	
Bingham	Scott H. Hansen	501 N. Maple, #402, Blackfoot, ID 83221	
Bonneville	Steven A. Gardner	605 N. Capital Ave., Idaho Falls, ID 83402	
Bonneville	Michelle Mallard	605 N. Capital Ave., Idaho Falls, ID 83402	
Bonneville	L. Mark Riddoch	605 N. Capital Ave., Idaho Falls, ID 83402	
Butte	Ralph Savage	PO Box 171, Arco, ID 83213	
Clark	Penny Stafford	605 N. Capital Ave., Idaho Falls, ID 83402	
Custer	Charles L. Roos	PO Box 385, Challis, ID 83226	
Fremont	Gilman Gardner	151 W. 1st N., Rm. 15, St. Anthony, ID 83445	
Jefferson	Robert Crowley	210 Courthouse Way, Ste. 120, Rigby, ID 83442	
Lemhi	Stephen J. Clark	206 Courthouse Dr., Salmon, ID 83467	
Madison	Mark S. Rammell	PO Box 389, Rexburg, ID 83440	
Teton	Jason Walker	89 N. Main St., Ste. 5, Driggs, ID 83422	



County Government



Teton County Courthouse

Photo courtesy of Chi Melville

COUNTIES

The primary unit of local government in Idaho is the county. Counties are political subdivisions of the state and serve as an administrative arm of state government in providing services required by state law, such as law enforcement, welfare, and road maintenance. In addition, counties have, in recent years, tended to take on functions of a quasi-municipal character providing urban services such as planning and zoning, water supply and sewage disposal — functions that have traditionally been provided by incorporated cities.

The organization of county government is uniform throughout the state's fortyfour counties; however, this uniformity may change due to a 1994 constitutional amendment that allows for optional forms of county government. The legislature has developed enabling legislation that provides for the optional forms that are available to Idaho's counties. Citizens in the counties have the opportunity to decide whether they want to continue with the current form of government or change to another form.

For further information on Idaho counties, contact: Idaho Association of Counties, 700 W. Washington PO Box 1623 Boise, ID 83701 Phone: (208)345-9126 Website: www.idcounties.org

COUNTY OFFICIALS

• The County Clerk, Assessor, Prosecuting Attorney, Treasurer, Coroner and Sheriff are elected for four year terms.

• County Commissioners are elected for terms of two and four years with their terms being staggered.

CITIES

Cities are voluntarily organized and may be incorporated under the general laws of the state by the people living within their boundaries. Cities are not primarily an administrative arm of state government but are local units which, for the most part, perform functions that are exclusively local.

Since 1967, all incorporated places in the state are designated simply as "cities" with no further classification. The constitution authorizes the legislature to enact general laws that apply to all cities in the state. There are 200 incorporated cities in Idaho ranging in population from 185,787 in Boise to 10 at Warm River in Fremont County.

Three Idaho cities, Boise, Lewiston, and Bellevue were granted charters from the territorial legislature rather than incorporate under the general laws of the state which govern all other cities. Boise, in 1961, and Lewiston, in 1969, abandoned their charters and joined Idaho's other cities under the general law governing municipal corporations. Bellevue, located in Blaine County, remains the only city in the state with a territorial charter. The town does not operate under the State Municipal Code, and the state legislature must approve any changes to the charter including annexations.

Most Idaho cities operate under a mayor-council form of government, but all cities have the option to adopt a councilmanager plan (where a professionally trained city manager administers the dayto-day needs) if they so desire. Only three cities, Lewiston, Twin Falls and McCall, utilize the council-manager form. On June 26, 1985, residents of the city of Pocatello voted to change to a mayor-council form after nearly thirty-five years under a councilmanager system.

An extensive list of city officials may be obtained from: Association of Idaho Cities 3100 S. Vista Ave, Ste 310 Boise ID 83705 Phone: (208) 344-8594 Website: http://www.idahocities.org/

TAXING DISTRICTS

Other local units of government in Idaho include school districts, numerous road districts, cemetery districts, fire protection districts, irrigation districts, junior college districts and other singlepurpose taxing units. All of these units have limited taxing powers but are required to certify their requirements to the county commissioners who must include these needs in the collections made by county tax collectors.



Big Lost Lake

Photo courtesy of Alfred Hagen

CHAPTER 6: County Government





ADA COUNTY

www.adaweb.net

Established December 22, 1864 with its county seat at Boise. Named for Ada Riggs, the first white child born in the area and the daughter of H.C. Riggs, one of the founders of Boise and a member of the Idaho Territorial Legislature. Boise became the capital of Idaho in 1865.

County Seat: BoisePopulation: 392,365Address: 200 W. Front St.Area: 1,060 square milesBusiness Hours: 8:00 am to 5:00 pm

Assessor Clerk Commissioner District 1 Commissioner District 2 Commissioner District 3 Coroner Prosecuting Attorney Sheriff Treasurer Robert McQuade (R) Christopher Rich (R) Jim Tibbs (R) Rick Yzaguirre (R) David L. Case (R) Dotti Owens (R) Jan M. Bennetts (R) Gary Raney (R) Vicky McIntyre (R) (208) 287-7201 (208) 287-6887 (208) 287-7000 (208) 287-7000 (208) 287-7000 (208) 287-5556 (208) 287-7700 (208) 577-3303 (208) 287-6801



ADAMS COUNTY

www.co.adams.id.us

Established March 3, 1911 with its county seat at Council. Named for John Adams, the second President of the United States. The Council valley was a meeting place for the Nez Perce and Shoshoni Indian tribes.

County Seat: CouncilPopulation: 3,976Address: 201 Industrial AveArea: 1,370 square milesBusiness Hours: 8:00 am to 5:00 pm

Assessor	Stacey Swift Dreyer (R)	(208) 253-4271
Clerk	Sherry Ward (R)	(208) 253-4561
Commissioner District 1	Joe Holmes (R)	(208) 741-0971
Commissioner District 2	Michael Paradis (R)	(208) 253-4561
Commissioner District 3	William Brown (R)	(208) 347-2290
Coroner	Susan Warner (R)	(208) 253-3461
Prosecuting Attorney	Matthew Faulks (R)	(208) 253-6896
Sheriff	Ryan Zollman (R)	(208) 253-4228
Treasurer	Christy Wilson (R)	(208) 253-4123



BANNOCK COUNTY www.co.bannock.id.us

Established March 6, 1893 from part of Bingham County, with its county seat at Pocatello. Named for the Bannack Indians, the first inhabitants of the area, whose name was spelled Bannock by early settlers.

County Seat: PocatelloPopulation: 82,839Address: 624 E Center StreetArea: 1,148 square milesBusiness Hours: 8:00 am to 5:00 pm

Assessor Clerk Commissioner District 1 Commissioner District 2 Commissioner District 3 Coroner Prosecuting Attorney Sheriff Treasurer Jared Stein (D) Robert Poleki (D) Karl E. Anderson (R) Steve Hadley (R) Howard Manwaring (R) Kim Quick (D) Stephen Herzog (D) Lorin Nielsen (D) Radene Barker (D) (208) 236-7260 (208) 236-7368 (208) 236-7211 (208) 236-7211 (208) 236-7210 (208) 243-1328 (208) 236-7280 (208) 236-7123 (208) 236-7220



Assessor Clerk Commissioner District 1 Commissioner District 2 Commissioner District 3 Coroner Prosecuting Attorney Sheriff Treasurer

BEAR LAKE COUNTY

www.bearlakecounty.info

Established January 5, 1875 with its county seat at Paris. Named for Bear Lake, which lies half in Idaho and half in Utah. In 1863 the first permanent settlement was at Paris, established by forty Mormon families who came in wagons, in ox carts and on foot over very difficult terrain from Cache Valley, Utah.

County Seat: ParisPopulation: 5,986Address: 7 East Center StreetArea: 1,050 square milesBusiness Hours: 8:30 am to 5:00 pm

Lynn Lewis (R)	(208) 945-2155
Cindy Garner (R)	(208) 945-2212
Bradley Jensen (R)	(208) 945-2678
Rex Payne (R)	(208) 847-2050
Vaughn Rasmussen (R)	(208) 847-3053
Chad Walker (R)	(208) 885-9035
Steven Wuthrich (R)	(208) 945-1438
Brent Bunn (R)	(208) 945-2121
Tricia Poulsen (R)	(208) 945-2130



Assessor Clerk Commissioner District 1 Commissioner District 2 Commissioner District 3 Coroner Prosecuting Attorney Sheriff Treasurer

BENEWAH COUNTY

Established January 23, 1915, with its county seat at St. Maries, by an act of the state legislature from the southern part of Kootenai County. Named for a Coeur d'Alene Indian chief. Some settlement began after the completion of the Mullan Road in 1860, but most settlers came to the area after the discovery of gold near St. Maries in 1880.

County Seat: St. MariesPopulation: 9,285Address: 701 W College Ave.Area: 787 square milesBusiness Hours: 9:00 am to 5:00 pm

Donna Spier (R) Deanna Bramblett (D) Jack Buell (D) Phillip Lampert (R) N.L. "Bud" McCall (D) Ronald Hodge (D) Douglas Payne (D) David Resser (R) Sara Sexton (D) (208) 245-2821
(208) 245-3212
(208) 245-2234
(208) 245-2234
(208) 245-2234
(208) 245-2611
(208) 245-2564
(208) 245-2555
(208) 245-2421



BINGHAM COUNTY

www.co.bingham.id.us

Established January 13, 1885, with its county seat at Blackfoot, from the east and north parts of Oneida County. Named by Territorial Governor William M. Bunn for his friend Henry Harrison Bingham, a Pennsylvania Congressman. Fremont County was carved out of Bingham in 1893, Bonneville in 1911, Power in 1913, and Butte in 1917.

County Seat: BlackfootPopulation: 45,607Address: 501 N. Maple StreetArea: 2,183 square milesBusiness Hours: 8:00 am to 5:00 pm

Assessor Clerk Commissioner District 1 Commissioner District 2 Commissioner District 3 Coroner Prosecuting Attorney Sheriff Treasurer

Ronald Simmons (R)	(208) 782-3016
Pamela W. Eckhardt (R)	(208) 782-3160
Mark Bair (R)	(208) 782-3010
Whitney Manwaring (R)	(208) 782-3011
Lad Carter (R)	(208) 782-3012
Michael Gardner (R)	(208) 782-3153
Cleve Colson (R)	(208) 782-3101
Craig Rowland (R)	(208) 782-3047
Tanna Beal (R)	(208) 782-3092



Assessor Clerk Commissioner District 1 Commissioner District 2 Commissioner District 3 Coroner Prosecuting Attorney Sheriff Treasurer

BLAINE COUNTY www.co.blaine.id.us

Established March 5, 1895 with Hailey as the county seat. Named for James G. Blaine, U.S. Secretary of State (1889-1892) under President Benjamin Harrison. The area was first explored in 1818 by Donald MacKenzie.

County Seat: HaileyPopulation: 21,376Address: 206 1st Avenue S.Area: 2,655 square milesBusiness Hours: 9:00 am to 5:00 pm

Valdi Pace (D) JoLynn Drage (D) Lawrence Schoen (D) Jacob Greenberg (D) Angenie McCleary (D) Russ Mikel (R) Jim Thomas (D) Gene Ramsey (R) John David Davidson (R) (208) 788-5535 (208) 788-5531 (208) 788-5500 (208) 788-5500 (208) 788-5500 (208) 578-1000 (208) 788-5545 (208) 788-5551 (208) 788-5530



BOISE COUNTY

www.boisecounty.us

Established February 4, 1864 with its county seat at Idaho City. Named for the Boise River, which was named by French-Canadian explorers and trappers for the great variety of trees growing along its banks. The Boise Basin, in which Idaho City lies, was one of the richest gold mining districts in the nation after the discovery of gold in 1862. At its peak in the 1860s and 1870s Idaho City was for a time the largest city in the Northwest. It was this great influx of people that led to the establishment of the Idaho Territory.

County Seat: Idaho CityPopulation: 7,028Address: 419 Main StreetArea: 1,908 square milesBusiness Hours: 8:00 am to 5:00 pm

Assessor Clerk Commissioner District 1 Commissioner District 2 Commissioner District 3 Coroner Prosecuting Attorney Sheriff Treasurer

Chris Juszczak (R)
Mary Prisco (R)
Roger Jackson (R)
Alan Ward (R)
Vicki Wilkins (R)
Pamela Garlock (R)
Ian Gee (R)
Ben Roeber (R)
April Hutchings (R)

(208) 392-4415 (208) 392-4431 (208) 392-4384 (208) 462-3439 (208) 392-4431 (208) 392-4411 (208) 392-4415 (208) 392-4411 (208) 392-4441



BONNER COUNTY www.co.bonner.id.us

Established February 21, 1907 with its county seat at Sandpoint. It was named for Edwin L. Bonner, who in 1864 established a ferry on the Kootenai River where the town of Bonners Ferry is located. The ferry became an important site in emigrant travel between Walla Walla to the placer and quartz mines in British Columbia.

County Seat: Sandpoint Population: 40,877 Address: 215 South First Ave. Area: 1,737 square miles Business Hours: 9:00 am to 5:00 pm

Assessor Clerk Commissioner District 1 Commissioner District 2 Commissioner District 3 Coroner Prosecuting Attorney Sheriff Treasurer Jerry Clemons (R) Michael Rosedale (R) Glen Bailey (R) Todd Sudick (R) Cary Kelly (R) Kathryn Rose (R) Louis Marshall (R) Daryl Wheeler (R) Cheryl Piehl (R) (208) 265-1440
(208) 265-1437
(208) 265-1438
(208) 265-1438
(208) 265-1438
(208) 263-6714
(208) 263-6714
(208) 263-8417
(208) 265-1433



Assessor Clerk Commissioner District 1 Commissioner District 2 Commissioner District 3 Coroner Prosecuting Attorney Sheriff Treasurer

BONNEVILLE COUNTY

www.co.bonneville.id.us

Established February 7, 1911 by the state legislature from the north and east parts of Bingham County. Named for Capt. B.L.E. Bonneville, of the U.S. Army, who explored throughout the Snake River area in the 1830s. A settlement developed at the site of the Eagle Rock ferry on the Snake River in 1864, this settlement was to be known as Idaho Falls after 1891.

County Seat: Idaho Falls Population: 104,234 Address: 605 N. Capital Ave. Area: 1,897 square miles Business Hours: 8:00 am to 5:00 pm

Blake Mueller (R)	
Ronald Longmore (R)	
Roger Christensen (R)	
Dave Radford (R)	
Lee Staker (R)	
Rick Taylor (R)	
Daniel Clark (R)	
Paul Wilde (R)	
Mark Hansen (R)	

(208) 529-1350 (208) 529-1350 (208) 529-1350 (208) 529-1350 (208) 529-1350 (208) 533-6999 (208) 529-1350

(208) 529-1375

(208) 529-1350



Assessor Clerk Commissioner District 1 Commissioner District 2 Commissioner District 3 Coroner Prosecuting Attorney Sheriff Treasurer

BOUNDARY COUNTY www.boundarycountyid.org

Established January 23, 1915 with its county seat at Bonners Ferry. It was so named because it borders Canada on the north, Washington on the west, and Montana on the east as well as Bonner County on the south.

County Seat: Bonners Ferry Population: 10,972 Address: 6452 Kootenai Street Area: 1,277 square miles Business Hours: 9:00 am to 5:00 pm

David Ryals (R)	(208) 267-3301
Glenda Poston (R)	(208) 267-2242
LeAlan Pinkerton (R)	(208) 267-7723
Walt Kirby (R)	(208) 267-7723
Dan Dinning (R)	(208) 267-7723
Mick Mellett (D)	(208) 267-2146
John "Jack" Douglas (R)	(208) 267-7545
Greg Sprungl (R)	(208) 267-3151
Sue Larson (R)	(208) 267-3291



Assessor Clerk Commissio Commissio Commissio Coroner Prosecuting Sheriff Treasurer

BUTTE COUNTY

Established February 6, 1917 with its county seat at Arco. It was named for the buttes that rise from the Snake River plain and served as landmarks to trappers and pioneers who traveled through the area. The first white men in the region were thought to be Donald MacKenzie and his Northwest Fur Company trappers in 1818.

County Seat: Arco Population: 2,891 Area: 2,237 square miles Address: 248 W. Grand Ave. Business Hours: 9:00 am to 5:00 pm

	Laurie Gamett (R)	(208) 527-8288
	Shelly Shaffer (R)	(208) 527-3021
oner District 1	Seth Beal (R)	(208) 527-3137
oner District 2	Rose Bernal (R)	(208) 604-4033
oner District 3	Brian Harrell (R)	(208) 767-3511
	Tara Beard Persons (W/I)	(208) 530-2005
ng Attorney	Steve Stephens (R)	(208) 527-3458
	Wes Collins (R)	(208) 527-8553
	Lori Beck (R)	(208) 527-3047



CAMAS COUNTY

Established February 6, 1917 with its county seat at Fairfield. Named for the lily-like plant found in this area with an edible bulb used as a staple food by Indians and as hog fodder by settlers.

County Seat: FairfieldPopulation: 1,117Address: 501 Soldier RoadArea: 1,077 square milesBusiness Hours: 8:30 am to 5:00 pm

Assessor Clerk Commissioner District 1 Commissioner District 2 Commissioner District 3 Coroner Prosecuting Attorney Sheriff Treasurer Lynn McGuire (R) Korri Blodgett (R) Barbara McMurdo (R) Ron Chapman (R) Kenneth Backstrom (R) Wesley Walker (R) Matt Pember (R) David Sanders (R) Gayle Bachtell (R) (208) 764-2370 (208) 764-2242 (208) 764-2211 (208) 764-2671 (208) 764-2613 (208) 358-2651 (208) 764-2251 (208) 764-2259 (208) 764-2126



CANYON COUNTY

www.canyoncounty.org

Established on March 7, 1891 with its county seat at Caldwell. Current sources attribute the name to the canyon of the Boise River near Caldwell. However, both John Rees and Vardis Fisher believed it named for the Snake River Canyon, which forms a natural boundary for the county. The Hudson's Bay Company established Fort Boise in 1834, near what is now Parma, but abandoned it in 1855. Emigrants traveled through Canyon County on the Oregon Trail.

County Seat: CaldwellPopulation: 188,923Address: 1115 AlbanyArea: 603 square milesBusiness Hours: 8:00 am to 5:00 pm

Assessor Clerk Commissioner District 1 Commissioner District 2 Commissioner District 3 Coroner Prosecuting Attorney Sheriff Treasurer Gene Kuehn (R) Chris Yamamoto (R) Steven Rule (R) Tom Dale (R) Craig Hanson (R) Vicki DeGeus-Morris (R) Bryan Taylor (R) Kieran Donahue (R) Tracie Lloyd (R) (208) 454-7431 (208) 454-7337 (208) 454-7507 (208) 454-7507 (208) 454-7503 (208) 454-7523 (208) 454-7391 (208) 454-7510 (208) 454-7355



CARIBOU COUNTY www.co.caribou.id.us

Established February 11, 1919 with its county seat at Soda Springs, the last county in Idaho to be created. Named for the Caribou Mountains, which in turn are named for Cariboo Fairchild, who had taken part in the gold rush in the Cariboo region of British Columbia in 1860. He discovered gold in this region two years later. This area was on the routes of the earliest explorers, fur trappers and Oregon Trail emigrants. Thousands of emigrants passed through the present site of

Soda Springs, so named for the many effervescent natural springs in the area.

County Seat: Soda SpringsPopulation: 6,963Address: 159 S. MainArea: 1,799 square milesBusiness Hours: 9:00 am to 5:00 pm

Assessor
Clerk
Commissioner District 1
Commissioner District 2
Commissioner District 3
Coroner
Prosecuting Attorney
Sheriff
Treasurer

Aaron Cook (R)
Denise Horsley (R)
Phil Christensen (R)
Earl Somesen (R)
Mark Mathews (R)
F. Duayne Sims (R)
S. Douglas Wood (R)
Ric Anderson (R)
Angie Mendehall (R)

(208) 547-4749 (208) 547-4324 (208) 547-4324 (208) 547-4324 (208) 547-4324 (208) 547-4324 (208) 547-3742 (208) 547-1930 (208) 547-2561 (208) 547-3726



CASSIA COUNTY

www.cassiacounty.org

Established February 20, 1879 with its county seat at Albion. The county boundaries were later reduced in 1913 by the creation of Twin Falls and Power counties. The county seat was changed to Burley on November 5, 1918. Named for Cassia Creek, which was named for one of two words: cajeaux, peasant French for raft; or James John Cazier, member of the LDS Church and of the Mormon Battalion, later a colorful captain of an emigrant train, whose name was corrupted

to Cassia. Locally it is also believed that the name is derived from the name of a plant.

County Seat: Burley	Population: 22,952	
Address: 1459 Overland Ave.	Area: 2,577 square miles	
Business Hours: 8:30 am to 5:00 pm		

Assessor Clerk Commissioner District 1 Commissioner District 2 Commissioner District 3 Coroner Prosecuting Attorney Sheriff Treasurer

0
Joseph Larsen (R)
Paul Christensen (R)
Bob Kunau (R)
Dennis Crane (R)
Craig Rinehart (R)
Doug Abenroth (R)
Jay Heward (R)
Patty Justesen (R)

Dwight Davis (R)

(208) 878-3540 (208) 878-5231 (208) 678-2399 (208) 878-7302 (208) 878-7302 (208) 878-7302 (208) 878-0419 (208) 878-9323 (208) 878-7202



Assessor Clerk Commissioner District 1 Commissioner District 2 Commissioner District 3 Coroner Prosecuting Attorney Sheriff Treasurer

CLARK COUNTY

Established February 1, 1919 with its county seat at Dubois. Named for Sam K. Clark, early settler on Medicine Lodge Creek who became the first state senator from Clark County. The city of Dubois was named for U.S. Senator Fred Dubois, a prominent Idaho political figure in early history.

County Seat: DuboisPopulation: 982Address: 224 W Main StreetArea: 1,764 square milesBusiness Hours: 9:00 am to 5:00 pm

Carrie May (R) Vacant Nick Hillman (R) Gregory Shenton (R) Tod Shenton (R) Brenda Laird (R) Kent Gauchey (I) Bart May (R) Annette Zweifel (R) (208) 374-5404
(208) 390-4531
(208) 374-5274
(208) 374-5813
(208) 351-8852
(208) 523-2000
(208) 374-5403
(208) 374-5455



CLEARWATER COUNTY

www.clearwatercounty.org

Established in February 27, 1911 with its county seat at Orofino. Named for the Clearwater River whose name was translated from the Nez Perce term Koos-Koos-Kai-Kai, describing clear water. In 1805, Lewis and Clark followed an old Indian trail between the north and middle forks of the Clearwater River and met the Nez Perce near the present site of Weippe. Gold was first discovered by E.D. Pierce in 1860 and Pierce City, the oldest mining town in Idaho, came into existence.

County Seat: OrofinoPopulation: 8,761Address: 150 Michigan Ave.Area: 2,488 square milesBusiness Hours: 8:00 am to 5:00 pm

Assessor Clerk Commissioner District 1 Commissioner District 2 Commissioner District 3 Coroner Prosecuting Attorney Sheriff Treasurer

Susan Spencer (R) Carrie Bird (D) Don Ebert (D) John Smith (R) John Allen (D) Vincent Frazier (R) E. Clayne Tyler (R) Chris Goetz (R) Dawn Erlewine (D) (208) 476-7042
(208) 476-5615
(208) 476-3615
(208) 476-3615
(208) 476-3615
(208) 476-4521
(208) 476-5611
(208) 476-4521
(208) 476-5213



CUSTER COUNTY www.co.custer.id.us

Established January 8, 1881 with its county seat at Challis. Named for the General Custer Mine, which was named in honor of General George Custer who died at the Battle of Little Bighorn. Its history begins with fur traders and pathfinders as early as 1824; later in the 1860s and 1870s prospectors and miners came. It contains portions of the Sawtooth, Salmon River, White Cloud, Pioneer, Lost River, and White Knob mountains and contains the highest peaks in the state.

County Seat: Challis Population: 4,368 Address: 801 E Main Ave Area: 4,938 square miles Business Hours: 8:00 am to 5:00 pm

Assessor
Clerk
Commissioner District 1
Commissioner District 2
Commissioner District 3
Coroner
Prosecuting Attorney
Sheriff
Treasurer



(208) 879-3302 (208) 879-2360 (208) 879-4215 (208) 879-2360 (208) 390-2849 (208) 940-1035 (208) 879-4383 (208) 879-2232 (208) 879-2330



ELMORE COUNTY

www.elmorecounty.org

Established February 7, 1889 with its county seat at Rocky Bar. Named for the Ida Elmore Mines, the area's greatest silver and gold producer of the 1860s. The Oregon Trail crossed the Snake River at Three Island Crossing near Glenns Ferry. A station on the Overland Stage route, orginally named Rattlesnake, was moved to the railroad line and became Mountain Home. On February 4, 1891 the county seat was moved to Mountain Home.

County Seat: Mountain Home Population: 27,038 Address: 150 South 4th East Area: 3,103 square miles Business Hours: 9:00 am to 5:00 pm

Assessor Clerk Commissioner District 1 Commissioner District 2 Commissioner District 3 Coroner Prosecuting Attorney Sheriff Treasurer

Ron Fisher (R)	(208) 587-2126
Barbara "Barb" Steele (R)	(208) 587-2130
Franklin "Bud" Corbus (R)	(208) 599-1294
Wesley Wootan (R)	(208) 599-3131
Albert Hofer (R)	(208) 599-1620
Jerry Rost (R)	(208) 587-0612
Kristina Schindele (D)	(208) 587-2144
Rick Layher (R)	(208) 587-3370
Amber Sloan (R)	(208) 587-2138



FRANKLIN COUNTY www.franklincountyidaho.org

Established January 30, 1913 with its county seat at Preston. Named for the first settlement in Idaho, Franklin, which in turn was named for Franklin Richards, an apostle of the Mormon church. The settlement began in Franklin county in 1860 with thirteen families.

County Seat: PrestonPoAddress: 39 W. OneidaArea:Business Hours: 9:00 am to 5:00 pm

Population: 12,786 Area: 667 square miles

Assessor Clerk Commissioner District 1 Commissioner District 2 Commissioner District 3 Coroner Prosecuting Attorney Sheriff Treasurer Jase Cundick (R) Shaunna Geddes (R) Boyd Burbank (R) Scott Workman (R) Dirk Bowles (R) Ron Smellie (R) Vic Pearson (R) David Fryar(R) Jeanette McKay (R) (208) 852-1091 (208) 852-1090 (208) 244-0639 (208) 339-3085 (208) 221-1398 (208) 852-0533 (208) 852-9119 (208) 852-1234 (208) 852-1095



Assessor Clerk Commissioner District 1 Commissioner District 2 Commissioner District 3 Coroner Prosecuting Attorney Sheriff Treasurer

FREMONT COUNTY

www.co.fremont.id.us

Established March 4, 1893 with its county seat at St. Anthony. Named for John C. Fremont, an explorer known as the "Pathfinder" who passed through the area in 1843. The first settlement in the county was Egin Bench in 1879.

County Seat: St. AnthonyPopulation: 13,242Address: 151 West 1st NorthArea: 1,894 square milesBusiness Hours: 9:00 am to 5:00 pm

Kathy Thompson (R) Abbie Mace (R)	(208) 624-7984 (208) 624-7332
Bill Baxter (R)	(208) 624-4271
LeRoy "Lee" Miller (R)	(208) 458-4271
Jordon Stoddard (R)	(208) 624-4271
Bonnie Burlage (R)	(208) 624-4482
Karl Lewies (R)	(208) 624-4418
Len Humphries (R)	(208) 624-4482
J'lene Cherry (R)	(208) 624-3361

County



GEM COUNTY www.co.gem.id.us

Established March 19, 1915 with its county seat at Emmett. Named for the state nickname, "Gem State." Fur trappers were in the area as early as 1818 and Alexander Ross explored Squaw Creek in 1824. Prospectors and miners moved through the county in 1862 in route to the gold rush in the Boise Basin, and by the next year irrigation began along the Payette River.

County Seat: Emmett Population: 16,719 Address: 415 E. Main Street Area: 564 square miles Business Hours: 8:00 am to 5:00 pm

Assessor	Rick Johnston (R)	(208) 365-2982
Clerk	Shelly Tilton (R)	(208) 365-4561
Commissioner District 1	Norvill Bryan Elliott (R)	(208) 365-4561
Commissioner District 2	Bill Butticci (R)	(208) 447-2018
Commissioner District 3	Mark Rekow (R)	(208) 477-2017
Coroner	John Buck (R)	(208) 365-4491
Prosecuting Attorney	Richard Linville (I)	(208) 365-2106
Sheriff	Charles "Chuck" Rolland (R)	(208) 365-3521
Treasurer	Connie Goins (B)	(208) 365-3272
Treasurer	Connie Goins (R)	(208) 365-3272



GOODING COUNTY

www.goodingcounty.org

Established January 28, 1913 with its county seat at Gooding. Named for Frank R. Gooding, pioneer sheep rancher, early mayor of the city of Gooding, later Idaho governor and U.S. Senator. Mountain men and fur traders trapped the Malad River extensively in the early 1800s. Settlers came to the rich agricultural lands of the Hagerman Valley in the 1860s.

County Seat: GoodingPopulation: 15,464Address: 624 Main StreetArea: 733 square milesBusiness Hours: M-TH 7:30 am to 5:30 pm

Assessor Clerk Commissioner District 1 Commissioner District 2 Commissioner District 3 Coroner Prosecuting Attorney Sheriff Treasurer

Mark Bolduc (R)(208Wayne Chandler (R)(208Steve Spence (R)(208Luverene Schull (R)(208) 934-5782) 539-4347) 536-2578) 539-5172) 934-4493) 934-4421
) 934-4421) 934-5673



IDAHO COUNTY www.idahocounty.org

Established February 4, 1864 by the First Idaho Territorial Legislature with its county seat at Florence. In 1861 it had been established as the third county of the Washington Territory. Named for the steamer *Idaho* that was launched June 9, 1860 on the Columbia River and served miners during the gold rush in north Idaho. In 1875 Mount Idaho was named the county seat, in 1902 the county seat was moved to Grangeville following a 10-year struggle between Grangeville and Mount Idaho.

County Seat: GrangevillePopulation: 16,267Address: 320 W. MainArea: 8,503 square milesBusiness Hours: 9:00 am to 5:00 pm

Assessor Clerk Commissioner District 1 Commissioner District 2 Commissioner District 3 Coroner Prosecuting Attorney Sheriff Treasurer

James Zehner (R)
Kathy Ackerman (R)
Skipper Brandt (R)
Mark Frei (R)
Jim Chmelik (R)
Cody Funke (R)
Kirk MacGregor (R)
Doug Giddings (R)
Abbie Hudson (R)

(208) 983-2742 (208) 983-2751 (208) 983-2751 (208) 983-2751 (208) 983-2751 (208) 983-1100 (208) 983-1100 (208) 983-2801



Assessor Clerk Commissioner District 1 Commissioner District 2 Commissioner District 3 Coroner Prosecuting Attorney Sheriff Treasurer

JEFFERSON COUNTY

www.co.jefferson.id.us

Established February 18, 1913 with its county seat at Rigby. Named for Thomas Jefferson, third president of the United States. The first settlers were Mormons who constructed irrigation systems.

County Seat: Rigby Population: 26,140 Address: 210 Courthouse Way Area: 1,106 square miles Business Hours: 9:00 am to 5:00 pm

Colleer Brian F Scott H Jerald I LaVar S Robin I	aylor (R) Casper Poole (R) arnsworth (R) ancock (R) Raymond (R) Summers (R) Dunn (R) Isen (R)	(208) (208) (208) (208) (208) (208)	745-9215 745-7756 745-9222 745-9222 745-9222 663-4630 745-9202 745-9210
Blair O	Dunn (R) lsen (R) e Lund (R)	(208)	745-9202 745-9210 745-9219



JEROME COUNTY www.jeromecounty.id.us

Established February 8, 1919 with its county seat at Jerome. Three sources for the name are commonly given: Jerome Hill, one of the developers of North Side Irrigation Project; his grandson, Jerome Kuhn, Jr.; or his son-in-law, Jerome Kuhn. All were important to the growth of the county.

County Seat: JeromePopulAddress: 300 N. LincolnArea: 605Business Hours: 8:30 am to 5:00 pm

Population: 22,374 Area: 605 square miles

Rick Haberman (R) Assessor (208) 644-2745 Clerk Michelle Emerson (R) (208) 644-2714 Commissioner District 1 Cathy Roemer (R) (208) 644-2702 Commissioner District 2 Charles Howell (R) (208) 644-2701 Commissioner District 3 Roger Morley (R) (208) 644-2703 Gerald Brant (R) Coroner (208) 539-0341 Prosecuting Attorney John Horgan (R) (208) 644-2630 Sheriff Douglas "Doug" McFall (R) (208) 644-2771 Treasurer Tevian Ekren-Kober (R) (208) 644-2720



Assessor Clerk Commissioner District 1 Commissioner District 2 Commissioner District 3 Coroner Prosecuting Attorney Sheriff Treasurer

KOOTENAI COUNTY

www.kcgov.us

Established December 22, 1864 by the Second Territorial Legislature with Seneaquoteen, a trading post below Lake Pend Oreille, as the county seat. Rathdrum replaced Seneaquoteen as county seat in 1881 and Coeur d'Alene replaced Rathdrum in 1908. Named for the Kutenai Indians who inhabited the area when the white man arrived. The word is derived from the Kutenai word meaning "water people."

County Seat: Coeur d'Alene Population: 138,494 Address: 451 Government Way Area: 1,310 square miles Business Hours: 9:00 am to 5:00 pm

Mike McDowell (R)	(208) 446-1500
Jim Brannon (R)	(208) 446-1651
Marc Eberlein (R)	(208) 446-1604
David Stewart (R)	(208) 446-1606
Dan Green (R)	(208) 446-1605
Warren Keene (R)	(208) 446-2199
Barry McHugh (R)	(208) 446-1800
Ben Wolfinger (R)	(208) 446-1300
Steven Matheson (R)	(208) 446-1005



LATAH COUNTY www.latah.id.us

This area was first formed as Lah-Toh County in 1864 with Coeur d'Alene as the county seat. In 1867 the name Lah-Toh was dropped when the area was placed in Nez Perce County. On May 14, 1888 the U.S. Congress created the county as we know it, the 16th Idaho county and the only Idaho county to be created by Congress. Named for Latah Creek, which drains the northwest corner. The name is NezPerce and means "the place of pine trees and pestle," because the Indians found stones here suitable for pulverizing camas

roots, and also found shade under the pine trees in which to work.

County Seat: Moscow Population: 37,244 Address: 522 South Adams Area: 1,077 square miles Business Hours: 8:00 am to 5:00 pm

Assessor Clerk Commissioner District 1 Commissioner District 2 Commissioner District 3 Coroner Prosecuting Attorney Sheriff Treasurer

-	
Patrick Vaughan (D)	(20
Henrianne K. Westberg (D)	(20
Richard Walser (D)	(20
Tom Lamar (D)	(20
Dave McGraw (R)	(20
Cathy Mabbutt (D)	(20
Bill Thompson (D)	(20
Wayne Rausch (R)	(20
Lois Reed (R)	(20

8) 883-5710 8) 883-2249 8) 883-2272 8) 883-2275 8) 883-2271 8) 883-2248 8) 883-2246 8) 882-2216 8) 883-2253



Asses Clerk Com Com Com Coro Prose Sheri Treas

LEMHI COUNTY

www.lemhicountyidaho.org

Established January 9, 1869 with its county seat at Salmon. Named for Fort Lemhi, the L.D.S. Salmon River Mission, which was named for King Lemhi in the Book of Mormon. Lewis and Clark were the first white men in this area.

County Seat: Salmon	Population: 7,963
Address: 206 Courthouse Dr.	Area: 4,571square miles
Business Hours: 8:00 am to 5:00	pm

essor	Jenny Rosin (R)	(208) 756-2815
rk	Terri Morton (R)	(208) 756-2815
nmissioner District 1	Ken MIner (R)	(208) 756-7075
nmissioner District 2	Richard Snyder (R)	(208) 756-0419
nmissioner District 3	John Jakovac (R)	(208) 756-3656
oner	Mike Ernest (R)	(208) 756-2815
secuting Attorney	Paul Withers (R)	(208) 756-2009
riff	Lynn Bowerman (R)	(208) 756-8980
asurer	Mary Ann Heiser (R)	(208) 756-2815



LEWIS COUNTY www.lewiscountyid.us

Established March 3, 1911 with its county seat at Nezperce. Named for Meriwether Lewis of the Lewis and Clark Expedition. The Nez Perce Indians made this area their home and knew no whites until the Lewis and Clark expedition, the expedition spent a month in the Clearwater River Valley near the town of Kamiah on its return from the Pacific Coast in May 1806.

County Seat: Nezperce Address: 510 Oak Street Business Hours: 9:00 am to 5:00 pm

Population: 3,735 Area: 480 square miles

Assessor Clerk Commissioner District 1 Commissioner District 2 Commissioner District 3 Coroner **Prosecuting Attorney** Sheriff Treasurer

Shelley Brian (D) Lisa Winner (D) Greg Johnson (R) Carroll Keith (R) Don Davis (R) Perry Larson (R) Zachary Pall (I) Brian Brokop (D) Pauline Malone (D)

(208) 937-2320 (208) 937-2661 (208) 937-2661 (208) 937-2661 (208) 937-2661 (208) 937-2447 (208) 937-2271 (208) 937-2447 (208) 937-2341



LINCOLN COUNTY

www.lincolncountvid.us

Established March 18, 1895 with its county seat at Shoshone. Lincoln was much larger originally, in 1913 Gooding and Minidoka took about half the original Lincoln County, after the creation of Jerome in 1919, Lincoln was left with only 1,206 square miles. Named for President Abraham Lincoln, the sixteenth president of the United States, under whose administration the Idaho Territory was established.

County Seat: Shoshone Population: 5,208 Address: 111 West B Street Area: 1,206 square miles Business Hours: 8:30 am to 5:00 pm

Assessor Clerk Commissioner District 1 Commissioner District 2 Commissioner District 3 Coroner Prosecuting Attorney Sheriff Treasurer

Linda Jones (R) Brenda Farnworth (R) Cresley McConnell (R) Rebecca Wood (D) Roy Hubert (R) Keith Davis (R) E. Scott Paul (R) Kevin Ellis (R) Ann Youts (R)

(208) 886-2161 (208) 886-7641 (208) 420-2350 (208) 886-7641 (208) 886-7641 (208) 886-2224 (208) 886-2454 (208) 886-2250 (208) 886-7681



Assessor Clerk Commissioner District 1 Commissioner District 2 Commissioner District 3 Coroner Prosecuting Attorney Sheriff Treasurer

MADISON COUNTY

www.co.madison.id.us

Established February 18, 1913 with its county seat at Rexburg. Named for President James Madison, the fourth president of the United States. First settlers in the county were Mormon families from Utah, who built the first irrigation system.

County Seat: RexburgPopulaAddress: 134 E Main StreetArea: 473Business Hours: 9:00 am to 5:00 pm

Population: 37,536 Area: 473 square miles

Shawn Boice (R) Kim Muir (R) Kimber Ricks (R) Jon Weber (R) Todd Smith (R) Rick Davis (R) Sid Brown (R) Roy Klingler (R) Sherry Arnold (R) (208) 356-3071 (208) 359-6200 (208) 313-6585 (208) 390-6128 (208) 313-5035 (208) 313-4800 (208) 356-7768 (208) 356-5426 (208) 359-6217



MINIDOKA COUNTY www.minidoka.id.us

Established January 28, 1913 with its county seat at Rupert. Named directly for the first settlement, Minidoka, a railroad siding. The name is Indian, but the exact meaning is in dispute. Some believe that Minidoka means "well, spring" but there was not a source of water such as a well or spring until 1946. Others say the word is Shoshoni and means "broad expanse," because the broadest portion of the Snake River Plain lies here.

County Seat: Rupert	Population: 20,069
Address: 715 East G Street	Area: 762 square miles
Business Hours: 8:30 am to 5:0	0 pm

Assessor Clerk Commissioner District 1 Commissioner District 2 Commissioner District 3 Coroner Prosecuting Attorney Sheriff Treasurer Max Vaughn (R) Patty Temple (R) Robert Moore (R) Kent McClellan (R) Sheryl Koyle (R) Lucky Bourn (R) Lance Stevenson (R) Eric Snarr (R) Laura Twiss (R) (208) 436-7181 (208) 436-7111 (208) 436-7111 (208) 312-2220 (208) 436-9429 (208) 300-0342 (208) 436-7187 (208) 434-2324 (208) 436-7188



NEZ PERCE COUNTY www.co.nezperce.id.us

Established February 4, 1864 by the Idaho Territorial Legislature with its county seat at Lewiston. Named for the Nez Perce Indians who occupied the area before the white man. Previously established by the Territorial Legislature of Washington in 1861. This was one of the four original Idaho counties in 1863 from which all 44 have been carved. The present boundaries of Nez Perce County were set in 1911. Lewis and Clark were the first white men in the area

in 1805. Lewiston served as the territorial capital for twenty-two months before the capital was moved to Boise.

County Seat: Lewiston Population: 37,536 Address: 1230 Main Street Area: 855 square miles Business Hours: 8:00 am to 5:00 pm

Assessor Clerk Commissioner District 1 Commissioner District 2 Commissioner District 3 Coroner Prosecuting Attorney Sheriff Treasurer Dan Anderson (D) Patty Weeks (D) Robert Tippett (R) Douglas Havens (R) Douglas Zenner (R) Gary Gilliam (D) Daniel Spickler (R) Joe Rodriguez (R) Barbara Fry (D)

(208) 799-3010 (208) 799-3020 (208) 799-3090 (208) 799-3090 (208) 799-3093 (208) 799-3074 (208) 799-3073 (208) 799-3130 (208) 799-3030



ONEIDA COUNTY

www.co.oneida.id.us

Established January 22, 1864 with its county seat at Soda Springs. In 1866 it was moved to Malad City, because of its growth and its location on the stagecoach line and freight road between Corinne, Utah, and the mines in Butte, Montana. Named for Lake Oneida, New York, the area from which most of the early settlers had emigrated.

County Seat: MaladPopulation: 4,286Address: 10 Court StreetArea: 1,202 square milesBusiness Hours: 9:00 to 5:00 pm

Assessor Clerk Commissioner District 1 Commissioner District 2 Commissioner District 3 Coroner Prosecuting Attorney Sheriff Treasurer

Dixie Hubbard (R) Lon Colton (R)	(208) 766-4116 (208) 766-4116
Shellee Smith Daniels (D)	(208) 840-0254
Dale Tubbs (R)	(208) 766-4116
Max Firth (R)	(208) 766-4177
Brad Horsley (R)	(208) 766-5683
Dustin Smith (R)	(208) 766-2201
Jeffery Semrad (R)	(208) 766-2251
Jan Edwards (R)	(208) 766-2962



OWYHEE COUNTY www.owyheecounty.net

Established December 31, 1863 with its county seat at Ruby City. This was the first county to be established by the first Territorial Legislature. In 1867 the county seat was moved to Silver City and in 1934 to Murphy. Named for the river, mountains and mining area explored by Hawaiian fur trappers in 1819-1820. Hawaii and Owyhee are different spellings of the same word. Gold was discovered on Jordan Creek in 1863, and millions of dollars of gold and silver were taken

from the Silver City region until the industry declined in the early 1900s.

County Seat: MurphyPopulation: 11,526Address: 20381 State Hwy 78Area: 7,666 square milesBusiness Hours: 8:30 am to 5:00 pm

Assessor
Clerk
Commissioner District 1
Commissioner District 2
Commissioner District 3
Coroner
Prosecuting Attorney
Sheriff
Treasurer

(208) 495-9866 (208) 495-2421 (208) 495-2421 (208) 495-2421 (208) 495-2421 (208) 869-4266 (208) 495-1153 (208) 495-1154 (208) 495-1158



PAYETTE COUNTY

www.payettecounty.org

Established February 28, 1917 with its county seat at Payette. Named for the Payette River which was named for Francois Payette, a Canadian fur trapper and explorer with the North West Company, who came to this county in 1818. He was the first white man in the area and brought the first cattle. Boomerang, which was named for the log boom on the Payette river, was constructed as a railroad camp in 1883 and later changed its name to Payette.

County Seat: PayettePopulation: 22,623Address: 1130 3rd Avenue N.Area: 403 square milesBusiness Hours: 9:00 am to 5:00 pm

Assessor Clerk Commissioner District 1 Commissioner District 2 Commissioner District 3 Coroner Prosecuting Attorney Sheriff Treasurer

Sharon Worley (R)	
Betty Dressen (R)	
Carol Bruce (R)	
Marc Shigeta (R)	
Larry Church (R)	
Keith Schuller (R)	
Anne-Marie Kelso (R)	
Charles "Chad" Huff (R)	
Donna Peterson (R)	

(208) 642-6012 (208) 642-6000 (208) 642-6000 (208) 642-6000 (208) 642-6000 (208) 452-3377 (208) 642-6096 (208) 642-6006 (208) 642-6004



POWER COUNTY www.co.power.id.us

Established on January 30, 1913 with its county seat at American Falls. Named for the American Falls Power Plant. American Falls was the first settlement in the county and was a frequent camping place on the Oregon Trail. It became a railroad station when the Oregon Short Line was built across southern Idaho.

County Seat: American Falls Address: 543 Bannock Ave. Business Hours: 9:00 am to 5:00 pm

Population: 7,817 Area: 1,442 square miles

Assessor Clerk Commissioner District 1 Commissioner District 2 Commissioner District 3 Coroner Prosecuting Attorney Sheriff Treasurer

Mary Annen (D) Sharee Sprague (R) Ronald Funk (D) William "Bill" Lasley (R) Delane Anderson (R) Mark Rose (R) Rvan Peterson (R) Jim "J.J." Jeffries (D) Deanna Curry (R)

(208) 226-7616 (208) 226-7611 (208) 226-7610 (208) 226-5329 (208) 226-5348 (208) 226-2147 (208) 226-1230 (208) 226-2311 (208) 226-7614



SHOSHONE COUNTY

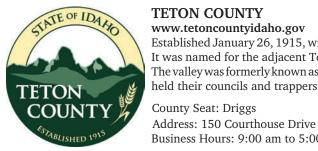
www.shoshonecounty.org

Established February 4, 1864 with its county seat at Pierce. In 1885 the county seat was moved to Murray, in 1890 to Osburn, and finally to Wallace in 1893. The first organized unit of government within Idaho boundaries, created and named for the Shoshoni Indians in 1858 by the Washington Territorial Legislature as part of Washington, effective in 1861.

County Seat: Wallace Population: 12,765 Address: 700 Bank Street Area: 2,640 square miles Business Hours: 9:00 am to 5:00 pm

Assessor Clerk Commissioner District 1 Commissioner District 2 Commissioner District 3 Coroner Prosecuting Attorney Sheriff Treasurer

Jerry White (D)	(208) 752-1202 (208) 752-1264
Peggy DeLange-White (D)	
Patrick "Mike" Fitzgerald (D)	(208) 752-3331
Jay Huber (D)	(208) 752-3331
Leslee Stanley (R)	(208) 752-3331
Lonny Duce (D)	(208) 786-5121
Keisha Oxendine Stutzke (D)	(208) 752-1106
Mitch Alexander (D) Ellen Masterson (D)	(208) 556-1114 (208) 752-1261
Elleli Masterson (D)	(100) / 01 1101



Assessor Clerk Commissioner District 1 Commissioner District 2 **Commissioner District 3** Coroner Prosecuting Attorney Sheriff Treasurer

TETON COUNTY www.tetoncountyidaho.gov

Established January 26, 1915, with its county seat at Driggs. It was named for the adjacent Teton mountains and valley. The valley was formerly known as Pierre's Hole where Indians held their councils and trappers met for their rendezvous.

County Seat: Driggs

Population: 9,337 Area: 450 square miles Business Hours: 9:00 am to 5:00 pm

Bonnie Beard (D) Mary Lou Hansen (D) Cindy Riegel (D) Bill Leake (D) Kelly Park (R) Tim Melcher (R) Kathy Spitzer (D) Tony Liford (D) Beverly Palm (D)

(208) 354-3507 (208) 354-8771 (208) 354-8775 (208) 354-8775 (208) 354-8775 (208) 354-8770 (208) 354-2990 (208) 354-2323 (208) 354-2254



TWIN FALLS COUNTY www.twinfallscounty.org

Established February 21, 1907 with its county seat at Twin Falls. Named for the nearby waterfalls on the Snake River. A station line was established at Rock Creek in 1864 for the Ben Holladay Stage Line. The Twin Falls South Side project brought water to thousands of acres of arid land in 1904 and became one of the most successful of the Carey Act irrigation projects.

County Seat: Twin Falls Population: 77,230 Address: 425 Shoshone St. N Area: 1,957 square miles Business Hours: 8:00 am to 5:00 PM

Assessor Clerk Commissioner District 1 Commissioner District 2 **Commissioner District 3** Coroner Prosecuting Attorney Sheriff Treasurer

Gerald Bowden (R) Kristina Glascock (R) Terry Kramer (R) Leon Mills (R) George Urie (R) Gene Turley (R) Grant Loebs (R) Tom Carter (R) Debbie Kauffman (R) (208) 736-4010 (208) 736-4004 (208) 736-4068 (208) 736-4068 (208) 736-4068 (208) 733-7610 (208) 736-4020 (208) 736-4177 (208) 736-4008



VALLEY COUNTY www.co.valley.id.us

Established February 26, 1917 with its county seat at Cascade. Named for the outstanding topographical feature of the area, Long Valley. Fur trappers were the first white men in the area but permanent settlement did not take place until the 1880s when livestock ranchers moved into Long Valley.

County Seat: Cascade Population: 9,862 Address: 219 N. Main Street Area: 3,733 square miles Business Hours: M-TH 7:30 am to 5:30 pm

Assessor Clerk Commissioner District 1 Commissioner District 2 Commissioner District 3 Coroner Prosecuting Attorney Sheriff Treasurer

Jane Fullmer (R) Douglas Miller (R) Elting Hasbrouck (R) Gordon Cruickshank (R) Bill Willev (R) Nathan Hess (R) Jav Kiiha (R) Patti Bolen (R) Glenna Young (R)

(208) 382-7126 (208) 382-7102 (208) 382-7100 (208) 382-7100 (208) 382-7100 (208) 634-2220 (208) 382-7120 (208) 382-7150 (208) 382-7110



WASHINGTON COUNTY

www.co.washington.id.us

Established February 20, 1879 with its county seat at Weiser. Named for George Washington, the first president of the United States. Donald MacKenzie was one of the first white men in the area in 1811. Settlers came in the 1860s after gold was discovered in the area.

County Seat: Weiser	Population: 10,198
Address: 256 E. Court	Area: 1,474 square miles
Business Hours: 8:30 am to 5:00	pm

Assessor Clerk	Georgia Plischke (R) Betty Thomas (R)	(208) 414-2000 (208) 414-2092
Commissioner District 1	Tom Anderson (R)	(208) 414-2789
Commissioner District 2	Robert Thomason (R)	(208) 414-2789
Commissioner District 3	Kirk Chandler (R)	(208) 414-2789
Coroner	Bowe Von Brethorst (R)	(208) 405-1347
Prosecuting Attorney	Delton Walker (R)	(208) 414-0390
Sheriff	Matt Thomas (R)	(208) 414-2123
Treasurer	Sebrina Young (R)	(208) 414-0324

Elections



Idaho Capitol Building

Photo courtesy of Idaho Tourism

Voter Qualifications and Registration

The requirements for voting in Idaho are as follows. An elector must be:

- 1. a citizen of the United States,
- 2. at least 18 years old,
- 3. must have resided in this state and in the county at least thirty (30) days next preceding the election at which he desires to vote and who is registered as required by law.

Where and When to Register:

1. With your County Clerk or precinct registrar except during a 24 day period immediately preceding an election.

2. Mail registration forms are available in various public offices and must be postmarked by the 25th day before an election. 3. Election day registration with proof of residency, accompanied by a photo I.D.

4. A person must re-register if one of the following occurs:

a. A residence or name change.

b. A registration is canceled by the County Clerk as provided by law.

Permanency of Registration:

Registration is on a semi-permanent basis. If a voter fails to vote at least once at an election during the four years following registration, that person's name is removed from the voter list, and re-registration is necessary.

General Election Registration and Turnout 1980 – 2014

Year	Voting Age Population	Registered Voters	Ballots Cast	% of Registration	% of Voting Age Population
1980	646,000	581,006	446,045	76.77%	69.05%
1982	668,000	541,164	332,237	61.39%	49.74%
1984	686,000	582,196	421,935	72.47%	61.51%
1986	693,000	549,934	392,909	71.45%	56.70%
1988	701,000	572,430	421,213	73.58%	60.09%
1990	698,344	540,247	328,351	60.78%	47.02%
1992	740,000	611,121	491,725	80.46%	66.45%
1994	803,000	625,803	419,330	67.01%	52.22%
1996	858,000	700,430	508,030	72.53%	59.21%
1998	888,000	661,433	386,720	58.47%	43.55%
2000	921,000	728,085	516,647	70.96%	56.10%
2002	945,000	679,535	416,533	61.30%	44.08%
2004	996,000	798,015	612,786	76.79%	61.52%
2006	1,055,000	764,880	458,927	60.00%	43.50%
2008	1,092,000	863,538	667,499	77.30%	61.13%
2010	1,138,510	790,676	457,748	57.89%	40.21%
2012	1,156,869	896,234	666,290	74.34%	57.59%
2014	1,184,355	793,709	445,307	56.10%	37.59%

Year	Candidate	Party	Electroral Vote	Percent of Idaho's Popular Vote
1892	James B. Weaver	Populist	3	54.20*
1896	William J. Bryan	Democrat	3	78.10*
1900	William J. Bryan	Democrat	3	51.00*
1904	Theodore Roosevelt	Republican	3	65.84
1908	William H. Taft	Republican	3	53.98
1912	Woodrow Wilson	Democrat	4	32.08**
1916	Woodrow Wilson	Democrat	4	52.04
1920	Warren G. Harding	Republican	4	65.6
1924	Calvin Coolidge	Republican	4	47.28**
1928	Herbert Hoover	Republican	4	64.22
1932	Franklin D. Roosevelt	Democrat	4	58.71
1936	Franklin D. Roosevelt	Democrat	4	62.95
1940	Franklin D. Roosevelt	Democrat	4	54.36
1944	Franklin D. Roosevelt	Democrat	4	51.55
1948	Harry S. Truman	Democrat	4	49.98**
1952	Dwight D. Eisenhower	Republican	4	65.42
1956	Dwight D. Eisenhower	Republican	4	61.2
1960	Richard M. Nixon	Republican	4	53.78*
1964	Lyndon B. Johnson	Democrat	4	50.92
1968	Richard M. Nixon	Republican	4	56.79
1972	Richard M. Nixon	Republican	4	64.24
1976	Gerald Ford	Republican	4	59.88*
1980	Ronald Reagan	Republican	4	66.45
1984	Ronald Reagan	Republican	4	72.36
1988	George Bush	Republican	4	62.08
1992	George Bush	Republican	4	42.03**
1996	Bob Dole	Republican	4	52.18
2000	George W. Bush	Republican	4	67.17
2004	George W. Bush	Republican	4	68.39
2008	John McCain	Republican	4	61.53*
2012	Mitt Romney	Republican	4	64.5 %*

Idaho Electoral Vote for President 1892 – 2012

* Received highest vote in Idaho but lost election nationwide.

** Percentages less than 50 are a result of three or more candidates on the ballot.

Sunshine Law

The Sunshine Law for Political Funds and Lobbyist Activity Disclosure, (Title 67, Chapter 66, *Idaho Code*), was enacted into law by an initiative in the 1974 general election by 78% voter approval. The law was effective upon the Governor's proclamation on November 27, 1974. Political candidates and committees are required to file periodic reports of their activities which disclose contributions and expenditures. The following tables are from records on file in the Secretary of State's office.

Contributions Received and Expenditures Made by Political Committees

Period Covered	Total No. Committees	*Receipts	Expenditures	Balance
Through 12/22/76	118	\$548,024.92	\$504,672.28	\$43,352.64
12/23/76-12/31/78	159	\$1,173,369.87	\$1,098,509.83	\$74,860.04
01/01/79-12/31/80	141	\$1,381,235.38	\$1,270,689.67	\$110,545.71
01/01/81-12/31/82	160	\$1,796,602.21	\$1,678,146.19	\$118,456.42
01/01/83-12/31/84	157	\$1,167,217.59	\$1,032,720.41	\$134,497.18
01/01/85-12/31/86	163	\$6,495,435.34	\$6,274,894.98	\$220,540.36
01/01/87-12/31/88	154	\$3,059,688.19	\$2,816,382.61	\$243,305.58
01/01/89-12/31/90	151	\$3,011,828.18	\$2,726,331.49	\$285,496.69
01/01/91-12/31/92	146	\$4,066,651.94	\$3,735,465.66	\$331,186.28
01/01/93-12/31/94	157	\$4,880,130.94	\$4,442,013.71	\$438,117.23
01/01/95-12/31/96	167	\$7,906,796.27	\$6,921,063.91	\$985,732.36
01/01/97-12/31/98	182	\$6,527,697.19	\$5,907,356.60	\$620,340.59
01/01/99-12/31/00	148	\$4,254,259.17	\$3,369,479.68	\$884,779.49
01/01/01-12/31/02	146	\$9,780,197.31	\$9,043,993.90	\$736,203.41
01/01/03-12/31/04	168	\$4,772,012.81	\$3,827,367.49	\$944,745.32
01/01/05-12/31/06	189	\$9,159,999.66	\$9,156,474.34	\$961,996.61
01/01/07-12/31/08	184	\$6,499,846.30	\$5,444,857.05	\$1,054,989.25
01/01/09-12/31/10	191	\$6,672,281.17	\$6,874,749.45	\$870,844.56
01/01/11-12/31/12	219	\$12,233,192.52	\$11,638,454.59	\$1,465,585.40
01/01/13-12/31/14	233	\$8,261,782.49	\$8,160,345.81	\$1,525,392.29

Aggregate totals of candidates and committees should not be combined since frequently an expenditure of one is a contribution to the other.

*Receipts include beginning balance for some committees.

Contributions Received and Expenditures Made by Candidates

Period Covered	Total No. Committees	*Receipts	Expenditures	Balance
Through 12/22/76 245 state legislative candia	246 lates for primary o	\$393,424.24 and general - 1 supres	\$389,198.43 me court judge candida	\$4,224.81 tte for primary
12/23/76-12/31/78 228 state legislative can court judge candidates fo		\$2,042,887.25 atewide candidates	\$2,037,584.67 for primary and gen	\$5,302.58 eral 2 supreme
01/01/79-12/31/80 247 state legislative can primary 8 statewide c	257 adidates for prima andidates not inv	\$839,146.79 ary and general volved in an election	2 supreme court jud	\$43,452.70 dge candidates for
01/01/81-12/31/82	252	\$2,680,273.36	\$2,635,715.63	\$44,557.73
233 state legislative cano with intentions of being for primary	lidates and 17 sto a statewide cand	itewide candidates j lidate but did not f	for primary and gener ile 1 supreme cour	ral 1 individual rt judge candidate
01/01/83-12/31/84	280	\$1,250,992.46	\$1,144,343.30	\$106,649.16
267 state legislative can an election 2 supreme	didates for prima court judges and	ry and general 1 1 court of appeals	10 statewide candidat judge involved in the	tes not involved in primary election.
01/01/85-12/31/86	315	\$4,081,178.00	\$3,954,376.87	\$126,801.13
256 state legislative cand judge candidates, 1 cour primary - 4 district judge	t of appeals iudge	candidate and 37	district iudge candida	tes involved in the
01/01/87-12/31/88	254	\$1,860,575.41	\$1,626,400.67	\$234,174.74
233 state legislative can election - 1 supreme cou candidates not involved i	rt judge and 1 co	n primary and gene ourt of appeals judg	eral elections and 12 e involved in the prir	not involved in an nary - 7 statewide
01/01/89-12/31/90	365	\$4,600,854.71	\$4,329,728.73	\$271,125.98
271 state legislative can election - 2 supreme cour involved in the primary election.	didates involved i t judges, 1 court - 16 statewide ca	n primary and gene of appeals judge car ndidates for primar	eral elections and 36 Ididate and 37 distric y and general and 2	not involved in an t judge candidates not involved in an
01/01/91-12/31/92	280	\$2,533,055.81	\$2,251,302.33	\$281,753.48
227 state legislative can election. 2 supreme cou statewide candidates not	rt judges and 1 co	ourt of appeals judg	eral elections and 39 e involved in the prin	not involved in an nary election 11
01/01/93-12/31/94	304	\$7,267,866.44	\$6,918,809.85	\$349,056.59
201 state legislative cand election - 1 supreme cour involved in the primary, statewide candidates for	rt judge, 1 court o 2 district judge	of appeals judge can candidates involved	ndidate and 36 distric l in primarv and gen	t judge candidates
01/01/95-12/31/96	304	\$2,849,902.56	\$2,449,188.99	\$400,713.57
238 state legislative can an election - 2 supreme statewide and judicial ca	court judges, 1 co	ourt of appeals judg	neral elections and 4 ge involved in the prin	10 not involved in mary election - 23

Contributions/Expenditures by Candidates (continued)

01/01/97-12/31/98 319 \$4,890,723.89 \$4,447,551.62 \$443,172.27

208 State legislative candidates involved in primary and general elections and 29 not involved in an election - 2 supreme court judge candidates, 1 court of appeals judge candidates and 41 district judge candidates involved in the primary, 2 supreme court judge and 2 district court candidates involved in primary and general elections, 1 supreme court judge not involved in an election - 30 statewide candidates involved in primary and general and 4 not involved in an election.

01/01/99-12/31/00 287 \$3,007,531.08 \$2,468,172.83 \$539,358.25

231 state legislative candidates involved in primary and general elections and 38 not involved in an election - 2 supreme court judge candidates, 1 court of appeals candidate involved in the primary election, 2 supreme court and 2 district judge candidates not involved in an election and 11 statewide candidates not involved in an election.

01/01/01-12/31/02 472 \$8,461,366.54 \$7,955,259.35 \$506,107.19

325 state legislative candidates involved in primary and general elections and 49 not involved in an election - 3 supreme court judge candidates, 2 supreme court judge candidates not involved in an election, 1 court of appeals judge candidate, 42 district judge candidates involved in the primary, 4 district judge candidates involved in primary and general, 39 statewide candidates involved in the primary and general, 7 statewide candidates not involved in an election.

01/01/03-12/31/04 325 \$4,427,486.71 \$3,690,118.04 \$737,368.67

236 state legislative candidates involved in primary and general elections and 56 not involved in an election - 2 supreme court judge candidates, 1 court of appeals judge candidate involved in the primary election, 1 supreme court candidate, 1 court of appeals judge candidate and 5 district judge candidates not involved in an election and 14 statewide candidates not involved in an election.

01/01/05-12/31/06 368 \$9,352,401.67 \$9,032,789.52 \$1,012,569.12

226 state legislative candidates involved in primary and general elections and 58 not involved in an election - 1 supreme court judge candidate, 1 court of appeals judge candidate involved in the primary election and 1 court of appeals judge candidate not involved in an election - 40 district judge candidates involved in the primary, 2 district judge candidates involved in the primary and general - 31 statewide candidates involved in the primary and general, 8 statewide candidates not involved in an election.

01/01/07-12/31/08 300 \$6,179,326.38 \$5,055,747.35 \$1,123,579.03

223 state legislative candidates involved in primary and general elections and 56 not involved in an election; 4 supreme court candidates, 1 court of appeals judge candidate and 2 district judge candidates not involved in an election; 14 statewide candidates not involved in an election.

01/01/09-12/31/10 378 \$7,392,576.25 \$7,355,132.85 \$1,161,694.92

239 state legislative candidates involved in primary and general elections, 61 not involved in an election; 3 supreme court candidates, 1 court of appeals judge candidate; 39 district judge candidates involved in the primary; 1 supreme court candidate, 1 appeals court candidate and 1 district judge candidate not involved in an election; 26 statewide candidates; 6 statewide candidates not involved in an election.

01/01/11-12/31/12 445 \$5,690,187.00 \$5,479,380.06 \$1,370,361.01

318 state legislative candidates involved in primary and general elections, 1 supreme court candidate, 2 court of appeals judge candidates, 8 statewide officeholders not involved in an election, 2 district judges not involved in an election, 115 previous candidates or officeholders who have not terminated their reporting requirements by reaching a zero balance.

01/01/13-12/31/14 457 \$14,962,056.32 \$14,588,771.12 \$1,736,701.45

232 State legislative candidates involved in primary and general elections; 3 supreme court candidates, 1 court of appeals judge candidate; 51 district judge candidates involved in the primary; 37 statewide candidates; 133 previous candidates or officeholders who have not terminated their reporting requirements by reaching a zero balance and were not involved in an election.

* *Receipts include beginning balance for some candidates.* Source: Idaho Secretary of State, Elections Division.

Political Party Officials

Republican

Mailing Address: PO Box 2267, Boise 83701 Phone: (208) 343-6405 Web site: www.idgop.org Email: info@idgop.org

- Chairman 1st Vice Chair 2nd Vice Chair National Committeeman National Committeewoman Secretary Treasurer
- Steve Yates Mike Mathews Jim Pierce Damond Watkins Cindy Siddoway Marla Lawson Chris Harriman

Democratic

Mailing Address: PO Box 445, Boise 83701 Phone: (208) 336-1815 Web site: www.idahodems.org Email: info@idahodems.org

- Chairman Vice Chair Executive Director National Committeeman National Committeewoman Treasurer
- Larry Kenck Jeanne Buell Sally Boynton Brown Pete Gertonson Carolyn Boyce A.J. Balukoff

Libertarian

Mailing Address: 1421 Dearborn Street, Caldwell 83605 Phone: (208) 459-1032 Web site: www.lpid.org Email: chair@lpid.org

> Chairman Vice Chair Treasurer Secretary

Rob Oates Mikel Hautzinger Cathy Smith Dwight Zitek

Constitution

Mailing Address: PO Box 186, Coeur d'Alene, ID 83816 Phone: (208) 906.8299 Web site: www.cpidaho.org Email: actingchairman@cpidaho.org

Chairman	F.W. Whitley
Vice Chair	Dave Hartigan
Treasurer	Raymond J. Writz
Secretary	Andrew Herfurth

Abstract of Votes

Cast at the Primary Election May 20, 2014 Issued by Ben Ysursa, Secretary of State

	ONTIED STATES SERVICE						
	Democrat Republican						
Counties	William Bryk	Nels Mitchell	Jeremy "T" Anderson	Jim Risch			
Ada	2,823	6,303	5,491	24,126			
Adams	18	39	148	549			
Bannock	1,164	1,884	1,616	6,124			
Bear Lake	19	41	308	900			
Benewah	52	168	164	582			
Bingham	126	179	1,276	4,341			
Blaine	142	499	156	871			
Boise	34	83	350	916			
Bonner	171	425	1,022	3,878			
Bonneville	204	416	2,261	8,557			
Boundary	56	117	405	1,274			
Butte	16	30	177	557			
Camas	0	2	68	206			
Canyon	447	781	2,965	12,506			
Caribou	27	31	384	1,180			
Cassia	7	34	622	2,211			
Clark	3	4	65	164			
Clearwater	54	134	150	566			
Custer	13	46	274	829			
Elmore	83	177	503	1,671			
Franklin	10	30	453	1,176			
Fremont	18	43	581	2,006			
Gem	62	105	506	2,051			
Gooding	62	92	325	1,364			
Idaho	78	248	609	2,417			
Jefferson	19	58	939	3,271			
Jerome	28	70	399	1,523			
Kootenai	376	1,510	1,627	10,152			
Latah	200	879	320	1,340			
Lemhi	41	74	419	1,472			
Lewis	29	64	102	389			
Lincoln	20	27	141	545			
Madison	20	46	813	3,086			
Minidoka	45	78	591	2,014			
Nez Perce	186	649	381	1,572			
Oneida	8	24	142	378			
Owyhee	34	46	211	1,007			
Payette	91	137	563	2,354			
Power	80	123	161	559			
Shoshone	142	369	137	451			
Teton	115	297	242	775			
Twin Falls	170	358	1,247	5,010			
Valley	46	111	224	931			
Washington	39	77	401	1,358			
TOTAL	7,378	16,908	29,939	119,209			
Plurality	/,5/0	9,530	49,939	89,270			
Percentage	30.4%	69.6%	20.1%	79.9%			
rerectinage	50.770	07.070	20.170	1 2.770			

UNITED STATES SENATOR

Abstract of Votes (continued) Cast at the Primary Election May 20, 2014 UNITED STATES REPRESENTATIVE

	District 1						
	Demo	Democrat Republican					
Counties	Ryan Andrew Barone	Shirley G. Ringo	Sean Blackwell	Michael Greenway	Raul R. Labrador	Lisa Marie	Reed C. McCandless
Ada	433	1,984	664	973	13,934	1,133	682
Adams	6	49	21	36	537	74	23
Bannock							
Bear Lake							
Benewah	48	193	34	25	617	37	48
Bingham							
Blaine							
Boise	29	88	86	98	866	147	67
Bonner	137	478	348	227	3,601	401	286
Bonneville				-	-)		
Boundary	47	126	96	70	1,297	131	102
Butte					,		
Camas							
Canyon	274	981	699	672	12,403	1,012	557
Caribou					,	, -	
Cassia							
Clark							
Clearwater	45	177	39	37	545	54	37
Custer							
Elmore							
Franklin							
Fremont							
Gem	43	122	121	132	1,966	171	125
Gooding					·		
Idaho	59	293	193	152	2,207	248	183
Jefferson							
Jerome							
Kootenai	358	1,560	404	429	9,444	746	652
Latah	60	1,287	77	95	1,298	115	98
Lemhi							
Lewis	22	79	32	21	344	45	35
Lincoln							
Madison							
Minidoka							
Nez Perce	118	825	102	117	1,444	162	109
Oneida							
Owyhee	29	51	53	43	1,011	62	52
Payette	56	177	175	152	2,166	283	116
Power							
Shoshone	171	351	35	25	435	52	49
Teton							
Twin Falls							
Valley	19	140	44	116	783	123	66
Washington	27	86	81	74	1,308	168	86
TOTAL	1,981	9,047	3,304	3,494	56,206	5,164	3,373
Plurality		7,066			51,042		
Percentage	18%	82%	4.6%	4.9%	78.6%	7.2%	4.7%

Abstract of Votes (continued) Cast at the Primary Election May 20, 2014 UNITED STATES REPRESENTATIVE District 2

	Democrat	Republican		
Counties	Richard Stallings	Mike Simpson	Bryan D. Smith	
Ada	6,878	8,256	4,184	
Adams				
Bannock	3,414	4,486	3,470	
Bear Lake	59	654	615	
Benewah				
Bingham	318	3,612	2,079	
Blaine	680	845	243	
Boise				
Bonner				
Bonneville	653	6,867	4,274	
Boundary				
Butte	45	530	238	
Camas	3	179	103	
Canyon				
Caribou	60	1,066	521	
Cassia	41	1,635	1,228	
Clark	8	163	83	
Clearwater				
Custer	64	669	488	
Elmore	256	1,476	740	
Franklin	43	887	866	
Fremont	59	1,619	917	
Gem				
Gooding	158	1,072	649	
Idaho				
Jefferson	79	2,358	1,911	
Jerome	106	1,242	701	
Kootenai				
Latah				
Lemhi	121	1,226	734	
Lewis				
Lincoln	51	519	188	
Madison	76	2,289	1,674	
Minidoka	117	1,631	1,002	
Nez Perce				
Oneida	35	233	305	
Owyhee				
Payette				
Power	246	512	234	
Shoshone				
Teton	432	638	448	
Twin Falls	545	3,968	2,368	
Valley				
Washington		10.100	00.010	
TOTAL	14,547	48,632	30,263	
Plurality	1000/	18,369	00.10/	
Percentage	100%	61.6%	38.4%	

Abstract of Votes (continued) Cast at the Primary Election May 20, 2014

	GOVERNOR						
			1				
	Demo	ocrat		Rep	ıblican		Constitution*
Counties	A.J. Balukoff	Terry Kerr	Walt Bayes	Harley D. Brown	Russell M. Fulcher	C.L. "Butch" Otter	Steve Pankey
Ada	8,040	2,027	302	662	15,679	14,232	
Adams	37	19	12	32	337	360	
Bannock	1,621	1,563	190	442	2,816	4,518	
Bear Lake	23	40	40	109	326	791	
Benewah	111	109	10	19	581	195	
Bingham	146	161	141	259	2,111	3,226	
Blaine	469	210	18	49	205	818	
Boise	69	50	27	73	561	690	
Bonner	284	328	138	213	2,403	2,523	15
Bonneville	391	249	195	331	5,272	5,375	
Boundary	82	93	63	74	732	963	6
Butte	22	25	34	46	214	474	
Camas	1	2	8	14	108	164	
Canyon	754	509	180	319	8,009	7,476	
Caribou	32	22	69	126	353	1,023	
Cassia	13	26	50	83	1,079	1,699	
Clark	2	4	8	15	73	147	
Clearwater	115	84	5	17	466	257	
Custer	36	26	30	58	471	615	
Elmore	141	125	49	92	681	1,404	
Franklin	18	23	64	135	452	1,181	
Fremont	22	39	74	145	828	1,586	
Gem	81	85	50	59	1,195	1,363	
Gooding	85	65	47	57	488	1,134	
Idaho	164	165	63	112	1,740	1,335	
Jefferson	37	40	68	139	2,116	2,006	
Jerome	36	55	38	72	520	1,346	
Kootenai	1,141	754	147	271	6,474	5,445	
Latah	816	304	29	73	895	814	
Lemhi	49	71	56	102	598	1,204	
Lewis	45	44	11	15	225	259	
Lincoln	25	23	20	37	124	535	
Madison	40	33	73	149	1,628	2,226	
Minidoka	47	77	45	85	881	1,680	
Nez Perce	500	368	37	67	890	1,049	
Oneida	12	19	9	18	296	224	
Owyhee	39	41	19	18	601	650	
Payette	113	115	61	67	1,302	1,615	
Power	103	111	23	34	214	478	
Shoshone	202	315	19	26	268	305	
Teton	312	141	38	66	246	704	
Twin Falls	321	218	127	228	2,079	3,975	
Valley	99	61	29	34	370	747	
Washington	55	48	37	42	787	968	
TOTAL	16,751	8,887	2,753	5,084	67,694	79,779	21
Plurality	7,864	-,007	1,700	0,001	27,071	12,085	
Percentage	65.3%	34.7%	1.8%	3.3%	43.6%	51.4%	

*Statewide Constitution Party candidates appeared on the ballot in the 1st Legislative District due to a contested race for State Senate.

Abstract of Votes (continued)Cast at the Primary ElectionMay 20, 2014

	LIEUTENANT GOVERNOR						
	Democrat	Repul	Constitution*				
Counties	Bert Marley	Jim Chmelik	Brad Little	David Hartigan			
Ada	8,870	8,592	20,424				
Adams	52	279	428				
Bannock	3,364	2,146	5,114				
Bear Lake	58	363	785				
Benewah	196	553	217				
Bingham	306	1,479	3,852				
Blaine	653	204	692				
Boise	114	365	874				
Bonner	559	2,372	2,399	14			
Bonneville	596	3,118	6,832				
Boundary	158	750	843	7			
Butte	42	140	575				
Camas	3	63	206				
Canyon	1,172	4,762	10,432				
Caribou	63	320	1,174				
Cassia	39	814	1,957				
Clark	7	41	189				
Clearwater	185	413	289				
Custer	56	386	678				
Elmore	244	476	1,656				
Franklin	41	539	1,119				
Fremont	56	505	1,961				
Gem	159	801	1,848				
Gooding	150	394	1,199				
Idaho	307	1,912	1,314				
Jefferson	74	1,341	2,698				
Jerome	97	408	1,441				
Kootenai	1,823	6,122	5,513				
Latah	1,065	727	947				
Lemhi	107	623	1,087				
Lewis	83	265	226				
Lincoln	48	111	553				
Madison	69	975	2,723				
Minidoka	120	668	1,891				
Nez Perce	842	814	1,123				
Oneida	34	157	362				
Owyhee	73	380	852				
Payette	212	842	2,090				
Power	223	147	532				
Shoshone	495	264	303				
Teton	417	206	693				
Twin Falls	513	1,388	4,624				
Valley	144	290	873				
Washington	98	584	1,192				
TOTAL	23,987	48,099	96,780	21			
Plurality			48,681				
Percentage	100%	33.2%	66.8%				
i ci ci ci lage	10070	00.470	00.070	i I			

LIEUTENANT GOVERNOR

*Statewide Constitution Party candidates appeared on the ballot in the 1st Legislative District due to a contested race for State Senate.

Abstract of Votes (continued) Cast at the Primary Election May 20, 2014 SECRETARY OF STATE

	SECRETARY OF STATE					
	Democrat	Republican				
Counties	Holli Woodings	Lawerence E. Denney	Evan S. Frasure	Phil McGrane	Mitch Toryanski	
Ada	9,242	8,597	2,450	10,080	6,179	
Adams	51	460	53	125	51	
Bannock	3,194	1,491	4,909	677	501	
Bear Lake	60	292	468	221	114	
Benewah	204	567	28	88	76	
Bingham	305	1,121	2,631	1,018	499	
Blaine	649	261	98	263	180	
Boise	112	364	114	373	263	
Bonner	574	2,327	385	1,181	545	
Bonneville	598	2,763	3,311	2,483	1,253	
	166	2,703	143	2,403 451	207	
Boundary						
Butte	41	201	219	146	81	
Camas	3	82	25	81	35	
Canyon	1,201	5,759	1,274	4,490	2,763	
Caribou	59	287	686	366	123	
Cassia	38	948	508	815	357	
Clark	7	50	68	55	35	
Clearwater	185	387	87	125	70	
Custer	59	469	196	226	93	
Elmore	251	578	280	790	312	
Franklin	41	486	445	434	211	
Fremont	57	565	690	431	673	
Gem	156	1,061	216	779	308	
Gooding	151	508	214	444	302	
Idaho	312	1,555	296	645	225	
Jefferson	75	1,278	1,115	754	765	
Jerome	95	588	307	491	328	
Kootenai	1,827	6,181	812	3,224	986	
Latah	1,072	780	164	423	173	
Lemhi	112	768	262	347	216	
Lewis	83	224	60	112	36	
Lincoln	47	223	79	192	110	
Madison	68	1,249	784	751	690	
Minidoka	116	751	538	710	411	
Nez Perce	840	771	180	543	282	
Oneida	33	112	306	60	29	
Owyhee	76	424	105	402	186	
Payette	212	1,645	213	696	285	
Power	203	116	449	65	50	
Shoshone	480	293	66	104	72	
Teton	416	251	262	188	134	
Twin Falls	524	2,050	825	1,626	1,156	
Valley	150	405	102	426	108	
Washington	100	1,045	116	435	157	
TOTAL	24,245	51,041	26,539	38,336	21,630	
Plurality	- 1,210	12,705	20,007	22,000	-1,000	
Percentage	100%	37.1%	19.3%	27.9%	15.7%	

STATE CONTROLLER STATE TREASURE Republican Democrat Republican Counties Todd Brandon D Devah W. Lane Ron Ada 11,692 14,756 7,768 1,147 23,933 Adams 386 263 43 8 573 Bannock 3,296 3,624 2,534 532 6,487 Bear Lake 498 500 38 26 1,093 Benewah 549 200 158 54 548 Binjam 2,231 2,801 239 71 4,922 Boine 5,82 557 96 17 989 Bonner 2,794 1,698 477 108 3,905 Bonneville 4,040 5,342 502 113 8,949 Boundary 924 595 126 43 1,327 Butte 261 398 30 16 6 6 Caribou <th></th> <th>Cast a</th> <th>it the Primary E</th> <th colspan="4">Election May 20, 2014</th>		Cast a	it the Primary E	Election May 20, 2014			
Todd Brandon D Woolf Deborah Silver W. Lane Startin Ron Crame Ada 11,692 14,756 7,768 1,147 23,933 Adams 386 263 43 8 573 Bannock 3,296 3,624 2,534 532 6,487 Bear Lake 498 590 38 26 1,093 Benevah 549 200 158 54 548 Bingham 2,231 2,801 239 71 4,922 Blaine 345 409 579 64 778 Boine 582 557 96 17 989 Bonnerville 4,040 5,342 502 113 8,949 Boundary 924 595 126 43 1,237 Butte 261 398 30 16 640 Camso 131 111 2 1 215 Carkou 596 7,75		STATE CO	NTROLLER	STATE TREASURER			
Counties Hatfield Woolf Silver Startin Crane Ada 11,692 14,756 7,768 1,147 23,933 Adams 386 263 43 8 573 Bannock 3,296 3,624 2,534 532 6,487 Bear Lake 498 590 38 226 1,093 Benewah 549 200 158 54 548 Bingham 2,231 2,801 239 71 4,922 Blaine 345 409 579 64 778 Boine 2,794 1,698 477 108 3,949 Boundary 924 595 126 43 1,327 Butte 261 398 30 16 640 Camas 131 111 2 1 215 Camas 1341 1,191 34 7 2,512 Camas 1,412 1,191		Republican		Demo	ocrat	Republican	
Ada11,69214,7567,7681,14723,933Adams386263438573Bannock3,2963,6242,5345326,487Bear Lake49859038261,093Benewah54920015854548Bingham2,2312,801239714,922Blaine34540957964778Boise5825579617989Bonner2,7941,6984771083,905Bonnerville4,0405,3425021138,949Boundary924595126431,327Butte2613983016640Camas13111121215Carjoon6,6597,2561,01819812,991Caribou59886742191,441Cassia1,4121,1913472,512Clark9011743200Clearwater39627513940565Custer5184655111927Elmore8691,003208451,868Franklin3641,42621191,597Fremont1,0601,29347142,271Gem1,2391,119121422,094Gooding74576913	Counties						
Adams 386 263 43 8 573 Bannock 3,296 3,624 2,534 532 6,487 Bear Lake 498 590 38 26 1,093 Benewah 549 200 158 54 548 Bingham 2,231 2,801 239 71 4,922 Boise 582 557 96 17 989 Bonner 2,794 1,698 477 108 3,905 Bonneville 4,040 5,342 502 113 8,949 Boundary 924 595 126 43 1,327 Butte 261 398 30 16 640 Camas 131 111 2 1 215 Camsa 1,412 1,191 34 7 2,512 Clark 90 117 4 3 200 Clearwater 396 2755 139							
Bannock 3,296 3,624 2,534 532 6,487 Bear Lake 498 590 38 26 1,093 Benewah 549 200 158 54 548 Bingham 2,231 2,801 239 71 4,922 Blaine 345 409 579 64 778 Boise 582 557 96 17 989 Bonner 2,794 1,698 477 108 3,905 Boundary 924 595 126 43 1,327 Butte 261 398 30 16 640 Camso 131 111 2 1 215 Carbou 598 867 42 19 1,441 Carbou 598 867 139 40 565 Custer 518 465 51 11 927 Elmore 869 1,013 208 <t< td=""><td></td><td></td><td></td><td></td><td>,</td><td></td></t<>					,		
Bear Lake 498 590 38 26 1,093 Benewah 549 200 158 54 548 Bingham 2,231 2,801 239 71 4,922 Blaine 345 409 579 64 778 Boise 582 557 96 17 989 Bonner 2,794 1,698 477 108 3,905 Bonneville 4,040 5,342 502 113 8,949 Boundary 924 595 126 43 1,327 Butte 261 398 30 16 640 Camas 131 111 2 1 215 Carbou 598 867 42 19 1,441 Casia 1,412 1,191 34 7 2,512 Clark 90 117 4 3 200 Clarker 511 1,927 14 <t< td=""><td></td><td></td><td></td><td></td><td></td><td></td></t<>							
Benewah 549 200 158 54 548 Bingham 2,231 2,801 239 71 4,922 Baine 345 409 579 64 778 Boise 582 557 96 17 989 Bonner 2,794 1,698 477 108 3,905 Bonner 2,794 1,698 477 108 3,905 Bonner 2,794 595 126 43 1,327 Butte 261 398 30 16 640 Camas 131 111 2 1 215 Canyon 6,659 7,256 1,018 198 12,991 Carika 90 117 4 3 2000 Clark 90 117 4 3 2000 Clark 90 117 4 3 2000 Clark 90 113 208 1,858		· ·	,			<i>'</i>	
Bingham 2,231 2,801 239 71 4,922 Blaine 345 409 579 64 778 Boise 582 557 96 17 989 Bonner 2,794 1,698 477 108 3,905 Bonnerville 4,040 5,342 502 113 8,949 Boundary 924 595 126 43 1,327 Butte 261 398 30 16 640 Camas 131 111 2 1 215 Caribou 598 867 42 19 1,441 Casia 1,412 1,191 34 7 2,512 Clark 90 117 4 3 200 Clearwater 518 465 51 11 927 Elmore 869 1,03 208 45 1,868 Franklin 364 1,422 10							
Blaine 345 409 579 64 778 Boise 582 557 96 17 989 Bonner 2,794 1,698 477 108 3,905 Bonneville 4,040 5,342 502 113 8,949 Boundary 924 595 126 43 1,327 Butte 261 398 30 16 640 Camas 131 111 2 1 215 Canyon 6,659 7,256 1,018 198 12,991 Carika 90 117 4 3 200 Clearwater 396 275 139 40 565 Custer 518 465 51 11 927 Elmore 869 1,03 208 45 1,868 Franklin 364 1,426 21 19 1,597 Fremont 1,060 1,293 111							
Boise 582 557 96 17 989 Bonner 2,794 1,698 477 108 3,905 Bonneville 4,040 5,342 502 113 8,949 Boundary 924 595 126 43 1,327 Butte 261 398 30 16 640 Camas 131 111 2 1 215 Carbou 598 867 42 19 1,441 Casia 1,412 1,191 34 7 2,512 Clark 90 117 4 3 200 Clearwater 396 275 139 40 565 Custer 518 465 51 11 927 Elmore 869 1,003 208 45 1,868 Franklin 364 1,426 21 19 1,597 Fremont 1,060 1,293 47	U	,				<i>,</i>	
Bonner 2,794 1,698 477 108 3,905 Bonneville 4,040 5,342 502 113 8,949 Boundary 924 595 126 43 1,327 Butte 261 398 30 16 640 Camas 131 111 2 1 215 Carnyon 6,659 7,256 1,018 198 12,991 Caribou 598 867 42 19 1,441 Cassia 1,412 1,191 34 7 2,512 Clark 90 117 4 3 200 Clearwater 396 275 139 40 565 Custer 518 465 51 111 927 Elmore 869 1,03 208 45 1,868 Franklin 364 1,426 21 19 1,597 Fremont 1,663 1,073 2							
Bonneville 4,040 5,342 502 113 8,949 Boundary 924 595 126 43 1,327 Butte 261 398 30 16 640 Camas 131 111 2 1 215 Canyon 6,659 7,256 1,018 198 12,991 Caribou 598 867 42 19 1,441 Cassia 1,412 1,191 34 7 2,512 Clark 90 117 4 3 200 Clearwater 396 275 139 40 565 Custer 518 465 51 11 927 Elmore 869 1,03 208 45 1,868 Franklin 364 1,426 21 19 1,597 Fremont 1,060 1,293 47 14 2,271 Gem 1,239 1,11 121							
Boundary 924 595 126 43 1,327 Butte 261 398 30 16 640 Camas 131 111 2 1 215 Carnon 6,659 7,256 1,018 198 12,991 Caribou 598 867 42 19 1,441 Cassia 1,412 1,191 34 7 2,512 Clark 90 117 4 3 200 Clearwater 396 275 139 40 555 Custer 518 465 51 11 927 Elmore 869 1,03 208 45 1,868 Franklin 364 1,426 21 19 1,597 Fremont 1,060 1,293 47 14 2,211 Gem 1,239 1,119 121 42 2,094 Goding 745 769 132		· ·					
Butte 261 398 30 16 640 Camas 131 111 2 1 215 Canyon 6,659 7,256 1,018 198 12,991 Caribou 598 867 42 19 1,441 Cassia 1,412 1,191 34 7 2,512 Clark 90 117 4 3 200 Clearwater 396 275 139 40 565 Custer 518 465 51 11 927 Elmore 869 1,103 208 45 1,868 Franklin 364 1,426 21 19 1,597 Fremont 1,060 1,293 47 14 2,271 Gem 1,239 1,119 121 42 2,094 Gooding 745 769 132 30 1,424 Idaho 1,683 1,073 244		· ·	,				
Camas 131 111 2 1 215 Caryon 6,659 7,256 1,018 198 12,991 Carbiou 598 867 42 19 1,441 Cassia 1,412 1,191 34 7 2,512 Clark 90 117 4 3 200 Clearwater 396 275 139 40 565 Custer 518 465 51 11 927 Elmore 869 1,103 208 45 1,868 Franklin 364 1,426 21 19 1,597 Fremont 1,060 1,293 47 14 2,271 Gem 1,239 1,119 121 42 2,094 Gooding 745 769 132 30 1,424 Idaho 1,683 1,073 244 66 2,446 Jefferson 1,779 2,103 62<							
Canyon 6,659 7,256 1,018 198 12,991 Caribou 598 867 42 19 1,441 Carsia 1,412 1,191 34 7 2,512 Clark 90 117 4 3 200 Clearwater 396 275 139 40 565 Custer 518 465 51 11 927 Elmore 869 1,103 208 45 1,868 Franklin 364 1,426 21 19 1,597 Fremont 1,060 1,239 47 14 2,271 Gem 1,239 1,119 121 42 2,094 Gooding 745 769 132 30 1,424 Idaho 1,683 1,073 244 66 2,446 Jefferson 1,779 2,103 62 15 3,675 Jerome 800 896 <t< td=""><td></td><td></td><td></td><td></td><td></td><td></td></t<>							
Caribou 598 867 42 19 1,441 Cassia 1,412 1,191 34 7 2,512 Clark 90 117 4 3 200 Clearwater 396 275 139 40 565 Custer 518 465 51 11 927 Elmore 869 1,103 208 45 1,868 Franklin 364 1,426 21 19 1,597 Fremont 1,060 1,293 47 144 2,271 Gem 1,239 1,119 121 42 2,094 Gooding 745 769 132 30 1,424 Idaho 1,683 1,073 244 66 2,446 Jefferson 1,779 2,103 62 15 3,675 Jerome 800 896 92 14 1,664 Kootenai 6,816 4,388							
Cassia 1,412 1,191 34 7 2,512 Clark 90 117 4 3 200 Clearwater 396 275 139 40 565 Custer 518 465 51 11 927 Elmore 869 1,103 208 45 1,868 Franklin 364 1,426 21 19 1,597 Fremont 1,060 1,293 477 14 2,271 Gem 1,239 1,119 121 42 2,094 Gooding 745 769 132 30 1,424 Idaho 1,683 1,073 2444 66 2,446 Jefferson 1,779 2,103 62 15 3,675 Jerome 800 896 92 14 1,664 Kootenai 6,816 4,388 1,442 264 9,461 Latah 876 651 <		· ·					
Clark 90 117 4 3 200 Clearwater 396 275 139 40 565 Custer 518 465 51 11 927 Elmore 869 1,103 208 45 1,868 Franklin 364 1,426 21 19 1,597 Fremont 1,060 1,293 47 14 2,271 Gem 1,239 1,119 121 42 2,094 Gooding 745 769 132 30 1,424 Idaho 1,683 1,073 244 66 2,446 Jefferson 1,779 2,103 62 15 3,675 Jerome 800 896 92 14 1,664 Kootenai 6,816 4,388 1,442 264 9,461 Latah 876 651 885 121 1,281 Lemhi 813 775 1							
Clearwater 396 275 139 40 565 Custer 518 465 51 11 927 Elmore 869 1,103 208 45 1,868 Franklin 364 1,426 21 19 1,597 Fremont 1,060 1,293 47 144 2,271 Gem 1,239 1,119 121 42 2,094 Gooding 745 769 132 30 1,424 Idaho 1,683 1,073 2444 66 2,446 Jefferson 1,779 2,103 62 15 3,675 Jerome 800 896 92 14 1,664 Kootenai 6,816 4,388 1,442 264 9,461 Latah 876 651 885 121 1,281 Lemhi 813 775 102 11 1,511 Lewis 204 230		·				<i>'</i>	
Custer 518 465 51 11 927 Elmore 869 1,103 208 45 1,868 Franklin 364 1,426 21 19 1,597 Fremont 1,060 1,293 47 14 2,271 Gem 1,239 1,119 121 42 2,094 Gooding 745 769 132 30 1,424 Idaho 1,683 1,073 244 66 2,446 Jefferson 1,779 2,103 62 15 3,675 Jerome 800 896 92 14 1,664 Kootenai 6,816 4,388 1,442 264 9,461 Latah 876 651 885 121 1,281 Lemhi 813 775 102 111 1,511 Lewis 204 230 69 22 406 Lincoln 1,595 1,866							
Elmore8691,103208451,868Franklin3641,42621191,597Fremont1,0601,29347142,271Gem1,2391,119121422,094Gooding745769132301,424Idaho1,6831,073244662,446Jefferson1,7792,10362153,675Jerome80089692141,664Kootenai6,8164,3881,4422649,461Latah8766518851211,281Lemhi813775102111,511Lewis2042306922406Lincoln2473583812562Madison1,5951,86647223,392Minidoka1,3541,01291332,324Nez Perce8718746541671,632Oneida272223228458Owyhee50262262191,097Payette1,2761,4421844002,535Power26638615952659Shoshone315224364136439Teton47438435245842Waihrgun82177984261,494Valley647457138 </td <td></td> <td></td> <td></td> <td></td> <td></td> <td></td>							
Franklin 364 $1,426$ 21 19 $1,597$ Fremont $1,060$ $1,293$ 47 14 $2,271$ Gem $1,239$ $1,119$ 121 42 $2,094$ Gooding 745 769 132 30 $1,424$ Idaho $1,683$ $1,073$ 244 66 $2,446$ Jefferson $1,779$ $2,103$ 62 15 $3,675$ Jerome 800 896 92 14 $1,664$ Kootenai $6,816$ $4,388$ $1,442$ 264 $9,461$ Latah 876 651 885 121 $1,281$ Lemhi 813 775 102 11 $1,511$ Lewis 204 230 69 22 406 Lincoln 247 358 38 12 562 Madison $1,595$ $1,866$ 47 22 $3,392$ Minidoka $1,354$ $1,012$ 91 33 $2,324$ Nez Perce 871 874 654 167 $1,632$ Oneida 272 223 22 8 458 Owyhee 502 622 62 19 $1,097$ Payette $1,276$ $1,442$ 184 40 $2,535$ Power 266 386 159 52 659 Shoshone 315 224 364 136 439 Teton 474 384 352 45 842 Valley<							
Fremont $1,060$ $1,293$ 47 14 $2,271$ Gem $1,239$ $1,119$ 121 42 $2,094$ Gooding 745 769 132 30 $1,424$ Idaho $1,683$ $1,073$ 244 66 $2,446$ Jefferson $1,779$ $2,103$ 62 15 $3,675$ Jerome 800 896 92 14 $1,664$ Kootenai $6,816$ $4,388$ $1,442$ 264 $9,461$ Latah 876 651 885 121 $1,281$ Lemhi 813 775 102 11 $1,511$ Lewis 204 230 69 22 406 Lincoln 247 358 38 12 562 Madison $1,595$ $1,866$ 47 22 $3,392$ Minidoka $1,354$ $1,012$ 91 33 $2,324$ Nez Perce 871 874 654 167 $1,632$ Oneida 272 223 22 8 458 Owyhee 502 622 62 19 $1,097$ Payette $1,276$ $1,442$ 184 40 $2,535$ Power 266 386 159 52 659 Shoshone 315 224 364 136 439 Teton 474 384 352 45 842 Twin Falls $2,836$ $2,641$ 487 83 $5,348$ Va							
Gem 1,239 1,119 121 42 2,094 Gooding 745 769 132 30 1,424 Idaho 1,683 1,073 244 66 2,446 Jefferson 1,779 2,103 62 15 3,675 Jerome 800 896 92 14 1,664 Kootenai 6,816 4,388 1,442 264 9,461 Latah 876 651 885 121 1,281 Lemhi 813 775 102 111 1,511 Lewis 204 230 69 22 406 Lincoln 247 358 38 12 562 Madison 1,595 1,866 47 22 3,392 Minidoka 1,354 1,012 91 33 2,324 Nez Perce 871 874 654 167 1,632 Oneida 2722 223							
Gooding 745 769 132 30 1,424 Idaho 1,683 1,073 244 66 2,446 Jefferson 1,779 2,103 62 15 3,675 Jerome 800 896 92 14 1,664 Kootenai 6,816 4,388 1,442 264 9,461 Latah 876 651 885 121 1,281 Lemhi 813 775 102 11 1,511 Lewis 204 230 69 22 406 Lincoln 247 358 38 12 562 Madison 1,595 1,866 47 22 3,392 Minidoka 1,354 1,012 91 33 2,324 Nez Perce 871 874 654 167 1,632 Oneida 2722 223 22 8 458 Owyhee 502 622 <td< td=""><td></td><td><i>,</i></td><td></td><td></td><td></td><td></td></td<>		<i>,</i>					
Idaho1,6831,073244662,446Jefferson1,7792,10362153,675Jerome80089692141,664Kootenai6,8164,3881,4422649,461Latah8766518851211,281Lemhi813775102111,511Lewis2042306922406Lincoln2473583812562Madison1,5951,86647223,392Minidoka1,3541,01291332,324Nez Perce8718746541671,632Oneida272223228458Owyhee50262262191,097Payette1,2761,442184402,535Power26638615952659Shoshone315224364136439Teton47438435245842Twin Falls2,8362,641487835,348Valley64745713819951Washington82177984261,494TOTAL66,12668,60919,9873,803124,426Plurality2,48316,184545454							
Jefferson1,7792,10362153,675Jerome80089692141,664Kootenai6,8164,3881,4422649,461Latah8766518851211,281Lemhi813775102111,511Lewis2042306922406Lincoln2473583812562Madison1,5951,86647223,392Minidoka1,3541,01291332,324Nez Perce8718746541671,632Oneida272223228458Owyhee50262262191,097Payette1,2761,442184402,535Power26638615952659Shoshone315224364136439Teton47438435245842Twin Falls2,8362,641487835,348Valley64745713819951Washington82177984261,494FOTAL66,12668,60919,9873,803124,426Plurality2,48316,184545454	U						
Jerome80089692141,664Kootenai6,8164,3881,4422649,461Latah8766518851211,281Lemhi813775102111,511Lewis2042306922406Lincoln2473583812562Madison1,5951,86647223,392Minidoka1,3541,01291332,324Nez Perce8718746541671,632Oneida272223228458Owyhee50262262191,097Payette1,2761,442184402,535Power26638615952659Shoshone315224364136439Teton47438435245842Twin Falls2,8362,641487835,348Valley64745713819951Washington82177984261,494TOTAL66,12668,60919,9873,803124,426Plurality2,48316,184545454		<i>,</i>					
Kootenai6,8164,3881,4422649,461Latah8766518851211,281Lemhi813775102111,511Lewis2042306922406Lincoln2473583812562Madison1,5951,86647223,392Minidoka1,3541,01291332,324Nez Perce8718746541671,632Oneida272223228458Owyhee50262262191,097Payette1,2761,442184402,535Power26638615952659Shoshone315224364136439Teton47438435245842Twin Falls2,8362,641487835,348Valley64745713819951Washington82177984261,494Plurality2,48316,184545656			,				
Latah8766518851211,281Lemhi813775102111,511Lewis2042306922406Lincoln2473583812562Madison1,5951,86647223,392Minidoka1,3541,01291332,324Nez Perce8718746541671,632Oneida272223228458Owyhee50262262191,097Payette1,2761,442184402,535Power26638615952659Shoshone315224364136439Teton47438435245842Twin Falls2,8362,641487835,348Valley64745713819951Washington82177984261,494Plurality2,48316,184402,535					-		
Lemhi813775102111,511Lewis2042306922406Lincoln2473583812562Madison1,5951,86647223,392Minidoka1,3541,01291332,324Nez Perce8718746541671,632Oneida272223228458Owyhee50262262191,097Payette1,2761,442184402,535Power26638615952659Shoshone315224364136439Teton47438435245842Twin Falls2,8362,641487835,348Valley64745713819951Washington82177984261,494Plurality2,48316,18440124,426		ŕ					
Lewis 204 230 69 22 406 Lincoln 247 358 38 12 562 Madison 1,595 1,866 47 22 3,392 Minidoka 1,354 1,012 91 33 2,324 Nez Perce 871 874 654 167 1,632 Oneida 272 223 22 8 458 Owyhee 502 622 62 19 1,097 Payette 1,276 1,442 184 40 2,535 Power 266 386 159 52 659 Shoshone 315 224 364 136 439 Teton 474 384 352 45 842 Twin Falls 2,836 2,641 487 83 5,348 Valley 647 457 138 19 951 Washington 821 779 84							
Lincoln2473583812562Madison1,5951,86647223,392Minidoka1,3541,01291332,324Nez Perce8718746541671,632Oneida272223228458Owyhee50262262191,097Payette1,2761,442184402,535Power26638615952659Shoshone315224364136439Teton47438435245842Twin Falls2,8362,641487835,348Valley64745713819951Washington82177984261,494Plurality2,48316,18453803124,426							
Madison 1,595 1,866 47 22 3,392 Minidoka 1,354 1,012 91 33 2,324 Nez Perce 871 874 654 167 1,632 Oneida 272 223 22 8 458 Owyhee 502 622 62 19 1,097 Payette 1,276 1,442 184 40 2,535 Power 266 386 159 52 659 Shoshone 315 224 364 136 439 Teton 474 384 352 45 842 Twin Falls 2,836 2,641 487 83 5,348 Valley 647 457 138 19 951 Washington 821 779 84 26 1,494 FOTAL 66,126 68,609 19,987 3,803 124,426 Plurality 2,483 16,184							
Minidoka 1,354 1,012 91 33 2,324 Nez Perce 871 874 654 167 1,632 Oneida 272 223 22 8 458 Owyhee 502 622 62 19 1,097 Payette 1,276 1,442 184 40 2,535 Power 266 386 159 52 659 Shoshone 315 224 364 136 439 Teton 474 384 352 45 842 Twin Falls 2,836 2,641 487 83 5,348 Valley 647 457 138 19 951 Washington 821 779 84 26 1,494 Plurality 2,483 16,184 5 124,426							
Nez Perce 871 874 654 167 1,632 Oneida 272 223 22 8 458 Owyhee 502 622 62 19 1,097 Payette 1,276 1,442 184 40 2,535 Power 266 386 159 52 659 Shoshone 315 224 364 136 439 Teton 474 384 352 45 842 Twin Falls 2,836 2,641 487 83 5,348 Valley 647 457 138 19 951 Washington 821 779 84 26 1,494 Plurality 2,483 16,184 124,426 124,426							
Oneida 272 223 22 8 458 Owyhee 502 622 62 19 1,097 Payette 1,276 1,442 184 40 2,535 Power 266 386 159 52 659 Shoshone 315 224 364 136 439 Teton 474 384 352 45 842 Twin Falls 2,836 2,641 487 83 5,348 Valley 647 457 138 19 951 Washington 821 779 84 26 1,494 Plurality 2,483 16,184 5 124,426			,				
Owyhee 502 622 62 19 1,097 Payette 1,276 1,442 184 40 2,535 Power 266 386 159 52 659 Shoshone 315 224 364 136 439 Teton 474 384 352 45 842 Twin Falls 2,836 2,641 487 83 5,348 Valley 647 457 138 19 951 Washington 821 779 84 26 1,494 Plurality 2,483 16,184 5,348 124,426							
Payette 1,276 1,442 184 40 2,535 Power 266 386 159 52 659 Shoshone 315 224 364 136 439 Teton 474 384 352 45 842 Twin Falls 2,836 2,641 487 83 5,348 Valley 647 457 138 19 951 Washington 821 779 84 26 1,494 TOTAL 66,126 68,609 19,987 3,803 124,426 Plurality 2,483 16,184 4 4 4 4							
Power 266 386 159 52 659 Shoshone 315 224 364 136 439 Teton 474 384 352 45 842 Twin Falls 2,836 2,641 487 83 5,348 Valley 647 457 138 19 951 Washington 821 779 84 26 1,494 TOTAL 66,126 68,609 19,987 3,803 124,426 Plurality 2,483 16,184 5 5 5	5						
Shoshone 315 224 364 136 439 Teton 474 384 352 45 842 Twin Falls 2,836 2,641 487 83 5,348 Valley 647 457 138 19 951 Washington 821 779 84 26 1,494 TOTAL 66,126 68,609 19,987 3,803 124,426 Plurality 2,483 16,184		<i>,</i>	,				
Teton 474 384 352 45 842 Twin Falls 2,836 2,641 487 83 5,348 Valley 647 457 138 19 951 Washington 821 779 84 26 1,494 TOTAL 66,126 68,609 19,987 3,803 124,426 Plurality 2,483 16,184							
Twin Falls 2,836 2,641 487 83 5,348 Valley 647 457 138 19 951 Washington 821 779 84 26 1,494 TOTAL 66,126 68,609 19,987 3,803 124,426 Plurality 2,483 16,184							
Valley 647 457 138 19 951 Washington 821 779 84 26 1,494 TOTAL 66,126 68,609 19,987 3,803 124,426 Plurality 2,483 16,184 16 16 16							
Washington 821 779 84 26 1,494 TOTAL 66,126 68,609 19,987 3,803 124,426 Plurality 2,483 16,184 16,184 124,426							
TOTAL 66,126 68,609 19,987 3,803 124,426 Plurality 2,483 16,184 124,426 124,426							
Plurality 2,483 16,184							
		66,126		,	3,803	124,426	
		49.1%			16.0%	100%	

Abstract of Votes (continued) Cast at the Primary Election May 20, 2014

Abstract of Votes (continued) Cast at the Primary Election May 20, 2014

	ATTOKNEY GENERAL						
	Democrat	Republican					
Counties	Bruce S. Bistline	C.T. "Chris" Troupis	Lawrence Wasden				
Ada	8,647	11,848	16,655				
Adams	52	275	384				
Bannock	3,236	2,771	4,453				
Bear Lake	57	461	654				
Benewah	199	565	179				
Bingham	298	1,866	3,471				
Blaine	628	245	605				
Boise	105	515	657				
Bonner	567	2,572	1,999				
Bonneville	579	3,634	6,633				
Boundary	155	843	669				
Butte	43	232	438				
Camas	3	77	156				
Canyon	1,142	5,683	9,404				
Caribou	62	529	912				
Cassia	39	1,010	1,695				
Clark	5	65	146				
Clearwater	176	396	284				
Custer	60	448	551				
Elmore	241	724	1,300				
Franklin	40	589	1,011				
Fremont	58	721	1,753				
Gem	155	1,068	1,376				
Gooding	147	481	1,053				
Idaho	304	1,637	1,193				
Jefferson	73	1,594	2,454				
Jerome	91	504	1,286				
Kootenai	1,776	6,391	4,930				
Latah	1,012	867	765				
Lemhi	100	721	961				
Lewis	82	232	207				
Lincoln	46	152	484				
Madison	64	1,063	2,678				
Minidoka	115	876	1,620				
Nez Perce	824	820	1,052				
Oneida	32	217	276				
Owyhee	76	471	703				
Payette	209	1,145	1,689				
Power	213	213	444				
Shoshone	491	304	238				
Teton	390	321	555				
Twin Falls	502	1,782	4,206				
Valley	146	402	687				
Washington	105	695	984				
TOTAL	23,345	58,025	83,850				
Plurality		· · ·	25,825				
Percentage	100.0%	40.9%	59.1%				

ATTORNEY GENERAL

Abstract of Votes (continued) Cast at the Primary Election May 20, 2014 SUPERINTENDENT OF PUBLIC INSTRUCTION

	SUPERINTENDENT OF PUBLIC INSTRUCTION						
	Democrat	Republican					
Counties	Jana Jones	John R. Eynon	Andrew Grover	Randy Jensen	Sherri Ybarra		
Ada	9,377	5,770	6,829	4,796	8,615		
Adams	53	152	109	128	212		
Bannock	3,235	1,257	949	3,379	1,491		
Bear Lake	58	187	199	397	291		
Benewah	199	437	106	83	104		
Bingham	309	751	1,149	1,853	1,432		
Blaine	673	83	164	194	361		
Boise	112	188	266	227	442		
Bonner	571	1,787	748	847	993		
Bonneville	642	1,983	2,614	2,298	2,865		
Boundary	167	545	317	269	330		
Butte	41	90	127	195	252		
Camas	3	38	37	42	105		
Canyon	1,225	2,995	4,178	2,777	4,071		
Caribou	61	184	248	614	380		
Cassia	42	507	471	1,011	641		
Clark	6	20	73	54	66		
Clearwater	194	257	104	151	137		
Custer	63	275	148	232	324		
Elmore	261	237	311	328	1,190		
Franklin	41	240	363	591	373		
Fremont	60	289	597	678	777		
Gem	164	620	507	463	723		
Gooding	161	213	301	415	542		
Idaho	331	1,483	318	434	583		
Jefferson	81	884	1,255	919	876		
Jerome	103	262	351	516	596		
Kootenai	1,846	5,098	2,496	1,365	1,952		
Latah	1,125	593	247	285	384		
Lemhi	119	383	246	402	574		
Lewis	85	162	67	108	97		
Lincoln	48	92	121	197	210		
Madison	70	709	995	904	906		
Minidoka	120	428	327	1,014	651		
Nez Perce	873	564	270	419	512		
Oneida	31	140	72	171	109		
Owyhee	75	222	258	205	422		
Payette	221	565	610	615	885		
Power	204	47	58	552	66		
Shoshone	506	196	129	74	128		
Teton	454	108	206	281	267		
Twin Falls	545	900	1,141	1,842	1,744		
Valley	150	177	224	194	432		
Washington	109	403	263	429	493		
TOTAL	24,814	32,521	30,569	32,948	38,604		
Plurality	,		,	,	5,656		
Percentage	100.0%	24.2%	22.7%	24.5%	28.7%		

Cast at the Primary Election May 20, 2014							
	SUPRI	SUPREME COURT JUSTICE		APPELLATE COURT JUDGE			
	To Su	cceed:	To Succeed:	To Succeed:			
	Joel H	lorton	Warren E. Jones	Sergio A. Gutierrez			
	Joel	William "Breck"	Warren E.				
Counties	Horton	Seiniger	Jones	Sergio A. Gutierrez			
Ada	23,190	12,490	29,988	30,114			
Adams	429	225	557	571			
Bannock	7,411	3,703	10,504	10,474			
Bear Lake	761	390	1,049	1,097			
Benewah	449	376	549	654			
Bingham	3,814	1,728	5,182	5,154			
Blaine	1,162	493	1,398	1,407			
Boise	799	453	1,015	1,050			
Bonner	3,048	2,013	4,549	4,543			
Bonneville	7,061	3,221	9,052	9,029			
Boundary	973	635	1,308	1,359			
Butte	449	235	633	633			
Camas	171	49	173	181			
Canyon	9,461	5,216	12,155	13,013			
Caribou	1,080	427	1,399	1,438			
Cassia	1,687	876	2,369	2,365			
Clark	159	58	192	207			
Clearwater	450	409	738	721			
Custer	665	363	893	922			
Elmore	1,494	779	2,065	2,067			
Franklin	884	420	1,226	1,197			
Fremont	1,575	859	2,250	2,267			
Gem	1,569	813	2,050	2,092			
Gooding	1,072	626	1,553	1,531			
Idaho	1,875	1,106	2,527	2,636			
Jefferson	2,551	1,306	3,614	3,584			
Jerome	1,289	599	1,748	1,749			
Kootenai	7,954	3,953	10,456	10,553			
Latah	1,704	897	2,265	2,248			
Lemhi	1,144	659	1,582	1,573			
Lewis	339	211	479	514			
Lincoln	448	214	597	599			
Madison	2,382	1,107	3,369	3,371			
Minidoka	1,667	809	2,293	2,293			
Nez Perce	1,857	942	2,494	2,461			
Oneida	333	201	496	484			
Owyhee	862	419	1,103	1,139			
Payette	1,885	973	2,597	2,633			
Power	591	276	822	827			
Shoshone	558	348	640	796			
Teton	813	441	1,155	1,160			
Twin Falls	4,197	2,023	5,690	5,646			
Valley	838	350	1,079	1,066			
Washington	1,239	464	1,479	1,541			
TOTAL	104,339	54,155	139,332	140,959			
Plurality	50,184	0 1,100	107,002	110,707			
Percentage	65.8%	34.2%	100.0%	100.0%			
i ciccinage	00.070	01.470	100.070	100.070			

Abstract of Votes (continued) Cast at the Primary Election May 20, 2014

Abstract of Votes (continued) Cast at the Primary Election May 20, 2014

VOTING STATISTICS

Counties	Total Number of Registered Voters at Cutoff	Number Election Day Registrants	Total Number of Registered Voters	Number of Ballots Cast	% of Registered Voters that Voted
Ada	203,963	3,259	207,222	44,149	21.3%
Adams	2,371	31	2,402	850	35.4%
Bannock	40,102	891	40,993	13,741	33.5%
Bear Lake	3,244	71	3,315	1,452	43.8%
Benewah	4,765	18	4,783	1,096	22.9%
Bingham	19,418	283	19,701	6,412	32.5%
Blaine	11,551	128	11,679	2,274	19.5%
Boise	4,095	127	4,222	1,562	37.0%
Bonner	21,499	524	22,023	6,991	31.7%
Bonneville	47,058	693	47,751	12,593	26.4%
Boundary	5,525	133	5,658	2,276	40.2%
Butte	1,460	62	1,522	878	57.7%
Camas	680	33	713	309	43.3%
Canyon	77,326	599	77,925	17,968	23.1%
Caribou	3,546	116	3,662	1,803	49.2%
Cassia	9,152	139	9,291	3,025	32.6%
Clark	343	21	364	287	78.8%
Clearwater	4,528	34	4,562	1,118	24.5%
Custer	2,783	63	2,846	1,316	46.2%
Elmore	9,416	113	9,529	2,720	28.5%
Franklin	6,052	56	6,108	2,015	33.0%
Fremont	6,413	162	6,575	2,840	43.2%
Gem	8,607	252	8,859	2,932	33.1%
Gooding	5,879	71	5,950	2,056	34.6%
Idaho	9,286	178	9,464	4,123	43.6%
Jefferson	12,474	191	12,665	4,563	36.0%
Jerome	7,510	57	7,567	2,219	29.3%
Kootenai	68,871	694	69,565	14,962	21.5%
Latah	20,206	131	20,337	3,424	16.8%
Lemhi	4,667	52	4,719	2,376	50.3%
Lewis	1,942	20	1,962	772	39.3%
Lincoln	1,847	80	1,927	794	41.2%
Madison	15,400	387	15,787	4,315	27.3%
Minidoka	7,527	175	7,702	2,908	37.8%
Nez Perce	19,461	143	19,604	3,389	17.3%
Oneida	2,366	30	2,396	657	27.4%
Owyhee	4,501	59	4,560	1,444	31.7%
Payette	9,834	245	10,079	3,422	34.0%
Power	3,228	36	3,264	1,110	34.0%
Shoshone	6,206	30	6,236	1,327	21.3%
Teton	5,189	105	5,294	1,783	33.7%
Twin Falls	32,227	358	32,585	7,271	22.3%
Valley	5,708	68	5,776	1,428	24.7%
Washington	4,897	101	4,998	2,032	40.7%
TOTAL	743,123	11,019	754,142	196,982	26.1%

Abstract of Votes

Cast at the General Election	November 4, 2014
Issued by Ben Ysursa, See	cretary of State
1	

	UNITED SENA		U	NITED STA PRESENTA DISTRICT	TES TIVE	UNITED STATES REPRESENTATIVE DISTRICT 2	
	DEM	REP	REP	DEM	WRITE IN	REP	DEM
Counties	Nels Mitchell	Jim Risch	Raul R. Labrador	Shirley G. Ringo	Reed McCandless	Mike Simpson	Richard Stallings
Ada	59,423	69,404	39,880	21,783	0	30,033	36,531
Adams	375	1,022	965	431	0		
Bannock	9,351	12,980				12,080	10,125
Bear Lake	289	1,599				1,516	354
Benewah	719	1,924	1,822	831	0		
Bingham	2,578	8,013				7,603	2,906
Blaine	4,186	2,854				2,915	4,107
Boise	780	1,902	1,788	876	0		
Bonner	4,219	8,462	8,008	4,612	0		
Bonneville	7,564	19,240				19,406	7,242
Boundary	785	2,517	2,441	862	0		
Butte	240	895				819	303
Camas	100	329				314	119
Canyon	12,244	32,063	30,356	13,675	1		
Caribou	327	1,618				1,500	433
Cassia	824	4,616				4,248	1,152
Clark	37	195				203	38
Clearwater	761	1,876	1,732	901	0		
Custer	420	1,361				1,215	519
Elmore	1,543	3,690				3,638	1,579
Franklin	312	2,527				2,389	435
Fremont	720	3,356				3,170	874
Gem	1,236	3,961	3,750	1,415	2		
Gooding	1,021	2,912				2,825	1,086
Idaho	1,246	4,371	4,145	1,472	0		
Jefferson	1,090	5,968				5,685	1,264
Jerome	1,080	3,294				3,104	1,259
Kootenai	11,263	25,681	24,689	12,181	0		
Latah	5,813	5,826	5,035	6,645	0		
Lemhi	654	2,273				2,188	705
Lewis	307	893	790	404	0		
Lincoln	363	972				947	386
Madison	886	5,902				5,413	1,307
Minidoka	981	3,622				3,291	1,271
Nez Perce	4,186	6,974	6,038	5,130	0		
Oneida	174	918				883	212
Owyhee	460	2,117	2,023	540	0		
Payette	1,321	4,366	4,040	1,613	0		
Power	635	1,441				1,350	734
Shoshone	1,407	1,874	1,816	1,483	0		4
Teton	1,909	1,991				1,947	1,950
Twin Falls	5,489	13,309	1.050	1 - 66		12,810	5,910
Valley	1,475	2,067	1,950	1,568	4		
Washington	781	2,421	2,312	855	0	101 400	00.001
TOTAL	151,574	285,596	143,580	77,277	7	131,492	82,801
Plurality	04 70/	134,022	66,303	25.00/	0.00/	48,691	20 (0)
Percentage	34.7%	65.3%	65.0%	35.0%	0.0%	61.4%	38.6%

Abstract of Votes (continued) Cast at the General Election November 4, 2014

	GOVERNOR					
1	DEM	LIB	IND	REP	CON	IND
	A.J.	John T.	Jill	C.L. "Butch"	Steve	IND
Counties	A.J. Balukoff	Bujak	Humble	Otter	Pankey	Pro-Life
Ada	66,347	4,424	2,008	55,407	877	600
Adams	373	57	38	907	24	9
Bannock	10,355	824	629	10,282	254	109
Bear Lake	317	64	82	1,378	40	11
Benewah	781	278	81	1,421	89	21
Bingham	2,942	514	270	6,725	134	59
Blaine	4,363	168	105	2,401	31	28
Boise	846	132	64	1,607	33	21
Bonner	4,410	753	306	6,907	281	142
Bonneville	9,377	1,284	571	15,295	319	141
Boundary	850	252	94	1,997	137	29
Butte	260	43	50	759	12	2
Camas	125	15	14	273	10	0
Canyon	13,536	2,079	732	27,124	564	363
Caribou	450	80	63	1,331	27	4
Cassia	1,162	220	129	3,832	68	39
Clark	48	9	6	167	5	3
Clearwater	943	110	62	1,455	54	29
Custer	441	116	75	1,109	37	16
Elmore	1,664	189	152	3,170	38	46
Franklin	393	117	104	2,163	86	27
Fremont	821	176	104	2,103	56	19
Gem	1,230	217	102	3,543	71	63
Gooding	1,250	160	88	2,474	41	29
Idaho	1,105	186	146	3,495	262	57
Jefferson	1,336	387	140	5,006	99	59
Jerome	1,330	167	108	2,797	62	26
Kootenai	11,750	1,774	562	22,194	475	321
Latah	6,321	432	255	4,542	120	64
Lemhi	667	132	81	1,970	56	22
Lewis	428	39	30	662	42	13
Lincoln	421	37	30	826	13	8
Madison	1,482	393	131	4,671	108	31
Minidoka	1,482	161	96	3,087	57	47
Nez Perce	5,142	284	225	5,369	153	88
Oneida	3,142 179	40	39	3,309 807	25	7
	479	102	69		23	14
Owyhee	1,378	222	124	1,887	67	51
Payette Power	1,378	87	124 60	3,862	33	51 8
Shoshone	1,383	87 160	110	1,208 1,658	33 44	8 29
Teton Twin Falls	1,977	107	120	1,678	24	29 142
	6,477	655	420	11,023	204	143
Valley	1,484	121	47	1,851	22	20
Washington	810	117	62	2,153	38	23
TOTAL	169,556	17,884	8,801	235,405	5,219	2,870
Plurality	20 60/	1 10/	2.00/	65,849	1.00/	0 70/
Percentage	38.6%	4.1%	2.0%	53.5%	1.2%	0.7%

Abstract of Votes (continued) Cast at the General Election November 4, 2014

	GOVERNOR						
			ITE IN CANDIDA				
Counties	Walt Bayes	Marcus Bradley Ellis	Paul Venable	Kurt M. Wertzbaugher	Larry Allen White		
Ada	0	0	14	0	1		
Adams	0	0	0	0	0		
Bannock	0	0	0	0	1		
Bear Lake	0	0	0	0	0		
Benewah	0	0	0	0	0		
Bingham	0	0	0	0	0		
Blaine	0	0	0	0	0		
Boise	0	0	0	0	0		
Bonner	0	0	0	0	0		
Bonneville	1	0	11	0	1		
Boundary	0	0	0	0	0		
Butte	0	0	0	0	0		
Camas	0	0	0	0	0		
Canyon	0	3	20	0	0		
Caribou	0	0	0	0	0		
Cassia	0	0	0	0	0		
Clark	0	0	0	0	0		
Clearwater	0	0	0	0	0		
Custer	0	0	0	0	0		
Elmore	0	0	0	0	0		
Franklin	0	0	0	0	0		
Fremont	0	0	0	0	0		
Gem	2	0	1	0	0		
Gooding	0	0	0	0	0		
Idaho	0	0	1	1	0		
Jefferson	0	0	1	0	1		
Jerome	0	0	1	0	0		
Kootenai	0	0	7	0	0		
Latah	0	0	3	0	0		
Lemhi	0	1	8	0	0		
Lewis	0	0	0	0	0		
Lincoln	1	0	0	0	0		
Madison			6				
	0	0		0	0		
Minidoka	0	0	0	0	0		
Nez Perce	0	0	0	0	0		
Oneida	0	0	1	0	0		
Owyhee	0	0	0	0	0		
Payette	0	0	0	1	0		
Power	0	0	1	0	0		
Shoshone	0	0	0	0	0		
Teton	0	0	0	0	0		
Twin Falls	0	0	2	0	0		
Valley	2	0	0	0	0		
Washington	0	0	2	0	0		
TOTAL	6	4	79	2	4		
Plurality							
Percentage	0.0%	0.0%	0.0%	0.0%	0.0%		

Abstract of Votes (continued)

Cast at the General Election	November 4, 2014
------------------------------	------------------

		LIEUTENANT GOVERNOR		SECRE OF ST		STATE CONTROLLER
	CON	REP	DEM	REP	DEM	REP
Counties	David Hartigan	Brad Little	Bert Marley	Lawerence E. Denney	Holli Woodings	Brandon D Woolf
Ada	3,942	69,905	53,084	55,303	71,667	93,306
Adams	49	1,012	332	887	510	1,127
Bannock	870	10,646	10,672	11,025	10,972	17,303
Bear Lake	96	1,497	281	1,480	380	1,722
Benewah	244	1,661	710	1,805	813	2,166
Bingham	468	7,465	2,577	6,830	3,643	9,043
Blaine	177	2,683	4,015	2,366	4,511	4,524
Boise	186	1,801	668	1,629	1,003	2,151
Bonner	1,024	7,472	4,055	7,862	4,605	9,742
Bonneville	1,235	17,832	7,186	15,600	10,613	20,975
Boundary	405	2,109	761	2,360	884	2,702
Butte	48	839	235	775	323	985
Camas	18	315	104	273	153	377
Canyon	1,899	30,780	11,184	26,844	16,688	36,035
Caribou	100	1,402	419	1,447	465	1,744
Cassia	296	4,343	774	3,937	1,442	4,823
Clark	12	182	29	160	61	199
Clearwater	116	1,707	776	1,675	917	2,106
Custer	107	1,245	404	1,220	521	1,454
Elmore	266	3,553	1,365	3,108	2,037	4,347
Franklin	159	2,369	341	2,405	416	2,715
Fremont	158	3,207	670	2,897	1,104	3,613
Gem	299	4,076	838	3,433	1,689	4,297
Gooding	232	2,732	917	2,403	1,439	3,355
Idaho	366	4,068	1,126	4,078	1,450	4,710
Jefferson	338	5,596	1,050	5,138	1,803	6,247
Jerome	256	3,076	1,018	2,636	1,674	3,702
Kootenai	1,634	23,980	10,936	24,253	12,235	29,614
Latah	391	5,505	5,577	5,193	6,214	8,073
Lemhi	135	2,124	631	2,050	817	2,402
Lewis	61	829	295	783	392	1,016
Lincoln	63	944	316	770	527	1,094
Madison	283	5,467	925	5,132	1,522	6,035
Minidoka	243	3,375	929	2,874	1,626	3,789
Nez Perce	326	6,480	4,220	5,946	5,031	9,058
Oneida	42	846	208	871	215	977
Owyhee	124	2,048	412	1,849	696	2,289
Payette	223	4,290	1,131	3,650	1,982	4,856
Power	77	1,271	704	1,236	814	1,777
Shoshone	146	1,748	1,362	1,628	1,624	2,434
Teton	89	1,918	1,819	1,771	2,050	2,574
Twin Falls	1,275	12,362	4,915	10,527	7,927	15,315
Valley	86	2,112	1,304	1,711	1,745	2,588
Washington	141	2,396	642	2,031	1,153	2,652
TOTAL	18,705	271,268	141,917	241,851	188,353	342,013
Plurality	4.3%	129,351 62.8%	32.9%	53,498 56.2%	43.8%	100.0%
Percentage	4.3%	02.8%	52.9%	J0.2%	43.8%	100.0%

Abstract of Votes (continued) Cast at the General Election November 4, 2014

		ATE SURER	ATTORNEY GENERAL		SUPERINTE PUBLIC INS	
	REP	DEM	REP	DEM	DEM	REP
Counties	Ron Crane	Deborah Silver	Bruce S. Bistline	Lawrence Wasden	Jana Jones	Sherri Ybarra
Ada	62,305	62,607	49,816	75,096	74,340	52,553
Adams	953	419	357	1,006	489	893
Bannock	11,666	10,142	9,718	12,186	12,312	9,457
Bear Lake	1,525	341	302	1,561	458	1,403
Benewah	1,741	846	791	1,755	904	1,677
Bingham	7,380	3,081	2,460	7,988	5,086	5,282
Blaine	2,521	4,276	3,824	2,985	4,638	2,180
Boise	1,754	876	707	1,915	1,019	1,625
Bonner	7,977	4,399	4,346	8,042	4,853	7,433
Bonneville	17,107	8,832	6,415	19,570	14,871	11,665
Boundary	2,387	845	810	2,402	1,036	2,174
Butte	800	287	220	864	466	635
Camas	303	120	92	329	171	259
Canyon	29,638	13,848	10,887	32,458	19,068	24,190
Caribou	1,519	399	357	1,555	637	1,258
Cassia	4,350	1,031	819	4,554	2,310	3,083
Clark	176	43	33	187	100	132
Clearwater	1,688	888	755	1,789	1,052	1,506
Custer	1,263	466	398	1,313	679	1,076
Elmore	3,357	1,770	1,404	3,704	1,981	3,160
Franklin	2,428	364	329	2,442	705	2,117
Fremont	3,075	929	631	3,378	1,533	2,441
Gem	3,663	1,452	1,141	3,950	1,761	3,324
Gooding	2,534	1,305	951	2,871	1,769	2,030
Idaho	4,228	1,300	1,103	4,355	1,682	3,852
Jefferson	5,528	1,404	977	5,928	2,747	4,156
Jerome	2,778	1,536	1,002	3,315	1,944	2,356
Kootenai	24,379	11,887	10,840	25,197	13,486	22,518
Latah	5,312	5,981	5,262	5,979	6,763	4,592
Lemhi	2,099	744	622	2,223	962	1,866
Lewis	818	351	289	872	496	682
Lincoln	844	442	324	966	636	658
Madison	5,353	1,233	729	5,912	2,654	3,962
Minidoka	3,340	1,170	958	3,517	2,019	2,488
Nez Perce	6,206	4,706	3,979	6,885	5,740	5,189
Oneida	880	199	187	899	307	776
Owyhee	2,015	548	425	2,132	749	1,782
Payette	3,991	1,567	1,247	4,322	2,065	3,483
Power	1,252	781	663	1,363	1,076	979
Shoshone	1,678	1,538	1,434	1,750	1,664	1,614
Teton	1,870	1,907	1,797	1,974	2,295	1,525
Twin Falls	11,179	7,247	4,712	13,597	9,093	9,319
Valley	1,882	1,542	1,311	2,105	1,701	1,717
Washington	2,302	838	657	2,481	1,166	1,982
TOTAL	260,044	166,487	136,081	289,672	211,483	217,049
Plurality	93,557			153,591		5,566
Percentage	61.0%	39.0%	32.0%	68.0%	49.4%	50.6%

Abstract of Votes (continued) Cast at the General Election November 4, 2014

VOTING STATISTICS

	Total Number of Registered	Number Election Day	Total Number of Registered	Number of	% of Registered Voters that
Counties	Voters at Cutoff	Registrants	Voters	Ballots Cast	Voted
Ada	209,431	17,205	226,636	131,038	57.8%
Adams	2,398	73	2,471	1,428	57.8%
Bannock	39,995	2,238	42,233	22,730	53.8%
Bear Lake	3,207	90	3,297	1,938	58.8%
Benewah	4,789	92	4,881	2,753	56.4%
Bingham	19,331	725	20,056	10,748	53.6%
Blaine	11,518	620	12,138	7,156	59.0%
Boise	4,212	204	4,416	2,740	62.0%
Bonner	21,761	868	22,629	12,979	57.4%
Bonneville	47,036	2,626	49,662	27,349	55.1%
Boundary	5,529	226	5,755	3,417	59.4%
Butte	1,494	70	1,564	1,189	76.0%
Camas	674	28	702	446	63.5%
Canyon	79,339	1,965	81,304	44,971	55.3%
Caribou	3,565	91	3,656	1,992	54.5%
Cassia	9,262	424	9,686	5,517	57.0%
Clark	368	7	375	245	65.3%
Clearwater	4,436	138	4,574	2,713	59.3%
Custer	2,765	100	2,865	1,829	63.8%
Elmore	9,477	493	9,970	5,327	53.4%
Franklin	6,040	110	6,150	2,948	47.9%
Fremont	6,444	280	6,724	4,163	61.9%
Gem	8,784	410	9,194	5,300	57.6%
Gooding	5,895	299	6,194	4,006	64.7%
Idaho	9,326	208	9,534	5,773	60.6%
Jefferson	12,537	433	12,970	7,155	55.2%
Jerome	7,421	344	7,765	4,458	57.4%
Kootenai	68,940	2,800	71,740	37,408	52.1%
Latah	20,552	1,660	22,212	11,878	53.5%
Lemhi	4,742	99	4,841	2,997	61.9%
Lewis	1,952	63	2,015	1,227	60.9%
Lincoln	1,918	132	2,050	1,361	66.4%
Madison	15,237	732	15,969	6,767	42.4%
Minidoka	7,551	397	7,948	4,677	58.8%
Nez Perce	19,628	835	20,463	11,393	55.7%
Oneida	2,348	75	2,423	1,167	48.2%
Owyhee	4,518	237	4,755	2,621	55.1%
Payette	10,066	447	10,513	5,770	54.9%
Power	3,240	99	3,339	2,140	64.1%
Shoshone	6,149	166	6,315	3,488	55.2%
Teton	5,457	376	5,833	4,035	69.2%
Twin Falls	32,393	2,262	34,655	19,209	55.4%
Valley	5,771	352	6,123	3,593	58.7%
Washington	4,855	259	5,114	3,268	63.9%
TOTAL	752,351	41,358	793,709	445,307	56.1%

Abstract of Votes (continued)

Cast at the General Election November 4, 2014

CONSTITUTIONAL AMENDMENT

H.J.R. 2

Confirms that the legislature may authorize executive rulemaking; however, the legislature shall not relinquish oversight.

Counties	YES	NO
Ada	59,539	61,700
Adams	666	682
Bannock	10,713	10,158
Bear Lake	1,063	791
Benewah	1,078	1,523
Bingham	5,417	4,679
Blaine	2,689	3,472
Boise	1,208	1,367
Bonner	4,949	6,742
Bonneville	· · ·	
	13,257	11,562
Boundary	1,542	1,649
Butte	550	506
Camas	194	223
Canyon	19,880	20,542
Caribou	1,075	830
Cassia	3,327	1,814
Clark	110	115
Clearwater	1,122	1,309
Custer	762	947
Elmore	2,367	2,472
Franklin	1,340	1,208
Fremont	1,863	1,986
Gem	2,089	2,557
Gooding	1,804	1,828
Idaho	2,740	2,601
Jefferson	3,538	3,100
Jerome	2,061	2,055
Kootenai	14,975	19,309
Latah	5,106	5,492
Lemhi	1,360	1,355
Lewis	619	548
Lincoln	598	651
Madison	3,774	2,597
Minidoka	2,502	1,759
Nez Perce	4,992	5,198
Oneida	563	506
Owyhee	1,271	1,205
Payette	2,589	2,588
Power	983	943
Shoshone	1,450	1,621
Teton	· · · · · · · · · · · · · · · · · · ·	-
	1,465	1,989
Twin Falls	9,008	8,514
Valley	1,473	1,742
Washington	1,560	1,501
TOTAL	201,231	205,936
Plurality		4,705
Percentage	49.4%	50.6%



Wolf Pair


Photo Courtesy of Idaho Tourism



Yellowstone Bear World

Photo Courtesy of Idaho Tourism

Education



University of Idaho

Photo courtesy of University of Idaho

Education in Idaho

Idaho's State Department of Education was organized in 1891, the first year of Idaho's statehood. The first State Superintendent of Public Instruction, Joseph Harroun, was assisted by one staff member and a part-time secretary as he met his statutory responsibilities for summarizing reports from county school superintendents, awarding certificates to qualified teachers, preparing lists of acceptable textbooks, preparing courses of study for the schools, and presiding over meetings of the State Board of Education.

In 1911, Governor James H. Hawley proposed a reorganization of the state's educational system into a form similar to today's structure - that is, a single State Board of Education responsible for the general supervision of Idaho's educational institutions and public school system. The board was comprised originally of six members, five appointed by the governor to a 5-year term, and the elected Superintendent of Public Instruction (membership was later increased to seven appointed members). The enabling legislation, passed in 1913, also established a Commissioner of Education to serve as an advisor to the board and to work with both public school administrators and the state's higher education institutions.

In time, however, it became evident that there was duplication between the Commissioner of Education, appointed by the State Board of Education, and the elected Superintendent of Public Instruction, who served as a member of the board. Thus, in 1933, the Idaho Legislature eliminated the Commissioner of Education and named the State Superintendent of Public Instruction as the executive secretary of the State Board of Education, with the superintendent's staff located in the State Department of Education. The 1947 Idaho Legislature set the framework for today's system of educational governance in Idaho. Among the 30 educational measures enacted during the session was the official establishment of a State Department of Education with responsibility in a variety of areas: the school lunch program, school transportation, teacher certification, curriculum development, and other public school concerns. The department's eight staff members handled the work.

Today the Idaho State Department of Education is organized into programs. The programs within the State Department of Education work closely together to ensure the needs of all Idaho students are being met. Here is an example of some of the programs:

Child Nutrition monitors the National School Lunch Program, Breakfast, USDA Foods, Summer Food, Child and Adult Food, After School and At Risk Programs.

Content and Curriculum includes the Content Areas and Instructional Services.

Elementary and Secondary Education includes all Elementary and Secondary Education Act program funding and assistance to schools.

School Support and Advanced Opportunities includes Safe and Drug Free Schools Program, School Health, Advanced Opportunities, GEAR UP, Suicide Prevention, 21st Century Community Learning Centers, Driver Education and Indian Education.

Public School Finance distributes the public school state appropriation.

School Choice includes Charter School, Alternative School and Home School support.

Source: State Department of Education

Idaho's Endowment Trusts

When Idaho became a state in 1890. the Admission's Act granted the new state about 3 million acres of federal lands for public school support (sections 16 and 36 of every township) and another 650 thousand acres for support of eight other endowment beneficiaries. The State Constitution placed the management of these lands into the hands of the five-member State Board of Land Commissioners composed of the Governor, Secretary of State, Attorney General, State Controller and Superintendent of Public Instruction. The Constitution gave the State Treasurer the responsibility for management of the financial assets generated by the endowment lands.

In 1905, the Legislature created the Department of Lands to support the Land Board. Over the years the board sold and exchanged properties so that about 2.1 million acres of public school endowment lands remain and about 350,000 acres of the other eight beneficiaries land remain. In addition to land sales and mineral revenue, the Land Board chose to deposit timber sale revenue into the permanent endowment. It chose to place lease revenues into the income funds for annual distribution along with the earnings from the permanent funds.

In 1969, the Legislature created an Endowment Fund Investment Board (EFIB) to manage the financial assets.

Institution	Idaho Land Grants	Remaining Acres 6/13	Percent Remain	Percent of Total	
Public Schools	2,982,683	2,073,167	69.5%	84.9%	
Agricultural College	90,000	33,501	37.2%	1.4%	
Charitable Institutions	150,000	77,254	51.5%	3.2%	
Normal School	100,000	59,679	59.7%	2.4%	
Penitentiary	50,000	28,908	57.8%	1.2%	
School of Science	100,000	75,490	75.5%	3.1%	
Mental Hospital	50,000	31,438	62.9%	1.3%	
University of Idaho*	96,080	55,180	57.4%	2.3%	
Capitol Endowment	32,000	7,283	22.8%	0.3%	
Total	3,650,763	2,441,900	66.9%	100.0%	
* Includes 46,080 acres granted Feb. 18, 1881 to University of Idaho					

• Public school endowment lands comprise 85% of the total endowment lands.

Sixty-seven percent of original or exchanged endowment lands remain.

Source: Idaho Fiscal Facts 2014: A Legislator's Handbook of Facts, Figures, & Trends

Universities

Boise State University

President: Dr. Robert Kustra Boise, ID 83725 (208) 426-1000 www.boisestate.edu Degrees: 9 doctorate, 79 master's, 99 undergraduate, 18 graduate certificate



Boise State University

Boise State University is a public, metropolitan research university offering an array of undergraduate and graduate degrees and experiences that foster student success, lifelong learning, community engagement, innovation and creativity. Research and creative activity advance new knowledge and benefit students, the community, state and nation. With its exceptional faculty, staff and student body, and its location in the heart of a thriving metropolitan area, the university is an engine that drives the Idaho economy, providing significant return on public investment.

Boise State's 22,678 students represent Idaho, the nation and the world. Students can choose from academic programs in seven colleges — Arts and Sciences, Business and Economics, Education, Engineering, Health Sciences, Social Sciences and Public Affairs, and Graduate

Photo courtesy of Boise State University

Studies. In addition, classroom learning can be enhanced by interning with the State Legislature, government agencies, or one of the many private businesses or industries in the area. Students also have the opportunity to study abroad in more than 50 countries.

Faculty members are dedicated to excellence in teaching, research and creative activity. Undergraduate and graduate students have the opportunity to work alongside and study under some of the West's most respected scientists, artists, researchers and educators across disciplines. This hands-on experience both enhances and expands students' education and prepares them for future careers in arts, humanities, health care, science, technology and more.

Boise State scientists are engaged in world-class studies both on campus and around the globe in areas such as geosciences; sensors; materials science; energy, health and public policy; and creative writing. Emerging research strengths include resource economics; ecological biology; computer science; STEM education (science, technology, engineering and math); and biomolecular sciences studies aimed at identifying, preventing, eradicating and treating diseases such as cancer, Alzheimer's and Parkinson's.

The campus boasts several state-of-theart facilities, including the Micron Business and Economics Building, the Environmental Research Building, the Interactive Learning Center and the Norco Building that houses the School of Nursing and University Health Services. Campus life offers adventure and activity as more than 200 student organizations and a beautiful Student Recreation Center provide opportunities for both individual development and fun.

The university's main entertainment venues include the Special Events Center, Bronco Stadium, Taco Bell Arena and the Morrison Center for the Performing Arts. More than one million visitors come to campus annually for Nobel and Pulitzer Prize-winning speakers, Bronco football, cultural festivals, the Martin Luther King Jr. Human Rights Celebration and other signature events.

Idaho State University

President: Arthur C. Vailas Pocatello, ID 83202 (208) 282-3440 www.isu.edu Degrees: Vocational Certificates, Associate, Baccalaureate, Master's Educational Specialist Certificate, Doctoral



Idaho State University

Idaho State University has served the citizens of Idaho since 1901, when the institution was first established as the Academy of Idaho. Renamed the Idaho Technical Institute in 1915 and reorganized as the Southern Branch of the University of Photo courtesy of Idaho State University

Idaho in 1927, it was established as Idaho State College in 1947. By action of the 37th Idaho Legislature, the institution became Idaho State University on July 1, 1963.

On January 18, 2011 the prestigious Carnegie Foundation designated Idaho State University as a Research High University, a classification enjoyed by less than 100 of the nation's more than 4,400 universities.

Today, ISU enrolls nearly 14,500 students each semester in more than 200 top-flight certificate and degree programs in the colleges of Arts & Letters, Business, Education, Science & Engineering, Technology, the Division of Health Sciences and the Graduate School. Credits awarded by ISU are accepted at all recognized colleges and universities in the United States.

Idaho State University is the state's designated leader for education in the health professions and trains healthcare professionals in fields ranging from dental hygiene and dietetics to nursing, pharmacy, physical therapy, physician assistants and radiology, as well as offering residencies in dentistry and pharmacy, as well as for physicians specializing in family practice. The Pocatello Family Medicine clinic operates in conjunction with Health West, and offers resident physicians and other health care students professional opportunities for clinical experience.

ISU enrolls more than 2,000 students each semester in 46 master's and 13 doctoral programs, including doctor of pharmacy, doctor of physical therapy, doctor of audiology, doctor of philosophy, doctor of education and doctor of arts degrees. ISU pioneered the doctor of arts degree, which emphasizes excellence in college teaching in interdisciplinary programs in English, biology, mathematics and political science. In addition, a doctoral degree in nuclear science and engineering and an interdisciplinary master's degree in hazardous waste management are offered in conjunction with the University of Idaho and the Idaho National Laboratory.

ISU offers educational programs through a variety of innovative delivery methods and options. The Idaho State University/University of Idaho Center for Higher Education at Idaho Falls offers many complete associate, baccalaureate and graduate degree programs. Both daytime and evening courses are offered. The University also offers academic programs at outreach centers at Twin Falls, Meridian and Coeur d'Alene and delivers regular courses, continuing education classes and special programs for high school students to outlying communities via state-of-the art two-way audio-video technology.

Idaho State University's presence in the Treasure Valley began in the early 1970s with clinical pharmacy rotations at the Veteran Affairs Medical Center in Boise and the Nampa State School.

Since then more than 20 graduate and undergraduate degrees have been added with most fields of study in the health professions and sciences.

As programs have grown, so too has ISU's physical space-moving from leased facilities in Boise to the Idaho State University Meridian Health Science Center in August 2009. The ISU-Meridian Health Science Center, which spans four acres, houses nine distance-learning classrooms. the L.S. Skaggs Pharmacy Complex; counseling and speech and language clinics; and human patient simulation and clinical/ medical science laboratories. The Delta Dental of Idaho Dental Residency Clinic opened in 2011, provides advanced training for dentists and treatment for underserved patients. ISU Meridian provides clinics in counseling, dentistry and speech and language.

Unique to ISU-Meridian is its partnership with Joint School District No. 2 whose administrative offices and Renaissance Magnet High School are adjacent to the University. Renaissance students interested in careers in medical sciences and research have the opportunity to use ISU laboratories and resources.

ISU-Meridian serves as the higher education anchor of THE CORE an 1,800acre business enterprise corridor with public and private partners committed to building the economy through innovations in health, research and technology.

In addition to its outstanding academic and applied technology classroom and laboratory facilities, ISU is also home to the Holt Arena, the first indoor stadium on a U.S. college campus; the Oboler Library, which houses over three-quarters of a million books and other items; and the newly remodeled Idaho Museum of Natural History. The ISU Research and Business Park is home to the Business & Technology Center; the Idaho Veterans Home, operated in conjunction with the State of Idaho; the Southeastern District Health Department; the RISE Complex and the Idaho Accelerator Center, operated by ISU in cooperation with the Department of Energy and the INL housing particle accelerators for nuclear research and applications in medicine, agriculture and industry.

The L.E. and Thelma E. Stephens Performing Arts Center, a \$34 million structure built primarily with private funding is one of the most acoustically perfect concert halls in the United States. This unique, state-of-the art facility has three theatrical venues for presenting a variety of musical, dramatic and dance performances, and also includes instructional space and the offices of ISU's School of the Performing Arts.

University of Idaho

President: Chuck Staben Moscow, ID 83844-3151 (208) 885-6365 www.uidaho.edu Degrees: Bachelor's, master's, doctoral, law and specialist



University of Idaho

The University of Idaho was created in 1889 by Idaho's territorial legislature as the soon-to-be state's premier land-grant research university. In 2014, UI celebrated its 125th anniversary, a legacy that includes more than 115,000 awarded degrees.

UI's 1,585-acre main residential

Photo courtesy of University of Idaho

campus is located in Moscow, Idaho. Its more than 10,000 students are drawn to UI's reputation for academic excellence, exceptional student living and learning environment and outstanding creative and research opportunities. UI is committed to building a student-centered, engaged learning environment; being a leader in globally competitive research and learning; and staying connected with the community through Extension and other outreach facilities across the state of Idaho. The University of Idaho has a nearly \$1 billion impact on the state of Idaho and returns \$9 for every \$1 the state invests.

University of Idaho students have access to more than 130 areas of undergraduate study in nine colleges: Agricultural and Life Sciences; Business and Economics; Education; Engineering: Letters, Arts and Social Sciences: Natural Resources: Science; Law; and Graduate Studies. UI is also a leader in the Washington-Idaho regional program in veterinary medicine and the Washington, Wyoming, Alaska, Montana and Idaho (WWAMI) Regional Medical Education Program. The university offers 126 graduate degrees — 88 master's and 32 doctorate, as well as specialist and certificate programs. The university has the only American Bar Association-accredited law program in the state. The university offers a wide range of financial support for its students, awarding more than \$25 million in scholarships annually.

The Moscow campus is home to the Vandal athletic teams and the Kibbie-ASUI Activity Center. The campus also houses two arboreta and a botanical garden, with a combined 80 acres of gardens, ponds, trees and plants from across the globe. The Student Recreation Center includes the tallest freestanding climbing wall of any U.S. college (55 feet), and a well-maintained fitness area with a wide offering of classes.

The University of Idaho Library is the largest in the state of Idaho and has served for more than 100 years as an official regional depository of U.S. federal government publications. It includes Special Collections that are invaluable for researchers, including databases of historic photographs, state documents, university historical documents, rare books, digital collections and the newly digitized International Jazz Collections, the premiere jazz archives in the Pacific Northwest.

UI also has centers in Boise, Coeur d'Alene and Idaho Falls, which serve more than 1,000 students, as well as robust online course offerings and a dual-credit program for Idaho's high school students. In addition, the University of Idaho system includes more than 70 research facilities and centers, including Extension offices in 42 counties, on three American Indian reservations and 11 regional research and extension centers.

The University of Idaho is a leader in research in a number of categories and is classified by the Carnegie Foundation as a "high research activity" institution. UI received nearly \$96 million in research funding in fiscal year 2014, and conducts more than 70 percent of the funded research and grants the most doctoral degrees statewide. Undergraduate and graduate students participate in research projects alongside the university's world-class staff and faculty researchers.

In 2016, the university is scheduled to open the Integrated Research and Innovation Center, a multimillion-dollar research facility that offers laboratory, office and meeting space for faculty, staff and student researchers from across university disciplines. It will also include state-of-theart visualization laboratory, as well as space for core research facilities, equipment, video conferencing and other specialized needs.

The University of Idaho is a member of the Association of Public Land-Grant Universities and is accredited by the Northwest Commission on Colleges and Universities. Additional approval or accreditation for specific programs has been granted by a wide range of national organizations.

Colleges College of Southern Idaho

President: Dr. Jerry Beck Twin Falls, ID 83303-1238 (208) 733-9554 www.csi.edu Degrees: Associate and Certificate



College of Southern Idaho

The College of Southern Idaho in Twin Falls was established in 1965 by voters in Twin Falls and Jerome Counties. Over the years, the campus has grown to more than 20 buildings on a beautifully landscaped 215-acre campus. In 2010, CSI added a new 72,000 square foot Health Science and Human Services building on its 120-acre expansion just north of the main campus. This building houses 15 high-demand health science programs, including Nursing, Radiologic Technology, and a four-year Dental Hygiene program. It became Idaho's first LEED-certified college building. CSI's latest LEED construction project, the 41,000 square foot Applied Technology and Innovation Center (ATIC), will house Wind Energy, Manufacturing Technology, Environmental Technology, Drafting, and Heating and Air Conditioning programs. It is scheduled to be finished in Photo courtesy of College of Southern Idaho

the spring of 2014.

More than 9,000 students now enroll in CSI's spring and fall semesters. Approximately 1,000 students enroll in the flexible four- to six-week summer semester programs. CSI offers 135 academic and technical degree and certificate programs for first and second-year students as well as for those who need shorter-term training for new careers or career enhancement.

CSI has dual credit agreements with 70 high schools from all over the state of Idaho which allow high school juniors and seniors to earn college and high school credits concurrently. Each year, approximately 2,500 high school students earn some 13,000 CSI credits before they graduate from high school, which not only saves them and their families money, but also gives them a beneficial head start in college.

Two hundred-fifty students live in

dorms on campus. Another 100 live in the nearby, campus-owned North View Apartments. The new 40-unit, CSI-owned Eagle View Student Apartments, which will be completed for fall 2013, will house 80 more students within walking distance of the campus. The privately owned Campus Park apartment complex across the street from CSI accommodates another 500 students within easy walking distance to classes.

Tuition and fees remain among the lowest in Idaho. Students pay \$115/ credit. (At this writing, the CSI Board of Trustees has not voted on tuition/fees for the 2015/2016 school year.)

The student-elected Senate and Executive Cabinet play an active role in all decisions affecting student life and activities each year. A Program Board of students, faculty, and staff provides many entertainment and enrichment events throughout the year, including music, magic, and comedy.

The CSI Honors and Phi Theta Kappa

program are attractive to students who want to enhance their college resumes with high-achievement classes and leadership opportunities. Idaho's New Century Scholar, an academic honor awarded to one community college student from each state, has been a CSI student from 2006 - 2012.

Southern Idaho students outside of Twin Falls are able to take classes at one of CSI's four off-campus centers in Idaho Falls, Burley, Hailey, and Gooding. Many of these classes have instructors right in their classrooms while others are delivered in real time via interactive. microwave transmission from the Twin Falls campus. More than 140 classes and 13 degree programs are offered online and that number is growing. CSI also offers its students the ability to earn bachelor's and master's degrees on campus without leaving Twin Falls, thanks to its partnerships with the University of Idaho, Idaho State University, and Boise State University. Twenty-two such programs are currently available with more under consideration.

College of Western Idaho President: Dr. Berton Glandon Nampa ID 83687 (208) 562-3000 www.cwidaho.cc Degrees: Associate and Certificate



College of Western Idaho

Photo courtesy of College of Western Idaho

As a forward-thinking community college, the College of Western Idaho (CWI) partners with public and private entities throughout the community to adequately prepare a skilled workforce to achieve a higher level of degree and skills necessary to position Idaho as a leader in quality of life and strong economic stability. CWI's mission is to offer affordable, open-access to comprehensive and quality teaching and learning opportunities. The College offers a full range of academic and professionaltechnical courses leading to Associate of Arts, Science, or Applied Science degrees, professional-technical degrees, continuing education credits, and specialty skill certificates.

Created by a super-majority of voters in Ada and Canvon counties on May 22. 2007, CWI is the not only the newest Idaho community college, but has quickly become the largest with dedication focused on serving Idaho's largest population hub in western Idaho. Since its first offering of classes in January 2009, the enrollment at CWI has increased over 250 percent. Today, CWI serves more than 10,000 credit students and an additional 10,000 non-credit training participants. Students can choose from classes offered in Boise or Nampa, or online; which are offered through day, evening, and weekend hours to accommodate those with more challenging schedules. CWI has articulation agreements with both public and private colleges and universities, allowing students to transfer associate degree credits when ready to pursue a bachelor's degree. CWI also offers basic academic classes to help prepare for a GED, dual credit for high school students, and customized career training for working professionals.

The CWI student body has embraced the entrepreneurial spirit of the new college through implementation of an active student government and a variety of social and academic clubs that provide additional enrichment opportunities and experiences. These student organizations are already contributing thousands of community service hours and earning national recognition for their exceptional skills. Three student clubs, SkillsUSA, Business Professional of America, and Speech and Debate, are competing and winning national honors - including securing recognition as the No. 1 community college in the nation for Speech and Debate an amazing four out of five years.

CWI consists of nearly 1,000 employees, most of whom possess a master's degree or several years' experience within the applicable discipline of their role. The success of CWI students and programs is supported by the phenomenal faculty and staff who share the passion and dedication of the College's mission and take great lengths to ensure each student has the opportunity for success and is prepared for the next phase in their lives. This exceptional group also works closely with members of the business community to ensure Idaho's workforce needs are met with highly-educated and productive graduates. With more than 50 credit and hundreds of non-credit programs to choose from, and credit classes at just \$136 per credit, CWI truly is a valuable higher educational resource for Idaho.

Eastern Idaho Technical College

President: Steven K. Albiston Idaho Falls, ID 83404 (208) 524-3000 www.eitc.edu



East Idaho Technical College

Eastern Idaho Technical College (EITC) in Idaho Falls offers educational programs in professional-technical fields, short-term customized training, continuing education and community services to meet the needs of students, business and industry, and the communities in its service delivery area (Lemhi, Custer, Butte, Fremont, Madison, Teton, Jefferson, Clark, and Bonneville counties). Ninety-eight percent of the student body are Idaho residents. During fiscal year 2014, the College enrolled 1,196 pre-employment credit students, and more than 12,000 students in a combination of short-term

Photo courtesy of EITC

training, adult basic education, and community education courses. The College establishes and maintains collaborative partnerships with area school districts, universities, business and industry, government agencies, and other regional entities, to promote economic development and coordinate delivery of services. Also offered are joint high school and EITC programs, through Tech Prep and the Eastern Idaho Professional-Technical High School. EITC, created in 1969, is accredited by the Northwest Commission on Colleges and Universities.

Lewis-Clark State College

President: Dr. J. Anthony Fernandez Lewiston, ID 83501 (208) 792-5272 www.lcsc.edu Degrees: Baccalaureate, Associate, Certificate of Completion



Lewis-Clark State College

Lewis-Clark State College, established in 1893, has a proud heritage and continuing tradition of service to the state and the nation through its unique, three-fold mission of academic programs, professional-technical programs, and community college/community support programs.

Lewis-Clark State College is a regional undergraduate institution offering baccalaureate degrees in education, nursing, business, social work, criminal justice, as well as in the liberal arts and sciences. The college has a wide variety of professional-technical programs leading to certificates, associate's degrees and bachelor's degrees in applied technology. The college also offers several programs for individuals with other educational goals, including a large GED program.

Lewis-Clark State College is accredited by the Northwest Commission on Colleges and Universities. LCSC has the following specialized accreditations:

• Nursing – Commission on Collegiate Nursing Education and the Idaho State Board of Nursing

Photo courtesy of LCSC


- Teacher Education Council for the Accreditation of Educator Preparation
- Radiographic Science Joint Review Committee on Education in Radiologic Technology
- Social Work National Council on Social Work Education
- Business International Assembly for Collegiate Business Education
- Medical Assisting Commission on Accreditation of Allied Health Education Programs
- Automotive Mechanics Technology

 National Automotive Technicians Education Foundation
- Collision Repair National Automotive Education Foundation

The college is a member of the American Association of State Colleges and Universities, Council for the Advancement and Support of Education, University Continuing Education Association, and American Association of Colleges of Teacher Education.

North Idaho College

President: Joe Dunlap Coeur d'Alene, ID 83814 (208) 769-3303 www.nic.edu Degrees: Associate's degrees; associate of applied science degrees, certificates



North Idaho College

Founded in 1933, North Idaho College is a comprehensive community college located on the beautiful shores of Lake Coeur d'Alene. NIC offers degrees and certificates in a wide spectrum of academic transfer, professional-technical, and general education programs.

The college serves a five-county

Photo courtesy of North Idaho College

region with outreach centers in Bonners Ferry, Kellogg, and Sandpoint, and has an extensive array of Internet and interactive video conferencing courses. NIC also plays a key role in the region's economic development by preparing competent, trained employees for area businesses, industries, and governmental agencies.

Photo courtesy of Boise Bible College



Boise Bible College

Independent Colleges and Universities Boise Bible College

President: Terry Stine

Boise, ID 83714 (208) 376-7731 www.boisebible.edu Degrees: Bachelor of Arts, Bachelor of Science, Associate of Science



Boise Bible College

Boise Bible College began in 1945 as a ministry of the Boise First Church of Christ. The college is accredited by the Association for Biblical Higher Education (ABHE located in Orlando, Florida), is recognized by the Idaho State Department of Education and is a non-profit 501(c)3 organization. The college has consistently followed its primary mission and purpose: the intentional development of Christian leaders with a Biblical worldview who will serve the local and global church. Most of the student body comes from the Pacific Northwest and the Intermountain West, but the college increasingly draws students from all over the U.S. and abroad.

BBC is located on a 16-acre campus at the northwest edge of Boise, just south of the Boise River and only minutes from numerous opportunities for recreation, amusement, shopping and employment. The BBC campus is not only in a great location, it is continually being developed to accommodate a growing student body. In recent years several major additions to

Photo courtesy of Boise Bible College

the facilities have been finished including:

- New modern classrooms,
- A large meeting room for chapel, special events, and banquets,
- Aresidencehallwithmanyconveniences
- A student center including a coffee bar and gathering areas

BBC has consistently been a nondenominational college, predominately associated with independent congregations identifying themselves with the Christian Church and Churches of Christ, Boise Bible College values Christian character, servant leadership, and excellence in an academic atmosphere and a caring community. At BBC, we focus on learning, loving and living. Our students are pushed academically and find direction in God's Word. They are given many opportunities to practice the leadership skills they are taught in the classroom. Our desire is that they go into the world putting their faith into practice as they serve as leaders in all types of occupations.

Brigham Young University-Idaho

President: Dr. Clark G. Gilbert Rexburg, ID 83460 (208) 496-1111 www.byui.edu Degrees: Associate of Arts, Associate of Science, Associate of Applied Science, Bachelor of Arts, Bachelor of Fine Arts, Bachelor of Science



Brigham Young University – Idaho

Brigham Young University-Idaho is a private, four-year university affiliated with The Church of Jesus Christ of Latterday Saints. Guided by that affiliation, BYU-Idaho seeks to create a wholesome learning environment in which students can strengthen their commitment to their faith and receive a quality education that prepares them for leadership in the home, the community, and the workplace.

A comprehensive liberal arts, professional, and scientific curriculum is offered. BYU-Idaho is a two-tiered institution, providing students with a choice of 25 associate degrees and 103 bachelor's degrees. Associate degrees offer students specialization in a major field of study along with a carefully selected curriculum of general education. Specialized bachelor's degrees focus on a specific discipline, while integrated bachelor's degrees allow students to incorporate other related fields of study into their chosen major.

BYU-Idaho operates year round on a

Photo courtesy of BYU – Idaho three-track, three-semester system: winter, spring, and fall. Facilities are better utilized and many more students are served by their admission to a track composed of two of the three semesters. In 2014 BYU-Idaho served about 34,500 students in its associate and bachelor's degree programs.

BYU-Idaho's academic offerings are spread across seven colleges: Agriculture and Life Sciences, Business and Communication, Education and Human Development, Language and Letters, Performing and Visual Arts, Physical Sciences and Engineering, and Foundations and Interdisciplinary Studies. Faculty members in these various departments are focused primarily on the teaching and development of students. Instructors also engage in a variety of scholarly and research activities to support their teaching.

BYU-Idaho extends its educational offerings beyond the classroom by providing more than 300 courses online, with new classes continually under development.

The university offers six associate degrees and 11 bachelor's degrees entirely online. Online courses and degrees provide the same academic rigor of the classroom, but with greater flexibility in scheduling that allows students to complete their degrees more quickly and graduate sooner.

Internships are a required component for most majors at BYU-Idaho because of the unparalleled leadership and experiential learning opportunities they provide. The university-wide internship program is one of the largest providers of interns in the nation, sending out some 2,800 students annually. Internships are integrated into degree programs, with interns receiving academic credit for their work. Because of the three-track system, interns from BYU-Idaho find semester-long placements year round.

Students complement their academic experience with leadership and mentoring opportunities available through the university's Student Activities Program. This student-run program offers an array of year-round activities in six core areas: outdoor, service, talent, fitness, sports, and social. Thousands of students are involved in the Activities Program each semester.

All BYU-Idaho students agree to live by an honor code that reflects Latter-day Saint beliefs and teachings. This honor code emphasizes being honest, living a chaste life, abstaining from alcohol and tobacco, using clean language, and following other values encompassed in the doctrines of the Church. The code includes additional guidelines on dress and grooming.

BYU-Idaho students come from all 50 states and nearly 80 countries. Married students comprise approximately 25 percent of the student body. Nearly 50 percent of the students have served as Latter-day Saint missionaries, bringing a unique level of maturity, cultural diversity, and leadership ability to the campus.

BYU-Idaho is the oldest continuouslyoperating institution of higher education in Idaho. The university was founded in 1888 as Bannock Stake Academy with 59 students. In 1902 it was named Ricks Academy in honor of Thomas E. Ricks, a Church leader who founded Rexburg and headed the academy's first Board of Education. In 1923 it became known as Ricks College, which grew to become the largest privately-owned junior college in the United States.

In June 2000 leaders of The Church of Jesus Christ of Latter-day Saints announced Ricks College would transition from a two-year college to a four-year university. Academic programs were evaluated and restructured, and the school officially became Brigham Young University-Idaho in August 2001. The university is accredited by the Northwest Commission on Colleges and Universities.



Brigham Young University – Idaho

Photo courtesy of BYU - Idaho

The College of Idaho

President: Dr. Charlotte Borst Caldwell, ID 83605 (208) 459-5011 www.collegeofidaho.edu Degrees: Bachelor of Arts, Bachelor of Science, Master of Education



The College of Idaho

The College of Idaho, a nationallyranked private liberal arts college, offers academic excellence and a close-knit, 1,100-student campus in Caldwell. The College offers 26 majors, 55 minors and 16 cooperative and pre-professional programs through its distinctive PEAK Curriculum, which empowers students to earn a major and three minors in four years. Through PEAK (Professional, Ethical, Articulate and Knowledgeable), students gain competencies across the four knowledge peaks—fine arts and humanities, natural sciences, social sciences, and a professional field—providing breadth and depth of knowledge as well as the versatility to succeed in a constantly changing world.

Founded in 1891, The College of Idaho has a 124-year-old legacy of educating Idaho's most accomplished graduates. Our alumni include seven Rhodes Scholars, three Marshall Scholars, 11 Truman and Goldwater Scholars, three state governors, four NFL players, Pulitzer Prize and Academy Award winners, and countless leaders and innovators in business, medicine, law, education, public service and other fields.

Small class sizes, outstanding professors

Photo courtesy of The College of Idaho

and close student-faculty interaction are the cornerstones of learning at the C of I. Our professors are dedicated to their students' success—one of the many reasons four faculty members have been honored as Carnegie Foundation Idaho Professors of the Year since 2006. Thanks to its commitment to affordable academic excellence, the C of I ranks No. 1 in Idaho for graduation rate, freshman retention rate, alumni giving percentage and academic quality of incoming students, according to U.S. News & World Report.

Located on a beautiful, residential campus, the C of I offers a wide range of activities to students and the community, including 19 varsity athletics teams, vibrant performing arts programs in music, theatre and art, opportunities for student leadership and research, and more than 50 student clubs and organizations. Since 2011, C of I student athletes have captured 22 NAIA national championships. The College also has a vibrant and diverse student body, with nearly 100 international students representing more than 40 countries and one-third of the enrollment identifying as first-generation college students.

Northwest Nazarene University

President: Dr. David Alexander Nampa, ID 83686-5897 (208)467-8000 www.nnu.edu Degrees: Bachelor of Arts, Bachelor of Science, Education Specialist, and graduate programs in business, counseling, education, nursing, religion and social work.



Northwest Nazarene University

Northwest Nazarene University affords educational access to all students serious about intellectual inquiry, offering a wide range of undergraduate and graduate degree programs through a breadth of delivery methods. NNU offers a number of strong academic programs, including business, education, nursing and psychology. In fact, all programs at NNU embody the legacy of academic rigor and accomplishment that has made the University synonymous with high-caliber learning. What?s more NNU students have direct access to talented faculty members across all disciplines.

Through close academic relationships with faculty; experiential, service and leadership opportunities; and a supportive faith community, Northwest Nazarene University delivers a transformative education. The NNU community fosters close relationships between students, faculty and staff. Because NNU views every student as a child of God, people are valued, and individual talents and personalities are respected.

Founded in 1913, the University now serves over 2,000 undergraduate and graduate students, more than 6,000 continuing education students and 2,300 high school students through the concurrent

Photo courtesy of Northwest Nazarene University

credit program. NNU is a Christian comprehensive university, offering over 60 areas of study and 19 master?s degrees in seven different disciplines and two doctoral degrees. In addition to its 88-acre campus located in Nampa, Idaho, the University also offers programs online as well as in Boise, Idaho Falls, Twin Falls, and in cooperation with programs in 10 countries. The University employs 107 full-time faculty to maintain a low student-to-faculty ratio of 14:1.

Along with its educational offerings, NNU offers seminars, concerts and lectures to the community, often free of charge. NNU?s Brandt Center is a beautiful, 1500seat auditorium that regularly hosts the Boise Philharmonic and other concerts and events. Northwest Nazarene University affords educational access to all students serious about intellectual inquiry, offering a wide range of undergraduate and graduate degree programs through a breadth of delivery methods. NNU offers a number of strong academic programs, including business, education, nursing and psychology. In fact, all programs at NNU embody the legacy of academic rigor and accomplishment that has made the University synonymous with high-caliber learning. What's more NNU students have

direct access to talented faculty members across all disciplines.

Through close academic relationships with faculty; experiential, service and leadership opportunities; and a supportive faith community, Northwest Nazarene University delivers a transformative education. The NNU community fosters close relationships between students, faculty and staff. Because NNU views every student as a child of God, people are valued, and individual talents and personalities are respected.

Founded in 1913, the University now serves over 2,000 undergraduate and graduate students, more than 6,000 continuing education students and 2,300 high school students through the concurrent credit program. NNU is a Christian comprehensive university, offering over 60 areas of study and 19 master's degrees in seven different disciplines and two doctoral degrees. In addition to its 88acre campus located in Nampa, Idaho, the University also offers programs online as well as in Boise, Idaho Falls, Twin Falls, and in cooperation with programs in 10 countries. The University employs 107 full-time faculty to maintain a low studentto-faculty ratio of 14:1.

Along with its educational offerings, NNU offers seminars, concerts and lectures to the community, often free of charge. NNU's Brandt Center is a beautiful, 1500seat auditorium that regularly hosts the Boise Philharmonic and other concerts and events.

University of Phoenix

President: William Pepicello, Ph.D.

Idaho Associate Campus Director: Barry Brooks, Ph.D.

Meridian, ID, 83642-5114 (208) 898-2000 www.phoenix.edu

Degrees granted through the Idaho Campus or On-Line modalities: Master's Degrees in Business

Administration (concentrations: Accounting, Human Resource Management, Marketing, Energy Management, Global Management, Health Care Management, Project Management and Technology Management), Master of Management, Master of Public Administration, Bachelors in Business in Accounting, Management, over 13 Concentrations in Business (Associate Degrees in Business with five Concentrations), Bachelors in Criminal Justice (over 5 concentrations offered on campus and online), Associate Degrees in Criminal Justice. Additionally, the University of Phoenix Idaho Campus offers Bachelor Degrees in Communication, Human Services, Healthcare, Psychology and Information Technology (with on-line and on-campus format options).



University of Phoenix has been educating working adults for over 36 years and is the largest private accredited University in North America. The University focuses on providing small interactive classes, highly personalized teaching and comprehensive academic accountability systems with programs in Idaho offered through a blended delivery of on-line and in-person instruction as well as purely on-line methods which provides students exceptional flexibility in course transmission. The curriculum for each University of Phoenix program is designed with significant input from local industry, business and education communities, and taught by many local highly qualified professionals currently active full time in their fields. Today more than 310,000 busy professionals are achieving their goals by earning their college degree at the University of Phoenix. The University has been accredited by the Higher Learning Commission since 1978 and is a member of the North Central Association of Colleges and Schools. Currently over 2,400 Idaho residents attend the University of Phoenix working on completing their Associates, Bachelors and Graduate degree programs. Students may enroll at the local campus for all on-campus and on-line programs

whether they are pursuing their Associates, Bachelors or Graduate level degrees.

The Idaho Campus has partnered with community colleges throughout our geographical region to build articulation agreements which assists our students in a seamless transition to continue on their educational path. Our local partnerships from many professional organizations offer support in leveraging their tuition assistance available to them, while also building awareness of our course offerings. The University also offers Prior Learning Assessment where students can translate their validated work experience directly into college credit. As an institution designed for working adults, the University of Phoenix offers many resources including a wide range of career services tools from research, planning, alumni resources, career advising, and networking opportunities to help every student translate their educational experience directly into personal, career, and lifelong learning successes.

Kathryn Albertson Park

Photo courtesy of Idaho Tourism



Fall Full-Time Enrollment					
Academic and	2010	2011	2012	2013	Avg Chg
ProfTechnical					
College of Southern Idaho	5,504	5,183	4,935	4,468	-9.9%
College of Western Idaho	5,246	6,193	6,300	6,896	14.7%
North Idaho College	4,804	4,873	4,716	4,168	-6.9%
Total	15,554	16,249	15,951	15,532	-0.1%
Fall Headcount (full &					
part time) Academic and	2010	2011	2012	2013	Avg Chg
ProfTechnical					
College of Southern Idaho	13,727	12,915	12,042	11,747	-7.5%
College of Western Idaho	9,787	11,890	12,909	13,944	19.4%
North Idaho College	8,675	8,961	8,313	7,754	-5.5%
Total	32,189	33,766	33,264	33,445	1.9%
Annual Student Tuition & Fees*	2011	2012	2013	2014	Avg Chg
College of Southern Idaho					
In-district	\$2,640	\$2,640	\$2,640	\$,2760	2.2%
College of Western Idaho		<i>,</i>	<i>,</i>	·	
In-district	\$3,264	\$3,264	\$3,264	\$3,264	0.0%
North Idaho College					
In-district	\$2,764	\$2,846	\$2,974	\$3,022	4.6%

Community College Enrollment, Tuition, and Fees

* Full-time enrollment is calculated at 12 credits per semester for all three institutions. Tuition and fees for district-resident students is calculated as 12 credits.

Source: Idaho Fiscal Facts 2014: A Legislator's Handbook of Facts, Figures, & Trends

University of Idaho

Photo courtesy of University of Idaho



Media Directories



CSI Wind Farm

Photo courtesy of Idaho Tourism

Northern and North–Central Idaho

Daily Newspapers

Bonner County Daily Bee PO Box 159 310 Church Street Sandpoint, ID 83864 208-263-9534 www.bonnercountydailybee.com

Bonners Ferry Herald PO Box 539 7183 Main St. Bonners Ferry, ID 83864 208-267-5521 www.bonnersferryherald.com

Coeur d'Alene Press PO Box 7000 201 N. 2nd St. Coeur d'Alene, ID 83814 208-664-8176 www.cdapress.com Lewiston Tribune PO Box 957 505 Capital St. Lewiston, ID 83501 208-743-9411 www.lmtribune.com

Moscow-Pullman Daily News PO Box 8187 409 S. Jackson St. Moscow, ID 83843 208-882-5561 www.dnews.com

Shoshone News Press 620 E. Mullan Ave. Osburn, ID 83849 208-752-1120 www.shoshonenewspress.com

Spokesman Review 608 NW Blvd. Ste. 200 Coeur d'Alene, ID 83814 208-765-7100 www.spokesmanreview.com

Non-Daily Newspapers

Clearwater Progress PO Box 428 417 Main Street Kamiah, ID 83536 208-935-0838 www.clearwaterprogress.com

Clearwater Tribune PO Box 71 161 Main St. Orofino, ID 83544 208-476-4571 www.clearwatertribune.com

Cottonwood Chronicle PO Box 157 503 King St. Cottonwood, ID 83522 208-962-3851 www.cottonwoodchronicle.com

Idaho County Free Press PO Box 690 900 W. Main St. Grangeville, ID 83530 208-983-1200 www.idahocountyfreepress.com Priest River Times PO Box 10 5809 Hwy. 2, Ste. C Priest River, ID 83856 208-448-2431 www.priestrivertimes.com

St. Maries Gazette Record 610 Main St. Maries, ID 83861 208-245-4538 www.gazetterecord.com

Spokane Journal of Business 429 East 3rd Ave. Spokane, WA 99202 509-456-5257 www.spokanejournal.com

Lewis County Herald PO Box 159 Nezperce, ID 83543 208-937-2671

Television Stations

KCDT TV - Channel 26 (PBS) KUID TV - Channel 12 (PBS) PO Box 443101 Moscow, ID 83844 208-885-1226 www.idahoptv.org

KHQ TV - Channel 6 (NBC) 1201 W. Sprague Ave. Spokane, WA 99201 509-448-4656 www.khq.com KLEW TV - Channel 3 (CBS) 2626 17th St. Lewiston, ID 83501 www.klewtv.com

KREM TV - Channel 2 (CBS) 4103 S. Regal St. Spokane, WA 99223 509-448-2000 www.krem.com

KXLY TV - Channel 4 (ABC) 504 E. Sherman Ave. Coeur d'Alene, ID 83814 208-664-9271 www.kxly.com

Radio Stations

KBFI AM 1450 KSPT AM 1400 KIBR FM 102.5 KPND FM 95.3 KTPO FM 106.7 KICR FM 102.3	www.953kpnd.com	327 Marion Ave. Sandpoint ID, 83864 208-263-2179
KGA AM 1510 KDRK FM 93.7 KZBD FM 105.7 KEYF AM 1050 & FM 101.1 KBBD FM 103.9 KJRB AM 790	www.1510kga.com www.937thecat.com www.now1057fm.com www.oldies1011.com www.1039bobfm.com www.790kjrb.com	1601 E. 57th Ave. Spokane,WA 99223 509-448-1000
KZZU FM 92.9 KXLY AM 920 KXLY FM 99.9 KHTQ FM 94.5 KVNI AM 1080 KEZE 96.9 KXLX 700	www.kzzu.com www.kxly920.com thebig999coyotecountry.com www.rock945.com www.kvni.com www.hot969.com 700espn.com	500 W Boone Spokane WA 99201 509-324-4000 504 Sherman Ave. Coeur d'Alene, ID 83814 509-324-4000
KKZX FM 98.9 KQNT AM 590 KPTQ AM 1280 KIXZ FM 96.1 KISC FM 98.1 KCDA FM 103.1	www.kkzx.com www.newstalk590.com www.1280foxsports.com www.kix961.com www.literockkiss.com www.1031kcda.com	808 E. Sprague Ave. Spokane, WA 99202 509-242-2400
KPBX FM 91.1 KSFC FM 91.9	www.kpbx.org	2319 N. Monroe St. Spokane, WA 99205 800-328-5729 509-328-5729

KOFE AM 1240		201 N. Eighth St. St. Maries, ID 83861 208-245-1240
KWAL AM 620		120 First St. Osburn, ID 83849 208-752-1141
KATW FM 101.5	www.catfm.com	403 Capital St.
KVAB FM 102.9		Lewiston, ID 83501
KCLK AM 1430	1 10.46	208-743-6564
KCLK FM 94.1	www.kool94fm.com	
		PO Box 32
KLER AM 1300		981 Upper Fords Creek Rd.
KLER FM 95.1		Orofino, ID 83544
		208-476-5702
		PO Box 510
KORT AM 930		612 N. Pine
KORT FM 92.7		Grangeville, ID 83530
		208-983-1230
KOZE AM 950 & FM 96.5	www.koze950.com	PO Box 936
KOZE FM 96.5	www.zrock965.com	Lewiston, ID 83501
		208-743-2502
KRLC AM 1350		805 Stewart Ave.
KMOK FM 106.9		Lewiston, ID 83501
KVTY FM 105.1		208-743-1551
KRPL AM 1400		
KZFN FM 106.1		PO Box 8849
KZZL FM 99.5		1114 N. Almon
KMAX AM 840		Moscow, ID 83843
KRAO FM 102.5		208-882-2551
KCLX AM 1450		
KUOI FM 89.3		Campus Box 444272
		Moscow ID 83844
		208-885-2218
Idaho Falls	*	Photo courtesy of Idaho Tourism



Daily Newspapers

The Argus Observer 1160 SW 4th Street Ontario, OR 97914 541-889-5387 www.argusobserver.com

Idaho Press Tribune PO Box 9399 Nampa, ID 83652 208-467-9251; 208-465-8124 www.idahopress.com

Non-Daily Newspapers

The Adams County Record PO Box R 100 Illinois Ave. Council, ID 83612 208-253-6961 www.theadamscountyrecord.com

Boise Weekly 523 Broad St. Boise, ID 83702 208-344-2055 www.boiseweekly.com

Idaho Business Review 855 W. Broad St., Ste. 103 Boise, ID 83702 208 336-3768 www.idahobusinessreview.com

Idaho Catholic Register 1501 Federal Way, Ste. 400 Boise, ID 83705 208-342-1311 www.catholicidaho.org

Independent Enterprise 124 S. Main St. Payette, ID 83661 208-642-3357 www.ind-ent.com

Independent News PO Box 2541 Eagle, ID 83616 208-550-3111 www.theindnews.com Idaho Statesman PO Box 40 1200 N. Curtis Road Boise, ID 83706 208-377-6200 www.idahostatesman.com

Spokesman Review 2601 Hillway Drive Boise, ID 83702 208 336-2854 www.spokesman.com

Kuna-Melba News PO Box 373 326 Ave. D Kuna, ID 83634 208-922-3008 www.kunamelba.com

Messenger Index PO Box 577 120 N. Washington Ave. Emmett, ID 83617 208-365-6066 www.messenger-index.com

Middleton Gazette PO Box 1099 501 N. Dewey Ave. Middleton, ID 83644 208-585-3472

Mountain Home News PO Box 1330 195 S. 3rd East St. Mountain Home, ID 83647 208-587-3331 www.mountainhomenews.com

Owyhee Avalanche PO Box 97 19 E. Idaho Ave. Homedale, ID 83628 208-337-4681 www.owyheeavalanche.com

Star News 1000 First St. McCall, ID 83638 208-634-2123 www.mccallstarnews.com Upper County News-Reporter PO Box 9 155 N. Superior St. Cambridge, ID 83610 208-257-3515

Valley Times PO Box 1790 Eagle, ID 83616 208-381-0160 www.valleytimesidaho.com

Television Stations

KAID TV Channel 4 (PBS) 1455 N. Orchard St. Boise, ID 83706 208-373-7220 or 800-543-6868 www.idahoptv.org

KBOI TV Channel 2 (CBS) 140 N. 16th St. Boise, ID 83702 208-472-2207 www.kboi2.com/

KIVI TV Channel 6 (ABC) KNIN TV Channel 9 (FOX) 1866 E. Chisholm Drive Nampa, ID 83687 208-336-0500 Weiser Signal American PO Box 709 18 E. Idaho Weiser ID 83672 208-549-1717

www.kivitv.com/ KTRV TV Channel 12 PO Box 1212 1 Sixth St. Nampa, ID 83687 208-466-1200 www.12ktrv.com

KTVB TV Channel 7 (NBC) PO Box 7 5407 W. Fairview Ave. Boise, ID 83707 208-375-7277 www.ktvb.com

Radio Stations

KBGN AM 1060	www.kbgnradio.com	3303 E. Chicago St. Caldwell, ID 83605 208 459-3635
KBOI AM 670 KQFC FM 97.9 KIZN FM 92.3 KKGL FM 96.9 KZMG FM 93.1 KTIK AM 1350 & FM 93.1	670kboi.com 98kqfc.com kizn.com 96-9theeagle.com www.kzmg.com www.ktik.com	PO Box 1280 1419 W. Bannock St. Boise, ID 83702 208-336-3670
KGEM AM 1140 KCID AM 1490	www.saltandlightradio.com	PO Box 714 5601 W. Cassia St. Boise, ID 83701 208-334-4774
KJOT FM 105.1 KRVB FM 94.9 KTHI FM 107.1 KQXR FM 100.3	www.varietyrocks.com www.riverinteractive.com www.khits.com www.xrock.com	5257 Fairview Ave. Suite 260 Boise, ID 83706 208-344-3511

KIDO AM 580 KAWO FM 104.3 KSAS FM 103.3 KCIX FM 105.9 KFXD AM 630 KXLT FM 107.9	www.kidoam.com www.wow1043.com www.1033kissfm.com www.mix106radio.com 630thefan.com www.liteonline.com	827 E. Park Blvd., Ste. 100 Boise, ID 83712 208-344-6363
KMHI AM 1240 KSRV FM 96.1 KIFN AM 730 KPDA 100.7 KWYD 101.1	www.hank1240.com www.961bobfm.com www.espnboise.com boisebull.com www.wild101fm.com	5660 Franklin Rd., Ste. 200 Nampa, ID 83687 208-465-9966
KTSY FM 89.5	www.895ktsy.org	16116 S. Montana Ave. Caldwell, ID 83607 208-459-5879
KWEI AM 1450 KTRP AM 1260 KKOO FM 99.5	kweiradio.com www.ktrpradio.com www.kkooradio.com	1156 N. Orchard St. Boise, ID 83706 208-367-1859
KBSU AM 730 & FM 90.3 KBSX FM 91.5	boisestatepublicradio.org boisestatepublicradio.org	1910 University Dr. Boise, ID 83725 208-426-3663
KBXL FM 94.1 Kdzy FM 98.3 KSPD AM 790	www.941thevoice.com www.myfamilyradio.com www.790kspd.com	1440 S. Weideman Ave. Boise, ID 83709 208-377-3790

Shoshone Falls

Photo courtesy of Idaho Tourism



South-Central & Southeastern Idaho

Daily Newspapers

Idaho State Journal PO Box 431 305 S. Arthur Ave. Pocatello, ID 83204 208-232-4161 www.journalnet.com

(Blackfoot) Morning News PO Box 70 34 N. Ash St. Blackfoot, ID 83221 208-785-1100 www.am-news.com (Twin Falls) Times-News PO Box 548 132 Fairfield St. West Twin Falls, ID 83301 208-733-0931 www.magicvalley.com

Non-Daily Newspapers

Aberdeen Times PO Box 856 31 S. Main St. Aberdeen, ID 83210 208-397-4440 www.press-times.com

Buhl Herald PO Box 312 126 Broadway Ave. S. Buhl, ID 83316 208-543-4335

Caribou County Sun PO Box 815 169 S. First W. Soda Springs, ID 83276 208-547-3260

Idaho Enterprise PO Box 205 100 E. 90 S. Malad, ID 83252 208-766-4773 www.idahoenterprise.com

Idaho Mountain Express PO Box 1013 591 First Ave. N. Ketchum, ID 83340 208-726-8060 www.mtexpress.com News Examiner PO Box 278 847 Washington St. Montpelier, ID 83254 208-847-0552 www.news-examiner.net

Power County Press PO Box 547 174 Idaho St. American Falls, ID 83211 208-226-5294 www.press-times.com

Preston Citizen PO Box 472 77 S. State St. Preston, ID 83263 208-852-0155 www.prestoncitizen.com

Shelley Pioneer PO Box P 154 E. Center St. Shelley, ID 83274 208-357-7661 www.theshelleypioneer.com

Sho-Ban News PO Box 900 Fort Hall, ID 83203 208-478-3888 www.shobannews.com

Television Stations

KIDK TV Channel 3 (CBS) 1246 Yellowstone, Suite A-1 Pocatello, ID 83201 208-525-8888 www.kidk.com

KIFI TV Channel 8 (ABC) 1246 Yellowstone, Ste. A-1 Pocatello, ID 83201 208-233-8888 www.localnews8.com

KISU TV Channel 10 (PBS) 921 S. 8th Ave., Stop 8111 Pocatello, ID 83209 208-282-2857 www.idahoptv.org

KMVT TV Channel 11 (CBS) 1100 Blue Lakes Blvd. N. Twin Falls, ID 83301 208-733-6407 www.kmvt.com

Radio Stations

KBAR AM 1230

KPVI TV Channel 6 (NBC) 902 E. Sherman St. Pocatello, ID 83201 208-235-3152 www.kpvi.com

KSAW TV Channel 51 (ABC) 1866 E. Chisholm Dr. Nampa, ID 83687 208-381-6660 www.kivity.com/twin-falls

KTFT/KTVB TV Channel 7 (NBC) 5407 W. Fairview Ave. Boise, ID 83707 208-375-7277 www.ktvb.com

Pocatello Vision TV Channel 12 911 N. 7th Ave. Pocatello, ID 83205 208-234-6280 www.pocatello.us/vs/index.htm

KDAK AM 1230 KZDX FM 99.9 KFTA AM 790 KKMV 106.1 KART AM 1400 KXTA FM 99.1 KZNO FM 102.9	hot100now.com www.juan970.com www.kat106.com www.inthezone.fm	4700 N. 100 W. Jerome, ID 83338 208-436-4757
KAWZ FM 89.9		PO Box 271 4002 N. 3300 E. Twin Falls, ID 83303 208-734-4357
KECH FM 95.3 KSKI FM 94.5 KYZK FM 107.5	kech95.com	PO Box 2750 Hailey, ID 83333 208-788-7118
KEZJ FM 95.7 KLIX AM 1310 KLIX FM 96.5 KSNQ FM 98.3	www.kezj.com www.newsradio1310.com www.kool965.com www.983thesnake.com	415 Park Ave. Twin Falls, ID 83301 208-733-7512
KAWZ FM 89.9		PO Box 271 4002 N. 3300 E. Twin Falls, ID 83303 208-734-4357

KIKX FM 104.7 KTPZ FM 94.3 KIRQ FM 102.1 KYUN FM 106.7 KXQZ AM 1270	www.kikx1047.com www.ktpz927.com www.irock1021.com www.106thecanyon.com	21361 US Hwy. 30 Twin Falls, ID 83301 208-735-8300
KACH AM 1340	www.kachradio.com	1133 E. Glendale Road Preston, ID 83263 208-852-1340
KLCE FM 97.3 KFTZ FM 103.3 KCVI FM 101.5 KHTK FM 105.5 KBLI AM 690 KBLY AM 1260	www.klce.com www.z103.fm www.kbear.fm www1055thehawk.com www.eastidahonews.com www.eastidahonews.com	400 W. Sunnyside Road Idaho Falls, ID 83402 208-523-3722
KORR FM 104.4 KOUU AM 1290 & FM 102.9 KZBQ FM 93.7	korr104.com countryclassicsidaho.com www.kzbq.com	436 N. Main St. Pocatello, ID 83204 208-234-1290
KLLP FM 98.5 KPKY FM 94.9 & FM 104.5 KWIK AM 1240 KID AM 590 KID FM 96.1 & 102.1 KEGE FM 92.1 KBJX FM 106.3	star98radio.com 949therock.com 590kid.com www.rivercountryfm.com 590kid.com www.ezrockradio.com	259 E. Center Pocatello, ID 83201 208-233-1133
KVSI AM 1450	www.kvsi.com	PO Box 340 Montpelier ID 83254 208-847-1450
KMGI FM 102.5 KSEI AM 930	www102kmgi.com	544 N. Arthur Pocatello, ID 83204 208-233-2121

Waterfall, Idaho Falls

Photo courtesy of Idaho Tourism



Daily Newspapers

Post Register PO Box 1800 333 Northgate Mile Idaho Falls, ID 83401 208-529-9683 www.postregister.com

Non-Daily Newspapers

Arco Advertiser PO Box 803 146 S. Front St. Arco, ID 83213 208-527-3038

Challis Messenger PO Box 405 310 E. Main Ave. Challis, ID 83226 208-879-4445 www.challismessenger.com

Jefferson Star PO Box 37 134 N. Main St. Rigby, ID 83442 208-745-8701

Television Stations

KIDK TV Channel 3 (CBS) 1915 Yellowstone Hwy. Idaho Falls, ID 83401 208-525-8888 www.kidk.com

KIFI TV Channel 8 (ABC) 1915 Yellowstone Hwy. Idaho Falls, ID 83401 208-525-8888

www.jeffersonstarnews.com Recorder Herald PO Box 310 519 Van Dreff St. Salmon, ID 83467 208-756-2221

Rexburg Standard-Journal PO Box 10 Rexburg, ID 83440 208-356-5441 www.uvsj.com

Teton Valley News 75 N. Main St. Driggs, ID 83422 208-354-8101 www.tetonvalleynews.net

www.localnews8.com KPVI TV Channel 6 (NBC) 902 E. Sherman St. Pocatello, ID 83201 208-235-3152 www.kpvi.com

Radio Stations

KLCE FM 97.3 KFTZ FM 103.3 KCVI FM 101.5 KHTK FM 105.5 KBLI 690 AM KBLY 1260 AM www.klce.com www.z103.com www.kbear.com www1055thehawk.com www.eastidahonews.com www.eastidahonews.com

400 W. Sunnyside Rd. Idaho Falls, ID 83402 208-523-3722

KBYI FM 94.3 & FM 91.5	www.kbyi.org	Rexburg, ID 83460 208-496-2050		
KSRA AM 960 (Salmon) KSRA FM 92.7 (Salmon) KSRA FM 94.3 (Challis)	www.ksrafm.com	315 Riverfront Dr. Salmon, ID 83467 208-756-2218		
KIIPI AM 99 1	www.99kupi.com			

KUPI AM 99.1 KQPI FM 99.5 KQEO FM 107.1 KSNA FM 100.7 KSPZ AM 980 GENX FM 92.5 www.99kupi.com www.99kupi.com www.arrow107.com www.100myfm.com www.980thezone.com www.x925.com

854 Lindsay Blvd. Idaho Falls, ID 83402 208-522-1101

UC Building 102

College & University Newspapers

Arbiter Boise State University 1910 University Drive Boise ID 83702 208-426-6300 www.arbiteronline.com

Argonaut University of Idaho 301 Student Union Bldg. PO Box 444271 Moscow ID 83844 208-885-7715 www.uiargonaut.com

ISU Bengal Idaho State University 921 S 8th Ave, Stop 8009 Pocatello ID 83209 208-282-5825 www.isubengal.com

The Coyote The College of Idaho PO Box 52 2112 E Cleveland Boulevard Caldwell ID 83605 208-459-5509 The Pathfinder Lewis-Clark State College 500 8th Avenue Lewiston ID 83501 208-799-2470 www.lcsc.edu/pathfinder/

North Idaho College Sentinel 1000 W. Garden Ave. Coeur d'Alene, ID 83814 208 769-3228 www.nicsentinel.com

Scroll BYU-Idaho Spori 114 Rexburg ID 83460 208-496-3737 www.byui.edu/scroll

Periodicals

Capital Press Agriculture Weekly 800-882-6789 www.capitalpress.com/idaho

Houseboat Magazine 360 B Street Idaho Falls, ID 83402 208-524-7000 www.houseboatmagazine.com

Idaho Falls Magazine 360 B Street Idaho Falls, ID 83402 208-524-7000 www.idahofallsmagazine.com

Idaho Magazine PO Box 586 Boise, ID 83701-0586 208-336-0653 www.idahomagazine.com

Idaho Senior News, Inc. PO Box 937 Eagle, ID 83616 208-336-6707 www.idahoseniornews.com

Just Horses PO Box 937 Eagle, ID 83616 208-336-6707 www.justhorses.net

North Idaho Business Journal -The Coeur d'Alene Press 201 N. 2nd Street Coeur d'Alene, ID 83814 208-664-8176 www.nibusinessjournal.com Pontoon & Deck Boat 360 B Street Idaho Falls, ID 83402 208-524-7000 www.pdbmagazine.com

Potato Grower Magazine 360 B Street Idaho Falls, ID 83402 208-524-7000 www.potatogrower.com

SnoWest Magazine 360 B Street Idaho Falls, ID 83402 208-524-7000 www.snowest.com

Spokane Journal of Business 429 East 3rd Ave. Spokane, WA 99202 www.spokanejournal.com

Sugar Producer Magazine 360 B Street Idaho Falls, ID 83402 208-524-7000 www.sugarproducer.com

Sun Valley Magazine 111 1st Avenue North #1M Meriwether Building Hailey, ID 83333 208-788-0770 www.sunvalleymag.com

Media Associations

Boise Advertising Federation PO Box 2691 Boise ID 83701 336-7511 www.boiseadfed.org

Buy Idaho 404 South 8TH B128 Boise ID 838702 343-2582 or 800-743-9549 www.buyidaho.org

Capitol City Communicators PO Box 8186 Boise ID 83707 336-5478 www.cccboise.org Idaho Press Club PO Box 2221 Boise ID 83701 www.idahopressclub.org

Idaho State Broadcasters Association 270 N. 27th Street, Suite B Boise ID 83702-4741 345-3072 www.idahobroadcasters.org

Wire Service

Associated Press 101 S. Capitol Blvd., Ste. 304 Boise, ID 83702 208-343-1894 www.ap.org

Source: Idaho Media 2014 Directory, Idaho Housing and Finance Association



Wind Tubines

Photo courtesy of Idaho Tourism

Economy



Agriculture near Hazelton

Photo Courtesy of Idaho Tourism

Labor Force	2009	2010	2011	2012	2013
Civilian Labor Force	751,565	761,198	766,601	773,300	775,406
Unemployment	56,090	66,221	63,681	54,621	48,177
% Unemployed	7.5	8.7	8.3	7.1	6.2
Employment	695,476	694,976	702,920	718,679	727,230

Labor and Wages

Source: Work Force Trends, Idaho Department of Labor

Average Annual Employment & Wages Per Job

	2003		20	2012		2013	
	Avg Empl	Avg Wage	Avg Empl	Avg Wage	Avg Empl	Avg Wage	
Agriculture	20,833	\$21,804	22,430	\$29,291	22,731	\$30,326	
Mining	1,785	\$43,418	2,677	\$70,675	2,554	\$75,158	
Construction	36,709	\$30,624	29,537	\$39,154	31,755	\$36,055	
Manufacturing	62,466	\$39,376	56,510	50,523	59,184	\$53,293	
Trade, Utilities, & Transportation	114,022	\$25,817	123,163	\$33,260	125,997	\$34,224	
Information	9,166	\$34,414	9,277	\$45,405	9,273	\$45,088	
Financial Activities	25,049	\$34,521	26,773	\$45,157	27,438	\$46,180	
Professional & Business Services	70,021	\$33,923	74,227	\$43,436	75,965	\$43,233	
Educational & Health Services	59,447	\$28,867	83,376	\$36,289	85,857	\$37,353	
Leisure & Hospitality	54,390	\$11,121	60,683	\$14,137	63,357	\$14,208	
Other Services	14,404	\$20,024	15,059	\$25,280	15,460	\$25,783	
Government	107,402	\$30,446	110,689	\$37,381	111,451	\$37,410	

Source: Work Force Trends, Idaho Department of Labor

Idaho Rankings in Employment & Labor

		US	NW
	Value	Ranking	Ranking*
Average Annual Pay (2012)	\$36,152	49	7
Unemployment Rate (2013)	5.7%	35	4
Labor Force: % Women (2012)	44.3%	49	7
Job Growth (2012–2013)	1.3%	24	5
% Emp: Construction (2013)	4.9%	13	3
% Emp: Manufacturing (2013)	9.1%	25	4
% Emp: Mining/Logging (2013)	0.6%	18	5
% Emp: Ed and Health Svcs (2013)	14.6%	27	2

*Idaho's rank relative to the state's six neighbors: Montana, Wyoming, Utah, Nevada, Oregon and Washington. Values are Ranked from High to Low (Highest = 1) Source: *Idaho Fiscal Facts 2014: A Legislator's Handbook of Facts, Figures, & Trends*

County Name	Labor Force	Employed	Unemployed	% Unemployed
Ada	208,986	202,054	6,932	3.3%
Adams	1,763	1,694	99	5.5%
Bannock	39,187	37,672	1,515	3.9%
Bear Lake	3,392	3,305	87	2.6%
Benewah	3,721	3,529	192	5.2%
Bingham	23,406	22,634	772	3.3%
Blaine	11,702	11,340	362	3.1%
Boise	3,111	3,002	109	3.5%
Bonner	18,484	17,580	904	4.9%
Bonneville	51,041	49,419	1,622	3.2%
Boundary	4,475	4,286	189	4.2%
Butte	1,263	1,218	45	3.6%
Camas	523	509	14	2.7%
Canyon	87,021	83,471	3,550	4.1%
Caribou	3,959	3,840	119	3.0%
Cassia	11,560	11,205	355	3.1%
Clark	546	532	14	2.6%
Clearwater	2,951	2,769	182	6.2%
Custer	2,537	2,439	98	3.9%
Elmore	10,651	10,214	437	4.1%
Franklin	6,144	6,014	130	2.1%
Fremont	5,920	5,744	176	3.0%
Gem	6,946	6,645	301	4.3%
Gooding	8,783	8,550	233	2.7%
Idaho	7,220	6,893	327	4.5%
Jefferson	11,870	11,522	348	2.9%
Jerome	10,704	10,385	319	3.0%
Kootenai	73,218	70,454	2,764	3.8%
Latah	17,394	16,832	562	3.2%
Lemhi	3,386	3,214	172	5.1%
Lewis	1,785	1,738	47	2.6%
Lincoln	2,561	2,470	91	3.6%
Madison	16,830	16,331	499	3.0%
Minidoka	10,000	10,074	351	3.4%
Nez Perce	18,590	17,982	608	3.3%
Oneida	2,395	2,337	58	2.4%
Owyhee	4,611	4,476	135	2.9%
Payette	10,359	9,934	425	4.1%
Power	3,385	3,270	115	3.4%
Shoshone	5,744	5,400	344	6.0%
Teton	5,922	5,808	114	1.9%
Twin Falls	39,540	38,305	1,235	3.1%
Valley	4,441	4,232	209	4.7%
Washington	4,441 4,613	4,232	191	4.1%
vvasinngion	4,013	4,422	191	4.1%0

Annual Average Labor Force (July 2013-September 2014)

Source: *Local Area Unemployment Statistics, County Data*: US Department of Labor, Bureau of Labor Statistics

Per Capita Income

	2009	2010	2011	2012	2013
State of Idaho	\$31,688	\$32,100	\$33,677	\$35,142	\$36,146
United States	\$39,379	\$40,144	\$42,332	\$44,200	\$44,765

Source: US Dept. of Commerce, Bureau of Economic Analysis: Regional Economic Analysis

County Per Capita Income (2012)

000000			
Ada	\$40,741	Gem	\$28,099
Adams	\$31,874	Gooding	\$42,667
Bannock	\$29,972	Idaho	\$30,077
Bear Lake	\$33,161	Jefferson	\$30,034
Benewah	\$35,215	Jerome	\$33,146
Bingham	\$30,751	Kootenai	\$34,656
Blaine	\$61,549	Latah	\$34,607
Boise	\$38,138	Lemhi	\$33,884
Bonner	\$33,749	Lewis	\$44,683
Bonneville	\$36,646	Lincoln	\$32,081
Boundary	\$27,563	Madison	\$21,576
Butte	\$33,758	Minidoka	\$32,900
Camas	\$40,388	Nez Perce	\$37,221
Canyon	\$24,688	Oneida	\$30,656
Caribou	\$39,359	Owyhee	\$32,434
Cassia	\$35,649	Payette	\$30,536
Clark	\$49,413	Power	\$38,778
Clearwater	\$32,091	Shoshone	\$34,821
Custer	\$33,154	Teton	\$28,961
Elmore	\$36,511	Twin Falls	\$33,336
Franklin	\$29,246	Valley	\$40,247
Fremont	\$28,394	Washington	\$29,717
		An alaria Desire al Dete	

Source: US Dept. of Commerce, Bureau of Economic Analysis: Regional Data

Major Private Employers

Business	Industry
St. Lukes Health Systems	Health Services
Wal-Mart	Retail Trade
Micron Technology	Technology & Manufacturing
Brigham Young University Idaho	Private Education
Battelle Energy Alliance	Professional & Technical Services
Albertsons	Retail Trade
Saint Alphonsus Regional Medical Center	Health Services
J. R. Simplot Company	Manufacturing
Hewlett-Packard Company	Technology & Manufacturing
Wells Fargo Bank	Banking

Source: Work Force Trends, Idaho Department of Labor

Description	Number of Employees	Annual Payroll (\$1,000)
Agriculture, Forestry, Fishing and Hunting	3,274	\$112,473
Mining, Quarrying, and Oil and Gas Extraction	2,736	\$190,234
Utilities	*	\$289,507
Construction	27,106	\$1,127,299
Manufacturing	54,484	\$2,674,239
Wholesale Trade	26,263	\$1,233,964
Retail Trade	73,114	\$1,837,390
Transportation and Warehousing	17,079	\$597,883
Information	11,574	\$516,425
Finance and Insurance	21,391	\$1,030,765
Real Estate and Rental and Leasing	6,241	\$182,370
Professional, Scientific, and Technical Services	31,157	\$1,697,445
Management of Companies and Enterprises	6,581	\$522,467
Administrative and Support and Waste Management		\$880,132
and Remediation	33,774	
Educational Services	11,610	\$239,665
Health Care and Social Assistance	82,816	\$3,158,790
Arts, Entertainment, and Recreation	9,075	\$148,683
Accommodation and Food Services	53,805	\$742,039
Other Services (except Public Administration)	17,897	\$422,939
Industries not classified	**	\$720
Total	493,786	\$17,605,429
* 2,500 – 4,999 Employees		

Major Industry Employment & Payroll

** 20 - 99 Employees

Source: U.S. Bureau of the Census, County Business Patterns, censtat database

Agriculture

	Kalikilig		ang
	Value	US	NW*
Number of Farms (2012)	24,500	33	4
Avg Acres Per Farm (2012)	465	14	5
Farm Income: Crops (2012)	\$3,590,281,000	20	2
Farm Income: Livestock (2012)	\$3,996,698,000	15	1
Farm Income: Gov't Pymts (2012)	\$126,650,000	27	3
Acres Planted (2013)	4,502,000	22	2
Acres Harvested (2013)	4,338,000	22	2

*Idaho's rank relative to the state's six neighbors: Montana, Wyoming, Utah, Nevada, Oregon and Washington. Values are Ranked from High to Low (Highest = 1)

Source: Idaho Fiscal Facts 2014: A Legislator's Handbook of Facts, Figures, & Trends

Cash Receipts Breakdown – Livestock & Crops

Livestock Cash Receipts	\$3,996,698
Crops Cash Receipts	\$3,590,281
Total Cash Receipts	\$7,586,979

Source: Idaho Agriculture Facts 2013, Idaho State Department of Agriculture

Danking

2012 Top Idaho	Commodities
----------------	-------------

Product	Rank	% of US
Potatoes	1	31
Trout	1	77
Alfalfa Hay	2	8
Austrian Winter Peas	2	35
Barley	2	24
Sugarbeets	2	18
Wrinkled Seed Peas	2	30
Hops	3	7
Mint	3	21
Prunes & Plums (Fresh)	3	20
Total Cheese	3	8
Milk Production	3	7
Dry Edible Peas	4	5
Lentils	4	7
Onions (Summer Storage)	4	11
Milk Cows	4	6
Dry Edible Beans	5	9
All Hay	5	4
Other Spring Wheat	5	7
Sweet Cherries	5	1
All Wheat	7	4
Wool	7	7
All Sheep and Lambs	7	4
Winter Wheat	8	4
Apples	9	1
Peaches	12	1
Honey	12	2
All Cattle and Calves	13	3
Source: Idaho Agriculture Facts 2013, Idaho State Department of Agric	culture	

Idaho Food and Agriculture Products Exported (CY 2012)

0	
Commodity	\$ (Millions)
Wheat	\$405.0
Vegetables and Preparations	\$351.3
Dairy Products	\$335.3
Sugar and Products	\$217.0
Live Animals and Meat	\$115.9
Grain Products	\$101.1
Feeds	\$73.6
Seeds	\$67.5
Hides and Skins	\$56.8
Fruits and Preparations	\$23.0
Corn	\$19.2
Fats, Oils, and Greases	\$1.6
Other	\$602.0
Total	\$2,369.3

Source: Idaho Agriculture Facts 2013, Idaho State Department of Agriculture

2012 Top Indito Commodified				
Commodity	Harvested Acres	Cash Receipts (\$1000)		
Milk (all)	N/A	\$2,421,512		
Cattle and Calves	N/A	\$1,391,320		
Potatoes	344,000	\$963,660		
Wheat	1,253,000	\$761,127		
Нау	1,340,000	\$476,589		
Sugarbeets	182,000	\$420,195		
Barley	590,000	\$283,830		
All Other Crops	N/A	\$232,602		
Corn	135,000	\$142,741		
Dry Beans	144,000	\$97,719		
All Other Livestock	N/A	\$93,089		

2012 Top Idaho Commodities

Source: Idaho Agriculture Facts 2013, Idaho State Department of Agriculture

Agriculture near Idaho Falls

Greenhouse and Nursery

Onions

Mint

Trout

Apples

Eggs

Hops

Lentils

Peaches

Total

Dry Edible Peas

Mink Pelts

Photo Courtesy of Idaho Tourism

8,500

N/A

17,300

N/A

N/A

N/A

N/A

2,423

32,000

N/A

26,000



\$54,818

\$50,545

\$44,076

\$43,581

\$29,069

\$23,089

\$18,127

\$11,372

\$10,867

\$9,098

\$7,953

\$7,568,979



Hay Bales near Twin Falls

Photo Courtesy of Idaho Tourism

Where Idaho Agricultural Exports Go: 2012 Export Market Share

Country	% Market Share
Canada	19.9%
Mexico	17.3%
China	10.6%
Japan	7.0%
Korean Republic	5.1%
Indonesia	4.8%
Netherlands	2.8%
Philippines	2.6%
Spain	2.5%
Taiwan	2.2%
Russia	2.0%
Other	23.2%
Source: Idaho Agriculture Facts 2013 Idaho State Department of Agriculture	

Source: Idaho Agriculture Facts 2013, Idaho State Department of Agriculture

Transportation

-	Ranking		king
	Value	US	NW*
Per Cap Fed Highway Fund (2011)	\$187	10	3
% Federally Funded Road & Street Miles (2011)	23.4	33	4
Pub Road & Street Mileage (2011)	48,553	35	4
Highway Fatalities Per 100 Million Vehicle Miles (2011)	1.35	27	3
Alcohol Related Fatalities as a % of all Highway Fatalities (2011)	33	33	5
Safety Belt Usage Rate (2012)	79%	41	5
Vehicle Registrations (2011)	1,625,204	38	5
% Fatalities Young Drivers	13.2	1	1
*Idaho's rank relative to the state's six neighbors: Montana	Wyoming Utah Ner	rada Or	agon

*Idaho's rank relative to the state's six neighbors: Montana, Wyoming, Utah, Nevada, Oregon and Washington. Values are Ranked from High to Low (Highest = 1)

Source: Idaho Fiscal Facts 2014: A Legislator's Handbook of Facts, Figures, & Trends

Revenue and Expenditures

GLOSSARY OF TERMS

Fiscal Year (FY): The accounting year used by the state, July 1 of a given year through June 30 of the following year.

Appropriation:

1. Annual fixed budgets that state officers, departments and institutions may not exceed.

2. That portion of the total state budget allocated by the Legislature to a state agency or program for one fiscal year.

Classification of funds:

1. General: The state's primary source of revenue. In FY 2010 General Fund revenue came from taxes on tobacco and alcohol (1.8%), corporate income tax (4.3%), sales tax (42.2%), individual income tax (46.9%), and the remainder from a variety of other taxes and certain licenses and fees not specifically appropriated to any other fund (4.8%). General tax revenues are used to finance the operations of state government that do not have their own dedicated source of revenue, such as education and prisons.

2. Dedicated/Other: Represents revenue received from a specified source or sources, and disbursed for a specific function or government as required by law. For example, the Department of Fish & Game receives no General Fund money. Instead, the revenue generated by the sale of fishing and hunting licenses and tags is dedicated exclusively to paying for the department's fish and wildlife management and activities.

3. Federal: Identifies moneys from the federal government for specified state administered services.

By Revenue Source	FY 2014	FY 2015	% Chg
Individual Income Tax	\$1,329.3	\$1,412.6	6.3%
Corporate Income Tax	\$188.3	\$198.3	5.3%
Sales Tax	\$1,145.7	\$1,212.9	5.9%
All Other Sources	\$152.1	\$146.8	(3.5%)
Revenues*	\$2,815.4	\$2,970.6	5.5%

General Fund Revenues (Millions)

*Totals may not add due to rounding

Source: Idaho Fiscal Facts 2014: A Legislator's Handbook of Facts, Figures, & Trends

General Fund Appropriations (Minions)			
By Functional Area	FY 2014	FY 2015	% Chg
Education	\$1,687.9	\$1,779.5	5.4%
Health and Human Services	\$660.0	\$680.9	3.2%
Public Safety	\$272.1	\$308.0	13.2%
Natural Resources	\$32.5	\$36.2	11.3%
Economic Development	\$24.7	\$26.2	6.3%
General Government	\$103.8	\$105.2	1.3%
Revenues*	\$2,781.0	\$2,936.1	5.6%

General Fund Appropriations (Millions)

*Totals may not add due to rounding

Source: Idaho Fiscal Facts 2014: A Legislator's Handbook of Facts, Figures, & Trends

By Fund Source	FY 2014	FY 2015	% Chg
General Fund	\$2,781.0	\$2,936.1	5.6%
Dedicated Funds	\$1,321.1	\$1,352.0	2.3%
Federal Funds	\$2,353.1	\$2,399.8	2.0%
Revenues*	\$6,455.3	\$6,687.9	3.6%

Appropriations by Fund Source (Millions)

*Totals may not add due to rounding

Source: Idaho Fiscal Facts 2014: A Legislator's Handbook of Facts, Figures, & Trends

By Functional Area	FY 2014	FY 2015	% Chg
	11 2014	11 2015	70 Clig
Education	\$2,272.5	\$2,393.0	5.3%
Health and Human Services	\$2,539.6	\$2,573.3	1.3%
Public Safety	\$371.8	\$414.1	11.4%
Natural Resources	\$259.2	\$267.9	3.4%
Economic Development	\$687.7	\$717.3	4.3%
General Government	\$324.5	\$322.3	(0.7%)
Total Appropriations*	\$6,455.3	\$6,687.9	5.6%

All Funds Appropriations (Millions)

*Totals may not add due to rounding

Source: Idaho Fiscal Facts 2014: A Legislator's Handbook of Facts, Figures, & Trends

Lands

Idaho Land Ownership

Description	Acres	% of Total
Federal Land	33,412,277	63.1%
BLM	11,836,481	22.3%
USFS	20,458,276	38.6%
Other	1,117,520	2.1%
State Land	2,693,260	5.1%
Endowments	2,458,405	4.6%
Fish & Game	187,769	0.4%
Parks & Recreation	38,407	0.1%
U of I Board of Regents	8,679	0.0%
Private Land	16,271,679	30.7%
Tribal Land	464,077	0.9%
County Land	96,311	0.2%
Municipal Land	22,972	0.0%
Total	52,960,576	100.0%

• Idaho is the 14th largest state. Its 53 million acres include 500,000 acres of lakes, reservoirs and rivers.

Source: Idaho Fiscal Facts 2014: A Legislator's Handbook of Facts, Figures, & Trends

			Local Gov,		
County	Federal	%	State & Tribal	Private	Total
Custer	2,937,675	93%	56,206	158,503	3,152,384
Lemhi	2,648,258	91%	39,705	233,189	2,921,152
Valley	2,063,164	88%	69,733	221,151	2,354,048
Butte	1,229,906	86%	15,639	183,511	1,429,056
Idaho	4,523,385	83%	85,983	821,160	5,430,528
Blaine	1,314,806	78%	65,429	312,501	1,692,736
Owyhee	3,727,155	76%	474,728	712,293	4,914,176
Lincoln	584,486	76%	22,998	164,100	771,584
Shoshone	1,255,653	74%	60,641	370,066	1,685,760
Boise	900,540	74%	89,738	337,322	1,217,600
Elmore	1,327,041	67%	120,397	522,354	1,969,792
Clark	747,690	66%	80,905	300,813	1,129,408
Camas	445,876	65%	27,143	214,981	688,000
Adams	565,066	65%	39,769	268,573	873,408
Boundary	495,219	61%	108,775	208,038	812,032
Fremont	708,023	59%	116,413	370,316	1,194,752
Cassia	925,150	56%	54,066	663,408	1,642,624
Clearwater	841,755	53%	244,332	489,337	1,575,424
Oneida	409,305	53%	13,048	345,903	768,256
Bonneville	623,145	52%	59,641	513,118	1,195,904
Twin Falls	640,399	52%	33,541	558,124	1,232,064
Gooding	237,503	51%	20,971	209,238	467,712
Jefferson	328,226	47%	29,471	343,168	700,864
Bear Lake	287,994	46%	19,187	314,515	621,696
Banner	492,593	44%	178,691	440,780	1,112,064
Caribou	447,779	40%	132,004	550,521	1,130,304
Gem	135,009	37%	22,230	202,825	360,064
Washington	345,204	37%	75,077	511,815	932,096
Minidoka	174,649	36%	11,118	300,441	486,208
Power	300,239	33%	106,549	492,860	899,648
Teton	95,131	33%	1,850	191,275	288,256
Franklin	139,255	33%	13,299	273,366	425,920
Kootenai	254,276	32%	60,624	482,028	796,928
Bannock	221,402	31%	108,668	382,378	712,448
Bingham	392,484	29%	280,457	667,731	1,340,672
Ada	196,633	29%	55,030	423,537	675,200
Payette	66,136	25%	10,804	183,860	260,800
Jerome	96,510	25%	10,471	276,955	383,936
Madison	63,519	21%	24,212	214,093	301,824
Latah	112,791	16%	43,602	532,695	689,088
Benewah	48,887	10%	70,842	376,911	496,640
Nez Perce	33,771	6%	96,596	413,057	543,424
Canyon	20,486	5%	3,750	353,236	377,472
Lewis	8,104	3%	22,886	275,634	.,
Total	33,412,277	63%	3,276,619	16,271,680	52,960,576
	.,. ,		- , - , - , - , - , - ,	, , , , , , , , , , , , , , , , , , , ,	· · · · · · · · · · · · · · · · · · ·

Land Ownership by County (in acres)

Source: Idaho Fiscal Facts 2014: A Legislator's Handbook of Facts, Figures, & Trends

Economy and Industry Total Housing Units (2010)

	0		
Ada	155,754	Gem	6,999
Adams	2,381	Gooding	6,038
Bannock	32,397	Idaho	8,574
Bear Lake	3,815	Jefferson	8,337
Benewah	4,557	Jerome	7,831
Bingham	15,873	Kootenai	61,173
Blaine	14,818	Latah	15,663
Boise	5,178	Lemhi	4,669
Bonner	23,773	Lewis	1,869
Bonneville	38,626	Lincoln	2,190
Boundary	4,981	Madison	10,987
Butte	1,415	Minidoka	7,665
Camas	767	Nez Perce	17,297
Canyon	67,649	Oneida	1,894
Caribou	3,226	Owyhee	4,769
Cassia	8,289	Payette	8,875
Clark	522	Power	2,957
Clearwater	4,411	Shoshone	7,070
Custer	2,960	Teton	4,973
Elmore	11,969	Twin Falls	30,406
Franklin	4,436	Valley	11,246
Fremont	8,288	Washington	4,456
		Total	652,323

Source: US Census Bureau

Micron Worker

Photo Courtesy of Idaho Tourism





INL Biomass Research

Photo Courtesy of Idaho Tourism

Average Cost of Living (2014)

Based on average housing costs, utilities, health care, transportation, groceries, and other services, Idaho ranks 3rd lowest cost-of-living in the US. The national average index is 100.00. A state with an index of 95.00 has a cost-of-living that is 5% lower than the national average. The list below provides a comparison of the relative cost-of-living in the western states.

State	Index
Utah	92.2
Idaho	90.2
Nevada	101.6
Wyoming	93.6
New Mexico	92.4
Montana	100.8
Colorado	101.3
Arizona	100.2
Washington	103.2
Oregon	125.1
California	128.7

Source: Missouri Economic Research and Information Center

	000db (2011)
Canada	\$1,405,441,379.00
Korea, South	\$495,190,563.00
China	\$481,895,967.00
Taiwan	\$472,552,169.00
Singapore	\$385,664,562.00
Mexico	\$301,060,445.00
Japan	\$281,183,730.00
Malaysia	\$194,261,214.00
Hong Kong	\$151,639,793.00
United Kingdom	\$125,527,895.00
Australia	\$101,357,057.00
Philippines	\$96,235,268.00
Netherlands	\$72,077,169.00
France	\$72,069,027.00
All Other Countries	\$499,362,633.00
Source: Idaho Department of Commerce	

Export Markets for Idaho Goods (2014)

Idaho Exports (2014)

Description	Export Totals	% Change since 2013
Semiconductors & Industrial	2,543,407,974	-15.73
Food & Agriculture	1,068,883,864	5.29
Mining Products	457,752,906	-39.07
Fertilizer, Presticides, Chemicals	277,036,461	0.54
Transportation Equipment	224,241,390	61.58
Wood, Paper, Pulp, Printing	222,555,900	-14.36
Office & Home Furnishings	180,544,166	32.43
Fabricated Metal Products	51,134,582	-18.89
Personal Care Products	46,822,229	-19.58
Other Manufactured Products	42,237,577	-7.92
Hides, Leather, Fur, Cork	12,731,967	31.15
Apparel	6,214,534	-29.93
Textiles	1,955,321	125.76

Source: Idaho Department of Commerce

Demographics



Sacajawea Festival

Photo courtesy of Idaho Tourism

Idaho County Population Figures 2000 – 2014

County	2000 Population	2014 Population	# Change 2000-2014	% Change 2000-2014	Rank in 2000	Rank in 2014
State	1,293,953	1,634,464	291,032	26.32%		
Ada	300,904	426,236	99,938	41.65%	1	1
Adams	3,476	3,861	501	11.08%	41	40
Bannock	75,565	83,347	8,126	10.30%	5	5
Bear Lake	6,411	5,957	-410	-7.08%	35	36
Benewah	9,171	9,118	38	-0.58%	28	30
Bingham	41,735	45,269	4,217	8.47%	7	7
Blaine	18,991	21,482	2,208	13.12%	17	17
Boise	6,670	6,824	355	2.31%	34	35
Bonner	36,835	41,585	3,973	12.90%	9	8
Bonneville	82,522	108,623	23,250	31.63%	4	4
Boundary	9,871	10,979	933	11.22%	27	26
Butte	2,899	2,622	-77	-9.56%	42	42
Camas	991	1,039	133	4.84%	44	43
Canyon	131,441	203,143	60,253	54.55%	2	2
Caribou	7,304	6,837	-454	-6.39%	33	34
Cassia	21,416	23,540	1,770	9.92%	13	14
Clark	1,022	867	-73	-15.17%	43	44
Clearwater	8,930	8,562	-228	-4.12%	29	31
Custer	4,342	4,140	-9	-4.65%	37	39
Elmore	29,130	26,094	-2,784	-10.42%	11	13
Franklin	11,329	13,021	1,521	14.94%	24	22
Fremont	11,819	12,867	1,309	8.87%	23	23
Gem	15,181	16,866	1,484	11.10%	20	19
Gooding	14,155	15,064	1,320	6.42%	21	21
Idaho	15,511	16,215	935	4.54%	19	20
Jefferson	19,155	27,021	7,146	41.06%	16	12
Jerome	18,342	22,818	4,340	24.40%	18	16
Kootenai	108,685	147,326	32,447	35.55%	3	3
Latah	34,935	38,411	2,769	9.95%	10	10
Lemhi	7,806	7,726	161	-1.02%	30	32
Lewis	3,747	3,838	75	2.43%	40	41
Lincoln	4,044	5,316	1,142	31.45%	39	37
Madison	27,467	38,038	10,397	38.49%	12	11
Minidoka	20,174	20,323	-19	0.74%	15	18
Nez Perce	37,410	40,007	2,133	6.94%	8	9
Oneida	4,125	4,184	90	1.43%	38	38
Owyhee	10,644	11,353	794	6.66%	25	25
Payette	20,578	22,836	2,046	10.97%	14	15
Power	7,538	7,617	228	1.05%	32	33
Shoshone	13,771	12,390	-1,099	-10.03%	22	24
Teton	5,999	10,341	4,167	72.38%	36	27
Twin Falls	64,284	80,914	13,721	25.87%	6	6
Valley	7,651	9,826	1,987	28.43%	31	29
Washington	9,977	10,021	278	0.44%	26	28

Source: US Census Bureau, factfinder.census.gov, April 2014

			0		
County	1920	1930	1940	1950	1960
Ada	35,213	37,925	50,401	70,649	93,460
Adams	2,966	2,867	3,407	3,347	2,978
Bannock	27,532	31,266	34,759	41,745	49,342
Bear Lake	8,783	7,872	7,911	6,834	7,148
Benewah	6,997	6,371	7,332	6,173	6,036
Bingham	18,310	18,561	21,044	23,271	28,218
Blaine	4,473	3,768	5,295	5,384	4,598
Boise	1,822	1,847	2,333	1,776	1,646
Bonner	12,957	13,152	15,667	14,853	15,587
Bonneville	17,501	19,664	25,697	30,210	46,906
Boundary	4,474	4,555	5,987	5,908	5,809
Butte	2,940	1,934	1,877	2,722	3,498
Camas	1,730	1,411	1,360	1,079	917
Canyon	26,932	30,930	40,987	53,597	57,662
Caribou	2,191	2,121	2,284	5,576	5,976
Cassia	15,659	13,116	14,430	14,629	16,121
Clark	1,886	1,122	1,005	918	915
Clearwater	4,993	6,599	8,243	8,217	8,548
Custer	3,550	3,162	3,549	3,318	2,996
Elmore	5,087	4,491	5,518	6,687	16,719
Franklin	8,650	9,379	10,229	9,867	8,457
Fremont	10,380	9,924	10,304	9,351	8,679
Gem	6,427	7,419	9,544	8,730	9,127
Gooding	7,548	7,580	9,257	11,101	9,544
Idaho	11,749	10,107	12,691	11,423	13,542
Jefferson	9,441	9,171	10,762	10,495	11,672
Jerome	5,729	8,358	9,900	12,080	11,712
Kootenai	17,878	19,469	22,283	24,947	29,556
Latah	18,092	17,798	18,804	20,971	21,170
Lemhi	5,164	4,643	6,521	6,278	5,816
Lewis	5,851	5,238	4,666	4,208	4,423
Lincoln	3,446	3,242	4,230	4,256	3,686
Madison	9,167	8,316	9,186	9,156	9,417
Minidoka	9,035	8,403	9,870	9,785	14,394
Nez Perce	15,253	17,591	18,873	22,658	27,066
Oneida	6,723	5,870	5,417	4,387	3,603
Owyhee	4,694	4,103	5,652	6,307	6,375
Payette	7,021	7,318	9,511	11,921	12,363
Power	5,105	4,457	3,965	3,988	4,111
Shoshone	14,250	19,060	21,230	22,806	20,876
Teton	3,921	3,573	3,601	3,204	2,639
Twin Falls	28,398	29,828	36,403	40,979	41,842
Valley	2,524	3,488	4,035	4,270	3,663
Washington	9,424	7,962	8,853	8,576	8,378
State Total	431,866	445,031	524,873	588,637	667,191
state rotai	431,800	445,031	524,873	588,037	007,191

Historical Populations by County 1920 through 1960

Source: US Census Bureau, April 2011

County	1970	1980	1990	2000	2010
Ada	112,230	173,125	205,775	300,904	392,365
Adams	2,877	3,347	3,254	3,476	3,976
Bannock	52,200	65,421	66,026	75,565	82,839
Bear Lake	5,801	6,931	6,084	6,411	5,986
Benewah	6,230	8,292	7,937	9,171	9,285
Bingham	29,167	36,489	37,583	41,735	45,607
Blaine	5,749	9,841	13,552	18,991	21,376
Boise	1,763	2,999	3,509	6,670	7,028
Bonner	15,560	24,163	26,622	36,835	40,877
Bonneville	52,457	65,980	72,207	82,522	104,234
Boundary	5,484	7,289	8,332	9,871	10,972
Butte	2,925	3,342	2,918	2,899	2,891
Camas	728	818	727	991	1,117
Canyon	61,288	83,756	90,076	131,441	188,923
Caribou	6,534	8,695	6,963	7,304	6,963
Cassia	17,017	19,427	19,532	21,416	22,952
Clark	741	798	762	1,022	982
Clearwater	10,871	10,390	8,505	8,930	8,761
Custer	2,967	3,385	4,133	4,342	4,368
Elmore	17,479	21,565	21,205	29,130	27,038
Franklin	7,373	8,895	9,232	11,329	12,786
Fremont	8,710	10,813	10,937	11,819	13,242
Gem	9,387	11,972	11,844	15,181	16,719
Gooding	8,645	11,874	11,633	14,155	15,464
Idaho	12,891	14,769	13,783	15,511	16,267
Jefferson	11,740	15,304	16,543	19,155	26,140
Jerome	10,253	14,840	15,138	18,342	22,374
Kootenai	35,332	59,770	69,795	108,685	138,494
Latah	24,898	28,749	30,617	34,935	37,244
Lemhi	5,566	7,460	6,899	7,806	7,936
Lewis	3,867	4,118	3,516	3,747	3,821
Lincoln	3,057	3,436	3,308	4,044	5,208
Madison	13,452	19,480	23,674	27,467	37,536
Minidoka	15,731	19,718	19,361	20,174	20,069
Nez Perce	30,376	33,220	33,754	37,410	39,265
Oneida	2,864	3,258	3,492	4,125	4,286
Owyhee	6,422	8,272	8,392	10,644	11,526
Payette	12,401	15,825	16,434	20,578	22,623
Power	4,864	6,844	7,086	7,538	7,817
Shoshone	19,718	19,226	13,931	13,771	12,765
Teton	2,351	2,897	3,439	5,999	10,170
Twin Falls	41,807	52,927	53,580	64,284	77,230
Valley	3,609	5,604	6,109	7,651	9,862
Washington	7,633	8,803	8,550	9,977	10,198
State Total	713,015	944,127	1,006,749	1,293,953	1,567,582
state rotai	/ 10,010	/11,14/	1,000,717	1,2/0,/00	1,007,002

Historical Populations by County 1970 through 2010

Source: US Census Bureau, April 2011

Idaho City Populations 2000 – 2010

City	04/01/2000	04/01/2010	# Change 2000 – 2010	% Change 2000 – 2010
Aberdeen	1,840	1,994	154	8.4%
Acequia	144	124	-20	-13.9%
Albion	262	267	5	1.9%
American Falls	4,111	4,457	346	8.4%
Ammon	6,187	13,816	7,629	123.3%
Arco	1,026	995	-31	-3.0%
Arimo	348	355	7	2.0%
Ashton	1,129	1,127	-2	-0.2%
Athol	676	692	16	2.4%
Atomic City	25	29	4	16.0%
Bancroft	382	377	-5	-1.3%
Basalt	419	394	-25	-6.0%
Bellevue	1,876	2,287	411	21.9%
Blackfoot	10,419	11,899	1,480	14.2%
Bliss	275	318	43	15.6%
Bloomington	251	206	-45	-17.9%
Boise City	185,787	205,671	19,884	10.7%
Bonners Ferry	2,515	2,543	28	1.1%
Bovill	305	260	-45	-14.8%
Buhl	3,985	4,122	137	3.4%
Burley	9,316	10,345	1,029	11.0%
Butte City	76	74	-2	-2.6%
Caldwell	25,967	46,237	20,270	78.1%
Cambridge	360	328	-32	-8.9%
Carey	513	604	91	17.7%
Cascade	997	939	-58	-5.8%
Castleford	277	226	-51	-18.4%
Challis	909	1,081	172	18.9%
Chubbuck	9,700	13,922	4,222	43.5%
Clark Fork	530	536	6	1.1%
Clayton	27	7	-20	-74.1%
Clifton	213	259	46	21.6%
Coeur d'Alene	34,514	44,137	9,623	27.9%
Cottonwood	944	900	-44	-4.7%
Council	816	839	23	2.8%
Craigmont	556	501	-55	-9.9%
Crouch	154	162	-55	5.2%
Culdesac	378	380	2	0.5%
Dalton Gardens	2,278	2,335	57	2.5%
Dayton	444	463	19	4.3%
Dayton Deary	552	403 506	-46	-8.3%
Dealy Declo	338		-40	-8.5%
Dietrich	338 150	343 332	182	121.3%
	130	152		
Donnelly			14 214	10.1%
Dover	342	556 625	214 12	62.6%
Downey	613			2.0%
Driggs	1,100	1,660	560	50.9%
Drummond	15	16	1	6.7%
Dubois	647	677	30	4.6%
Eagle	11,085	19,908	8,823	79.6%
East Hope	200	210	10	5.0%

Idaho City Populations 2000 – 2010 (continued)

City	04/01/2000	04/01/2010	# Change 2000 – 2010	% Change 2000 – 2010
Eden	411	405	-6	-1.5%
Elk River	156	125	-31	-19.9%
Emmett	5,490	6,557	1,067	19.4%
Fairfield	395	416	21	5.3%
Ferdinand	145	159	14	9.7%
Fernan Lake Village	186	169	-17	-9.1%
Filer	1,620	2,508	888	54.8%
Firth	408	477	69	16.9%
Franklin	641	641	0	0.0%
Fruitland	3,805	4,684	879	23.1%
Garden Citv	10,624	10,972	348	3.3%
Genesee	946	955	9	1.0%
Georgetown	538	476	-62	-11.5%
Glenns Ferry	1,611	1,319	-292	-18.1%
Gooding	3,384	3,567	183	5.4%
Grace	990	915	-75	-7.6%
Grand View	470	452	-18	-3.8%
Grangeville	3,228	3,141	-10	-2.7%
Greenleaf	862	846	-16	-1.9%
Hagerman	656	872	216	32.9%
	6,200	7,960	1,760	28.4%
Hailey Hamer	12	48	36	
				300.0%
Hansen	970	1,144	174	17.9%
Harrison	267	203	-64	-24.0%
Hauser	668	678	10	1.5%
Hayden	9,159	13,294	4,135	45.1%
Hayden Lake	494	574	80	16.2%
Hazelton	687	753	66	9.6%
Heyburn	2,899	3,089	190	6.6%
Hollister	237	272	35	14.8%
Homedale	2,528	2,633	105	4.2%
Норе	79	86	7	8.9%
Horseshoe Bend	770	707	-63	-8.2%
Huetter	96	100	4	4.2%
Idaho City	458	485	27	5.9%
Idaho Falls	50,730	56,813	6,083	12.0%
Inkom	738	854	116	15.7%
Iona	1,201	1,803	602	50.1%
Irwin	157	219	62	39.5%
Island Park	215	286	71	33.0%
Jerome	7,780	10,890	3,110	40.0%
Juliaetta	609	579	-30	-4.9%
Kamiah	1,160	1,295	135	11.6%
Kellogg	2,395	2,120	-275	-11.5%
Kendrick	369	303	-66	-17.9%
Ketchum	3,003	2,689	-314	-10.5%
Kimberly	2,614	3,264	650	24.9%
Kooskia	675	607	-68	-10.1%
Kootenai	441	678	237	53.7%
Kuna	5,382	15,210	9,828	182.6%
Lapwai	1,134	1,137	3	0.3%
1	,	,		

City	04/01/2000	04/01/2010	# Change 2000 – 2010	% Change 2000 – 2010
Lava Hot Springs	521	407	-114	-21.9%
Leadore	90	105	15	16.7%
Lewiston	30,904	31,894	990	3.2%
Lewisville	467	458	-9	-1.9%
Mackay	566	517	-49	-8.7%
Malad City	2,158	2,095	-63	-2.9%
Malta	177	193	16	9.0%
Marsing	890	1,031	141	15.8%
McCall	2,084	2,991	907	43.5%
McCammon	805	809	4	0.5%
Melba	439	513	74	16.9%
Menan	707	741	34	4.8%
Meridian	34,919	75,092	40,173	115.0%
Middleton	2,978	5,524	2,546	85.5%
Midvale	176	171	-5	-2.8%
Minidoka	129	112	-17	-13.2%
Montpelier	2,785	2,597	-17 -188	-13.2%
*	2,785	189	-100	
Moore				-3.6%
Moscow	21,291	23,800	2,509	11.8%
Mountain Home	11,143	14,206	3,063	27.5%
Moyie Springs	656	718	62	9.5%
Mud Lake	270	358	88	32.6%
Mullan	840	692	-148	-17.6%
Murtaugh	139	115	-24	-17.3%
Nampa	51,867	81,557	29,690	57.2%
New Meadows	533	495	-38	-7.1%
New Plymouth	1,400	1,538	138	9.9%
Newdale	358	323	-35	-9.8%
Nezperce	523	466	-57	-10.9%
Notus	458	531	73	15.9%
Oakley	668	763	95	14.2%
Oldtown	190	184	-6	-3.2%
Onaway	230	187	-43	-18.7%
Orofino	3,247	3,142	-105	-3.2%
Osburn	1,545	1,555	10	0.6%
Oxford	53	48	-5	-9.4%
Paris	576	513	-63	-10.9%
Parker	319	305	-14	-4.4%
Parkline*	65	80	15	23.1%
Parma	1,771	1,983	212	12.0%
Paul	998	1,169	171	17.1%
Payette	7,054	7,433	379	5.4%
Peck	186	197	11	5.9%
Pierce	617	508	-109	-17.7%
Pinehurst	1,661	1,619	-42	-2.5%
Placerville	60	53	-7	-11.7%
Plummer	990	1,044	54	5.5%
Pocatello	51,466	54,255	2,789	5.4%
Ponderay	638	1,137	499	78.2%
Post Falls	17,247	27,574	10,327	59.9%
Post Fails	,	804	,	
rottaten	791	004	13	1.6%

Idaho City Populations 2000 – 2010 (continued)

Idaho City Populations	2000 – 2010 (continued)
-------------------------------	-------------------------

City	04/01/2000	04/01/2010	# Change 2000 – 2010	% Change 2000 – 2010
Preston	4,682	5,204	522	11.1%
Priest River	1,754	1,751	-3	-0.2%
Rathdrum	4,816	6,826	2,010	41.7%
Reubens	72	71	-1	-1.4%
Rexburg	17,257	25,484	8,227	47.7%
Richfield	412	482	70	17.0%
Rigby	2,998	3,945	947	31.6%
Riggins	410	419	9	2.2%
Ririe	545	656	111	20.4%
Roberts	647	580	-67	-10.4%
Rockland	316	295	-21	-6.6%
Rupert	5,645	5,554	-91	-1.6%
Salmon	3,122	3,112	-10	-0.3%
Sandpoint	6,835	7,365	530	7.8%
Shelley	3,813	4,409	596	15.6%
Shoshone	1,398	1,461	63	4.5%
Smelterville	651	627	-24	-3.7%
Soda Springs	3,381	3,058	-323	-9.6%
Spencer	38	37	-1	-2.6%
Spirit Lake	1,376	1,945	569	41.4%
St. Anthony	3,342	3,542	200	6.0%
St. Charles	156	131	-25	-16.0%
St. Maries	2,652	2,402	-250	-9.4%
Stanley	100	63	-37	-37.0%
Star**	1,795	5,793	3,998	222.7%
State Line	28	38	10	35.7%
Stites	226	221	-5	-2.2%
Sugar City	1,242	1,514	272	21.9%
Sun Valley	1,427	1,406	-21	-1.5%
Swan Valley	213	204	-9	-4.2%
Tensed	126	123	-3	-2.4%
Teton	569	735	166	29.2%
Tetonia	247	269	22	8.9%
Troy	798	862	64	8.0%
Twin Falls	34,469	44,125	9,656	28.0%
Ucon	943	1,108	165	17.5%
Victor	840	1,928	1,088	129.5%
Wallace	960	784	-176	-18.3%
Wardner	215	188	-27	-12.6%
Warm River	10	3	-7	-70.0%
Weippe	416	441	25	6.0%
Weiser	5,343	5,507	164	3.1%
Wendell	2,338	2,782	444	19.0%
Weston	425	437	12	2.8%
White Bird	106	91	-15	-14.2%
Wilder	1,462	1,533	71	4.9%
Winchester	308	340	32	10.4%
Worley	223	257	34	15.2%

*Parkline incorporated December 13, 1994. **Star incorporated December 10, 1997.

Source: US Census Bureau, Released April 2010

		ing ropus		# Change	% Change
County	City	04/01/2000	04/01/2010	2000 - 2010	2000 - 2010
Ada	Boise City	185,787	205,671	19,884	10.70%
	Eagle	11,085	19,908	8,823	79.60%
	Garden City	10,624	10,972	348	3.30%
	Kuna	5,382	15,210	9,828	182.60%
	Meridian	34,919	75,092	40,173	115.00%
	Star*	1,795	5,793	3,998	222.70%
	City Total	247,797	332,646	84,849	34.20%
	Rest of County	53,107	59,719	6,612	12.50%
	County Total	300,904	392,365	91,461	30.40%
Adams	Council	816	839	23	2.80%
	New Meadows	533	496	-37	-6.90%
	City Total	1,349	1,335	-14	-1.00%
	Rest of County	2,127	2,641	514	24.20%
	County Total	3,476	3,976	500	14.40%
Bannock	Arimo	348	355	7	2.00%
	Chubbuck	9,700	13,922	4,222	43.50%
	Downey	613	625	12	2.00%
	Fort Hall CDP (partial)	1,674	1,795	121	7.20%
	Inkom	738	854	116	15.70%
	Lava Hot Springs	521	407	-114	-21.90%
	McCammon	805	809	4	0.50%
	Pocatello (partial)	51,442	54,230	2,788	5.40%
	City Total	65,841	72,997	7,156	10.90%
	Rest of County	9,724	9,842	118	1.20%
	County Total	75,565	82,839	7,274	9.60%
Bear Lake	Bloomington	251	206	-45	-17.90%
	Georgetown	538	476	-62	-11.50%
	Montpelier	2,785	2,597	-188	-6.80%
	Paris	576	513	-63	-10.90%
	St. Charles	156	131	-25	-16.00%
	City Total	4,306	3,923	-383	-8.90%
	Rest of County	2,105	2,063	-42	-2.00%
	County Total	6,411	5,986	-425	-6.60%
Benewah	Parkline**	65	80	15	23.10%
	Plummer	990	1,044	54	5.50%
	St. Maries	2,652	2,402	-250	-9.40%
	Tensed	126	123	-3	-2.40%
	City Total	3,833	3,649	-184	-4.80%
	Rest of County	5,338	5,636	298	5.60%
	County Total	9,171	9,285	114	1.20%
	5	,	,		

City and County Populations 2000 & 2010

County	City	04/01/2000	04/01/2010	# Change 2000 – 2010	% Change 2000 – 2010
Bingham	Aberdeen	1,403	1,994	591	42.10%
	Atomic City	25	29	4	16.00%
	Basalt	397	394	-3	-0.80%
	Blackfoot	9,721	11,889	2,168	22.30%
	Firth	424	477	53	12.50%
	Fort Hall CDP (partial)	1,519	1,406	-113	-7.40%
	Shelley	3,622	4,409	787	21.70%
	City Total	17,111	20,598	3,487	20.40%
	Rest of County	24,624	25,009	385	1.60%
	County Total	41,735	45,607	3,872	9.30%
Blaine	Bellevue	1,876	2,287	411	21.90%
	Carey	513	604	91	17.70%
	Hailey	6,200	7,960	1,760	28.40%
	Ketchum	3,003	2,689	-314	-10.50%
	Sun Valley	1,427	1,406	-21	-1.50%
	City Total	13,019	14,946	1,927	14.80%
	Rest of County	5,972	6,430	458	7.70%
	County Total	18,991	21,376	2,385	12.60%
Boise	Crouch	154	162	8	5.20%
	Horseshoe Bend	770	707	-63	-8.20%
	Idaho City	458	485	27	5.90%
	Placerville	60	53	-7	-11.70%
	City Total	1,442	1,407	-35	-2.40%
	Rest of County	5,228	5,621	393	7.50%
	County Total	6,670	7,028	358	5.40%
Bonner	Clark Fork	530	536	6	1.10%
	Dover	342	556	214	62.60%
	East Hope	200	210	10	5.00%
	Норе	79	86	7	8.90%
	Kootenai	441	678	237	53.70%
	Oldtown	190	184	-6	-3.20%
	Ponderay	638	1,137	499	78.20%
	Priest River	1,754	1,751	-3	-0.20%
	Sandpoint	6,835	7,365	530	7.80%
	City Total	11,009	12,503	1,494	13.60%
	Rest of County	25,826	28,374	2,548	9.90%
	County Total	36,835	40,877	4,042	11.00%
Bonneville	Ammon	6,187	13,816	7,629	123.30%
	Idaho Falls	50,730	56,813	6,083	12.00%
	Iona	1,201	1,803	602	50.10%
	Irwin	157	219	62	39.50%
	Ririe (partial)	25	30	5	20.00%
	Swan Valley	213	204	-9	-4.20%
	Ucon	943	1,108	165	17.50%
	City Total	59,456	73,993	14,537	24.50%
	Rest of County	23,066	30,241	7,175	31.10%
	County Total	82,522	104,234	21,712	26.30%
	Soundy rotar	04,344	107,207	21,/12	20.3070

County	City	04/01/2000	04/01/2010	# Change 2000 – 2010	% Change 2000 – 2010
Boundary	Bonners Ferry	2,515	2,543	28	1.10%
	Moyie Springs	656	718	62	9.50%
	City Total	3,171	3,261	90	2.80%
	Rest of County	6,700	7,711	1,011	15.10%
	County Total	9,871	10,972	1,101	11.20%
Butte	Arco	1,026	995	-31	-3.00%
	Butte City	76	74	-2	-2.60%
	Moore	196	189	-7	-3.60%
	City Total	1,298	1,258	-40	-3.10%
	Rest of County	1,601	1,633	32	2.00%
	County Total	2,899	2,891	-8	-0.30%
Camas	Fairfield	395	416	21	5.30%
	City Total	395	416	21	5.30%
	Rest of County	596	701	105	17.60%
	County Total	991	1,117	126	12.70%
Canyon	Caldwell	25,967	46,237	20,270	78.10%
	Greenleaf	862	846	-16	-1.90%
	Melba	439	513	74	16.90%
	Middleton	2,978	5,524	2,546	85.50%
	Nampa	51,867	81,557	29,690	57.20%
	Notus	458	531	73	15.90%
	Parma	1,771	1,983	212	12.00%
	Wilder	1,462	1,533	71	4.90%
	City Total	85,804	138,724	52,920	61.70%
	Rest of County	45,637	50,199	4,562	10.00%
	County Total	131,441	188,923	57,482	43.70%
Caribou	Bancroft	382	377	-5	-1.30%
	Grace	990	915	-75	-7.60%
	Soda Springs	3,381	3,058	-323	-9.60%
	City Total	4,753	4,350	-403	-8.50%
	Rest of County	2,551	2,613	62	2.40%
	County Total	7,304	6,963	-341	-4.70%
Cassia	Albion	262	267	5	1.90%
	Burley (partial)	9,074	10,076	1,002	11.00%
	Declo	338	343	5	1.50%
	Malta	177	193	16	9.00%
	Oakley	668	763	95	14.20%
	City Total	10,519	11,642	1,123	10.70%
	Rest of County	10,897	11,310	413	3.80%
	County Total	21,416	22,952	1,536	7.20%
Clark	Dubois	647	677	30	4.60%
	Spencer	38	37	-1	-2.60%
	City Total	685	714	29	4.20%
	Rest of County	337	268	-69	-20.50%
	County Total	1,022	982	-40	-3.90%

County	City	04/01/2000	04/01/2010	# Change 2000 – 2010	% Change 2000 – 2010
Clearwater	Elk River	156	125	-31	-19.90%
	Orofino	3,247	3,142	-105	-3.20%
	Pierce	617	508	-109	-17.70%
	Weippe	416	441	25	6.00%
	City Total	4,436	4,216	-220	-5.00%
	Rest of County	4,494	4,545	51	1.10%
	County Total	8,930	8,761	-169	-1.90%
Custer	Challis	909	1,081	172	18.90%
	Clayton	27	7	-20	-74.10%
	Mackay	566	517	-49	-8.70%
	Stanley	100	63	-37	-37.00%
	City Total	1,602	1,668	66	4.10%
	Rest of County	2,740	2,700	-40	-1.50%
	County Total	4,342	4,368	26	0.60%
Elmore	Glenns Ferry	1,611	1,319	-292	-18.10%
Limore	Mountain Home AFB	8,894	3,238	-5,656	-63.60%
	CDP				
	Mountain Home	11,143	14,206	3,063	27.50%
	City Total	21,648	18,763	-2,885	-13.30%
	Rest of County	7,482	8,275	793	10.60%
	County Total	29,130	27,038	-2,092	-7.20%
Franklin	Clifton	213	259	46	21.60%
	Dayton	444	463	19	4.30%
	Franklin	641	641	0	0.00%
	Oxford	53	48	-5	-9.40%
	Preston	4,682	5,204	522	11.10%
	Weston	425	437	12	2.80%
	City Total	6,458	7,052	594	9.20%
	Rest of County	4,871	5,734	863	17.70%
	County Total	11,329	12,786	1,457	12.90%
Fremont	Ashton	1,129	1,127	-2	-0.20%
	Drummond	15	16	1	6.70%
	Island Park	215	286	71	33.00%
	Newdale	358	323	-35	-9.80%
	Parker	319	305	-14	-4.40%
	St. Anthony	3,342	3,542	200	6.00%
	Teton	569	735	166	29.20%
	Warm River	10	3	-7	-70.00%
	City Total	5,957	6,337	380	6.40%
	Rest of County	5,862	6,905	1,043	17.80%
	County Total	11,819	13,242	1,423	12.00%
Gem	Emmett	5,490	6,557	1,067	19.40%
Geini	City Total	5,490	6,557	1,067	19.40%
	only rotar	5,470	0,557	1,007	17.4070
	Rest of County	9,691	10,162	471	4.90%

County	City	04/01/2000	04/01/2010	# Change 2000 – 2010	% Change 2000 – 2010
Gooding	Bliss	275	318	43	15.60%
U	Gooding	3,384	3,567	183	5.40%
	Hagerman	656	872	216	32.90%
	Wendell	2,338	2,782	444	19.00%
	City Total	6,653	7,539	886	13.30%
	Rest of County	7,502	7,925	423	5.60%
	County Total	14,155	15,464	1,309	9.20%
Idaho	Cottonwood	944	900	-44	-4.70%
luano	Ferdinand	145	159	14	9.70%
	Grangeville	3,228	3,141	-87	-2.70%
		,		-68	
	Kooskia	675	607		-10.10%
	Riggins	410	419	9	2.20%
	Stites	226	221	-5	-2.20%
	White Bird	106	91	-15	-14.20%
	City Total	5,734	5,538	-196	-3.40%
	Rest of County	9,777	10,729	952	9.70%
	County Total	15,511	16,267	756	4.90%
Jefferson	Hamer	12	48	36	300.00%
	Lewisville	467	458	-9	-1.90%
	Menan	707	741	34	4.80%
	Mud Lake	270	358	88	32.60%
	Rigby	2,998	3,945	947	31.60%
	Ririe (partial)	520	626	106	20.40%
	Roberts	647	580	-67	-10.40%
	City Total	5,621	6,756	1,135	20.20%
	Rest of County	13,534	19,384	5,850	43.20%
	County Total	19,155	26,140	6,985	36.50%
.	P 1	41.1	405		1 500/
Jerome	Eden	411	405	-6	-1.50%
	Hazelton	687	753	66	9.60%
	Jerome	7,780	10,890	3,110	40.00%
	City Total	8,878	12,048	3,170	35.70%
	Rest of County	9,464	10,326	862	9.10%
	County Total	18,342	22,374	4,032	22.00%
Kootenai	Athol	676	692	16	2.40%
	Coeur d'Alene	34,514	44,137	9,623	27.90%
	Dalton Gardens	2,278	2,335	57	2.50%
	Fernan Lake Village	186	169	-17	-9.10%
	Harrison	267	203	-64	-24.00%
	Hauser	668	678	10	1.50%
	Hayden	9,159	13,294	4,135	45.10%
	Hayden Lake	494	574	80	16.20%
	Huetter	96	100	4	4.20%
	Post Falls	17,247	27,574	10,327	59.90%
	Rathdrum	4,816	6,826	2,010	41.70%
	Spirit Lake		,		
	1	1,376	1,945	569	41.40%
	State Line	28	38	10	35.70%
	Worley	223	257	34	15.20%
	City Total	72,028	98,822	26,794	37.20%
	Rest of County	36,657	39,672	3,015	8.20%
	County Total	108,685	138,494	29,809	27.40%

County	City	04/01/2000	04/01/2010	# Change 2000 – 2010	% Change 2000 – 2010
Latah	Bovill	305	260	-45	-14.80%
	Deary	552	506	-46	-8.30%
	Genesee	946	955	9	1.00%
	Juliaetta	609	579	-30	-4.90%
	Kendrick	369	303	-66	-17.90%
	Moscow	21,291	23,800	2,509	11.80%
	Onaway	230	187	-43	-18.70%
	Potlatch	791	804	13	1.60%
	Troy	798	862	64	8.00%
	City Total	25,891	28,256	2,365	9.10%
	Rest of County	9,044	8,988	-56	-0.60%
	County Total	34,935	37,244	2,309	6.60%
Lemhi	Leadore	90	105	15	16.70%
Lemm	Salmon			-10	
		3,122	3,112		-0.30%
	City Total	3,212	3,217	5	0.20%
	Rest of County	4,594	4,719	125	2.70%
	County Total	7,806	7,936	130	1.70%
Lewis	Craigmont	556	501	-55	-9.90%
	Kamiah	1,160	1,295	135	11.60%
	Nezperce	523	466	-57	-10.90%
	Reubens	72	71	-1	-1.40%
	Winchester	308	340	32	10.40%
	City Total	2,619	2,673	54	2.10%
	Rest of County	1,128	1,148	20	1.80%
	County Total	3,747	3,821	<u>-</u> 3 74	2.00%
Lincoln	Dietrich	150	332	182	121.30%
	Richfield	412	482	70	17.00%
	Shoshone	1,398	1,461	63	4.50%
	City Total	1,960	2,275	315	16.10%
	Rest of County	2,084	2,933	849	40.70%
	County Total	4,044	5,208	1,164	28.80%
Madison	Rexburg	17,257	25,484	8,227	47.70%
	Sugar City	1,242	1,514	272	21.90%
	City Total	18,499	26,998	8,499	45.90%
	Rest of County	8,968	10,538	1,570	17.50%
	County Total	27,467	37,536	10,069	36.70%
1 1		144	104	00	10.000/
Minidoka	Acequia	144	124	-20	-13.90%
	Burley (partial)	242	269	27	11.20%
	Heyburn	2,899	3,089	190	6.60%
	Minidoka	129	112	-17	-13.20%
	Paul	998	1,169	171	17.10%
	Rupert	5,645	5,554	-91	-1.60%
	City Total	10,057	10,317	260	2.60%
	Rest of County County Total	10,117 20,174	9,752	-365 -105	-3.60% -0.50%

ony ana	County Populatio	115 1 000 a 1		# Change	% Change
County	City	04/01/2000	04/01/2010	2000 - 2010	2000 - 2010
Nez Perce	Culdesac	378	380	2	0.50%
	Lapwai	1,134	1,137	3	0.30%
	Lewiston	30,904	31,894	990	3.20%
	Peck	186	197	11	5.90%
	City Total	32,602	33,608	1,006	3.10%
	Rest of County	4,808	5,657	849	17.70%
	County Total	37,410	39,265	1,855	5.00%
Oneida	Malad City	2,158	2,095	-63	-2.90%
	City Total	2,158	2,095	-63	-2.90%
	Rest of County	1,967	2,191	224	11.40%
	County Total	4,125	4,286	161	3.90%
0 1	0 lur	450	450	10	0.000/
Owyhee	Grand View	470	452	-18	-3.80%
	Homedale	2,528	2,633	105	4.20%
	Marsing	890	1,031	141	15.80%
	City Total	3,888	4,116	228	5.90%
	Rest of County	6,756	7,410	654	9.70%
	County Total	10,644	11,526	882	8.30%
Payette	Fruitland	3,805	4,684	879	23.10%
-	New Plymouth	1,400	1,538	138	9.90%
	Payette	7,054	7,433	379	5.40%
	City Total	12,259	13,655	1,396	11.40%
	Rest of County	8,319	8,968	649	7.80%
	County Total	20,578	22,623	2,045	9.90%
Power	American Falls	4,111	4,457	346	8.40%
1 0 11 01	Arbon Valley CDP	627	599	-28	-4.50%
	Pocatello (partial)	24	25	1	4.20%
	Rockland	316	295	-21	-6.60%
	City Total	5,078	5,376	298	5.90%
	Rest of County	2,460	2,441	-19	-0.80%
	County Total	7,538	7,817	279	3.70%
Chashana	Vallage	2.205	2 1 2 0	075	11 500/
Shoshone	Kellogg	2,395	2,120	-275	-11.50%
	Mullan	840	692	-148	-17.60%
	Osburn	1,545	1,555	10	0.60%
	Pinehurst	1,661	1,619	-42	-2.50%
	Smelterville	651	627	-24	-3.70%
	Wallace	960	784	-176	-18.30%
	Wardner	215	188	-27	-12.60%
	City Total	8,267	7,585	-682	-8.20%
	Rest of County	5,504	5,180	-324	-5.90%
	County Total	13,771	12,765	-1,006	-7.30%
Teton	Driggs	1,100	1,660	560	50.90%
	Tetonia	247	269	22	8.90%
	Victor	840	1,928	1,088	129.50%
	City Total	2,187	3,857	1,670	76.40%
	Rest of County	3,812	6,313	2,501	65.60%
	County Total	5,999	10,170	4,171	69.50%

County	City	04/01/2000	04/01/2010	# Change 2000 – 2010	% Change 2000 – 2010
Twin Falls	Buhl	3,985	4,122	137	3.40%
	Castleford	277	226	-51	-18.40%
	Filer	1,620	2,508	888	54.80%
	Hansen	970	1,144	174	17.90%
	Hollister	237	272	35	14.80%
	Kimberly	2,614	3,264	650	24.90%
	Murtaugh	139	115	-24	-17.30%
	Twin Falls	34,469	44,125	9,656	28.00%
	City Total	44,311	55,776	11,465	25.90%
	Rest of County	19,973	21,454	1,481	7.40%
	County Total	64,284	77,230	12,946	20.10%
Valley	Cascade	997	939	-58	-5.80%
	Donnelly	138	152	14	10.10%
	McCall	2,084	2,991	907	43.50%
	City Total	3,219	4,082	863	26.80%
	Rest of County	4,432	5,780	1,348	30.40%
	County Total	7,651	9,862	2,211	28.90%
Washington	Cambridge	360	328	-32	-8.90%
Ũ	Midvale	176	171	-5	-2.80%
	Weiser	5,343	5,507	164	3.10%
	City Total	5,879	6,006	127	2.20%
	Rest of County	4,098	4,192	94	2.30%
	County Total	9,977	10,198	221	2.20%

*Parkline incorporated December 13, 1994. **Star incorporated December 10, 1997.

Source: US Census Bureau, Released April 2010

Idaho's 20 Largest Cities

		2010	2013		PerCent
Rank	City	Census	Estimate	Change	Change
1	Boise	205,671	214,237	8,566	4.16%
2	Nampa	81,557	86,518	4,961	6.08%
3	Meridian	75,092	83,596	8,504	11.32%
4	Idaho Falls	56,813	58,292	1,479	2.60%
5	Pocatello	54,255	54,350	95	0.18%
6	Caldwell	46,237	48,957	2,720	5.88%
7	Coeur d'Alene	44,137	46,402	2,265	5.13%
8	Twin Falls	44,125	45,981	1,856	4.21%
9	Lewiston	31,894	32,401	507	1.59%
10	Post Falls	27,574	29,357	1,783	6.47%
11	Rexburg	25,484	26,520	1,036	4.07%
12	Moscow	23,800	24,534	734	3.08%
13	Eagle	19,908	21,646	1,738	8.73%
14	Kuna	15,210	16,532	1,322	8.69%
15	Ammon	13,816	14,460	644	4.66%
16	Chubbuck	13,922	14,125	203	1.46%
17	Mtn Home	14,206	13,805	-401	-2.82%
18	Hayden	13,294	13,681	387	2.91%
19	Blackfoot	11,899	11,854	-45	-0.38%
20	Garden City	10,972	11,260	288	2.62%

Source: US Census Bureau, Population Estimates, July 2013

	Total Population	Male Population	Female Population
Under 5 years	108,614	55,539	53,075
5 to 9 years	115,036	59,132	55,904
10 to 14 years	112,375	57,468	54,907
15 to 19 years	65,230	33,710	31,520
20 to 24 years	105,525	53,427	52,098
25 to 29 years	98,304	50,099	48,205
30 to 34 years	100,268	50,959	49,309
35 to 39 years	91,590	46,491	45,099
40 to 44 years	92,207	46,605	45,602
45 to 49 years	92,883	46,453	46,430
50 to 54 years	101,716	50,356	51,360
55 to 59 years	98,677	48,728	46,949
60 to 64 years	87,401	43,203	44,198
65 to 69 years	70,041	34,672	35,369
70 to 74 years	50,436	24,721	25,715
75 to 79 years	35,692	16,984	18,708
80 to 84 years	25,725	11,285	14,440
85 years and over	26,175	9,511	16,664
Total	1,519,716	760,550	759,166

Population by Age and Sex July 1, 2012 Estimate

Source: US Census Bureau

Historic Population by Age and Sex

	1	980	1	990	2	000	2	010
Age	Male	Female	Male	Female	Male	Female	Male	Female
0-4	48,073	45,458	41,082	39,111	50,047	47,596	62,468	59,304
5-9	42,392	40,342	46,183	43,860	51,860	48,896	61,887	59,308
10-14	40,501	38,717	46,328	43,858	53,697	50,911	60,104	56,851
15-19	44,000	43,982	40,845	39,593	56,131	54,727	58,936	56,423
20-24	43,487	42,747	34,083	31,709	48,934	45,060	54,782	53,427
25-29	41,803	40,658	36,247	35,820	44,117	41,011	54,818	51,916
30-34	37,079	35,862	40,257	40,476	43,111	41,194	52,206	50,025
35-39	29,156	28,488	40,123	39,771	47,940	46,973	49,149	47,696
40-44	23,720	22,962	35,254	34,020	49,149	48,906	47,948	46,816
45-49	20,467	20,506	27,547	27,000	46,290	45,882	51,546	52,014
50-54	20,061	20,415	22,309	22,051	39,499	38,577	52,006	52,971
55-59	19,934	21,248	19,292	20,115	29,949	30,075	48,095	48,902
60-64	18,444	19,753	18,626	19,924	23,775	23,730	41,542	41,774
65-69	16,118	16,922	17,854	20,132	19,462	20,707	31,148	32,280
70-74	11,819	13,433	14,461	17,308	16,768	19,033	22,648	23,458
75-79	7,271	9,393	10,692	13,837	13,280	17,163	15,960	18,315
80-84	3,930	6,318	6,144	9,439	8,670	12,776	11,073	14,541
85+	2,900	5,576	3,629	7,769	5,981	12,076	9,008	16,234
Total	471,155	472,780	500,956	505,793	648,660	645,293	785,324	782,258
Totals	943	,935	1,00	6,749	1,29	3,953	1,56	7,582

Source: US Census Bureau

Idaho Population by Race

Total nonvelotion	1 502 264	1 500 064
Total population One race	1,583,364	1,583,364 97.50%
	1,543,905	
Two or more races	39,459	2.50%
One race	1,543,905	97.50%
White	1,455,692	91.90%
Black or African American	8,957	0.60%
American Indian and Alaska Native	19,984	1.30%
Cherokee tribal grouping	1,199	0.10%
Chippewa tribal grouping	362	0.00%
Navajo tribal grouping	777	0.00%
Sioux tribal grouping	504	0.00%
Asian	20,141	1.30%
Asian Indian	2,301	0.10%
Chinese	4,192	0.30%
Filipino	3,017	0.20%
Japanese	3,026	0.20%
Korean	2,249	0.10%
Vietnamese	1,438	0.10%
Other Asian	3,918	0.20%
Native Hawaiian and Other Pacific Islander	2,216	0.10%
Native Hawaiian	451	0.00%
Guamanian or Chamorro	801	0.10%
Samoan	157	0.00%
Other Pacific Islander	807	0.10%
Some other race	36,915	2.30%
Two or more races	39,459	2.50%
White and Black or African American	5,335	0.30%
White and American Indian and Alaska Native	15,018	0.90%
White and Asian	8,299	0.50%
Black or African American and American	*	
Indian and Alaska Native	447	0.00%
Hispanic or Latino (of any race)	180,901	11.40%
Mexican	157,590	10.00%
Puerto Rican	3,303	0.20%
Cuban	883	0.10%
Other Hispanic or Latino		1.20%
Not Hispanic or Latino	1,402,463	88.60%
Other Hispanic or Latino Not Hispanic or Latino	19,125 1,402,463	

Source: US Census Bureau 2009-2013 American Community Survey 5-Year Estimates

Northwest State Populations

State	2000 Census	2013 Estimate	# Change	% Change
Washington	5,894,121	6,819,579	925,458	15.7%
Oregon	3,421,399	3,868,721	447,322	13.1%
Utah	2,233,169	2,813,673	580,504	26.0%
Nevada	1,998,257	2,730,066	731,809	36.6%
Idaho	1,293,953	1,583,364	289,411	22.4%
Montana	902,195	998,554	96,359	10.7%
Wyoming	493,782	570,134	76,352	15.5%

Source: US Census Bureau 2009-2013 American Community Survey 5-Year Estimates

Idaho Life Expectancy at Birth (2013)

<u>Total</u>	Male	<u>Female</u>
79.6	77.4	81.8

U.S. life expectancy in 2011 was 78.7 years, 76.3 years for males, and 81.1 years for females.

Births and Deaths in Idaho

Year	Live Births	Rate1	Deaths	Rate2
1980	20,140	21.3	6,753	7.2
1981	19,488	20.6	6,902	7.3
1982	19,581	20.4	6,924	7.2
1983	18,742	19.0	7,204	7.3
1984	17,996	18.0	7,229	7.2
1985	17,539	17.5	7,105	7.1
1986	16,424	16.4	7,345	7.3
1987	15,926	16.0	7,305	7.3
1988	15,732	15.7	7,654	7.6
1989	15,865	15.8	7,387	7.4
1990	16,442	16.3	7,386	7.3
1991	16,789	16.2	7,678	7.4
1992	17,319	16.2	7,870	7.4
1993	17,412	15.8	8,360	7.6
1994	17,541	15.4	8,395	7.4
1995	18,003	15.5	8,491	7.3
1996	18,564	15.6	8,706	7.3
1997	18,537	15.3	8,952	7.4
1998	19,350	15.7	9,141	7.4
1999	19,870	15.9	9,508	7.6
2000	20,305	15.7	9,535	7.4
2001	20,686	15.7	9,751	7.4
2002	20,973	15.6	9,909	7.4
2003	21,794	16.0	10,364	7.6
2004	22,529	16.2	10,013	7.2
2005	23,064	16.1	10,513	7.4
2006	24,185	16.5	10,556	7.2
2007	25,023	16.7	10,742	7.2
2008	25,156	16.5	10,927	7.2
2009	23,726	15.3	11,065	7.2
2010	23,202	14.8	11,411	7.3
2011	22,311	14.1	11,990	7.6
2012	22,941	14.4	11,993	7.5
2013	22,348	13.9	12,426	7.7

Idaho Vital Statistics 2013, Idaho Department of Health and Welfare, Division of Public Health, Bureau of Vital Records and Health Statistics, May 2015.

Cause of Death	Male	Female	Total
All causes	6,402	6,024	12,426
1. Malignant neoplasms (cancer)	1,442	1,267	2,709
2. Diseases of heart	1,353	1,136	2,489
3. Chronic lower respiratory diseases	399	407	806
4. Accidents	464	313	777
5. Cerebrovascular diseases	267	333	600
6. Diabetes mellitus	227	173	400
7. Alzheimer's disease	117	231	348
8. Intentional self-harm (suicide)	244	64	303
9. Influenza and pneumonia	119	140	259
10. Chronic liver disease and cirrhosis	145	67	212
All other causes	1,625	1,893	3,518

Ten Leading Causes of Death to Idahoans

Idaho Vital Statistics 2013, Idaho Department of Health and Welfare, Division of Public Health, Bureau of Vital Records and Health Statistics, May 2015.

Fast Facts (2013)

Oldest Groom:	96	Oldest Bride:	90
Youngest Groom:	16	Youngest Bride:	16

There was at least one marriage every day except one day in 2013.

Day Most Marriages Occured: August 10 (224 marriages)

Day the Second Most Marriages Occured: August 3 (222 marriages)

Days Fewest Marriages Occured: February 3 (no marriages) and January 21 (1 marriage)

Oldest Male Divorcee:	93	Oldest Female Divorcee:	89
Youngest Male Divorcee:	17	Youngest Female Divorcee:	16

Days Most Divorces Finalized: April 18 and September 16 (54 divorces each) Greatest Number of Previous Marriages for Male Divorcees: 9 Greatest Number of Previous Marriages for Female Divorcees: 9

Marriage of Longest Duration Ending in a Divorce: 65 years

Marriage of Shortest Duration Ending in a Divorce: 9 days

Idaho Vital Statistics 2013, Idaho Department of Health and Welfare, Division of Public Health, Bureau of Vital Records and Health Statistics, May 2015.

Marriages and Divorces in Idaho

Year	Marriages	Rate*	Divorces	Rate*
1980	13,428	14.2	6,596	7.0
1981	14,175	15.0	6,770	7.2
1982	14,066	14.7	6,238	6.5
1983	13,421	13.6	6,228	6.3
1984	13,264	13.2	6,210	6.2
1985	12,277	12.2	6,207	6.2
1986	11,957	12.1	6,067	6.1
1987	11,428	11.6	5,892	6.0
1988	12,165	12.3	5,987	6.1

Year	Marriages	Rate*	Divorces	Rate*
1989	13,193	13.3	6,275	6.3
1990	14,064	13.7	6,446	6.4
1991	14,352	13.8	6,619	6.4
1992	14,458	13.6	6,857	6.4
1993	14,836	13.5	6,899	6.3
1994	14,895	13.1	6,799	6.0
1995	15,106	13.0	6,749	5.8
1996	15,027	12.7	6,985	5.9
1997	15,114	12.5	7,035	5.8
1998	15,266	12.4	6,980	5.7
1999	15,489	12.4	6,947	5.6
2000	15,057	11.6	7,110	5.5
2001	14,820	11.2	7,025	5.3
2002	14,683	10.9	7,087	5.3
2003	14,867	10.9	7,080	5.2
2004	14,997	10.8	6,921	5.0
2005	14,993	10.4	7,118	5.0
2006	14,855	10.1	7,392	5.0
2007	14,973	10.0	7,344	4.9
2008	14,641	9.6	7,424	4.9
2009	13,771	8.9	7,729	5.0
2010	13,757	8.8	8,136	5.2
2011	13,757	8.6	7,773	4.9
2012	13,114	8.2	7,598	3.6
2013	13,207	8.2	7,248	4.5

Marriages and Divorces in Idaho (continued)

* Rate per 1,000 population.

Idaho Vital Statistics 2013, Idaho Department of Health and Welfare, Division of Public Health, Bureau of Vital Records and Health Statistics, May 2015.

Basque Children at Jaialdi

Photo Courtesy of Idaho Tourism



Social Welfare	Value	US	NW*
% of Population in Poverty (2012)	16.1%	19	2
Per Capita Social Security Payment (2011)	\$2,241	34	4
% of Population in Medicare (2012)	15.6%	36	3
% of Population Receiving Public Aid (2011)	2.0%	46	5
Recipients of TANF Payments (2013)	2,790	49	6
% Change in TANF recipients (2012-2013)	3.2	11	3
% of Population Receiving Food Stamps (2013)	14.1%	28	3
Health			
% of Population w/o Health Insurance (2012)	17.3%	14	3
Community Hospitals Per 100,000 Population (2012)	2.5	15	3
Birth Rate Per 1,000 Population (2012)	14.4	5	2
Teen Birth Rate, % of All Births (2011)	7.1	32	4
Births to Unmarried Women, % of All Births (2011)	26.8%	48	6
Abortions Per 1,000 Live Births (2010)	65	44	6
Deaths (2011)	12,026	40	5
Cancer Deaths (2013)	2,660	41	5
Heart Disease Deaths (2010)	2,495	40	5
Suicide Deaths (2010)	290	37	5
AIDS Deaths (2010)	9	43	5
Percent of Adults Overweight (2012)	62.6%	34	2
% of Chilren (19-35 months) Fully Immunized (2011)	63.00%	46	7
Crime & Law Enforcement			
Violent Crimes Per 100,000 Population (2012)	208	44	5
Murders Per 100,000 Population (2012)	1.8	44	5
State Prisoner Incarceration per 100,000 Population (2012)	499	10	1
Death Row Inmates (2014)	12	22	3
Law Officers per 10,000 Population (2011)	17.9	37	3
Per Capita State & Local Expenditures for Police (2011)	\$241	33	4
Per Capita State & Local Expenditures for Corrections (2011)	\$184	30	6
Population Estimates			
Population (2013)	1,612,136	39	5
Percent Change (2012 - 2013)	1.0%	11	4
Persons Per Square Mile	19.3	44	5
% White Population (2012)	93.8%	5	1
% Hispanic Population (2012)	11.6%	16	5
2015 Popluation (projected)	1,704,700	37	5
2000-2015 % Population Change (projected)	18.0%	6	3
Population per U.S. House Seat (2014)	806,068	4	2
Population per State Legislator (2013)	15,354	38	5

Rankings in the US and Northwest

*Idaho's rank relative to the state's six neighbors: Montana, Wyoming, Utah, Nevada, Oregon and Washington. Values are Ranked from High to Low (Highest = 1) Source: *Idaho Fiscal Facts 2014: A Legislator's Handbook of Facts, Figures, & Trends*

The Basque People in Idaho



Basque Musicians at Jaialdi

The singular remarkable fact about the Basques is that they still exist. In 1896, Lewy D'Abartiague observed in his study of their origins:

"This people is perhaps the only one in the world, at the least, the only one in Europe, whose origin remains absolutely unknown. It is strange to think at the end of the 19th century, which has been so fertile on the subject of origins, that these few people still remain a mystery."

The vast majority of the Basques living in the Boise area came from the province of Bizkaia. Bizkaia is the most westerly of the seven territories making up the Basque Country (Euskadi or Euskal Herria in the Basque language). Three of these territories, or provinces – Lapurdi, Behenafarroa and Zuberoa – today belong to France. The other four – Alava, Biscay, Guipuzcoa and Navarre (Araba, Bizkaia, Gipuzkoa and Nafarroa) – are in Spain. Of the Spanish territories, Alava, Biscay and Guipuzcoa currently form the Basque autonomous community, which has its own

Photo Courtesy of Idaho Tourism

government in the city of Vito ria-Gaste iz. Navarre has its own, separate, autonomous community.

Basque names first started appearing here in the late 1800's. Although it was not something they had done in their homeland, many began working as sheepherders as the English and Scots had a lot of sheep and needed workers. Some Basques also worked in mining and logging. They were known to be honest, hard working people, and more and more came to this area as work was available.

Today, the "Basque Block" in downtown Boise reflects the very close-knit, active Basque community. Buildings between 6th and Capitol Boulevard on Grove Street house a number of businesses which are used for various activities, but are all important in keeping the Basque culture alive in Boise. Through the art of traditional Basque dance, the Oinkari Basque Dancers have shared their culture locally and globally since the early 1960's.

Source: www.boisebasques.com

Hispanics in Idaho



Idaho Latin Expo

Photo Courtesy of Idaho Commission on Hispanic Affairs

Twenty-first century Idaho has quickly become one of the nation's most popular destinations for Mexican immigration. But Mexican immigration to the Snake River basin long predates Idaho statehood. Mexicans who became Americans after the U.S. conquered their territory in 1848 have lived in Idaho since the 1860s. They were miners, muleteers, ranchers, cowboys and laborers. The 1870 census counted 60 Latinos living in the Idaho Territory, most of whom were of Mexican descent.

For Idaho growers and the state's political leaders, Mexican Americans proved the ideal farm workers. They supplied their own transportation, had the requisite agricultural skills and experience, worked for lower wages than locals, made few if any demands on social services and moved on when the task was completed. Essential to the prosperity of the state's agricultural sector, they were almost invisible.

In the decades of the 1950s and 1960s,

however, all that began to change. After enduring several years of nomadic life, if the opportunities emerged, many of these families settled permanently in Idaho where they sought to make a better life for themselves and their children. To encourage migrants to come to Idaho, the Legislature created the Governor's Migratory Labor Committee. The committee oversaw modest attempts to improve housing conditions and issued annual reports. Disturbed by their increasing awareness of the dire conditions under which migrants lived, Protestant religious organizations formed the Southern Idaho Migrant Ministry (SIMM) to pressure government and the farm industry to improve conditions.

The census for 1950, 1960 and beyond demonstrates the demographic changes that occurred. Census figures should be used with a certain amount of caution. With that in mind, of a total population of 588,637 in 1950, census enumerators

Hispanics in Idaho (continued)

counted 2,365 people of "Spanish descent." Only 326 claimed to have been born in Mexico. When it is remembered that the 1920 census found 1,215 people living in the state who were born in Mexico it would appear that the Mexican-born population of Idaho was in decline by 1950. That may be true, but 10 years later the Mexican-born segment of the population rose dramatically to 1,010, or one-third of a population of 3,341 of "Spanish descent," out of a total state population of 667,191. As in the 1920s and 1930s, as well as the 1950s and 1960s, newspaper accounts, company records and other sources provide a picture of a constant and growing presence of seasonal Mexican American agricultural workers who came and went with the demands of the planting and harvesting cycle.

As more and more migrants of Mexican heritage found permanent work in Idaho, they organized community activities such as parades, fiestas, and dances that expressed their unique cultural identity. Encouraged by the civil rights movement of the 1960s, activists in Idaho's Latino community pushed hard to create their own organizations that would address their community's concerns. One of those formed in 1971 was the Idaho Migrant Council. Run by a board of Mexican American farm workers, over the past 34 years the Idaho Migrant Council has fought for improved housing, better health care, and greater educational opportunities for the members of its community. Since 1970, economic opportunities for Mexican immigrants and for Mexican Americans have expanded. While 95 percent of farm workers are still Mexican nationals or Mexican Americans, economic opportunities have opened up in every conceivable field. Mexican Americans can be found in all the professions, in business, government, skilled trades, and more. They are an important and fast growing segment of Idaho's population. Recent census estimates indicate Idaho's Hispanic population at 138,870.

Excerpted with permission from an article written by Errol D. Jones, Ph.D. which appeared in the Fall 2005 edition of Idaho Issues

Hispanic Dancers

Photo Courtesy of Idaho Tourism





Hispanic Heritage Month Photo Courtesy of Idaho Commission on Hispanic Affairs

Idaho's Native American Tribes The Coeur d'Alene Tribe



2015 Coeur d'Alene Tribal Council Seated(L to R): Ernie Stensgar, Vice Chairman; Chief Allan, Chairman; Donald Sczenski, Secretary-Treasurer

Standing (L to R): Alfred Nomee, Charlotte Nilson, Cynthia Williams, Margaret Sijohn

History and Demographics

The name, "Coeur d'Alene" was given to the tribe in the late 18th or early 19th century by French traders and trappers. In French, it means "Heart of the Awl," referring to the sharpness of the trading skills exhibited by tribal members in their dealings with visitors. However, the Coeur d'Alene people call themselves Schitsu'umsh, or "The ones who were found here" because they have lived in the region since time immemorial.

The Tribe's aboriginal territory stretched more than 5 million acres from eastern Washington, across north Idaho and into western Montana and the Coeur d'Alene people lived off the land, streams and lakes. Located in Kootenai and Benewah Counties in north Idaho, the Coeur d'Alene Indian Reservation was established by an Executive Order in 1873. The reservation features mountains, lakes, timber, and fertile farm land. Today, the Coeur d'Alene Tribe has more than 2,400 enrolled members, approximately 1,500 of whom live on the reservation.

Government

Tribal Government consists of a sevenmember tribal council elected by the tribal membership. Each council position serves a three-year term. The Chairman, Vice Chairman and Secretary-Treasurer positions are one year terms elected each year by the tribal council. The Coeur d'Alene Tribal Council has sovereign authority over the 345,000 acre reservation. Their responsibilities include maintaining a government-to-government relationship with federal and state governments, as well as working with elected officials from city and county governments on and around the reservation.

The Tribal government operates through nineteen departments that collectively provide services to tribal

The Coeur d'Alene Tribe (continued)

members and the community, including the Tribal Police Department, Tribal Housing Authority, natural resources protection and conservation, employment, and road and infrastructure maintenance.

Economic Impact

The Coeur d'Alene Tribe is the second largest employer in northern Idaho with nearly 2,000 employees working in the tribe's various government and business operations. Roughly 60% of the tribe's employees are non-native. As a result of tribal operations, including government, hospitality, gaming and other business operations, 4,360 jobs are created in the region.

The Tribe's economic impact on Idaho's economy is approximately \$330 million and the tribe's operations account generate approximately \$13 million in taxes to the state, county and local governments.

The Tribe has grown its operations steadily over the past two decades. After bringing gaming to the Coeur d'Alene reservation, the Tribe has continued to add on to the Casino, with the most recent \$75 million expansion completed in 2011. The Circling Raven Golf Club has received international accolades and the hospitality at the Coeur d'Alene Resort Hotel is second to none.

In addition to the 1,000 jobs provided at the Coeur d'Alene Casino Resort Hotel, Spa Ssakwa'q'n, and the Circling Raven Golf Club, the Tribe provides a vast array of job opportunities to those living in north Idaho through the Benewah Medical and Wellness Center, the Coeur d'Alene Tribal Farm, Coeur d'Alene Tribe Physical Therapy LLC, the Benewah Market and Ace Hardware, Red Spectrum Communications, and the Benewah Automotive Center.

A National Model for Rural Healthcare

Decades ago, all people who lived in the area, tribal and non-tribal, had poor access to quality healthcare. The Coeur d'Alene Tribe first opened the Benewah Medical Center (BMC) in the early 1990s after seeing the poor state of healthcare and access to medical care in the communities on and around the reservation.

The medical center has grown and evolved over the years and the Tribe

proudly opened its brand new, \$17.3 million state-of-the-art facility in the fall of 2012. Today, the BMC serves about approximately 35,000 patient visits annually and continues to provide quality healthcare to anyone who needs it, regardless of their ability to pay. Approximately half of the BMC's patients are non-tribal.

The Tribe has also operated the Benewah Wellness Center since 1998. The Wellness Center, a \$5 million fitness facility that covers 43,000 square feet, completes an award-winning medical operation that has evolved to be a national model for both Indian health care and rural health care.

A Legacy of Giving and Community Involvement

Giving back to the community has been part of the Tribe's culture since the beginning of time. In 1992, the leadership of the Coeur d'Alene Tribe voluntarily committed 5% of net gaming revenues to support education in the region annually, both on and off the reservation. Since then, the Tribe has given more than \$21 million to schools, school districts, universities and nonprofit organizations across the state and the Inland Northwest region. The Tribe is proud to continue its support year after year and annual donations each year have been more than \$1 million per year since 2005.

In addition to its commitment to education, the Tribe supports many of the nonprofit organizations in the community and around the state by donating to events, fundraisers, capital campaigns, and charitable causes, including a \$1 million commitment to the Salvation Army Ray & Joan Kroc Center in Coeur d'Alene and support for the Boys & Girls Club of Kootenai County.

The Coeur d'Alene Tribe 850 A Street PO Box 408 Plummer ID 83851 208-686-1800 www.cdatribe-nsn.gov

Narrative and photo courtesy of The Coeur d'Alene Tribe

The Kootenai Tribe



Kootenai Tribal Council Seated in front: Kym Cooper, Council Member; Amethyst Aitken, Council Member Standing (L to R): Duane Saunders, Treasurer; Jennifer Porter, Vice Chairwoman; Gary Aitken, Jr., Chairman; Velma Bahe, Tribal Council Secretary; Ron Abraham, Council Member

The Kootenai Tribe of Idaho is a sovereign nation governed by the Kootenai Tribal Council. This nine-person board is comprised of nine adult Kootenai Tribal members, and includes a Chairman, Vice-Chairman, Secretary and Treasurer. There are also three general Tribal Council members and two alternate Tribal Council members.

The Kootenai Tribe of Idaho is divided into three districts based on family groups. Members of the Kootenai Tribal Council are selected from the districts from which they are members. Elected officials serve a four-year term.

Kootenai elders pass down the history of the beginning of time, which tells that the Kootenai people were created by Quilxka Nupika, the supreme being, and placed on earth to keep the Creator-Spirit's Covenant – to guard and keep the land forever. The Kootenai people lived in peace until the arrival of strangers who spoke a new language and used guns to get their way. They wanted the Native Americans to sign a treaty and move to the reservations. The Kootenai people kept the Covenant, and no Kootenai ever signed the treaty.

It was a difficult time. The U.S.-Canadian border split the people into seven communities. And despite promises that the lands along the Kootenai River would always belong to the tribe, that land kept being taken away. Horrible new diseases killed many tribal members. The struggle for their homeland went on.

On September 20, 1974, following years of loss of their aboriginal lands, the 67 remaining Kootenais declared war on the United States. Although it was a peaceful war, the publicity got the nation's attention and at long last the Kootenais were deeded 12.5 acres of land. Things

The Kootenai Tribe (continued)

took a positive turn for the tribe.

In 1986, the Kootenai Tribe of Idaho celebrated the first major step in their economic independence – the Kootenai River Inn. The Inn is wholly owned by the Kootenai Tribe, which is very proud of the fine facility.

The tribal elders hand down the skills and traditions of the ancestors, and many tribal members still speak the Kootenai language. Tribal customs and culture are preserved for future generations. During all those terrible years, the Kootenais never lost sight of their original purpose – to be the guardians of the land forever. They continue to work to that purpose.

Kootenai Tribe of Idaho PO Box 1269 Bonners Ferry ID 83805 208-267-3519 www.kootenai.org

Narrative and photo courtesy of The Kootenai Tribe

The Nez Perce Tribe

PERC

The Nez Perce Tribe is federally recognized as a sovereign government

with headquarters located in Lapwai, Idaho. There are approximately 3,500 Nez Perce Tribal members, two-thirds of whom live on or near the reservation. The name "Nez Perce" was given to the Tribe through an interpreter with the 1805 Lewis and Clark expedition. The French Canadians interpreted the

meaning as "Pierced Nose." However this cultural practice was not common to the Nimi'ipuu. which is how the Nez Perce refer to themselves. Nimiipuu means the "real people" or "we the people".

Anthropological evidence documents that the Nimiipuu have inhabited their homelands for well over 11,000 years. The traditional homeland of the NiMiiPuu is North Central Idaho, including areas in Southeastern Washington, Northeastern Oregon with usual and accustomed areas in Western Montana and Wyoming. The Nimi'ipuu aboriginal territory was approximately 17 million acres or approximately 70 thousand square kilometers or 27 thousand square miles; including the Clearwater River Basin, the South and Middle forks of the Salmon River Basin and their tributaries. The present day reservation boundaries were established

by the Treaty of 1863 and cover 750,000 acres. This treaty was one of three treaties entered into with the United States government. The other treaties were the original Treaty of 1855 as well as the Treaty of 1868. These treaties reserved rights that the Nez Perce Tribe have always possessed. These include the right to hunt, gather and graze

livestock and the right to fish in all usual and accustomed places.

The Nez Perce Tribe is governed by the Nez Perce Tribal Executive Committee or NPTEC. NPTEC consists of nine members that are elected to three year terms by a vote of the tribal membership each May known as the General Council. As is stated in the 1948 constitution adopted by the Nez Perce Tribe, it is the obligation of the NPTEC to protect the health and welfare of the Nez Perce people by protecting and preserving treaty rights, sovereign authority, and culture of the Nez Perce Tribe.

The Nez Perce Tribe of today is a complex and varied governmental structure that has an impact and influence in a wide variety of areas in the states of

The Nez Perce Tribe (continued)

Idaho, Washington and Oregon. The Nez Perce Tribe have adapted to the demands of modern society by using its past history and tradition as a guide. The Nez Perce Tribe is the second largest employer in the region and employs over 900 people at various locations across the reservation as well as in McCall, Idaho; Clarkston, Washington; and Joseph, Oregon. Major departments within the government include a Natural Resources, Fisheries, health and human services, education and cultural resources.

The current Chairman of the Nez Perce Tribal Executive Committee is Anthony Johnson.

Nez Perce Tribal Executive Committee PO Box 305 Lapwai ID 83540 208-843-2253 www.nezperce.org Narrative courtesy of The Nez Perce Tribe



Artifacts, Nez Perce National Historical Park

Photo Courtesy of Idaho Tourism

The Shoshone – Bannock Tribes

Early trappers and settlers reported the presence of Shoshone-Bannock people at the headwaters of the Salmon in techniques for harvesting fish the Stanley Basin, "they subsist upon the flesh of elk, deer and bighorns and upon salmon.."

In the early 1830s, the lower reaches of the Snake and its adjoining tributaries, the Boise, Payette, and Weiser to the east and the Owyhee, Malheur and Burnt to the west continued to be highly productive fisheries for the Shoshone-Bannock people. The descriptions indicate substantial yields, sophisticated techniques for harvesting fish and large scale efforts to preserve and store the catches for trade and for subsistence in off-seasons.

There is evidence to suggest that the Shoshone and Bannock tribes made use of the horse as early as 1690-1700 in the plains, the Columbia River, and the northern plains. The acquisition of the horse allowed the Shoshones and Bannocks to extend their range northward in pursuit of game, perhaps as far as Saskatchewan. The horse may have changed their land use patterns, allowing for more freedom and range.

In the winter months the primary food was dried meat taken from the fall hunts of buffalo, elk, and deer, as well as roots and berries that could be found within the region of the winter camp.

For the Bannock, this camp was usually made on the Snake River above Idaho Falls at the mouth of Henry's Fork. Mule deer and cottontail rabbits which wintered in this area provided an additional source of subsistence. Historically, the Shoshones wintered apart from the Bannocks. They tended to spend the winter on the Portneuf River between Pocatello and McCammon, Id.

Many Native American tribes have had a long relationship with the Yellowstone National Park area. The Bannock Trail which runs across the northern part of the park was used for over 11,000 years by tribes hunting bison and other animals. The Nez Perce national Historic Trail follows the route that Chief Joseph and his band took in 1877 when they crossed through the park. Many other Native American Indian trails followed routes around the geyser basins, in some of the same locations as our current road system. This helps disprove an old myth that said Native Americans were afraid of Yellowstone's geysers. In fact, Sheepeater Indians used the geysers to help soften bighorn sheep horns so they could be made into bows. Descendants of the Sheepeaters, a Shoshone group, were moved to the Wind River Shoshone reservation in Fort Washakie, Wyoming, and the Shoshone -Bannock reservation at Fort Hall, Idaho.

Spring found Bannocks and Shoshones broken into smaller groups for hunting and in late spring and summer traveling to fisheries for salmon. During the midsummer and fall, the primary activity was the hunt for buffalo and other game animals. At this time of year, roots and plants were also collected.

Lewis and Clark kept journals of the Indians encountered. The first meeting of the expedition and the Lemhi-Shoshones occurred on August 13, 1805 just north of Lemhi; trading for food and other items. Lewis' journal described his encounter with an Indian, " he gave me a small morsel of the flesh of an antelope boiled, and a piece of fresh salmon roasted; both which I eat with a very good relish." While the horse was important for hunting larger game, the Shoshone and Bannock also utilized smaller animals, beaver, buffalo deer, antelope skins and ermine skins were used for decorating clothing. Elk horns were used to sharpen knives and arrow points, the horns of buffalo and bighorn sheep were made into utensils, such as spoons and shields were often made of buffalo hide.

Shoshone and Bannock people have historically utilized the hides of Buffalo, Deer, Elk, used the Elk teeth, bones and hooves of these animals to decorate

The Shoshone - Bannock Tribes (continued)

their clothing. The Bannock have created designs that are intricate patterns that reflect the colors of nature. Shoshones have historically utilized floral patterns and the colors of nature. Today, however, both groups have blended designs that continue the excellent craftsmanship and beadwork that excels above other Tribes' work. Eagle Feather War bonnets are worn by Shoshone and Bannock men. Historically, these reflected the accomplishments of warriors or other band leaders. Today, the bonnets are used for ceremonial purposes, including dances, parades and other tribal gatherings. Shoshone-Bannock Business Council Inc. PO Box 306 Fort Hall ID 83203 208-238-3700 www.shoshonebannocktribes.com Narrative courtesy of Louise Dixey and The Shoshone-Bannock Tribe

The Shoshone – Paiute Tribes of the Duck Valley Indian Reservation

The Tribes once freely occupied the lands of their forefathers and foremothers in the tri-state area of what are now Idaho, Nevada and Oregon. This however quickly changed at the coming of the populations from Europe. Land and resources were wrestled away from the Shoshone and Paiute. Treaties were made with the United States of which some were ratified and others not. The chiefs signed all the treaties in good faith and for the survival of their people.

Descendents of the Western Shoshone and the Northern Paiute occupy the Duck Valley Indian Reservation of Idaho and Nevada. Various bands of the two closely related tribes have jointly utilized the area from time immemorial.

On April 16, 1877, United States President Rutherford B. Hayes established the reservation for the Western Shoshone and on May 4, 1886, United States President Grover Cleveland expanded the Reservation for the Northern Paiute through respective Executive Orders. On July 1, 1910 United States President William H. Taft further expanded the reservation by yet another Executive Order.

In the early days of the Duck Valley reservation the people lived in earthen willow and sagebrush huts. Respective bands of Western Shoshone occupied and revolved on and off the reservation depending on their survival needs and because of the unfulfilled promises of food and supplies from the federal government. Some bands adapted as best they could and others did not want to readily leave their expanded homelands and campsites which were located off the reservation. In 1884, an effort to move the Western Shoshone to the Fort Hall Reservation in Idaho (and open up Duck Valley lands for non-Indian homesteads) was successfully resisted by the headmen of the bands.

The Northern Paiute bands became allied with their kin the Bannock in the Bannock War of 1878 and were subsequently sent to a prisoner of war camp in Yakima, Washington. Upon their release, the survivors were returned to their homelands and the Western Shoshone reservation was expanded for their use in 1886.

The tribal bands located at Duck Valley existed as best as they were allowed under the watchful eye of the Indian Agent and Indian Police. Farming and ranching was the mainstay for the people. The Shoshone and Paiute united at Duck Valley under the Indian Reorganization Act of 1934 and formed a tribal government through a Constitution and Bylaws which was adopted in 1936.

From 1884 through 1911 a boarding school operated on the reservation. Thereafter 3 day schools were operated in three separate locations on the reservation. In Owyhee, the Swayne School was built. In 1931 the day schools were closed and all students attended the Swayne School. Students of the higher grades were sent to off reservation boarding schools until 1946 when high school classes were added. In 1956 the reservation school system was consolidated into the Elko County School

The Shoshone – Paiute Tribes (continued)

District of Nevada and today is known as the Owyhee Combined Schools (K-12). Recently, a Community Education Center was placed in Owyhee for GED and higher education courses.

The first full time physician was assigned to Duck Valley in 1882 and by 1897 a small one-room infirmary hospital was built and was replaced by 1920 with a structure which had two seven bed wards. In July of 1937 the native stone hospital was completed with a 20 bed ward, x-ray and laboratory facilities. The native stone hospital was closed in 1976 when the modern Owyhee Community Health Facility was completed.

The Shoshone-Paiute Tribes of Duck Valley are governed by the Business Council. The Business Council is composed of a Chairman, Vice Chairman and five Council Members, all of whom are elected to serve three-year terms. The Business Council directs the Tribal government. The Chairman manages the operations of Tribal government with assistance from the Chief Executive Officer. There are four divisions of tribal administration: Health & Human Services, Judicial Services, Tribal Programs and Support Services.

Farming and Ranching are still mainstays for Duck Valley and is reflected in the 12,000 acres of subjugated lands. The Duck Valley Reservation is composed of 289, 819 acres held in trust by the United States Government for the use and occupancy of the Shoshone-Paiute Tribes. Wildhorse Reservoir was constructed in 1936 for the Duck Valley Irrigation Project. Tribal membership is over 1800 with approximately 1200 living on the reservation. The Shoshone-Paiute Tribes of Duck Valley continue to exist within the original territories of their ancestors.

Cir: 2004 Lindsey W. Manning Shoshone Paiute Business Council Duck Valley Reservation PO Box 219 Owyhee NV 89832 702-757-3161 shopaitribes.com Narrative courtesy of The Shoshone - Paiute Tribes of the Duck Valley Indian Reservation

Teepee and Indian Women

Photo Courtesy of Idaho Tourism



Recreation



Rafting on the Payette

Photo courtesy of Jeff Harvey



Bear Lake

Bear Lake State Park is located in a high mountain valley in the extreme southeast corner of Idaho. At 5,900 feet elevation, the park offers a wide variety of both summer and winter recreation opportunities. Bear Lake itself is 20 miles long and 8 miles wide with half of the lake in Idaho and half in Utah. The lake is a water sports Mecca attracting boaters, water skiers, and beach lovers from all over the country. All that inviting water is hard to resist. Swimmers will enjoy a two-mile-long beach on the north end of the lake, plus a 1-1/2 mile beach on the east side. The gradual slope of the lake bottom provides an enormous swimming area. Ramps are available for boaters and water skiers who want to enjoy the water, too. Anglers can try for a native cutthroat or lake trout in the summer. In the winter, they can come back with buckets and nets when the Bonneville cisco run. The fish is found nowhere else on Earth.

Address: 3rd North 10th East St.Charles, ID 83272 Phone: (208) 945-2325

Bruneau Dunes

The tallest sand dune rises 470 feet above small lakes in the high desert south of Mountain Home. The state park includes desert, dune, prairie, lake and marsh habitat with opportunities to observe nocturnal species. Activities include fishing, birdwatching, camping, hiking, swimming and viewing the stars at one of only two public observatories in Idaho. Feel free to climb but no vehicles are allowed on the dunes. A visitor center offers information on birds of prey, insects, fossils, wildlife and the sand dunes. A variety of gift items are available for purchase. Two cabins are available for rent. Also 82 serviced with W/E and 31 standard sites. The Equestrian Area provides facilities for visitors to camp with their horses and there is a 9-mile riding trail around the park. Address: 27608 Sand Dunes Rd. Mountain Home, ID 83647

Phone: (208) 366-7919

Castle Rocks

Castle Rocks, nestled in Big Cove, at the base of the 10,339-foot Cache Peak, offers diverse recreational opportunities in a magnificent setting. It is a place where solitude, natural beauty, and ranching heritage combine to enrich the visitor's experience. The park is located two miles northwest of the village of Almo in southern Cassia County, Idaho. Until 1999, the 1.240-acre ranch was privately owned. The Conservation Fund, and the Access Fund, purchased the property to be placed in public ownership. Congress passed the Castle Rock Ranch Acquisition Act on November 1, 2000. An additional 200 acres, connecting the Ranch Unit to the base of Cache Peak, was purchased in 2007. Today, the Idaho Department of Parks and Recreation (IDPR), Bureau of Land Management, and the USDA Forest Service, manage the Castle Rocks area in partnership. Visitors may see remnants of the ranch that was first homesteaded in 1888. The irrigation ditches and pasture are still in use today. Efforts are underway to convert the 1912 brick house into a Bed & Breakfast. Castle Rocks is a special place where time stands still and the user is a respectful guest.

Address: 748 East 2800 South Almo, ID 83312 Phone: (208) 824-5901

City of Rocks National Reserve

On his way to California in 1849, emigrant James F. Wilkens described the dramatic geological area he encountered as "City of Rocks." The name remains, as well as hundreds of pioneer inscriptions, wagon ruts, and journal accounts, testifying to the nearly quarter-million people who traveled through here between 1843 and 1869. Visitors today will see nearly the same scene - granite spires and monoliths reaching 60 stories tall. Geologists estimate the oldest granite to exceed 2.5 billion vears. Established in 1988 as a national reserve, City of Rocks encompasses 14,407 acres of land (about one quarter is privately owned) and is reneowned for its scenic, geologic, and historic significance. The City of Rocks area was an important landmark on the California Trail. City of Rocks is one of the finest granite-face climbing sites anywhere. Climbers find the younger granite of the Almo Pluton to be some of the best rock they've ever ascended. About 700 routes have been developed to date. City of Rocks also has ample access to hiking, mountain biking, and horseback riding. The winter months provide excellent opportunities for snowshoeing and skiing.

Address: 3035 S. Elba-Almo Rd. Almo, ID 83312 Phone: (208) 824-5901

Coeur d'Alene Parkway

Walkers, hikers and bikers love this linear park that follows the north shore of beautiful Lake Coeur d'Alene. The Coeur d' Alene Parkway lies along the north shore of Lake Coeur d'Alene, following Centennial Trail east from Coeur d'Alene to Higgens Point. At Higgens Point there is a boatlaunch facility, a picnic area overlooking the lake, and docks. Over 1,000 feet of public shoreline parallels the path. Also available are an exercise court, roadside picnic tables, toilet facilities and benches for those who wish to stop and enjoy the lake view.

Phone: (208) 699-2224

Coeur d'Alene's Old Mission

The oldest standing building in all of Idaho is found here, in the Coeur d'Alene's Old Mission State Park. The Mission of the Sacred Heart or Sacred Heart Mission was constructed between 1850 and 1853 by Catholic missionaries and members of the Coeur d'Alene Tribe. Listed on the National Register of Historic Places, the Sacred Heart Mission and the Coeur d'Alene's Old Mission State Park provide an educational experience not found anywhere else, giving visitors an opportunity to examine the dynamics and complexities between Jesuit missionaries and the tribal people among whom they settled. The park features the Sacred Heart Mission building, a restored Parish House and an historic cemetery. The visitor center includes a gift shop and an interpretive movie about the history of the Mission and the Coeur d'Alene Indians. Location: Cataldo, ID, Northern Idaho, one mile east of Cataldo, I-90 off Exit 39 Address: Exit 39 I-90

Phone: (208) 682-3814

Dworshak

Dworshak State Park is located among trees and meadows on the western shore of Dworshak Reservoir. The park is comprised of three units - Freeman Creek, Three Meadows Group Camp, and Big Eddy Lodge and Marina. Camping, boating, fishing, swimming, hiking and waterskiing are just some of the many activities that await park visitors. A boat ramp and handling dock provide easy launching most of the year. A fish-cleaning station is nearby to help with the day's catch.

Address: 9934 Freeman Creek

Lenore, ID 83541

Phone: (208) 476-5994

Eagle Island

Eagle Island is a 545-acre day-use park west of Boise that features a popular swimming beach, a grassy picnic area, a waterslide and more than five miles of equestrian trails for those looking for a place to ride horses. Waterslide is open weekends from 12pm - 8 pm during the summer. Horseshoe pits and a volleyball area complete the park.

Address: 4000 W. Hatchery Rd.

Eagle, ID 83616

Phone: (208) 939-0696

Farragut

Farragut State Park is located 30 miles north of Coeur d'Alene on the shores of Lake Pend Oreille Idaho's largest lake. Once the world's second largest naval training station, today the 4,000-acre park provides a multitude of recreation opportunities. To the traditional activities of picnicking, swimming, boating, hiking and camping; visitors can add playing disc golf, visiting the Farragut Naval Training Center Museum, taking advantage of the orienteering course, model airplane flyer's field, taking the kids to the playground, and using the horseshoe pits and sand volleyball courts.

Address: 13550 E. Hwy. 54 Athol, ID 83801

Phone: (208) 683-2425

Harriman

Harriman State Park lies within an 16,000-acre wildlife refuge in the greater Yellowstone Ecosystem. Moose, Elk, and Sandhill Cranes are common, as is North America's largest waterfowl, the Trumpeter Swan. Known as one of the best fly-fishing streams in the nation, the Henrys Fork meanders for eight miles through Harriman. Over 20 miles of trails are available for hiking, biking, horseback riding, and cross county skiing. Guided horseback tours are offered by a park vendor, Dry Ridge Outfitters, 208-558-RIDE (7433).

Address: 3489 Green Canyon Road Island Park, ID 83429 Phone: (208) 558-7368

Hells Gate

Hells Gate State Park is the gateway to both Idaho's Lewis and Clark country and to Hells Canyon, the deepest river gorge in North America. Shady campsites along the Snake River make comfortable base-camps for exploration of the surrounding area. Jet boat excursions into Hells Canyon leave on a regular basis from the park's docks. The Nez Perce National Historic Park is only 30 minutes away. A wide choice of restaurants and shopping are just minutes away, in nearby Lewiston Idaho.

Address: 5100 Hells Gate Rd. Lewiston, ID 83501 Phone: (208) 799-5015

one: (208) /99-5015

Henry's Lake

Located just 15 miles west of Yellowstone National Park, this high mountain lake is the kind of place fishermen dream about. The state park, named after explorer Major Andrew Henry, opens the Thursday before Memorial Day and closes mid-October, weather permitting. Anglers fish for cutthroat, brook and rainbow-cutthroat hybrid trout. The park has a modern fish cleaning station near the boat ramp. Camping is at one of 44 sites and there are camping-cabins also available for rent. During winter, information on Henrys Lake can be obtained by calling Harriman State Park.

Address: 3917 E. 5100 N. Island Park, ID 83429 Phone: (208) 558-7532

Heyburn

Heyburn State Park is the oldest park in the Pacific Northwest. Created in 1908. it is comprised of approximately 5,500 acres of land and 2,300 acres of water. The park includes three lakes; Chatcolet, Benewah, and Hidden Lakes, with the shadowy St. Joe River meandering along the eastern boundary of the park. Natural and cultural history is plentiful at Heyburn. Before it was a park, the general area was a gathering place for the Coeur d' Alene Indian tribe. In the 1930's, the park was a Civilian Conservation Corps camp and those hardworking crews built many of the park's buildings. Heyburn is a natural park with a variety of different habitats. Large, tall Ponderosa pines tower over grassy hillsides covered in wildflowers. On shadier slopes, cedar trees mix with hemlocks and huge white pines. On the edges of the lakes, the wetland/marsh areas are home to many types of wildflowers and plants. Address: 57 Chatcolet Rd.

Plummer, ID 83851 Phone: (208) 686-1308

Lake Cascade

Lake Cascade State Park provides diverse and exciting recreational opportunities throughout all four seasons. Popular for all types of boating, prevailing winds on the water make it especially well suited for sailing and windsurfing. Rainbow trout, Coho salmon, small mouth bass and perch can be caught from the shore or by boat in the summer or through the ice in the winter. Hiking, bird watching, photography, mountain biking, all types of boating, ice fishing, snowmobiling, cross country skiing, and just plain relaxing are all easily accessible from Lake Cascade State Park. Lake Cascade offers two group camping opportunities, including Snowbank group camp and Osprey Point group yurts, 250 individual campsites in 8 developed campgrounds (with power, sewer, and water at Poison Creek and Ridgeview)two dispersed camping areas with primitive camping, several day use areas, and 6 boat launch ramps. The various campgrounds and facilities of the park are dispersed around Lake Cascade's forty-one square miles of surface water and 86 miles of shoreline. The office for the park is located in Cascade near the intersection of Dam Road and Lakeshore Drive.

Address: 970 Dam Road Cascade ID, 83611 (PO Box 709) Phone: (208) 382-6544

Lake Walcott

Lake Walcott State Park is located at the northwest end of the Bureau of Reclamation's Lake Walcott Project, a welcome refuge on the edge of Idaho's high desert. Water skiing, power boating, windsurfing, sailing and bird watching are only a few of the activities that will make your stay at Lake Walcott enjoyable. Camping areas with RV hookups are available. Picnickers and tenters enjoy the acres of grass beneath groves of stately eastern hardwoods. Nearby sites of interest include Minidoka Falls near the park, Rupert City Park, and the historic railroad community of Minidoka.

Address: 959 E. Minidoka Dam Rupert, ID 83350 Phone: (208) 436-1258

Land of the Yankee Fork

The Land of the Yankee Fork State Park brings to life Idaho's frontier mining history. This State Park is part of the larger Land of the Yankee Fork Historic Area located in scenic central Idaho. Managed by the Idaho Department of Parks and Recreation, the Salmon-Challis National Forest and the Challis District of the Bureau of Land Management this historic area provides unique historical interpretation and many recreational opportunities. At the Yankee Fork Visitor Center near Challis there are museum exhibits, a gold panning station, audiovisual programs, and friendly personnel to provide information on local mining history and area attractions. Also of interest are the ghost towns of Bonanza, Custer and Bayhorse, the Yankee Fork Gold Dredge, the Custer Motorway and the Challis Bison Jump. Land of the Yankee Fork provides outstanding trail opportunities from hiking and biking trails, to motorised ATV and Motorbike trails. Camping in the National Forest and BLM lands is varied as well with both primitive and developed campsites available Address: Hwy. 75 & Hwy. 93 Challis, ID 83226 (PO Box 1086) Phone: (208) 879-5244

Lucky Peak

Three distinct day-use units can be found at this state park, near Lucky Peak Lake. Discovery Park is a popular roadside park for picnics, walking your pet or fishing in the Boise River. Sandy Point, at the base of Lucky Peak Dam is most popular for its sandy beach and clear, cool water. Spring Shores offers lakeside access for water enthusiasts by providing two boat ramps, parking, a full-service marina, on-site watercraft rentals and convenience store. Address: 74 Arrowrock Rd.

Boise, ID 83716

Phone: (208) 334-2432

Massacre Rocks

Oregon Trail emigrants referred to the Massacre Rocks area as "Gate of Death" and "Devil's Gate", but modern day travelers use terms like beautiful, serene, and restful to describe the park. The park is rich in Oregon Trail, geological, and natural histories. Rich in history, pioneers used this area, specifically what is now referred to as ' Register Rock' as a rest stop for years. Today we invite horse owners to water and rest their animals in the corral at Register Rock. Many emigrant names are inscribed on the large rock, which is now protected by a weather shelter. A scenic picnic area surrounds the rock, creating a desert oasis for the modern traveler. The site also includes a horse rest area for highway travelers. Oregon Trail remnants are most easily seen from highway rest areas in either end of the park. For additional information on the Oregon Trail visit the Three Island Crossing State Park page and the Oregon/California Trail Center website.

Address: 3592 N. Park Ln. American Falls, ID 83211 Phone: (208) 548-2672

McCroskey

This 5300-acre ridgeline park is dedicated to pioneer women. McCroskey State Park's highlight is an 18-mile skyline drive through the park on unimproved roads provides spectacular views of the rolling Palouse country and access to 32 miles of multi-purpose trails. Facilities include a group day use shelter, primitive camping areas and picnic areas along the road. The road is not recommended for large RVs and may be too rough for your family car. Address: 1291 Chatcolet Rd.

Plummer, ID 83851

Phone: (208) 686-1308

Ponderosa

Ponderosa State Park covers most of a 1,000-acre peninsula that juts into beautiful Payette Lake near McCall. The scenic overlook at Osprey Point offers a spectacular view of the lake. The park offers hiking and biking trails, guided walks with park naturalists and evening campfire programs. The North Beach Unit has a beach and picnic area. The topography ranges from arid sagebrush flats to dense forests. Wildlife that can be viewed at the park include Canada geese, osprey, bald eagles, wood ducks, mallards, songbirds, deer, moose, beaver, muskrats and even bear. Winter activities include Nordic skiing and snowshoeing on groomed trails.

Location: McCall, ID, Southwestern Idaho, 2 miles NE of McCall city center Address: 1920 N. Davis Ave.

McCall, ID 83638 (PO Box 89)

Phone: (208) 634-2164

Priest Lake

Priest Lake State Park lies just 30 miles from the Canadian Border, nestled deep below the crest of the Selkirk Mountains. Surrounded by the natural beauty of Northern Idaho and mile-high mountains, Priest Lake State Park sits along the eastern shores of Priest Lake, a 19-mile long, over 300 foot deep lake. Visitors to the park will enjoy the dense forests of cedar, fir and tamarack and will be able to observe the park's year round inhabitants such as the whitetail deer, black bear, moose and bald eagles. Noted for its extremely clear water, fed by streams cascading from the high Selkirk peaks, the main body of Priest Lake extends north south for 19 miles. A two-mile thoroughfare connects the main lake to the remote Upper Priest Lake that is accessible only by foot, mountain bike, or boat.

Address: 314 Indian Creek Park Rd. Coolin, ID 83821 Phone: (208) 443-2200

Round Lake

Round Lake State Park is situated in 142 acres of forest surrounding a 58-acre lake at an elevation of 2,122 feet. The lake is the product of glacial activity dating back to the Pleistocene Epoch. Flocks of Canada geese pass over towering pine, hemlock and larch as osprey plunge to the lake for trout or perch. Robins and raven inspect the campgrounds while a lake breeze carries campfire smoke up through the canopy of ponderosa, western red cedar and paper birch. Close to shore, turtles and frogs, beaver and muskrat dart about for food amid the reeds and grasses, red alder, skunk cabbage and water lilies. Along one of three trails, hikers find beaver lodges, dams and ponds and, often, glimpse a resident moose. With an afternoon breeze stirring the lake's waters, trout jump after insects as grebe dive under ripples and water ouzel dance on logs. Echoing across the lake is a strange chorus of bullfrog and duck calls, red-winged blackbird screeches, odd splashes and plops, and the sound of children playing on the beach.

Address: 1880 Dufort Road Sagle, ID 83860

Phone: (208) 263-3489

Thousand Springs State Park Thousand Springs State Park, with its five beautiful units and multiple areas, is a testament to why the area is called the Magic Valley. Visitors can view wagon ruts and bridge abutments at Kelton Trail, explore the magnificent Malad Gorge, access the riding arena at Billingsley Creek, get writing inspiration at Vardis Recreation

Fisher, step back in time and tour historic structures at Ritter Island and Bonnieview, take in the scenery at Earl M. Hardy Box Canyon Springs Nature Preserve, view Niagara Springs, fish at Crystal Lake. Day use opportunities abound within the units of Thousand Springs State Park. Address: 1074 E. 2350 S. Hagerman, ID 83332 (PO Box 149) Phone: (208) 837-4505

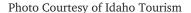
Three Island Crossing

Three Island Crossing State Park is located on the Snake River at Glenns Ferry. It is home to The Oregon Trail History and Education Center where visitors can learn about pioneer emigrants and Native American history. Oregon Trail pioneers knew this spot well. It was one of the most famous river crossings on the historic trail. Pioneer travelers used the three-island crossing until 1869, when Gus Glenn constructed a ferry about two miles upstream. The Glenns Ferry community sponsors "Three Island Days"a crossing commemoration the second Saturday of each August. Events often include living history presentations and historic skills fair.

This years event details may be found at www.threeislanddays.org. Address: 1083 S. Three Island Park Drive Glenns Ferry, ID 83623 (PO Box 609) Phone: (208) 366-2394

Winchester Lake State Park Winchester Lake State Park surrounds a 104-acre lake, nestled in a forested area at the foot of the Craig Mountains, just off US 95 adjoining the town of Winchester. Winters at the park are long and cold with ample snowfall. Four Yurts are available for rental all year. Summers are short with warm days and cool, refreshing evenings. Ponderosa pine and Douglas fir are the predominant vegetation. Fishing for perch, tiger muskie, bass and blue gill are popular. Wildlife often seen in the park includes white-tailed deer, Canada geese, muskrats, Steller's jay, racoons, osprey, bald eagles, and Columbian ground squirrels. The Wolf Education and Research Center is located one mile from the entrance to the park. Address: 1786 Forest Rd. Winchester ID 83555 Phone: (208) 924-7563

Silver Mountain Resort





Alpine Ski Areas

Bald Mountain Ski Resort

Managed by the Clearwater Ski Club, a local volunteer group, this small resort in North Central Idaho has been open since 1959 for skiing and snowboarding in the Orofino area. Location: 2738 Bald Mountain Road

Pierce, ID 83546 Contact info: Clearwater Ski Club PO Box 49 Pierce, ID 83546 (208) 464-2311 at the Hill; (208) 435-4272 in Town; www.skibaldmountain.com

Bogus Basin Ski Resort

Bogus Basin Mountain Recreation Area has been the Treasure Valley's winter playground for 66 years. Located 16 miles north of Boise, Mother Nature blankets the slopes of Bogus Basin Mountain Recreation Area with 150"-200" of natural snow. The result is 2.600 acres of ski-able, snowboardable terrain plus more night skiing terrain (165 groomed acres) than any other ski area in the northwestern U.S. This familyfriendly recreation area boasts 8 chairlifts covering 3 mountains, 54 groomed runs as well as ungroomed glades, 3 terrain parks, day lodges with food & beverage service, equipment rental shop, a retail store, ski & board school and child care. Nordic skiers enjoy 37km of groomed trails with 5km lighted at night as well as a beautiful lodge featuring limited food service, lessons, a rental shop, waxing bench and fireplace. Snowshoe trail passes and rentals are also available from the Nordic Center. The Pepsi GoldRush tubing hill is open weekends and holidays. 2-hour ticket includes tube rental. The 800-foot plunge offers thrills, and the ride back uphill is relaxing. Advanced tickets strongly recommended - the 2-hour sessions sell out quickly.

Location: Southwestern Idaho, 16 miles north of Boise

Contact Info: 2600 N. Bogus Basin Road Boise, ID 83702

Phone: (800) 367-4397;

www.bogusbasin.org

Brundage Mountain Ski Resort

Located eight miles north of McCall, ID, and just two hours north of Boise, Brundage Mountain Resort features 1500 acres of wide, elegantly-groomed runs, abundant powder glades, and is well known for having the Best Snow in IdahoTM. Nestled in the scenic mountains of central Idaho, Brundage Mountain Resort offers the perfect combination of unparalleled conditions and the lack of crowds. Be sure to take advantage of our comfortable day lodge which houses a restaurant, retail, and rental shop. Enjoy outstanding views from our new food and beverage outlet at the top of the Bear Chair, called the Bear's Den. A spacious Kid's Center hosts day-care for children as young as eight weeks old. Our popular ski programs for children go through age 10 with plenty of options for adults and older kids. We offer 325 inches of the Best Snow in IdahoTM, long wide runs, and easy access from McCall. The fact that there is rarely a crowded day at Brundage will help make your winter mountain experience even more enjoyable. Guided backcountry skiing by snowcat is offered on over 19,000 acres. Location: Southwestern Idaho,

8 miles N. of McCall Contact info: 3890 Goose Lake Road

McCall, ID 83638 Phone: (800) 888-7544;

www.brundage.com

Cottonwood Butte Ski Resort The Cottonwood Butte Ski Area is located in the heart of the Camas Prairie near the town of Cottonwood, Idaho where the pleasurable atmosphere on the slopes, courteous management and friendly hospitality is not the exception but the rule. We offer four major groomed runs and several powder filled trails among the trees that are served by a 3,000 foot long t-bar. Our 845 foot vertical drop challenges the intermediate, advanced and expert skiers and snowboarders. Our bunny slope offers a gentle 30 foot vertical drop served by a rope tow for the beginner or less confident soul. We offer ski and snowboard rentals, a repair shop, a lunch counter and ski lessons. Night skiing on Fridays is offered during the month of January. So take a little drive and escape to the Cottonwood Butte!

Location: North Central Idaho, 19 miles north of Grangeville Contact info: Box 135 Ferdinand, ID 83526 Phone: (208) 962-3624; www.cottonwoodbutte.org

Grand Targhee Ski Resort

Grand Targhee Resort is nestled on the west side of Wyoming's majestic Teton Mountains and receives 500 inches of snow annually. Famous for spectacular snow and magnificent scenery, Grand Targhee offers skiers two mountains totaling 2400 acres! Four chairlifts on Fred's Mountain gives access to 1500 acres and 2200 vertical feet. A high-speed quad on Peaked Mountain accesses open bowls, groomed runs and tree skiing with an additional 602 acres reserved for snowcat skiing. Tubing, snowshoeing, sleigh ride dinners, and spa services make for a complete winter vacation. Lodging is available slopeside, as well as off-site in Alta and in Driggs. Location: Alta Wyoming via Driggs Idaho Contact Info: 3300 Ski Hill Road Driggs, ID 83414 Phone: (800) 827-4433; www.grandtarghee.com

Kelly Canyon Ski Resort

This eastern Idaho resort founded in 1957 features intermediate terrain, a ski school, equipment rentals and four lifts serving 640 skiable acres. It provides the only night skiing in eastern Idaho. Terrain is described as 35% beginner, 45% intermediate and 20% advanced. Events are held on the mountain throughout the year.

Location: Eastern Idaho, 25 mi. NE of Idaho Falls

Contact Info: 5488 E. Kelly Canyon Road Ririe, ID 83443

Phone: (208) 538-6251; www.skikelly.com

Little Ski Hill

McCall's Little Ski Hill is one of the oldest ski areas developed in Idaho, preceded

only by Sun Valley and Lookout Pass. The Payette Lakes Ski Club has maintained a non-profit organization status for the Little Ski Hill since 1937, when it was used for jumping. Night skiing is available on the weekends with Friday family nights and Saturday telemark nights. It is run by volunteers whose goal is the development of skiing and snowboarding as lifetime sports for all ages. This communitysupported ski area offers something for everyone, with Nordic Skiing at Bear Basin and 405 vertical feet of alpine terrain at the Little Ski Hill!

Location: Southwestern Idaho, 3 miles NW of McCall Contact Info: Box 442 McCall, ID 83638 Phone: (208) 634-5691; www.littleskihill.org

Lookout Pass Ski Area

Lookout Pass, Idaho's original ski area, opened in 1935. The ski area has tripled in size since 2003 with the addition of 2 new chair lifts. A new lodge addition. food court, and the new "Loft" Pub & Grub where added in the past couple of years. The region's Favorite Family Ski Area has easy access and great snow - averaging 400 inches per year means there's always great powder skiing with some of the best tree skiing glades in the west. A new front side terrain park, "Exit 0", with rails, banks, mounds and launches has also been added. A world-class terrain park featuring nine notorious 20-foot hits along with a 1,100-foot long, non-conforming halfpipe, and acres of expert tree skiing await your enjoyment. Lookout's famous FREE SKI SCHOOL for kids starts early January and runs through mid-March. Visit the website for the Events Calendar including our annual Winter Carnival and The Pacific Northwest Wife Carrying Contest. Location: Northern Idaho, 12 miles E. of Wallace on I-90 Contact info: Box 108 Wallace, ID 83873

Phone: (888) 512-0764;

www.skilookout.com

Lost Trail Powder Mountain

Located north of Salmon on Hwy. 93 at the Montana border, Lost Trail Ski Area has excellent runs for all levels. This ski area is well known for its consistent good base and light snow. Cafeteria, rentals and ski lessons are available at the day lodge and overnight lodging is available in Salmon, Idaho.

Location: Idaho-Montana border, north of Salmon Contact Info: PO Box 311 Conner, MT 59827 Phone: (406) 821-3211; www.losttrail.com

Magic Mountain Ski and Summer Resort

This small ski area near the Twin Falls area features great snow, a four-lane tubing hill with a lift, a 700 ft. vertical drop, a day lodge with a cafeteria, equipment rental and a lounge. Lodging is available in Twin Falls. The lodge is available for wedding receptions, reunions and other events. Location: South Central Idaho, 28 miles south of Hansen on Rock Creek Road Contact Info: PO Box 1241 Twin Falls, ID 83301 Phone: (208) 734-5979; (800) 824-5645; www.magicmountainresort.com

Pebble Creek Ski Resort

Pebble Creek is a vertical playground that attracts skiers of all abilities. Located 20 minutes south of Pocatello in the Caribou Targhee National Forest, Pebble Creek boasts 2200 vertical feet, 1100 skiable acres, 54 runs, virtually non-existent lift lines and terrain for all levels from beginners to those demanding an honest challenge. Terrain is considered 12% beginner, 35% intermediate and 53% advanced.

Location: Southeastern Idaho, SE of Pocatello

Contact Info: Box 370, Inkom, ID 83245 Phone: (208) 775-4452; (877) 524-7669; www.pebblecreekskiarea.com Email: info@ pebblecreekskiarea.com

Pomerelle Ski Resort

Pomerelle Resort welcomes guests with great snow, affordable rates, smiles and service. Located just 25 miles off I-84 (Declo/Albion exit #216) then via Idaho 77, Pomerelle is a relaxed, fun-filled, personalized day resort nestled in the Sawtooth National Forest. With an annual snowfall of 500", it is usually one of the first Idaho ski resorts to open and you will enjoy virtually no lift lines during the season. Pomerelle offers 24 daily groomed ski runs plus gladed tree skiing and caters to familyoriented ski/boarding enjoyment. The Ski School specializes in teaching toddlers and family members of all abilities and is a PSIA member school. Kids 6 and under ski free with a paying parent. Day Lodge offers Cafeteria, Rental Shop for both alpine/snowboard equipment, Accessory Shop and Ski Patrol. Terrain park features and competitive events are scheduled throughout the winter season. USFS cross country nongroomed/nonpatrolled trails/ loops are located adjacent to the resort; complimentary usage.

Location: South Central Idaho, near Burley, 25 miles off I-84, exit 216, Hwy 77

Contact info: PO Box 158 Albion, ID 83311 Phone: (208) 673-5599; www.pomerelle.com

Schweitzer Mountain Resort

With a dazzling view of Lake Pend Oreille, Schweitzer Mountain Resort lies high in the Selkirk Range of the Northwest Rocky Mountains, where abundant snowfall buries the slopes in more than 300 inches annually. With 2,900 skiable acres, Schweitzer is larger than Sun Valley, Alta, Crested Butte and Snowbird. Facilities include a day lodge, outdoor apparel and gift shops, a general store, restaurants, pubs, cafes, several full bars and a chapel. A ski school, day care, special children's programs and rental services are available. Snowboarding, cross-country ski trails, cat skiing, snowmobiling and tubing are also available. On-mountain lodging includes the European-style Selkirk Lodge, the luxurious White Pine Lodge and numerous condo units - affordable studios to superior quality six-bedroom jacuzzi units Location: Northern Idaho, 11 miles north of Sandpoint Contact info: 10,000 Schweitzer Mountain Road Sandpoint, ID 83864 Phone: (208) 263-9555; (877) 487-4643; www.schweitzer.com

Silver Mountain Ski, Golf and Waterpark Resort

Silver Mountain Resort in Kellogg, Idaho receives over 300" of famously light snow and offers a big-mountain experience on 2,200 vertical feet of exciting terrain. The ski area spans two mountains - Kellogg Peak and Wardner Peak - three bowls, 73 named runs plus extensive off-piste, terrain park, and is home to some of the best tree skiing in the country. Our high speed gondola whisks visitors from Gondola Village which is located just 1/4 mile off I-90. The Village consists the Morning Star Lodge, Silver Rapids Indoor Waterpark, shops, restaurants and a day spa. Silver Rapids is Idaho's largest indoor waterpark and offers a FlowRider(tm) continuous surf wave, warm pools, hot tubs, a lazy river, slides, kid's play area and much more. The Galena Ridge Golf Course offers an exceptional golf experience. Whether vou're a weekend enthusiast, a seasoned pro, or a first timer, the stunning beauty will elevate your game. Bike Country USA! Silver Mountain has epic downhill mountain biking offering an extensive network of trails. Gondola Village serves as a trailhead to the Trail of the Coeur d'Alenes and just up the road from Silver is the "must ride" Route of the Hiawatha. Location: North Idaho, 30 miles east of Coeur d'Alene on I-90

Contact info: 610 Bunker Avenue Kellogg, ID 83737 Phone: (208) 783-1111; (866) 344-2675; www.silvermt.com

Snowhaven Ski Resort

Snowhaven is a small ski resort near Grangeville with 7 runs served by a T-bar and rope tow. Ski and snowboard terrain includes 40 acres with a vertical drop of 440 ft. It offers a day lodge with a snack bar and sun deck, a ski shop and a ski school. New at Snowhaven: Snow tubing, with two runs 780 ft. long with a vertical drop of 150 ft.

Location: North Central Idaho, SE of Lewiston

Contact info: 225 W North Grangeville, ID 83530

Phone: (208) 983-3866;

grangeville.us/snowhaven-ski-and-tubing-hill

Soldier Mountain Ski Resort

When you ski Soldier Mountain, you go back to simpler, less-crowded times. Backcountry skiing or catskiing is incredible. The mountain offers great low prices and awesome snow with 36+ runs and an enhanced snowboard terrain park. Soldier Mountain is one of Idaho's hidden gems, an easy-going resort located in the picturesque Sawtooth National Forest, halfway between Boise and Sun Valley. Location: Central Idaho, 10 miles north of Fairfield

Contact info: PO Box 510 Fairfield, ID 83327 Phone: (208) 764-2526; www.soldiermountain.com

Sun Valley Ski Resort

It's easy to imagine the reaction of the skiers who first gazed out onto the awe-inspiring Sawtooth Range. Sun Valley is a downhill paradise with more than 3400 vertical feet and over 2000 acres of varied terrain. In fact, Sun Valley offers something special to skiers and boarders of all ages and skill levels on not just one mountain, but two-Bald Mountain and Dollar Mountain. Bald Mountain features the consistency of pitch, no lift lines and a variety of terrain and a super pipe that have earned it a reputation as one of the world's finest ski mountains. Dollar Mountain is the perfect place to get acclimated to downhill sports featuring high speed quads, a tubing hill and a new full-featured terrain park. We also boast a world-class SnowSports school. Since 1936, the Sun Valley Lodge has welcomed visitors with elegant amenities and oldworld charm. Great on-site restaurants, hot pools, apres ski entertainment and boutique shopping abound here. But what keeps guests coming back are the congenial smiles that greet you no matter where you stay. From our hotels and cozy cottages to comfy condos, you'll find lodging that

Idaho's unique terrain of mountain valleys, broad sweeps of gently rolling hills and a rugged backcountry that includes the largest wilderness in the continental U.S., offers the Nordic ski enthusiast a very special experience. Nordic ski instruction and rentals are available at most ski

The Idaho Department of Parks and Recreation operates a unique program called Park N' Ski through four separate trail systems and four state park ski areas. Many trails are groomed on a regular basis and provide amenities such as restrooms, warming shelters and backcountry huts/ yurts. The program offers a season pass and a three-day temporary permit. Permits may be purchased at a variety of places throughout the state, including sports

Snowboarding, Grand Targhee Ski Resort

meets your liking in Sun Valley. Location: Central Idaho, at Ketchum Contact info: PO Box 10 Sun Valley, ID 83353 Phone: (208) 622-4111; (800) 786-8259; www.sunvalley.com

Source: Idaho Department of Commerce; wwww.visitidaho.org

Nordic Skiing

resorts throughout the state. There are also several tour operators who offer Nordic ski packages, including backcountry touring, hut to hut skiing, or groomed trails for easy touring. Numerous Forest Service and privately groomed trails from 5 to 60 kilometers are found throughout the state.

Park N' Ski Program

shops, state parks offices, U.S. Forest Service ranger stations and chambers of commerce. In addition to the Park N'Ski areas, Farragut State Park, Priest Lake State Park, Round Lake State Park and Winchester State Park have cross-country ski trails available for use. For more information, contact the Idaho Department of Parks and Recreation, PO Box 83720, Boise ID 83720-0065, (208) 334-4199.


Photo Courtesy of Idaho Tourism



Idaho has over 7,200 miles of snowmobile trails in 29 grooming programs located throughout the state. Millions of acres of open riding exist on Forest Service, Bureau of Land Management, State and private land. The Forest Service and BLM can provide information that identifies open and closed areas, closure dates and other

Snowmobiling nowmobile details that may help you plan an enjoyable ride. Many county snowmobile programs also provide trail maps of the areas that are groomed. For more on where to ride in Idaho, contact the Department of Parks and Recreation at (208) 334-4199.

> Source: Idaho Department of Parks & Recreation; parksandrecreation.idaho.gov/



Lookout Pass Ski Area

Photo Courtesy of Idaho Tourism

Bureau of Land Management

The BLM manages 11.9 million acres of public land in Idaho, most of which is concentrated in the southern part of the State. Every Idaho county contains some BLM-managed land, which accounts for 36 percent of the total Federal acreage within Idaho's borders. Idaho's public lands feature alpine forests, rolling rangeland, and spectacular canyonlands with premier desert white-water streams—the Owyhee, Bruneau, Jarbidge, and Lower Salmon.

Idaho's public lands are rich in

BOISE DISTRICT

3948 Development Avenue Boise, Idaho 83705 Information: (208) 384-3300

BRUNEAU FIELD OFFICE 3948 Development Avenue Boise, Idaho 83705 Information: (208) 384-3300

FOUR RIVERS FIELD OFFICE Snake Rivers Birds of Prey National Conservation Area 3948 Development Avenue Boise, Idaho 83705 Information: (208) 384-3300

OWYHEE FIELD OFFICE 20 First Avenue West Marsing, Idaho 83639 Information: (208) 896-5912

COEUR D'ALENE DISTRICT

3815 Schreiber Way Coeur d'Alene, Idaho 83815 Information: (208) 769-5000

COEUR D'ALENE FIELD OFFICE 3815 Schreiber Way Coeur d'Alene, Idaho 83815 Information: (208) 769-5000

COTTONWOOD FIELD OFFICE 1 Butte Drive Cottonwood, Idaho 83522 Information: (208) 962-3245

IDAHO FALLS DISTRICT 1405 Hollipark Drive Idaho Falls, Idaho 83401 Information: (208) 524-7500 environmental, historical, recreational, and economic values. These lands, with historical features that include some of the best remaining original ruts of the Oregon Trail, will attract millions of recreational visits. Many of these visits will be made by the outdoor sportsmen of Idaho, where about one of every three persons owns a fishing or hunting license. BLMmanaged lands also support the traditional commodity activities of grazing, mining, and timber production, which are vital to Idaho's rural economies.

BLM Districts and Field Offices

CHALLIS FIELD OFFICE 801 Blue Mountain Road Challis, Idaho 83226 Information: (208) 879-6200

POCATELLO FIELD OFFICE 4350 Cliffs Drive Pocatello, Idaho 83204 Information: (208) 478-6340

SALMON FIELD OFFICE 1206 South Challis Street Salmon, ID 83467 Information: (208) 756-5400

UPPER SNAKE FIELD OFFICE 1405 Hollipark Drive Idaho Falls, Idaho 83401 Information: (208) 524-7500

TWIN FALLS DISTRICT

2536 Kimberly Road Twin Falls, Idaho 83301 Information: (208) 736-2350

BURLEY FIELD OFFICE 15 East 200 South Burley, Idaho 83318 Information: (208) 677-6600

JARBIDGE FIELD OFFICE 2536 Kimberly Road Twin Falls, Idaho 83301 Information: (208) 736-2350

SHOSHONE FIELD OFFICE Craters of the Moon National Monument 400 W F Street Shoshone, Idaho 83352 Information: (208) 732-7200

National Forests and Grasslands in Idaho

The National Forest system is responsible for administration of over 21 million acres of Idaho's forested land. This land serves a multiplicity of uses. The Forest Service must

BITTERROOT NATIONAL FOREST* 1801 N. 1st Street Hamilton, MT 59840 (406) 363-7100

BOISE NATIONAL FOREST 1249 Vinnell Way, Suite 200 Boise, ID 83709 (208) 373-4100

CARIBOU-TARGHEE NATIONAL FOREST* 1405 Hollipark Drive Idaho Falls, ID 83401 (208) 524-7500

CLEARWATER NATIONAL FOREST 12730 Highway 12 Orofino, Idaho 83544 (208) 476-4541

CURLEW NATIONAL GRASSLANDS 1405 Hollipark Drive Idaho Falls, ID 83401 (208) 524-7500

IDAHO PANHANDLE NATIONAL FORESTS - COEUR D'ALENE, KANIKSU, and ST. JOE NATIONAL FORESTS* 3815 Schreiber Way Coeur d'Alene, ID 83815 (208) 765-7223 juggle several competing uses including mining, recreation, logging, camping, wilderness, watershed protection, and scientific research, to name a few.

NEZ PERCE NATIONAL FOREST 104 Airport Road Grangeville, Idaho 83530 (208) 983-1950

PAYETTE NATIONAL FOREST 800 West Lakeside Ave. McCall, Idaho 83638 (208) 634-0700

SALMON - CHALLIS NATIONAL FORESTS 1206 S. Challis Street Salmon, Idaho 83467 (208) 756-5100

SAWTOOTH NATIONAL FOREST* 2647 Kimberly Road East Twin Falls, Idaho 83301 (208) 737-3200

WALLOWA-WHITMAN NATIONAL FOREST* PO Box 907, 1550 Dewey Avenue Baker City, Oregon 97814 (541) 523-6391

UINTA-WASATCH-CACHE NATIONAL FOREST* 3285 East 3300 South Salt Lake City, UT 84109 (801) 466-6411

* Unit is in two or more states Source: US Forest Service, www.fs.fed.us

Major Land Areas, Sites and Rivers Designated by the U.S. Government

National Parks and Monuments

The first National Park (Yellowstone) was designated in 1872. The National Park Service was created in 1916 to advance a new concept of land use to conserve the scenery, natural, historic, and wildlife in perpetuity for the benefit and enjoyment of the people. The U.S. Congress establishes these Parks and Sites.

National Conservation Areas

National Conservation Areas (NCAs)

are designated by Congress to conserve, protect, enhance, and manage public land areas for the benefit and enjoyment of present and future generations. NCAs feature exceptional natural, recreational, cultural, wildlife, aquatic, archeological, paleontological, historical, educational or scientific resources.

National Recreation Areas

Congress in 1962 passed the National Recreation Area Act to help preserve and

expand outdoor recreation opportunities throughout the nation.

Wilderness Areas

In 1964, Congress passed the Wilderness Act to set aside certain lands from development and to preserve their natural character. The Wilderness Act defines wilderness as an area of undeveloped Federal land, usually 5,000 acres or more, in a substantially natural condition. It is without permanent improvements or human habitation, and has outstanding opportunities for solitude or a primitive and unconfined type of recreation. Such an area may contain ecological, geological, or other features or scientific, educational, scenic, or historical values.

Wild and Scenic Rivers

In 1968, Congress authorized the Wild and Scenic Rivers System Act which permits State Legislatures and the U.S. Congress to designate certain rivers as wild and scenic to preserve outstandingly remarkable scenic, recreational, geologic, fish and wildlife, historic, cultural, or other similar values in a natural and free-flowing condition for the benefit and enjoyment of present and future generations.

National Natural Areas & Landmarks

In 1972 Congress directed the Secretary of Interior to investigate and inventory areas which could be designated National Natural Landmarks and for possible inclusion into the National Parks System.

National Parks, Monuments and Reserves

City of Rocks National Reserve Established: 1988. "We encamped at the city of the rocks, a noted place from the granite rocks rising abruptly out of the ground," wrote James Wilkins in 1849. "They are in a romantic valley clustered together, which gives them the appearance of a city." Wilkins was among the first wagon travelers to fix the name City of Rocks to what looked like "a dismantled, rock-built city of the Stone Age." California Trail pioneers were leaving civilization as they knew it in the East for new lives in the West. Some wrote their names in axle grease on rock faces, and their signatures can be seen today. No doubt thirsty on this northern edge of the Great Basin Desert, one emigrant saw the distant rocks in August like "water thrown up into the air from numerous artificial hydrants." Beginning in 1843, City of Rocks was a landmark for emigrants on the California Trail and Salt Lake Alternate Trail and later on freight routes and the Kelton, Utah to Boise Idaho stage route. Contact Info: PO Box 169 Almo, ID 83312 Phone: (208) 824-5901

Craters of the Moon National Monument and Preserve

Established: 1924. A sea of lava flows with scattered islands of cinder cones and sagebrush describes this "weird and scenic landscape" known as Craters of the Moon.

Craters of the Moon National Monument and Preserve contains three major lava fields covering almost half a million acres. These remarkably well preserved volcanic features resulted from geologic events that appear to have happened yesterday and will likely continue tomorrow. 18 miles W of Arco on Hwy 20.

Contact Info: PO Box 29 Arco, ID 83213 Phone: (208) 527-1335

Hagerman Fossil Bed National Monument

Established: 1988. Hagerman Fossil Beds contains the largest concentration of Hagerman Horse fossils in North America. The Monument is internationally significant because it protects the world's richest known fossil deposits from a time period called the late Pliocene epoch, 3.5 million years ago. These plants and animals represent the last glimpse of time that existed before the Ice Age, and the earliest appearances of modern flora and fauna. Contact Info: PO Box 570 Hagerman, ID 83332 Phone: (208) 933-4100

Nez Perce National Historical Park - Spalding Visitor Center Established: 1965. For thousands of years the valleys, prairies, mountains, and plateaus of the inland northwest have



Biking Hells Canyon Byway

been home to the Nimiipuu or Nez Perce people. Explore these places. Learn their stories. Treat them with care. The 38 sites of Nez Perce National Historical Park are scattered across the states of Idaho, Oregon, Washington and Montana and have been designated to commemorate the stories and history of the Nimiipuu and their interaction with explorers, fur traders, missionaries, soldiers, settlers, gold miners, and farmers who moved through or into the area.

Contact Info: 39063 US Hwy 95 Spalding, ID 83540 Phone: (208) 843-7001

Yellowstone National Park

Established: 1872. Idaho can also boast of having a portion of the nation's oldest and most famous national park. A thin strip totaling 31,488 acres (of the park's 2 million plus acres) make up part of its western border. Long before any recorded human history in Yellowstone, a massive volcanic eruption spewed an immense volume of ash that covered all of the western U.S., much of the Midwest, northern Mexico and some areas of the Photo Courtesy of Idaho Tourism

eastern Pacific. The eruption dwarfed that of Mt. St. Helens in 1980 and left a caldera 30 miles wide by 45 miles long. That climactic event occurred about 640,000 years ago, and was one of many processes that shaped Yellowstone National Park—a region once rumored to be "the place where hell bubbles up." Geothermal wonders, such as Old Faithful, are evidence of one of the world's largest active volcanoes. These spectacular features bemused and befuddled the park's earliest visitors, and helped lead to the creation of the world's first national park.

Contact Info: PO Box 168, Yellowstone National Park, WY 82190 Phone: (307) 344-7381

Hells Canyon National Recreation Area

Established:1975. Hells Canyon, North America's deepest river gorge, encompasses a vast and remote region with dramatic changes in elevation, terrain, climate and vegetation. Carved by the great Snake River, Hells Canyon plunges more than a mile below Oregon's west rim, and 8,000 feet below snowcapped He Devil Peak of Idaho's Seven Devils Mountains. There are no roads across Hells Canyon's 10-mile wide expanse, and only three roads that lead to the Snake River between Hells Canyon Dam and the Oregon-Washington boundary.

Contact Info: 1550 Dewey Ave (PO Box 907) Baker City, OR 97814 Phone: (541) 523-6391

Sawtooth National Recreation Area

Established: 1972. The SNRA, a part of

The National Wild and Scenic Rivers System was created in 1968 by Congress. Designation as a wild and scenic river is not designation as a national park. The Wild and Scenic Rivers Act does not generally lock up a river like a wilderness designation, the goal is to preserve the character of a river. Uses compatible with the management goals of a particular river are allowed; change is expected to happen. Development not damaging to the outstanding resources of a designated river, or curtailing its free flow, are usually allowed. The term "living landscape" has been frequently applied to wild and scenic rivers. Of course, each river designation is different, and each management plan is unique.

Battle Creek

Designated Reach: March 30, 2009. Battle Creek from its confluence with the Owyhee River to the upstream boundary of the Owyhee River Wilderness.

Classification/Mileage: Wild — 23.4 miles; Total — 23.4 miles.

Battle Creek flows through a narrow, extremely meandering 200 foot deep canyon. The canyon consists of nearly continuous vertical walls of rhyolite which are about 1/8 mile apart. Over the next 20 miles the canyon widens to no more than 3/8 miles across and deepens to as much as 500 feet. Tucked between the cliffs and stream channel is a lush riparian area of willow, chokecherry, dogwood, alder, rose, the Sawtooth National Forest, is one of the most breathtakingly beautiful spots in Western America. Three classic mountain ranges with 40 peaks of 10,000 feet or higher provide scenic landscapes in every direction. More than 300 high mountain lakes are within the SNRA and hundreds of sparkling streams with the clarity of crystal. Headwater creeks of the Salmon River converge in the Sawtooth Valley to form this legendary "River of No Return." Although the heartland of the SNRA is a 217,000-acre wilderness, it is only part of the total 756,000-acre SNRA.

Contact Info: 2647 Kimberly Road East, Twin Falls, ID 83301

Phone: (208) 737-3200

Wild and Scenic Rivers

currant, sedges and grasses. Battle Creek is not floatable, but provides a beautiful hike for those floating the Owyhee River.

Big Jacks Creek

Designated Reach: March 30, 2009. Big Jacks Creek from the downstream border of the Big Jacks Creek Wilderness in Section 8, Township 8 South, Range 4 East, to the point at which it enters the Northwest 1/4 of Section 26, Township 10 South, Range 2 East, Boise Meridian.

Classification/Mileage: Wild — 35.0 miles; Total — 35.0 miles.

Big Jacks Creek flows through Big Jacks Creek Wilderness. Enveloped by sheer and terraced canyon walls, this perennial stream is surrounded by riparian vegetation. Redband trout are found in the creek, and bighorn sheep inhabit the canyon. There are few trails that access this area.

Contact Info: Bureau of Land Management 3948 Development Avenue Boise Idaho 83705

Bruneau River

Designated Reach: March 30, 2009. The Bruneau River from the downstream boundary of the Bruneau-Jarbidge Wilderness to its upstream confluence with the West Fork of the Bruneau River.

Classification/Mileage: Wild — 38.7 miles; Recreational — 0.6 miles; Total — 39.3 miles.

Nearly 40 miles of the Bruneau River's 50-mile total length is designated as wild,

with a six-tenth-mile stretch at the Indian Hot Springs access point designated recreational. The Bruneau/Jarbidge River System flows north from the mountains of northern Nevada through the beautiful basalt and rhyolite canyons of the Owyhee Uplands to the Snake River in southern Idaho. The combination of sparkling water, steep multi-colored cliffs, and an interesting association of plants and animals make this desert canyon one of superior natural beauty and recreational appeal. The Bruneau River also provides challenging whitewater as it flows through this deep, wild and remote desert canyon. Contact Info: Bureau of Land Management

3948 Development Avenue Boise Idaho 83705

West Fork of the Bruneau River Designated Reach: March 30, 2009. The West Fork of the Bruneau River from its confluence with the Jarbidge River to the downstream boundary of the Bruneau Canyon Grazing Allotment in the Southeast/Northeast quadrants of Section 5, Township 13 South, Range 7 East, Boise Meridian.

Classification/Mileage: Wild — 0.4 miles; Total — 0.4 miles.

The West Fork Bruneau River joins with the Jarbidge River to form the Bruneau River about 24 miles north of the Nevada border, just upstream of Indian Hot Springs. The canyon opens up at this portion of the river through the designated 0.3 miles and then becomes narrower as the Bruneau River flows north.

Contact Info: Bureau of Land Management 3948 Development Avenue Boise, Idaho 83705

Middle Fork of the Clearwater River

Designated Reach: October 2, 1968. The Middle Fork from the town of Kooskia upstream to the town of Lowell. The Lochsa River from its confluence with the Selway River at Lowell (forming the Middle Fork) upstream to the Powell Ranger Station. The Selway River from Lowell upstream to its origin. Classification/Mileage: Wild — 54.0 miles; Recreational — 131.0 miles; Total — 185.0 miles.

The Middle Fork Clearwater includes the Lochsa and Selway Rivers, premier whitewater rivers. Part of the exploration route of Lewis and Clark follows the Lochsa River. Most of the Selway lies in Idaho's Selway-Bitterroot Wilderness. These rivers offer clear, clean water, beautiful scenery with great plant diversity, and abundant wildlife.

Contact Info: Clearwater National Forest, 12730 Highway 12 Orofino Idaho 83544

> Nez Perce National Forest Route 2, Box 475 Grangeville Idaho 83530

Bitterroot National Forest 1801 North 1st Street Hamilton, Montana 59840 www.rivers.gov/wsr-clearwater.html

Cottonwood Creek

Designated Reach: March 30, 2009. Cottonwood Creek from its confluence with Big Jacks Creek to the upstream boundary of the Big Jacks Creek Wilderness.

Classification/Mileage: Wild — 2.6 miles; Total — 2.6 miles.

Cottonwood Creek has dense riparian vegetation and tight meanders. Redband trout are found in the creek, and mule deer are common in the area. Access to the area is difficult.

Contact Info: Bureau of Land Management 3948 Development Avenue Boise, Idaho 83705

Deep Creek

Designated Reach: March 30, 2009. Deep Creek from its confluence with the Owyhee River to the upstream boundary of the Owyhee River Wilderness in Section 30, Township 12 South, Range 2 West, Boise Meridian.

Classification/Mileage: Wild — 13.1 miles; Total — 13.1 miles.

Deep Creek carves an extremely meandering, vertical walled canyon to its confluence with the Owyhee River. Deep Creek can be kayaked or canoed in the early spring when flows reach into the hundreds of cubic feet per second from snowmelt. Later in the spring, and again in the fall, Deep Creek provides outstanding hiking and backpacking opportunities.

Contact Info: Bureau of Land Management 3948 Development Avenue

Boise, Idaho 83705

Dickshooter Creek

Designated Reach: March 30, 2009. Dickshooter Creek from its confluence with Deep Creek to a point on the stream 1/4 mile due west of the east boundary of Section 16, Township 12 South, Range 2 West, Boise Meridian.

Classification/Mileage: Wild — 9.3 miles; Total — 9.3 miles.

Dickshooter Creek flows south, and the stream cuts a narrow, deep gorge through the rolling plateau landscape until it joins with Deep Creek. The waters of Dickshooter cease to flow by late-spring to early summer, leaving behind only isolated pools in the gravel streambed. This canyon provides outstanding hiking and backpacking opportunities.

Contact Info: Bureau of Land Management 3948 Development Avenue Boise, Idaho 83705

Duncan Creek

Designated Reach: March 30, 2009. Duncan Creek from its confluence with Big Jacks Creek upstream to the east boundary of Section 18, Township 10 South, Range 4 East, Boise Meridian.

Classification/Mileage: Wild — 0.9 miles; Total — 0.9 miles.

Duncan Creek has dense riparian vegetation and tight meanders. Redband trout are found in the creek, and mule deer are common in the area. Access to the area is difficult.

Contact Info: Bureau of Land Management 3948 Development Avenue Boise, Idaho 83705

Jarbidge River

Designated Reach: March 30, 2009. The Jarbidge River from its confluence with the West Fork of the Bruneau River to the upstream boundary of the Bruneau-Jarbidge Rivers Wilderness.

Classification/Mileage: Wild — 28.8 miles; Total — 28.8 miles.

The Jarbidge River joins with the West Fork Bruneau River to form the Bruneau River about 24 miles north of the Nevada border, just upstream of Indian Hot Springs. The Jarbidge River provides challenging whitewater during the spring, with stretches reaching Class V and VI difficulty. This river lies within a canyon with steep walls and statuesque rock formations. Golden eagles are commonly seen, and chukars are abundant.

Contact Info: Bureau of Land Management 3948 Development Avenue Boise, Idaho 83705

Little Jacks Creek

Designated Reach: March 30, 2009. Little Jacks Creek from the downstream boundary of the Little Jacks Creek Wilderness upstream to the mouth of OX Prong Creek.

Classification/Mileage: Wild — 12.4 miles; Total — 12.4 miles.

Surrounded by the Little Jacks Creek Wilderness, Little Jacks Creek is an attractive stream with excellent opportunities for viewing wildlife. Bighorn sheep are one of the main attractions. Little Jacks Creek lies within a multi-tiered, 1,000 foot deep canyon system. The stream has dense riparian vegetation and provides habitat for Redband trout. Spring is an opportune time to hike in this area.

Contact Info: Bureau of Land Management 3948 Development Avenue Boise, Idaho 83705

Owyhee River

Designated Reach: March 30, 2009. The Owyhee River from the Idaho-Oregon State border to the upstream boundary of the Owyhee River Wilderness.

Classification/Mileage: Wild — 67.3 miles; Total — 67.3 miles.

The Owyhee River Canyon consists of steep, rhyolite walls ranging in height from 250 feet to over 1,000 feet near the Oregon border. The west end of the river below the confluence with the South Fork Owyhee River is known as the "Grand Canyon of the Owyhee." Within this gorge can be found extensive areas of rhyolite pinnacle formations known as "hoodoos." This is the most dramatic area of hoodoo formations within the entire Owyhee River system. Floating the Owyhee is popular in the spring during higher water flows. Low water float trips are also possible in smaller craft.

Contact Info: Bureau of Land Management 3948 Development Avenue Boise, Idaho 83705

North Fork of the Owyhee River Designated Reach: March 30, 2009. The North Fork of the Owyhee River from the Idaho-Oregon State border upstream to the upstream boundary of the North Fork Owyhee River Wilderness.

Classification/Mileage: Wild — 15.1 miles; Recreational — 5.7 miles; Total — 20.8 miles.

Six miles of the North Fork Owyhee River, from the Idaho-Oregon border upstream to the Juniper Mountain road crossing, are designated as a recreational. Just over 15 miles, from the recreational river section upstream to the boundary of the North Fork Owyhee Wilderness, are designated wild. The North Fork Owyhee River consists of a steep, vertical walled canyon ranging in depth from 200 to 500 feet. As it flows toward Oregon, the canyon changes from a landscape dominated by rhyolite monoliths and pinnacle formations to one engulfed in sheer walls of blocky basalt. The river shoreline is lined with groves of mature and old-growth juniper woodlands. During high spring flows, a portion of this river is used by expert boaters as an outstanding Class V whitewater run.

Contact Info: Bureau of Land Management 3948 Development Avenue Boise, Idaho 83705

South Fork of the Owyhee River, Idaho

Designated Reach: March 30, 2009. The South Fork of the Owyhee River upstream from its confluence with the Owyhee River to the upstream boundary of the Owyhee River Wilderness at the Idaho Nevada State border.

Classification/Mileage: Wild — 30.2 miles; Recreational — 1.2 miles; Total — 31.4 miles.

Along this fork, 31.4 miles are designated wild, from the Idaho-Nevada border (the upstream boundary of the Owyhee River Wilderness) to the confluence with the main Owyhee River. A short portion of this stretch, where the river crosses private land, will be managed as a recreational river. The South Fork Owyhee River enters Idaho from the north enclosed within a 550 foot deep canyon of basalt and rhyolite. Within the canyon there are beautiful rock pinnacles and hoodoos. This stretch of river is known as an outstanding wilderness river experience because of the canyon's scenic qualities, solitude opportunities, wildlife viewing, and length of trip available.

Contact Info: Bureau of Land Management 3948 Development Avenue Boise, Idaho 83705

Red Canyon River

Designated Reach: March 30, 2009. Red Canyon from its confluence with the Owyhee River to the upstream boundary of the Owyhee River Wilderness.

Classification/Mileage: Wild — 4.6 miles; Total — 4.6 miles.

Red Canyon flows south and the stream cuts a narrow, deep gorge through the rolling plateau landscape until it joins the Owyhee River. Like the other canyons of the Owyhee River system, Red Canyon contains basalt and rhyolite walls. Riparian vegetation is well-established, and this canyon provides outstanding hiking and backpacking opportunities.

Contact Info: Bureau of Land Management 3948 Development Avenue Boise, Idaho 83705

Rapid River

Designated Reach: December 31, 1975. The segment from the headwaters of the main stem to the national forest boundary. The segment of the West Fork from the wilderness boundary downstream to the confluence with the main stem.

Classification/Mileage: Wild — 26.8 miles; Total — 26.8 miles.

The water quality of Rapid River is exceptional; the river contains three listed fish species, chinook salmon, steelhead, and bull trout, and associated critical habitat. The river's scenery is also outstanding; the steep gradient and narrow canyon focus the viewer's perspective on the fast-moving water and diverse riparian vegetation. Contact Info: Nez Perce National Forest

> Salmon River Ranger District HC 01, Box 70 White Bird Idaho 83554

Saint Joe River

Designated Reach: November 10, 1978. The segment above the confluence of the North Fork of the St. Joe River to St. Joe Lake.

Classification/Mileage: Wild — 26.6 miles; Recreational — 39.7 miles; Total — 66.3 miles.

This northern Idaho river offers outstanding scenery, good fishing, and plenty of wildlife. The river was originally named the "St. Joseph" by Father Pierre-Jean DeSmet, a Catholic priest who established a mission there.

Contact Info: Idaho Panhandle National Forest

> 3815 Schreiber Way Coeur d'Alene Idaho 83815

Salmon River

Designated Reach: July 23, 1980. The segment of the main stem from the mouth of the North Fork of the Salmon River downstream to Long Tom Bar.

Classification/Mileage: Wild — 79.0 miles; Recreational — 46.0 miles; Total — 125.0 miles.

Known as "The River of No Return," the Salmon River is the longest free flowing river (425 miles) within one state in the lower 48. It originates in the Sawtooth and Lemhi Valleys of central and eastern Idaho, and snows from the Sawtooth and Salmon River Mountains in the south, and the Clearwater and Bitterroot Mountains in the north, feed this wild river. The upper section passes through the Frank Church River of No Return Wilderness, while the lower section forms the southern boundary of the Gospel-Hump Wilderness. The Salmon flows through a vast wilderness in the second deepest gorge on the continent. Only the Snake River (Hells) Canyon is deeper. The Salmon's granite-walled canyon is one-fifth of a mile deeper than the Grand Canyon. For approximately 180 miles, the Salmon Canyon is more than one mile deep. Largely due to this incredible wilderness, Congress designated 46 miles of the river, from North Fork to Corn Creek, as a recreational river and 79 miles, from Corn Creek to Long Tom Bar, as a wild river. From North Fork to Corn Creek, the spectacular canyon of the Salmon River has exposed some of the oldest known rocks in the state of Idaho. In the vicinity of Shoup, these rocks, called gneiss, have been dated as 1.5 billion years old. From Corn Creek to Long Tom Bar, the majority of the rocks exposed in the canyon walls are part of the Idaho Batholith. These rocks are generally called quartz monzonite and are approximately 65 million years old. The canyon itself was formed 35 to 45 million years ago. This rugged canyon provides habitat for an abundant and varied wildlife resource. Big game species commonly observed along the river include bighorn sheep, elk, mule deer, white-tailed deer, mountain goats, black bear, cougar, and moose. Small mammal populations also are well represented by species such as bobcat, covote, red fox, porcupine, badger, beaver, mink, marten, river otter, muskrat, weasel, marmots and skunks. Waterfowl, shorebirds, and songbirds are particularly abundant during seasonal migrations. Chukar, partridge, blue grouse, ruffed grouse, and spruce grouse are also common residents. The main stem of the Salmon River provides habitat for a variety of fish species. These include: cutthroat trout, bull trout, rainbow trout, mountain white fish, sockeye salmon, chinook salmon (spring/summer/fall run), steelhead, smallmouth bass, squawfish, sucker and sturgeon. The river offers high quality sportfishing for resident populations of cutthroat and rainbow trout, steelhead and whitefish. Evidence suggests that man first inhabited the Salmon River country 8,000 years ago. White man came to the Salmon river in the very early 1800's following Lewis and Clark's 1805 expedition. There are several Native American and pioneer historical sites to visit along the river corridor. Many, such as the Jim Moore place, an early mining claim, are on the National Register of Historic Places.

Contact Info: Salmon-Challis National Forest

North Fork Ranger District Box 180 North Fork, Idaho 83466

Middle Fork of the Salmon River

Designated Reach: October 2, 1968. From its origin to its confluence with the Main Salmon River.

Classification/Mileage: Wild — 103.0 miles; Recreational — 1.0 mile; Total — 104.0 miles.

One of the original eight rivers in the nation designated as Wild and Scenic on October 2, 1968, the Middle Fork of the Salmon River originates 20 miles northwest of Stanley Idaho, with the merging of Bear Valley and Marsh Creeks. The designated segment extends 100 miles from Dagger Falls to the confluence of the Middle Fork and the Main Salmon. The river traverses northeast through the heart of Idaho and the Frank Church River of No Return Wilderness, flowing through a canyon that is the third deepest in North America. The Middle Fork is one of the last free flowing tributaries of the Salmon River system. Because of its remote location, man's presence in the area was somewhat limited, leaving it in the condition we see today. Only a few trails, landing strips, private ranches, and Forest Service stations are evidence of man's intrusion. While man's impact on the area has been relatively light, it has been diverse. The Native Americans who occupied the Middle Fork drainage were known as The

Sheepeaters. They gained their name from the bighorn sheep that were prevalent in the area and constituted much of their diet. White trappers, miners and settlers began coming into the area in the 1850's. No road access was ever built, and all supplies came in by horseback. Floating the river began in the 20's with a few adventurous souls who wanted to see beyond the rock wall canyon at Big Creek where the trail ended. Wildlife along the Middle Fork river is abundant due to the designation and isolation of the Frank Church River of No Return Wilderness. The river moves through a variety of climates and land types, from alpine forest to high mountain desert to sheer rock walled canyon, creating a wide variety of habitats. Deer, elk, bighorn sheep, mountain goat, bear and cougar are just a few of the animals to make the area their home. The Middle Fork drainage was one of the sites for the wolf reintroduction program. The fishery is one of the best catch and release fly fisheries in the nation. The Frank Church River of No Return Wilderness occupies part of an extensive geological formation known as the Idaho Batholith. This formation, mainly granite, has been severely eroded, exposing underlying rock formations laid down during the Precambrian, Permian, Triassic, and Cretaceous periods.

Contact Info: Salmon-Challis National Forest

> Middle Fork Ranger District Post Office Box 750 Challis, Idaho 83226

Sheep Creek

Designated Reach: March 30, 2009. Sheep Creek from its confluence with the Bruneau River to the upstream boundary of the Bruneau-Jarbidge Rivers Wilderness. **Classification/Mileage:** Wild — 25.6 miles; Total — 25.6 miles.

Sheep Creek flows through an extremely narrow, winding canyon with sheer vertical walls. High water flows are in the spring and provide challenging whitewater for the most experienced boaters. Access to Sheep Creek is difficult because of its remoteness and primitive roads.

Contact Info: Bureau of Land Management 3948 Development Avenue Boise, Idaho 83705

Snake River

Designated Reach: December 1, 1975. The segment from Hells Canyon Dam downstream to an eastward extension of the north boundary of section 1, T5N, R47E, Willamette meridian.

Classification/Mileage: Wild — 32.5 miles; Scenic — 34.4 miles; Total — 66.9 miles.

The Snake River likely got its name from the first white explorers who misinterpreted the sign made by the Shoshone people-who identified themselves in sign language by moving the hand in a swimming motionwhich appeared to these explorers to be a "snake"; it actually signified that they lived near the river with many fish. In the 1950's the name "Hells Canyon" was borrowed from Hells Canvon Creek, which enters the river near what is now Hells Canyon Dam. In the old days, Hells Canyon was known as Snake River Canyon or Box Canyon, though a few locals called it the "Grand Canyon of the Snake." The Hells Canyon area was once home to Shoshone and Nez Perce tribes. According to the Nez Perce tribe, Coyote dug the Snake River Canyon in a day to protect the people on the west side of the river from the Seven Devils, a band of evil spirits living in the mountain range to the east. In the late nineteenth century, the military drove the Native Americans out and settlers began ranching and mining in the canyon. Today, boaters can explore archaeological sites and old homesteads, all part of the canyon's rich, colorful history. Hells Canyon is one of the most imposing river gorges in the West. Until a million years ago, the Owyhee Mountains acted as a dam between the Snake River and its current confluence with the Columbia River, creating a vast lake in what is now southwestern Idaho. When the mountains were finally breached, the Snake roared northward, cutting a giant chasm through the volcanic rock. The resulting canyon, roughly ten miles across, is not as dramatic as the Grand Canyon. However, when the surrounding peaks are visible from the river, the sense of depth is tremendous. The adjacent ridges average 5,500' above the river. He Devil Mountain, tallest of the Seven Devils (9,393') towers almost 8,000' above the river, creating the deepest gorge in the United States. The river is as big as the landscape. Below Hells Canyon Dam, the Snake usually carries more water than the Colorado River through the Grand Canvon. Below the confluence with the Salmon River, flows average 35,000 cfs and often peak over 100,000 when the Salmon is high. Further downstream, the Clearwater and other rivers dump their flows into the Snake River, creating the Columbia River's largest tributary. (The total drainage area is approximately the size of Oregon.) Contact Info: Wallowa-Whitman National Forest

> Post Office Box 907 Baker City, Oregon 97814

Wickahoney Creek

Designated Reach: March 30, 2009. Wickahoney Creek from its confluence with Big Jacks Creek to the upstream boundary of the Big Jacks Creek Wilderness.


Classification/Mileage: Wild — 1.5 miles; Total — 1.5 miles.

Wickahoney Creek has dense riparian vegetation and tight meanders. Redband trout are found in the creek, and mule deer are common in the area. Access to the area is difficult.

Contact Info: Bureau of Land Management

> 3948 Development Avenue Boise, Idaho 83705

Source: National Wild & Scenic Rivers System www.rivers.gov/wildriverslist.html



National Conservation Areas

Morley Nelson Snake River Birds of Prey National Conservation Area

Created: 1993

Along the Snake River, 20 miles south of Boise Idaho, the NCA contains 485,000 acres. This includes 81 miles of the Snake River, 65,000 acres of critical nesting habitat, and 420,000 acres of prev habitat. A unique combination of climate, geology, soils, and vegetation has created a complete and stable ecosystem where predators and prey occur in extraordinary numbers. Canyon walls along the Snake River, ranging up to 600 feet high, provide abundant nest sites for birds of prey. Deep, wind blown soils cover expansive plateaus above the canyon. An unusual variety and high number of small mammals burrow in the fine textured soils, and find food and cover in the dense grasses and shrubs that grow on the plateau. Paiute ground squirrels are the most abundant burrowing species. Portions of the area support the densest ground squirrel populations ever recorded, they are the main prey of Prairie falcons. Blacktailed jackrabbits are an important prey species, especially for Golden eagles. Pocket gophers, kangaroo rats, and deer mice are also common prev species. The NCA contains the densest concentration of nesting birds of prey in North America, and one of the densest in the world, more than 700 pairs of raptors nest here, representing 15 species. The NCA's prairie falcon population represents a significant portion of the species population. In all, 259 wildlife species inhabit the area; 45 mammal, 165 bird, 8 amphibian, 16 reptile, and 25 fish species. The Snake River Canyon within the NCA contains some of the oldest and most remarkable Native American archaeological sites in Idaho. Over 200 sites are recorded, including numerous outstanding petroglyphs. Human occupation has been dated to 10,000 B.C. In 1979 the Black Butte-Guffey Butte Archaeological District, located entirely within the NCA, was placed on the National Register of Historic Places. Portions of the Oregon National Historic Trail traverse the length of the NCA. Certain trail remnants are among the best preserved in the nation. The 1860's discovery of gold in the nearby Owyhee Mountains brought settlement to the area. Three sites from this period are on the National Register of Historic Places, including Swan Falls Dam (1901), the first hydroelectric dam on the Snake River. Contact Info: Bureau of Land Management

> Lower Snake River District 3948 Development Avenue Boise Idaho 83705 208- 384-3300

National Natural Landmarks

The National Natural Landmarks Program recognizes and encourages the conservation of outstanding examples of our country's natural history. It is the only natural areas program of national scope that identifies and recognizes the best examples of biological and geological features in both public and private ownership. National Natural Landmarks (NNLs) are designated by the Secretary of the Interior, with the owner's concurrence. To date, fewer than 600 sites have been designated. The National Park Service administers the NNL Program, and if requested, assists NNL owners and managers with the conservation of these important sites.*NNLs are not National Parks. NNL status does not indicate public ownership, and many sites are not open for visitation.

Big Southern Butte

Butte County - 37 miles northwest of Blackfoot. Designated 1976.

Owner: Federal.

Acres: 5,756

The butte is composed of light-colored silicic volcanic rocks and stands nearly 760 meters above the low relief surface of the Eastern Snake River Plain. The site is an ecological "island" supporting vegetation such as lodgepole pine (Pinus contorta), aspen (Populus sp.), Douglas fir (Pseudotsuga menziesii), and manzanita (Arctostaphylos sp.) not common to this region. The largest area of volcanic rocks of young age in the United States.

Big Springs

Fremont County - 54 miles northeast of Rexburg. Designated 1980.

Owner: Federal.

Acres: 7

The springs emanate from rhyolite lava flows of the Madison Plateau, which comprise one of the largest rhyolite lava fields in the United States. Big Springs is the only first magnitude spring in the United States that issues forth from rhyolitic lava flows. It is the source of the South Fork of the Henry's Fork River.

Cassia Silent City of Rocks Cassia County. Designated 1974.

Owner: Federal, State and Private. Acres: 20,214

Contains monolithic landforms created by exfoliation processes on exposed massive granite plutons, and the best example of bornhardts in the country.

Crater Rings

Elmore County. Designated 1980. Owner: Federal.

Acres: 1,262

Two adjacent and symmetrical pit craters that are among the few examples of this type of crater in the continental United States. The pit craters, which are volcanic conduits in which the lava column rises and falls, were formed by explosions followed

by collapse.

Great Rift System

Blaine County and extends into Minidoka and Power Counties - 43 miles northwest of Pocatello. Designated 1968.

Owner: Federal.

Acres: 171,999

As a tensional fracture in the Earth's crust that may extend to the crust-mantle interface, the Great Rift System is unique in North America and has few counterparts in the world. It also illustrates primary vegetation succession on very young lava flows.

Hagerman Fauna Sites

Twin Falls County - West and southwest of Hagerman. Designated 1975.

Owner: Federal and State.

Acres: 4,243

Contains the world's richest deposits of Upper Pliocene Age terrestrial fossils, therefore considered to be of international significance.

Hell's Half Acre Lava Field

Bingham County and extends into Bonneville County - The center of the site is 20 miles west of Idaho Falls. Designated 1976.

Owner: Federal and State.

Acres: 42,038

A complete, young, unweathered, fully exposed pahoehoe lava flow and an outstanding example of pioneer vegetation establishing itself on a lava flow.

Hobo Cedar Grove Botanical Area

Shoshone County - 12 miles northeast of Clarkia. Designated 1980.

Owner: Federal.

Acres: 246

An outstanding example of pristine western red cedar forest. Two communities are represented: cedar/Oregon boxwood on the uplands and cedar/fern on the lowlands.

Niagara Springs

Gooding County. Designated 1980. Owner: Private Acres: 51 The least developed of the large springs discharging into the Snake River from the Snake River Plain aquifer system. It is outstandingly illustrative of the enormous volume of water transmitted through this aquifer.

North Menan Butte

Jefferson County and extends into Madison County. Designated 1980. Owner: Federal and Private. Acres: 2,865

Contains outstanding examples of glass tuff cones, which are found in only a few places in the world. Their large size and unusual composition make them particularly illustrative of an unusual aspect of basaltic volcanism.

Sheep Rock

Adams County - In Payette National Forest, 35 miles northwest of Council and two miles east of the Snake River. Designated 1976. Owner: Federal. Acres: 17

Provides the best view of the horizontally layered lavas that represent successive flows on the Columbia River Basalt Plateau, and an unobstructed view of two contrasting series of volcanic rocks separated by a major unconformity—an important geologic phenomenon.

Source: National Park Service; www.nature. nps.gov

Bruneau Dunes

Photo Courtesy of Idaho Tourism

National Historic and Recreation Trails California National Historic Trail The Continental Divide Nation Trail does not actually go throu

The California Trail carried over 250,000 gold-seekers and farmers to the gold fields and rich farmlands of California during the 1840's and 1850's, the greatest mass migration in American history. Today, more than 1,000 miles of trail ruts and traces can still be seen in the vast undeveloped lands between Casper. Wyoming and the West Coast, reminders of the sacrifices, struggles, and triumphs of early American travelers and settlers. More than 240 historic sites along the trail will eventually be available for public use and interpretation. The California Trail system (more than 5,500 miles) was developed over a period of years, and numerous cutoffs and alternate routes were tried to see which was the "best" in terms of terrain, length and sufficient water and grass for livestock. The general route began at various jumping off points along the Missouri River and stretched to various points in California, Oregon, and the Sierra Nevada. The specific route that emigrants and forty-niners used depended on their starting point in Missouri, their final destination in California. the condition of their wagons and livestock, and yearly changes in water and forage along the different routes. The trail passes through the states of Missouri, Kansas, Nebraska, Colorado, Wyoming, Idaho, Utah, Nevada, Oregon, and California.

Address: National Park Service, Salt Lake City Field Office, 324 S State St. Suite 200, Salt Lake City, UT 84111; Phone: (801) 741-1012

Continental Divide National Scenic Trail

Elevations range from 7,000 to 11,000 feet. From Summit Lake Trail in Yellowstone National Park, the trail meanders along the Idaho-Montana border for 80 miles through the Beaverhead National Forest. The Continental Divide National Scenic Trail does not actually go through Idaho, but rather runs along the border of Idaho and Montana. It runs through the rugged and beautiful Beaverhead Range, then east through the Centennial Mountains. Address: US Forest Service Intermountain Region, 324 25th St., Ogden, UT 84401 Phone: (801) 625-5605

Idaho Centennial Trail The Idaho Centennial Trail travels 1200 miles from the Canadian border to the border with Nevada. It passes through all the ecological zones of the state: old growth cedar groves, clear glacial lakes, precipitous and rugged peaks, deep forests carpeted with ferns, granite spires, rushing rivers, and sagebrush steppes. The wildlife varies with the landscape, and adventurers may encounter just about any species in Idaho. The rivers and lakes are uniformly filled with game fish; raptors and waterfowl nest along the waterways. The forests are home to big game, from bighorn sheep and mountain goats to deer, elk, and moose. The expansive sage grasslands offer habitat to antelope, pheasant, grouse, and other upland game birds. The trail includes single track trails, jeep trails, and dirt roads, so any kind of user can appreciate the best that Idaho has to offer. The trail branches in the center of the state, so those on mountain bikes, snowmobiles, ATVs or trail bikes have a non-wilderness alternative. From Murphy Hot Springs at the Nevada state line to Upper Priest Falls, near the Canadian border. Enroute it passes through the Owyhee Uplands, the Sawtooth National Forest and National Recreation Area, the Challis, Boise, Payette and Nez Perce National Forests, the Frank Church River of No Return Wilderness, the Clearwater National Forest, and the Idaho Panhandle National Forests.

Web Address: http://idahocentennialtrail. blogspot.com

Lewis and Clark National Trail

The Lewis and Clark Expedition, which occurred from 1804 to 1806, was one of the most dramatic and significant episodes in the history of the United States. It stands, incomparably, as our nation's epic in documented exploration of the American West. On the journey to the Pacific Ocean, the Lewis and Clark Expedition passed through north central Idaho. There are several historic sites and trails.

Traveller's Rest: Campsites of September 9-10, 1805, and June 30, 1806, near present-day Lolo, Montana. Campsites of September 11 and 12, 1805, along presentday Lolo Creek in Montana.

Lolo Hot Springs: A resort today.

Packer Meadows: The site where the Expedition rested on the return trip. Find it just east of the visitor center at Lolo Pass. **Glade Creek Camp:** The site where the Expedition camped on September 13, 1805, a mile from the Lolo Pass Visitor Center and a few hundred yards off Forest Service Road 5670.

Colt Killed Camp: The site where the Expedition camped on September 14, 1805. It's at the Powell Ranger Station. Here the Expedition, unable to find game on the mountain, killed a young horse for food.

Whitehouse Pond: The small pond named by Private Whitehouse and noted in his journal. From here the Expedition left the river bottom and climbed up a steep ridge to the moutains to the north. A visitor seeking the true Lewis and Clark experience can hike a five-mile trail up that ridge line.

Sites accessible from Kamiah or Weippe: Along well-maintained gravel roads near Weippe.

Salmon Trout Camp: The site where the Corps camped June 18, 1806, waiting for the snows to melt in the high country. Short of food as they had been unsuccessful at hunting, they shot at several salmon a number of times without success.

Small Prairie Camp: The site where the

Corps camped June 15, 1806, in a hard rain.

Lewis and Clark Grove: The site where Captain Clark, with five hunters, camped September 19, 1805, after coming 22 miles "...over a mountain, ...through much falling timber (which caused our road of to day to be double the derect distance on the course)...."

Pheasant Camp: The site where the main party under Captain Lewis camped September 21, 1805. Lewis wrote, "…we killed a few pheasants...."


Weippe: The site where Clark came across a few Nez Perce Indians near present-day Weippe on September 20, 1805. Today the site of the meeting is commemorated with a highway sign. The route along the ridge line followed by the Expedition is visible to the east.

Address: Lewis & Clark National Historic Trail, 601 Riverfront Dr, Omaha NE 68201; Phone: (402) 661-1804

Nee-Me-Poo (Nez Perce) National Historical Trail

In the summer of 1877, the Nez Perce were forced to move to a reservation, and a small band, some led by Chief Joseph, resisted. After repeated treaties had been broken, a small group of Nez Perce warriors lost patience and killed some particularly unfriendly settlers. Fearing retribution, the band fled through Idaho, Wyoming, and Montana, seeking refuge in Canada. They were pursued doggedly by the US Army and several volunteers, and eventually caught after fleeing over 1500 miles in three and a half months. Location: In its 1,170-mile route toward Canada, the trail runs from Wallowa Lake, Oregon to the Bear Paws Mountains in northern Montana, and passes through the states of Oregon, Idaho, Wyoming, and Montana, crossing tribal, private, county, state, and Federal lands.

Address: NPNHT Administration, 12730 Highway 12, Orofino, ID 83544 Phone: (208) 476-8334



Nee-Mee-Po National Historic Trail in North Central Idaho Photo Courtesy of Steve Lee

The Nez Perce (Nimíipuu or Nee-Me-Poo) National Historic Trail stretches from Wallowa Lake, Oregon, to the Bear Paw Battlefield near Chinook, Montana. It was added to the National Trails System by Congress in 1986.

Oregon Trail National Historic Trail

In the mid-1800s, thousands of pioneers followed the Oregon Trail 2,000 miles from Missouri to Oregon in search of a better life. However, the Oregon Trail was never just one route. The Idaho portion of the Oregon Trail crossed deserts, mountains, and dangerously turbulent or deep rivers. Some emigrants deviated from the main trail in search of water and livestock forage, while others found shortcuts and better routes to avoid difficult terrain. Two segments of the primary route, North Trail and Sinker Creek, are located in southwestern Idaho, and visitors today can still see original wagon ruts. Interpretive sites at Bonneville Point, 16 miles southeast of Boise, and at the Milner Site, 4 miles west of Burley, explain the challenges faced by courageous pioneers. Natural landmarks on the Oregon Trail include:

Smith's Fort: Trading post owned by mountain man Peg Leg Smith who supplied travelers 1848-1849.

Sheep Rock: Named for mountain sheep seen by early travelers. Now called Soda Point, it is not far from the modern town of Soda Springs. Hudspeth's Cutoff branches from the main trail here.

Soda Springs: Steamboat Spring and Beer Spring were dubbed the Soda Springs because they bubbled out of the ground. Now covered by the Soda Point Reservoir. The modern town of Soda Springs gets its name from these springs.

American Falls: These falls were mentioned in the diaries of immigrants traveling the trails.

Massacre Rocks: 25 families from Iowa were attacked here August, 1862.

Fort Hall: Founded in 1834 by Nathaniel Wyeth. Later purchased by the Hudson's Bay Company. Abandoned in 1856.

Twin Springs: A welcome end to a stretch of desert along Hudspeth's Cutoff.

City of Rocks: Formations of soft granite. **Salmon Falls:** Famous Indian fishing spot where travelers traded for fresh food. Not the same location as the modern town of Salmon.

Twin Falls: Side by side waterfalls are as good as their name.

Shoshone Falls: An impressive waterfall dropping into the Snake River Canyon. Worth a side trip by wagon or car.

Thousand Springs: A series of waterfalls coming from the wall of the Snake River Canyon.

Three Island Crossing: Three small islands in the Snake River give this river ford its name.

Hot Springs: East of the modern town of Mountain Home. Not the same hot spring as Lava Hot Springs.

Givens Hot Springs: On the southern alternate route.

Fort Boise: Established in 1834 by the Hudson's Bay Company. The trail in Idaho leads from the southeastern corner of the state, through the central part of the state along the Snake River, near Boise and into Oregon.

Address: National Park Service, Salt Lake City Office, 324 S State St Suite 200, Salt Lake City UT 84111

Phone: (801) 741-1012

Pacific Northwest Trail

The 1200 mile Pacific Northwest Trail (PNT), running from the Continental Divide to the Pacific Ocean, ranks among the most scenic trails in the world. This carefully chosen path is high for the views and long on adventure. It includes the Rocky Mountains, Selkirk Mountains, Pasayten Wilderness, North Cascades, Olympic Mountains, and Wilderness Coast. The trail crosses 3 National Parks and 7 National Forests.

Address: Pacific Northwest Trail Association, 24854 Charles Jones Memorial Circle, Unit 4, North Cascade Gateway Center, Sedro-Woolley WA 98284; Phone: 877-854-9415

Trail of the Coeur d'Alenes

The Trail of the Coeur d'Alenes is one of the most spectacular trails in the western United States. The trail nearly spans the Panhandle of Idaho as it runs along rivers, beside lakes and through Idaho's historic Silver Valley. Dispersed along the trail are 36 unique bridges and trestles that cross mountain creeks, whitewater rivers and tranquil lakes. The east end of the trail passes through a narrow mountain valley once heavily mined for silver. The valley is dotted with numerous small historic mining communities each offering their own unique features. The middle section of the trail follows the tranquil Coeur d'Alene River, passing fifteen small lakes and marshes loaded with waterfowl. The west end of the trail lies along the shoreline of scenic Coeur d'Alene Lake for six miles. It crosses a 3100-foot bridge/trestle to Heyburn State Park, the Northwest's oldest state park. The trail then follows the remote forested Plummer Creek Canyon for six miles, ending in the community of Plummer.

Address: 31732 S Mission Road, Cataldo ID 83810 (PO Box 30) Phone: (208) 682-3814

William Pogue National Recreation Trail

3400-foot elevation. Trail splits at trailhead. One branch heads east along Sheep Creek to connect with the Roaring River Trail (11 miles). The other branch goes due south, following Corral Creek and meeting Forest Road 221 (8.5 miles). Both sections are open to bikes, motorcycles, horses, and hikers. Spurs off the William Pogue trail are Lava Mountain, Lower Lava Mountain, and Devils Creek, which all branch off to the south from the Sheeps Creek section. Information at trailhead kiosk. From Boise, go 17 miles north on ID 21, then 26 miles east on Forest Road 268, around the Arrowrock Reservoir.

Address: Mountain Home Ranger District, Boise National Forest, 2180 American Legion Blvd., Mountain Home ID 83647; Phone: (208) 587-7961

Wright Creek National Recreation Trail

This trail runs 12 miles through the Elkhorn Mountain Range from Summit Campground to Reed Canyon. Follow Indian Mill Trail from Summit Campground to enjoy fantastic views from the summit of Elkhorn Peak, at 9095 feet. This trail is a scenic route open to year round recreational use. This trail can be done as a loop by returning other area trails. Hunting for mule deer in the fall. There is a stock loading ramp in the parking lot for equestrians. The Elkhorn Mountain region features high peaks, and is the largest roadless area in the Bannock Range. The steep slopes of the canyon are thickly forested with pine and fir, maple, and aspen. The trail passes through the saddle north of the summit. Area wildlife includes mule deer, and some elk, cougar, and bear. Address: Westside Ranger District, Caribou -Targhee National Forest, 195 South 300 East, Malad, ID 83252; Phone: 208-766-5900

Source: Public Lands Information Center, www.publiclands.org



National Wildlife Areas

Managed by the U.S. Fish and Wildlife Service, the National Wildlife Refuge System preserves a network of lands and waters set aside for the conservation and management of the nation's fish, wildlife, and plant resources for the benefit of present and future generations. Information can be obtained from the following sources:

Bear Lake National Wildlife Refuge

370 Webster St, Montpelier, ID 83254 (208) 847-1757

Bear Lake Refuge is located in southeast Idaho, seven miles south of Montpelier. Surrounded by mountains, it lies in Bear Lake Valley at an elevation ranging from 5.925 feet on the marsh to 6.800 feet on the rocky slopes of Merkley Mountain. The interspersion of bulrush, open water, and uplands provides ideal habitat for numerous waterfowl species. Common nesting species include the Canada goose. redhead, canvasback, mallard, gadwall, cinnamon teal, and northern shoveler. In a typical breeding season, the refuge will produce 4,500 ducks and 1,800 geese. Trumpeter swans are also beginning to nest on the refuge. The refuge provides valuable habitat for 12 species that nest in colonies in bulrush. These include the white-faced ibis, snowy egret, black-crowned nightheron, great blue heron, double-crested cormorant, California gull, Franklin's gull, Caspian tern, Forster's tern, black tern, western grebe, and eared grebe. Each species requires specific conditions for its nesting site. Sandhill cranes are frequently observed on the refuge. In late September, flocks of 200-500 cranes often feed on refuge grainfields. Bear Lake Refuge harbors one of the largest nesting colonies of white-faced ibis, a species now quite rare in the United States. Up to 5,000 adult ibis may be present in the spring. Because of its relative scarcity, management activities give the white-faced ibis special consideration. The refuge's shallow water and mudflat areas provide habitat for willets, avocets, and stilts. Elusive rails are also present along with that master of camouflage, the bittern. Refuge habitat supports a rich variety of other migratory birds such as hawks, owls, and many species of songbirds. Refuge biologists have identified 161 bird species that use the refuge. Hundreds of mule deer winter along Merkley Mountain, and one or two moose are present during most seasons in refuge willows. Smaller mammals often seen are muskrats, skunks, and cottontail rabbits. Residents less frequently seen vary from small meadow voles to beavers, coyotes, badgers, mink, and weasels.

Camas National Wildlife Refuge

2150 East 2350 North Hamer, Idaho 83425 (208) 662-5423

About half of the Camas National Wildlife Refuge in southeastern Idaho consists of lakes, ponds, and marshlands; the remainder is grass sagebrush uplands, meadows, and farm fields. Camas Creek flows through the length of the refuge. During migration, which peaks in March-April and October, up to 50,000 ducks and 3,000 geese may be present on the refuge. Tundra and trumpeter swans visit in the hundreds during migration. The refuge has become a popular swan watching destination with hundreds of tundra and trumpeter swans stopping over during migration. Several state record songbird observations have been made in refuge cottonwood groves on the refuge. Water management is a critical component of Camas Refuge operations. An extensive system of canals, dikes, wells, ponds, and water-control structures is used to manipulate water for the benefit of wildlife, with an emphasis on nesting waterfowl. Having and prescribed fire are used to manipulate vegetation in some fields, and small grain crops are grown to provide supplemental feed for geese and cranes and to keep them from damaging private croplands.

Deer Flat National Wildlife Refuge

13751 Upper Embankment Road Nampa, 83686 (208) 467-9278

Nestled in the rolling sagebrush hills of southwest Idaho, the watery oasis at Deer Flat National Wildlife Refuge provides an important breeding area for birds and mammals, as well as other wildlife. The refuge is also a significant resting and wintering area for birds migrating along the Pacific Flyway, including spectacular concentrations of mallards and Canada geese. Because of its value to birds, Deer Flat has been declared a Globally Important Bird Area by the American Bird Conservancy. Located southwest of Boise, Idaho, the refuge has two sectors, Lake Lowell and the Snake River Islands. The Lake Lowell sector encompasses 10,588 acres, including the almost 9,000-acre Lake Lowell and surrounding lands. The Snake River Islands sector contains about 800 acres on 101 islands. These islands are distributed along 113 river miles from the Canyon-Ada County Line in Idaho to Farewell Bend in Oregon. Several islands house heron rookeries and gull colonies, and provide feeding and resting spots for migratory birds. The refuge protects a wide range of wildlife habitats, from the open waters and wetland edges of Lake Lowell, to the sagebrush uplands around the lake, to the grasslands and riparian forests on the Snake River islands. Refuge staff use a variety of wildlife management techniques to create and maintain wildlife habitat. With assistance from local growers, the refuge also cooperatively farms 240 acres to provide food for wildlife. The variety of habitats makes the refuge an important breeding area for resident and migratory birds and other wildlife. The refuge is also a significant resting and wintering area for birds migrating along the Pacific Flyway, including spectacular concentrations of mallards and Canada geese. Deer Flat, founded by President Teddy Roosevelt on February 25, 1909, is one of the oldest refuges in the National Wildlife Refuge System, which now includes 540 refuges. The Refuge System celebrated its centennial in March 2003. Managed by the U.S. Fish and Wildlife Service, the System preserves a network of lands and waters set aside for the conservation and management of the nation's fish, wildlife, and plant resources for the benefit of present and future generations.

Grays Lake National Wildlife Refuge

74 Grays Lake Road Wayan, Idaho 83285 (208) 237-6615

Grays Lake Refuge is 27 miles north of Soda Springs in southeast Idaho. It lies in a high mountain valley at 6,400 feet. Grays "Lake" is actually a large, shallow marsh. It has little open water and is covered with dense vegetation, primarily bulrush and cattail. Wet meadows and grasslands surround the marsh. Winters at Grays Lake are severe and long. Snow cover lasts from November through April, and frost may occur any month of the year. Warm days and cool nights characterize summers, with high temperatures only rarely exceeding 90 degrees. Annual precipitation averages about 15 inches. Grays Lake Refuge was established in 1965 with the primary objective of protecting and restoring habitat for nesting ducks and geese. Each spring, when the snow melts in April or May, a large variety of waterfowl migrate through the refuge and some stay to nest. The refuge's common nesting species include the mallard, cinnamon teal, canvasback, lesser scaup, redhead, and Canada goose. In recent years, trumpeter swans have reestablished as an important nesting species. Grays Lake is one of the best areas in this region to observe the rare trumpeter. In a typical breeding season, the refuge may produce up to 5,000 ducks, 2,000 geese, and over 20 swans. Ducks and geese, the last birds to migrate south in the fall, remain until freeze-up, which usually occurs in November. Grays Lake hosts the largest nesting population of greater sandhill cranes in the world. Over 200 nesting pairs have been counted in some years. Sandhills begin arriving in early April. In the fall, the refuge serves as a staging area, a place where cranes gather before migrating south to New Mexico, Arizona, and Mexico for the winter. During the staging period in late September and early October, as many as 3,000 cranes have been observed in the valley at one time. Abundant wet meadows, shallow water, mudflats, and bulrush marshes provide habitat for a large variety of waterbirds. A great number use the refuge during spring, summer, and fall. Franklin's gulls nest in large colonies in bulrush habitat, along with a lesser number of white-faced ibis. Grebes, bitterns, and elusive rails are also present. Shorebirds include curlews, snipe, phalaropes, and willets. Refuge habitat supports a variety of other migratory birds, including eagles, hawks, falcons, and many species of songbirds. Non-migratory birds include ruffed and sharp-tailed grouse. Large mammals regularly seen at Grays Lake are moose, elk, and mule deer. Smaller mammals include muskrats, ground squirrels, and badgers.

Kootenai National Wildlife Refuge

287 Westside Road Bonners Ferry, Idaho 83805 (208) 267-3888

Located 20 miles from the Canadian border and 5 miles from the town of Bonners Ferry, Idaho, Kootenai National Wildlife Refuge is bordered by the rugged Selkirk Mountains to the west, the Kootenai River, Deep Creek to the east, and State lands to the south. Water is diverted from Myrtle Creek, the refuge's main water supply, and pumped from the Kootenai River and Deep Creek to maintain permanent ponds and to flood waterfowl food plots in the fall. The primary goal of the refuge is to provide resting and feeding habitat for migrating waterfowl. Spring migrants include mallards, northern pintails, American wigeon, and tundra

swans. Canada geese gather on the refuge during August and September, while mallards peak in November. Some waterfowl arrive in the spring and stay to nest on the refuge. The principal species are mallards, cinnamon and blue-winged teal, common golden-eyes, redheads, wood ducks, and Canada geese.

Minidoka National Wildlife Refuge

Route 4 Box 290 961 E Minidoka Dam Rupert, ID 83350-9414 (208) 436-3589

Minidoka National Wildlife Refuge is located on the Snake River Plain in southcentral Idaho, 12 miles northeast of Rupert. It includes about 80 miles of shoreline around lake Walcott, from Minidoka Dam upstream about 25 miles. Minidoka is one link in a chain of many Federal and State refuges in the Pacific Flyway that provide habitat for a variety of species during migration each year. Waterfowl are the most abundant migratory wildlife using the refuge. The refuge also serves as a molting area for waterfowl in summer. Of the 28 species of waterfowl that use the refuge, those most commonly seen are the Canada goose, mallard, pintail, redhead, gadwall, and wigeon. Unlike most birds, which molt wing and tail feathers one at a time, waterfowl lose their wing and tail feathers all at once and remain flightless for a month while the feathers grow back. The refuge's secluded bays free of disturbance, with lush beds of vegetation, attract 100,000 molting ducks and geese from July through September. During spring and fall migrations, over 500 tundra swans use the refuge. Open water, marshes, and mudflats provide habitat for an assortment of waterbirds. Western and Clark's grebes, American coots, and killdeer are commonly seen. Careful observers may also see common loons and shorebirds, such as willets, American avocets, and Wilson's phalaropes. Some birds depend on mutual defense and isolation to protect their nests from predators. Rather than nesting alone, they nest in dense colonies on small, isolated islands or in groves of small trees. Often, several species nest together in one colony. by acting together, they can repel most predators. Colony nesters on the refuge include western and Clark's grebes, double-crested cormorant, great blue heron, snowy egret, blackcrowned night heron, American white pelican, California gull, and occasionally great egret or cattle egret. Portions of the refuge are closed to public access during the nesting season to protect the colonies from disturbance. The variety of habitats at Minidoka supports a diversity of birds not found in most areas of Idaho. Over 230 species have been seen on the refuge. Because of the colonies and concentrations of waterfowl, American Bird Conservance has designated the refuge an Important Bird Area of Global Significance. Some non-migratory species such as sharp-tailed and sage grouse, ring-necked pheasant, gray partridge, and some songbirds are present year long. Other speies occur only during summer months. Bald eagles can be seen regularly during the fall and winter. Whether perched in a tree, foraging for fish below the dam, or sitting on the ice feeding on waterfowl, they are always a majestic sight. Look for them in large trees around the park during the winter. It takes four or five years before bald eagles get their white heads, so look carefully to distinguish young bald eagles from golden eagles. Sagebrush is a unique plant community composed of plant species superbly adapted to this region's hot, dry summers and snowy winters. Sagebrush is a critical plant species for many animals, such as sage grouse, sage sparrow, Brewer's sparrow, and sage thrasher. Without large expanses of sagebrush, these species will continue to decline. Pronghorns and mule deer rely on sagebrush for winter food and cover all year long. A wide variety of mammals occur on the refuge. Mule deer are commonly seen near the headquarters. Pronghorns can be found in small numbers

in the wide open sagebrush. Smaller mammals often seen are beaver, cottontail, jackrabbit, muskrat, porcupine, raccoon, striped skunk, mink, coyote, and several species of bats. River otters can be seen on occasion. Rare species include couger, bobcat, elk, and moose. Most of the upland areas are shallow soils underlain by fairly recent basalt lava flows, with an occasional sand dune scattered throughout. This mix of rock, sand, and shallow soil supports a diversity of small mammals, reptiles and invertebrates. The divergence point of the Oregon and California Trails was about a mile south of the refuge boundary and an alternate route of the Oregon Trail crossed the northern part of the refuge.

Oxford Slough National Wildlife Refuge

Just east of the village of Oxford, ID. (208) 237-6615

Oxford Slough Waterfowl Production Area is in Franklin and Bannock counties on the edge of Oxford in southeast Idaho. It was purchased to protect redhead [duck] nesting habitat. The area is largely hardstem bulrush marsh, interspersed with open water and surrounded by areas of playa, saltgrass flats, native wet meadow, and some cropland. The lower areas have visible alkali deposits. The marsh is fed on the north and drained at the south by Deep Creek. A smaller creek and several springs feed the marsh from the west. Attempts to drain it in the 1950s were marginally successful; the drainage ditches still exist but have mostly filled in. The native pasture is no longer grazed. Most of the meadows are haved to provide short grass feeding areas for geese and cranes. Most of the dry cropland has been converted to dense nesting cover. The irrigated cropland is used for small grains under a cooperative farm agreement; a portion of the crop is left each year for wildlife.

Source: US Fish & Wildlife Service; www. fws.gov

National Historic Landmarks

National Historic Landmarks are nationally significant historic places designated by the Secretary of the Interior because they possess exceptional value or quality in illustrating or interpreting the heritage of the United States. Today, fewer than 2,500 historic places bear this national distinction. Working with citizens throughout the nation, the National Historic Landmarks Program draws upon the expertise of National Park Service staff who work to nominate new landmarks and provide assistance to existing landmarks.

U.S. Assay Office

210 Main Street, Boise ID 83702 Designation: May 30, 1961 National Register Number: 66000305 Built by the Federal Government in 1870-71, the Boise Assay Office illustrates the importance of mining in the political, social, economic, and legal development of Idaho and the Far West. In operation from 1872 to 1933, it is one of the most significant public buildings remaining from Idaho's territorial days.

Bear River Massacre Site

Preston, Franklin County ID Designation: June 21, 1990 National Register Number: 73000685 On January 29, 1863, California Volunteers under the command of Col. Patrick Edward Conner attacked a band of Northwestern Shoshone. The bloodiest encounter between Native American and white men to take place in the West in the years between 1848 and 1891, Bear River Massacre resulted in the deaths of almost 300 Shoshone and 14 soldiers.

Camas Meadows Battle Site

Kilgore, Clark County ID Designation: April 11, 1989 National Register Number: 89001081 On August 19, 1877, the military force led by Maj. Gen. Oliver O. Howard which had been pursuing the Nez Perce since their departure from Clearwater was in a position to intercept them in their flight to Canada. Here, on August 20, a pre-dawn raid by Nez Perce warriors succeeded in capturing most of Howard's pack mules, forcing the army to halt until more mules and supplies could be secured, which resulted in a time-consuming detour. The army's delay made it possible for the Nez Perce to escape into Yellowstone Park and Montana. Their remarkable journey toward Canada continued six weeks longer as a result of this raid.

Cataldo Mission

Cataldo, Kootenai County ID Designation: July 4, 1961 National Register Number: 66000312

Built around 1850 by Jesuit missionaries and Coeur d'Alene Indians, this log and adobe church with Baroque and Greek Revival details is the oldest surviving church in the Pacific Northwest and also the oldest structure in Idaho. The mission restoration project was completed in 1975 and is now a museum administered by the Idaho Department of Parks and Recreation.

Experimental Breeder Reactor #1

Near Arco, Butte County Designation: December 21, 1965 National Register Number: 66000307 On December 20, 1951, the EBR-I produced the first usable amounts of electricity created by nuclear means; in July 1963, it was the first reactor to achieve a selfsustaining chain reaction using plutonium instead of uranium as the major component in the fuel. In addition, the EBR-I was the first reactor to demonstrate the feasibility of using liquid metal at high temperatures as a reactor coolant.

Fort Hall

Bannock County

Designation: January 20, 1961

National Register Number: 66000306 Fort Hall is the most important trading post in the Snake River Valley and is known for its important association with overland migration on the Oregon-California Trails. In the 1860s and 1870s it was a key road junction for the overland stage, mail and freight lines to the towns and camps of the mining frontier in the Pacific Northwest.

Lemhi Pass

Tendoy, Lemhi County ID Designation: October 9, 1960 National Register Number: 66000313 On August 12, 1805, when he reached the summit of this pass, Meriwether Lewis stood on the boundary of newly-acquired Louisiana, looking west to the snowcapped peaks of the Bitterroot and Salmon River Ranges, into what was then Spanish territory. Situated on a remote section of the Beaverhead Range, at an elevation of 7373' above sea level, Lemhi Pass was the point where the Lewis and Clark Expedition crossed the Continental Divide.

Lolo Trail

Lolo Hot Springs, Clearwater County ID Designation: October 9, 1960 National Register Number: 66000309 When, after reaching Lemhi Pass and crossing the Continental Divide, navigation of the Salmon River proved impossible, Lewis and Clark determined to use one of the several trails over the mountains used by the Nez Perce in their annual journeys to the buffalo plains in the east. The Lolo Trail, used by the explorers to cross the Bitterroot Mountains in September 1805, represents probably the most arduous single stretch of the entire route traveled by the expedition.

Weippe Prairie

Weippe, Clearwater County ID Designation: May 23, 1966 National Register Number: 66000311 On the morning of September 20, 1805, an advance party of the Lewis and Clark Expedition came out of the Bitterroot Mountains onto the southeastern corner of Weippe Prairie, the western terminus of the Lolo Trail and long a favored source of camas root for the Nez Perce Indians. Here, the expedition first encountered the Nez Perce, who had never before seen white men. The Nez Perce gave the explorers food as well as much-needed help and directions during the 2-1/2 week period spent in their territory.

Source: National Historic Landmarks Programs, www.cr.nps.gov

Cataldo Mission

Photo Courtesy of Idaho Tourism



Idaho Historic Sites

The Idaho State Historical Society oversees historic sites at four locations in the state which are operated in conjunction with local support groups.

Old Idaho Penitentiary

2445 Old Penitentiary Road Boise, ID 83712 (208) 334-2844

Directions: From the intersection of Broadway and Warm Springs Avenue, travel east on Warm Springs for about 1.5 miles then turn left onto Old Penitentiary Road. Idaho Territory was less than ten years old when the territorial prison was built east of Boise in 1870. The penitentiary grew from a single cellhouse into a complex of several distinctive buildings surrounded by a high sandstone wall. Convicts quarried the stone from the nearby ridges and completed all the later construction. Over its century of operation, the penitentiary received more than 13,000 convicts, of whom 215 were women. Spurred in part by conditions that sparked a general riot in 1971 and an even more severe riot in 1973, the inmate population was moved to a modern penitentiary south of Boise and the Old Idaho Penitentiary was closed on December 3, 1973. After the Penitentiary closed in 1973, the site was placed on the National Register of Historic Places.

Rock Creek Station and Stricker Homesite

Willow-lined Rock Creek has formed a welcome refuge for Native Americans, explorers, and pioneers traveling through south central Idaho for centuries. Because it is located in a high desert area where average yearly rainfall is less than 10 inches, the availability of water and plant life was a natural draw to voyagers and those in search of a permanent settlement. Beginning around 1810, explorers and mountain men followed Indian trails as they trapped in all the drainages of the Snake River in the area, including Rock Creek. By 1840, dwindling beaver populations forced fur traders to a new occupation—guiding emigrants through the area. In the 1840s, a rush of settlers followed the Oregon Trail to the Oregon country. Rock Creek was a popular camping spot along the Trail from the outset, and wagon ruts can still be seen at the site. When gold miners who rushed to southern Idaho in the early 1860s needed delivery of freight and mail, Rock Creek became a stop on what became the Kelton Wagon Road. In 1864, Ben Holladav was awarded a contract to deliver mail from Salt Lake City to Walla Walla, Washington. When his agents built Rock Creek, it became a "home station," where stage drivers and attendants lived while they were off duty and where passengers could buy a meal or a night's lodging. The original station consisted of a lava-rock building that served as a hotel and barn. In 1865 a store was built at the site. A small community grew up around the business, which also became a social center. Railroad construction boosted the prosperity of Rock Creek for a period of time when the transcontinental railroad provided a faster and less expensive means of bringing freight and mail into Utah. Those goods were then transported to their destinations in Idaho along the Kelton Wagon Road from the nearest railroad stop, at Kelton, Utah. In 1884 the Oregon Short Line Railroad was constructed on the north side of the Snake River across the river from Rock Creek - and ultimately contributed to a decline in the community's importance. While the Rock Creek Station was near a railroad, the great crack in the earth that formed the Snake River Canyon isolated the settlement and its use as a stage stop dwindled. The many large ranches that were developed in the area depended on the store, however, and the cattle industry helped to expand the community. The 1880 census reported that 44 people lived in the Rock Creek Valley. The 1900 census listed 146 people living at Rock Creek.

Rock Creek Store: James Bascom and John Corder built the store at Rock Creek

in 1865, a year after the area had been designated a "home station" on the new Overland Stage Line route. The store was also the first trading post between Boise and Fort Hall, and a stopping point on the Oregon Trail and the Kelton Wagon Road. In 1871 a post office was established in the store, and it also served as a polling place during elections. In the fall of 1876, two German emmigrants, Herman Stricker and John Botzet, bought the store and contents, a stable and contents, and a dwelling house for approximately \$5,300. Stricker became the Rock Creek postmaster in 1877 and served in that position for the next 22 years. An addition on the north end of the building housed a saloon and card room for use by settlers, cowboys, and travelers. The store was closed in 1897 and later served several times as a home for families. The small log store building remains intact at the west end of the site. Its sod roof was replaced with shingles after a wet winter in 1879-80 and is now covered by a preservation roof constructed in 1985.

Dry Cellar: Located north of the Rock Creek Store, the cellar was used for storage of food and supplies, as a jail, and reportedly for protection from Indians. A semi-subterranean structure, it was created by utilizing a natural depression in the basalt and enlarging it by removing additional rock. Poles and a dirt roof were added to complete the structure. It is entered through a door on the south side of the structure.

Wet Cellar: Also located north of the Rock Creek Store, the cellar was used to store saloon supplies. It too is a semisubterranean structure created by utilizing the natural depression in the basalt, enlarged by removing additional rock. Poles and a dirt roof were added to complete the structure. It is entered through a door on the south side.

Stage Station Site: Built by Ben Holladay to accommodate 40 horses and overnight stops by stage passengers and to serve meals on his Overland Stage Line route, the foundation of the building is still visible east of the dry and wet cellars.

China House Site: A gathering place for Chinese attracted to the area by mining, this small building was located east of the Rock Creek Store and may have been used as an opium parlor or a store that sold Chinese merchandise. Bevond mining, Chinese settlers tended gardens and sold vegetables at the site. Eventually, open hostility from other residents and restrictive emmigration laws, such as the Exclusion Act of 1882, forced the Chinese to leave the area. Positioning of China House on the site is identified by lava-rock markers outlining the approximate location of its foundation. Recent archaeological investigations by ISHS archaeologists at the China House have identified possible structural remains and Chinese domestic refuse (rice bowl fragments, a celadon teacup sherd, soy sauce and/or ginger jar fragments). Future excavations are planned to help augment the historical record by attempting to determine the full extent and intensity of the Chinese presence at Stricker Ranch during the late nineteenth century.

Stricker House: Herman Stricker, who moved to Rock Creek in 1876, filed for and was granted a water claim for 300 inches of Rock Creek water. He completed a ditch for irrigation and mining in 1884 and appropriated an additional 200 inches of Rock Creek water at that time. Stricker homesteaded additional land until his family holdings totaled 960 acres. An original six-room log cabin constructed by Stricker near the store burned down in March of 1900. Later that year, the Stricker family built a new home, which exists today on the southeast corner of the Rock Creek site. The house was constructed with walls of hand-hewn lumber hauled from Albion. In 1916 the original 11-room structure was expanded with an extension on the formal dining room, present kitchen, bath, service entrance, sun porch, and storage area. The upper floor of the house served as a hotel for travelers, cowboys, and engineers and surveyors during construction of Milner Dam and the Twin Falls Canal.

Summer House: Located south of the

Stricker Ranch House, this building served as the kitchen during 1916 construction on the original home and was used during hot weather to help keep the house cool.

Pioneer Cemetery: Located on a fiveacre piece of private land west of the Rock Creek site for which the Society has responsibility, the cemetery contains graves dating from 1874 to 1897. Fencing and markers were added to the location in 1990 and 1991, but livestock grazing in the field around the cemetery have continually damaged the protective fencing and threatened preservation of the remaining grave markers.

Franklin Historic Properties

The town of Franklin was founded in the spring of 1860 by Mormon pioneers moving north through the Cache Valley of Utah. Sixty-one families built small cabins along the Cub River (at that time called the Muddy River) and commenced farming. Settlers fanned out to establish new communities in northern Cache Valley. These early pioneers believed they were still in Utah, and not until 1872 did an official boundary survey fix the Idaho-Utah border a mile south of where Franklin was established. In a typical Utah pattern, the first settlers laid out wide streets and held a drawing to distribute town and farm lots. Town lots were large enough to accommodate a garden, barn, and outbuildings. Space was reserved for a central square - which today is the Franklin City Park, located south of the State of Idaho properties for which the Idaho State Historical Society is responsible. The Relic Hall is open to the public from Memorial Day through Labor Day and at other times by appointment. The Franklin Cooperative Mercantile Building, which primarily houses Mormon history of a local and denominational nature, is open periodically, mostly by appointment. The Hatch House is closed. The Hatch House: In 1872, Lorenzo Hill Hatch built his elegant stone house on one of Franklin's largest lots on Main Street, across from the city square. Hatch was the town's temporal and spiritual leader from 1863 to 1875. He was the second Mormon bishop and the first mayor of Franklin. He was also the first Mormon legislator in Idaho. The stone Greek Revival style of the house was popular in Utah in the 1870s and the structure was occupied by descendants of Bishop Hatch until the 1940s. It was acquired by the Historical Society in 1979. When ownership of the house was assumed by the State of Idaho, the ground floor had been completely gutted by the previous owner. Extensive modifications had been made to the ground floor, which was raised approximately seven inches, and all interior walls were removed. The house is still in that condition. The second story survives with little modification and could be restored to an 1870-80s appearance in the future. A 1910 addition, made of a hard yellow brick, housed a new kitchen and pantry, later altered to a bathroom. This section of the house has been altered by the previous owner.

Relic Hall: In 1923 the Franklin Pioneer Association bought the old Franklin Cooperative Mercantile Building, located on Main Street one block east of US Highway 91, to use as a museum. After running out of room in that facility, the Association deeded a building lot to the State of Idaho located adjacent to and west of the Mercantile Building, hoping that a new building would be constructed on the site. The legislature appropriated funds for construction of a rustic log hall, which was built in 1936-37 from timber provided by the Forest Service and labor by Civilian Conservation Corps crews. The Idaho State Historical Society has been responsible for maintaining the Relic Hall building since its construction.

Franklin Cooperative Mercantile Building: Believed to have been constructed in 1870, this building stands on the east side of the Relic Hall and is probably the best preserved early commercial building in Idaho. It is still used as an adjunct display area to the Relic Hall.

Pierce Courthouse

For many years, the town of Pierce enjoyed the distinction of being Idaho's oldest town. However, later research determined that Franklin, in southeastern Idaho, was actually settled several months earlier by Mormon pioneers. The first gold rush on the Nez Perce Indian Reservation started at the site in September of 1860 when W. F. Bassett, one of a company of prospectors, began successfully panning for gold in Oro Fino Creek at the mouth of Canal Gulch. Although prospecting on the reservation was illegal, the discovery stirred up a mining fever among residents of Walla Walla, Washington, and several expeditions ventured into the Clearwater River area. The original prospectors and many of the subsequent expeditions were led by Elias D. Pierce, an individual more interested in opening new areas to mining than in actually seeking the mineral himself. Instead, he visited the Washington territorial capital in Olympia and lobbied for permission to build a toll road to the new mining region. During his absence, other miners named the new town in his honor. Pierce himself returned briefly in

Idaho is famous for its fishing. More than 10 world-class blue-ribbon wild trout streams, including the Henrys Fork, Silver Creek and the St. Joe River, are scattered throughout the state. Idaho's rugged mountains contain more than 1,500 high mountain lakes with good trout fishing. Numerous large natural lakes and reservoirs provide a wide variety of fishing opportunities for warm and cold-water species. In contrast to some states, most Idaho fishing waters are located in the public domain, and are open to the public. Access is free.

Family Fishing Waters: In response to anglers' requests for more family-oriented fishing opportunities and simplified rules,

Idaho has some of the best and most varied hunting in the west, from the trophy species of moose, bighorn sheep and mountain goat to the more often hunted deer (mule deer and whitetails), elk and antelope. We hunt black bear and

the spring of 1861 to run a sawmill, but he soon left to search for a new mining region. On January 8, 1861, the Washington Legislature established Shoshone County and made Pierce the county seat. By that summer, thousands of gold seekers poured into the Nez Perce country, which had been set aside as a reservation in 1855, and the town became a boisterous mining town in what was then Washington Territory. At first, the county commissioners met and court proceedings were held in rented rooms. Private citizens were paid to provide room and board for prisoners. In 1862, Shoshone County built a courthouse at Pierce. The county remained a part of Washington Territory until Idaho Territory was established in 1863. By then roads, towns, farms, and dwellings were scattered across the landscape, and that year a new treaty reduced the Nez Perce reservation to less than one tenth its original size. The Pierce Courthouse served governmental needs until 1885, when the county seat was moved to Murray.

Source: Idaho Historic Sites Office 208-334-2844; history.idaho.gov/

FISHING IN IDAHO

Fish and Game has developed Family Fishing Water regulations. In these areas there are year-around seasons, a general six-fish limit for trout, bass, walleye and pike and no bag limit on other species. There are no length limits or tackle requirements.

Salmon and Steelhead: Idaho is the only inland western state with oceanrun salmon and steelhead, and when conditions are right, the hatchery part of these runs provide an exciting fishing experience. State records are 54 pounds for salmon and 30 pounds, 2 ounces for steelhead.

HUNTING IN IDAHO

mountain lions too, and a variety of upland game, turkeys and waterfowl. The state is two-thirds public land and a Fish and Game program called Access Yes! is opening up more private land every year.

			Change	%
Description	FY 2013	FY 2014	13 to 14	Change
Resident Combination	158,268	159,446	1,178	0.7%
Resident Sportsman Package	19,690	19,929	239	1.2%
Resident Season Fishing	142,618	145,170	2,552	1.8%
Resident Short-term Fishing	6,851	6,373	(478)	-7.0%
Resident Hunting	57,795	60,557	2,762	4.8%
Total Resident Licenses	385,222	391,475	6,253	1.6%
Non-resident Combination	2,119	2,261	142	6.7%
Non-resident Season Fishing	22,314	22,683	369	1.7%
Non-resident Short-term Fishing	125,955	125,908	(47)	0.0%
Non-resident Hunting*	30,850	33,736	2,886	9.4%
Total Non-resident Licenses	181,238	184,588	3,350	1.8%
Resident Tags	218,043	222,637	4,594	2.1%
Resident Tags in Sportsman Pack**	113,350	114,787	1,437	1.3%
Non-resident Tags	30,062	31,616	1,554	5.2%
Miscellaneous Permits	176,020	178,748	2,728	1.5%
Misc. Permits in Sportsman Pack**	74,368	75,288	920	1.2%
Miscellaneous Permit issued at \$0	84,234	87,270	3,036	3.6%
Controlled Hunt Applications	176,031	186,060	10,029	5.7%
Total Tags, Permits, and Misc.	872,108	896,406	24,298	2.8%
Total Licenses, Tags, & Permits	1,438,568	1,472,469	33,901	2.4%

Idaho Fish and Game License and Tag Sales

Number Sold

* Includes all hunting licenses (Big Game, Small Game, Nongame, and Shooting Preserve) ** Fees were collected in the sale of the sportsman package license sale.

- From FY 2013 to FY 2014, Fish and Game resident license sales increased by 6,253 units or 1.6%. At the same time, nonresident license sales increased by 3,350 or by 1.8%.
- Overall sales of licenses, tags and permits were up by 33,901 units or 2.4% from FY 2013 to FY 2014.

Source: Idaho Fiscal Facts 2014: A Legislator's Handbook of Facts, Figures, & Trends



Harriman State Park

Photo Courtesy of Idaho Tourism



Round Lake State Park

Photo Courtesy of Idaho Tourism

Appendix

Secretaries of State

ALABAMA (CEO)

John Merrill (R) Secretary of State P.O. Box 5616 Montgomery, AL 36103 (334) 242-7200 Fax (334) 242-4993 john.merrill@sos.alabama. gov

ALASKA (CEO)

Byron Mallott (D) Lieutenant Governor P.O. Box 110015 Juneau, AK 99811 (907) 465-3520 Fax (907) 465-5400 lt.governor@alaska.gov

AMERICAN SAMOA

Lemanu Peleti Mauga (D) Lieutenant Governor Office of the Governor Pago Pago, AS 96799 (684) 633-4116 Fax (684) 633-2269 lt.governor@go.as.gov

ARIZONA (CEO)

Michele Reagan (R) Secretary of State Capitol Executive Tower 7th Floor 1700 West Washington St. Phoenix, AZ 85007 (602) 542-4285 Fax (602) 542-1575 sosadmin@azsos.gov

ARKANSAS (CEO)

Mark Martin (R) Secretary of State 256 State Capitol Building Little Rock, AR 72201 (501) 682-1010 Fax (501) 682-3510 info@sos.arkansas.gov

CALIFORNIA (CEO)

Alex Padilla (D) Secretary of State 1500 11th Street Sacramento, CA 95814 (916) 653-7244 Fax (916) 653-4795 secretary.padilla@sos.ca.gov

COLORADO (CEO)

Wayne Williams (R) Secretary of State 1700 Broadway, Suite 200 Denver, CO 80290 (303) 894-2200 Fax (303) 869-4860 secretary@sos.state.co.us

CONNECTICUT (CEO)

Denise Merrill (D) Secretary of State State Capitol Bldg., Rm 104 Hartford, CT 06106 (860) 509-6200 Fax (860) 509-6209 denise.merrill@ct.gov

DELAWARE

Jeffrey Bullock (D) Secretary of State Townsend Building 401 Federal St, Ste. 3 Dover, DE 19901 (302) 739-4111 Fax (302) 739-3811 kathy.bradford@state.de.us

DISTRICT OF COLUMBIA

Lauren Vaughan (D) Secretary of the District 1350 Pennsylvania Ave., NW, Suite 419 Washington, DC 20004 (202) 727-6306 Fax (202) 727-3582 secretary@dc.gov

FLORIDA (CEO)

Kenneth Detzner (R) Secretary of State 500 South Bronough St. Tallahassee, FL 32399 (850) 245-6500 Fax (850) 245-6125 dossecretaryofstate@dos. myflorida.com

GEORGIA (CEO)

Brian Kemp (R) Secretary of State 214 State Capitol Atlanta, GA 30334 (404) 656-2881 Fax (404) 656-0513 soscontact@sos.ga.gov

GUAM

Ray Tenorio (R) Lieutenant Governor P.O. Box 2950 Hagatna, GU 96932 (671) 475-9380 x9 Fax (671) 472-2007 webmaster@guamltgovernor.net

HAWAII

Shan Tsutsui (D) Lieutenant Governor State Capitol, Fifth Floor Honolulu, HI 96813 (808) 586-0255 Fax (808) 586-0231 ltgov@hawaii.gov

IDAHO (CEO)

Lawerence Denney (R) Secretary of State P.O. Box 83720 Boise, ID 83720 (208) 334-2300 Fax (208) 334-2282 Idenney@sos.idaho.gov

Secretaries of State (continued)

ILLINOIS

Jesse White (D) Secretary of State 213 State Capitol Springfield, IL 62756 (217) 782-2201 Fax (217) 785-0358 jessewhite@ilsos.net

INDIANA (CEO)

Connie Lawson (R) Secretary of State 201 State House Indianapolis, IN 46204 (317) 232-6536 Fax (317) 233-3283 sos@sos.in.gov

IOWA (CEO)

Paul Pate (R) Secretary of State Lucas Bldg., 1st Fl. 321 E. 12th Street Des Moines, IA 50319 (515) 281-8993 Fax (515) 242-5952 sos@sos.iowa.gov

KANSAS (CEO)

Kris Kobach (R) Secretary of State Memorial Hall – 1st Fl. 120 SW 10th Avenue Topeka, KS 66612 (785) 296-4575 Fax (785) 368-8033 sos@sos.ks.gov

KENTUCKY (CEO)

Alison Lundergan Grimes (D) Secretary of State 700 Capital Ave., Suite 152 Frankfort, KY 40601 (502) 564-3490 Fax (502) 564-5687 sos.secretary@ky.gov

LOUISIANA (CEO)

Tom Schedler (R) Secretary of State P.O. Box 94125 Baton Rouge, LA 70804 (225) 922-2880 Fax (225) 922-2003 admin@sos.la.gov

MAINE (CEO)

Matthew Dunlap (D) Secretary of State 148 State House Station Augusta, ME 04333 (207) 626-8400 Fax (207) 287-8598 sos.office@maine.gov

MARYLAND

John Wobensmith (R) Secretary of State 16 Francis Street Annapolis, MD 21401 (410) 974-5521 Fax (410) 974-5527 mdsos@sos.state.md.us

MASSACHUSETTS (CEO)

William Galvin (D) Secretary of Cmwlth State House, Room 337 Boston, MA 02133 (617) 727-9180 Fax (617) 742-4722 cis@sec.state.ma.us

MICHIGAN (CEO)

Ruth Johnson (R) Secretary of State 430 W. Allegan Street Lansing, MI 48918 (517) 373-2510 Fax (517) 373-0727 secretary@michigan.gov

MINNESOTA (CEO)

Steve Simon (D) Secretary of State 180 State Office Building 100 Rev. Dr. Martin Luther King Jr. Blvd. St. Paul, MN 55155 (651) 201-1328 Fax (651) 296-9073 secretary.state@state. mn.us

MISSISSIPPI (CEO)

C. Delbert Hosemann, Jr. (R) Secretary of State 125 S. Congress Street Jackson, MS 39201 (601) 359-1350 Fax (601) 359-6700 delbert.hosemann@sos. ms.gov

MISSOURI (CEO)

Jason Kander (D) Secretary of State 600 West Main P.O. Box 1767 Jefferson City, MO 65101 (573)751-4936 Fax (573)526-4903 info@sos.mo.gov

MONTANA (CEO)

Linda McCulloch (D) Secretary of State P.O. Box 202801 Helena, MT 59620 (406) 444-2034 Fax (406) 444-4249 sos@mt.gov

NEBRASKA (CEO)

John Gale (R) Secretary of State P.O. Box 94608 Lincoln, NE 68509 (402) 471-2554 Fax (402) 471-3237 Sos.info@nebraska.gov

Secretaries of State (continued)

NEVADA (CEO)

Barbara Cegavske (R) Secretary of State 101 North Carson Street, Suite 3 Carson City, NV 89701 (775) 684-5708 Fax (775) 684-5725 sosexec@sos.nv.gov

NEW HAMPSHIRE (CEO)

William Gardner (D) Secretary of State State House Room 204 Concord, NH 03301 (603) 271-3242 Fax (603) 271-6316 kladd@sos.state.nh.us

NEW JERSEY (CEO)

Kim Guadagno (R) Lieutenant Governor P.O. Box 001 Trenton, NJ 08625 (609) 292-6000 Fax (609) 777-1764 lt.governor@gov.state. nj.us

NEW MEXICO (CEO)

Dianna Duran (R) Secretary of State 325 Don Gaspar, Suite 300 Capitol Annex Santa Fe, NM 87501 (505) 827-3600 Fax (505) 827-8081 diannaj.duran@state. nm.us

NEW YORK

Cesar Perales (D) Secretary of State One Commerce Plaza 99 Washington Ave, Ste. 1100 Albany, NY 12231 (518) 486-9846 Fax (518) 474-4797 info@dos.ny.gov

NORTH CAROLINA

Elaine Marshall (D) Secretary of State P.O. Box 29622 Raleigh, NC 27626 (919) 807-2005 Fax (919) 807-2010 emarshal@sosnc.com

NORTH DAKOTA (CEO)

Alvin (Al) A. Jaeger (R) Secretary of State 600 East Boulevard Dept 108 Bismarck, ND 58505 (701) 328-2900 Fax (701) 328-1690 ajaeger@nd.gov

OHIO (CEO)

Jon Husted (R) Secretary of State 180 E. Broad Street Columbus, OH 43215 (614) 466-2655 Fax (614) 644-0649 jhusted@ohiosecretaryofstate.gov

OKLAHOMA

Chris Benge (R) Secretary of State 2300 N. Lincoln Blvd. Suite 101 Oklahoma City, OK 73105 (405) 521-3912 Fax (405) 521-2031 webmaster@sos.ok.gov

OREGON (CEO)

Jeanne Atkins Secretary of State 136 State Capitol Salem, OR 97310 (503) 986-1523 Fax (503) 986-1616 oregon.sos@state.or.us

PENNSYLVANIA (CEO)

Pedro A. Cortés (D) Acting Secretary of the Cmwlth 302 North Office Building Harrisburg, PA 17120 (717) 787-6458 Fax (717) 787-1734 ST-PRESS@pa.gov

PUERTO RICO (PDP)

David Bernier Secretary of State Department of State Box 9023271 San Juan, PR 00902 (787) 722-2121 Fax (787) 722-2684

RHODE ISLAND (CEO)

Nellie Gorbea (D) Secretary of State 82 Smith Street 217 State House Providence, RI 02903 (401) 222-2357 Fax (401) 222-1356 nmgorbea@sos.ri.gov

SOUTH CAROLINA

Mark Hammond (R) Secretary of State 1205 Pendleton St., Ste. 525 Columbia, SC 29201 (803) 734-2170 Fax (803) 734-1661 rdaggerhart@sos.sc.gov

SOUTH DAKOTA (CEO)

Shantel Krebs (R) Secretary of State 500 E. Capitol Ave., Ste. 204 Pierre, SD 57501 (605) 773-3537 Fax (605) 773-6580 shantel.krebs@state.sd.us

Secretaries of State (continued)

TENNESSEE

Tre Hargett (R) Secretary of State First Floor, State Capitol Nashville, TN 37243 (615) 741-2819 Fax (615) 741-5962 tre.hargett@tn.gov

TEXAS (CEO)

Carlos Cascos (R) Secretary of State 1100 Congress Avenue Austin, TX 78701 (512) 463-5770 Fax (512) 475-2761 secretary@sos.texas.gov

U.S. VIRGIN ISLANDS

Gregory Francis (D) Lieutenant Governor 18 Kongens Gade St. Thomas, VI 00801 (340) 774-2991 Fax (340) 774-6953 sonia.boyce@lgo-vi.gov

UTAH (CEO)

Spencer Cox (R) Lieutenant Governor Utah State Capitol, Ste. 220 Salt Lake City, UT 84114 (801) 538-1041 Fax (801) 538-1133 lyerickson@utah.gov

VERMONT (CEO)

Jim Condos (D) Secretary of State 128 State Street Montpelier, VT 05633 (802) 828-2148 Fax (802) 828-2496 jim.condos@sec.state.vt.us

VIRGINIA

Levar Stoney (D) Secretary of Cmwlth P.O. Box 2454 Richmond, VA 23218 (804) 786-2441 Fax (804) 371-0017 Socmail@governor.virginia.gov

WASHINGTON (CEO)

Kim Wyman (R) Secretary of State P.O. Box 40220 Olympia, WA 98504 (360) 902-4151 Fax (360) 586-5629 kim.wyman@sos.wa.gov

WEST VIRGINIA (CEO)

Natalie Tennant (D) Secretary of State Building 1, Suite-157K 1900 Kanawha Blvd., E. Charleston, WV 25305 (304) 558-6000 Fax (304) 558-0900 wvsos@wvsos.com

WISCONSIN

Douglas La Follette (D) Secretary of State P.O. Box 7848 Madison, WI 53707 (608) 266-8888 Fax (608) 266-3159 doug.lafollette@sos.state.wi.us

WYOMING (CEO)

Ed Murray (R) Secretary of State State Capitol Building 200 West 24th Cheyenne, WY 82002 (307) 777-7378 Fax (307) 777-6217

CEO = Chief Election Official Source: National Association of Secretaries of State (NASS) www.nass.org

APPENDIX

Zip Codes

Post office (County	I Zin Codo	Dost office (County	7in Codo
Post office/County	Zip Code	Post office/County	Zip Code
Aberdeen, Bingham	83210	Colburn, Bonner	83865
Ahsahka, Clearwater	83520	Conda, Caribou	83230
Albion, Cassia	83311	Coolin, Bonner	83821
Almo, Cassia	83312	Corral, Camas	83322
American Falls, Power	83211	Cottonwood, Idaho	83522
Arbon, Power	83212	Council, Adams	83612
Arco, Butte	83213	Craigmont, Lewis	83523
Arimo, Bannock	83214	Culdesac, Nez Perce	83524
Ashton, Fremont	83420	Dayton, Franklin	83232
Athol, Kootenai	83801	Deary, Latah	83823
Atlanta, Elmore	83601	Declo, Cassia	83323
Atomic City, Bingham	83215	Desmet, Benewah	83824
Avery, Shoshone	83802	Dietrich, Lincoln	83324
Bancroft, Caribou	83217	Dingle, Bear Lake	83233
Banks, Boise	83602	Donnelly, Valley	83615
Basalt, Bingham	83218	Dover, Bonner	83825
Bayview, Kootenai	83803	Downey, Bannock	83234
Bellevue, Blaine	83313	Driggs, Teton	83422
Bern, Bear Lake	83220	Dubois, Clark	83423
Blackfoot, Bingham	83221	Eagle, Ada	83616
Blanchard, Bonner	83804	Eastport, Boundary	83826
Bliss, Gooding	83314	Eden, Jerome	83325
Bloomington, Bear Lake	83223	Elk City, Idaho	83525
Boise*, Ada	83708	Elk River, Clearwater	83827
Bonners Ferry, Boundary	83805	Ellis, Custer	83235
Bovill, Latah	83806	Emmett, Gem	83617
Bruneau, Owyhee	83604	Fairfield, Camas	83327
Buhl, Twin Falls	83316	Felt, Teton	83424
Burley, Cassia	83318	Fenn, Idaho	83531
Calder, Shoshone	83808	Ferdinand, Idaho	83526
Caldwell*, Canyon	83605	Fernwood, Benewah	83830
Cambridge, Washington	83610	Filer, Twin Falls	83328
Carey, Blaine	83320	Firth, Bingham	83236
Careywood, Bonner	83809	Fish Haven, Bear Lake	83287
Carmen, Lemhi	83462	Fort Hall, Bingham	83203
Cascade, Valley	83611	Franklin, Franklin	83237
Castleford, Twin Falls	83321	Fruitland, Payette	83619
Cataldo, Kootenai	83810	Garden City, Ada	83714
Challis, Custer	83226	Garden Valley, Boise	83622
Chester, Fremont	83421	Genesee, Latah	83832
Clark Fork, Bonner	83811	Geneva, Bear Lake	83238
Clarkia, Shoshone	83812	Georgetown, Bear Lake	83239
Clayton, Custer	83227	Gibbonsville, Lemhi	83463
Clifton, Franklin	83228	Glenns Ferry, Elmore	83623
Cobalt, Lemhi	83229	Gooding, Gooding	83330
Cocolalla, Bonner	83813	Grace, Caribou	83241
Coeur d'Alene*, Kootenai	83814	Grand View, Owyhee	83624
,		, - ,	

Zip Codes (continued)

Post office/County	Zip Code	Post office/County	Zip Code
Grangeville, Idaho	83530	Lewiston, Nez Perce	83501
Greencreek, Idaho	83533	Lewisville, Jefferson	83431
Greenleaf, Canyon	83626	Lowman, Boise	83637
Hagerman, Gooding	83332	Lucile, Idaho	83542
Hailey, Blaine	83333	Mackay, Custer	83251
Hamer, Jefferson	83425	Macks Inn, Fremont	83433
Hammett, Elmore	83627	Malad City, Oneida	83252
Hansen, Twin Falls	83334	Malta, Cassia	83342
Harrison, Kootenai	83833	Marsing, Owyhee	83639
Harvard, Latah	83834	May, Lemhi	83253
Hayden, Kootenai	83835	McCall, Valley	83638
Hazelton, Jerome	83335	McCammon, Bannock	83250
Heyburn, Minidoka	83336	Medimont, Kootenai	83842
Hill City, Camas	83337	Melba, Canyon	83641
Holbrook, Oneida	83243	Menan, Jefferson	83434
Homedale, Owyhee	83628	Meridian*, Ada	83642
Hope, Bonner	83836	Mesa, Adams	83643
Horseshoe Bend, Boise	83629	Middleton, Canyon	83644
Howe, Butte	83244	Midvale, Washington	83645
Huston, Canyon	83630	Minidoka, Minidoka	83343
Idaho City, Boise	83631	Monteview, Jefferson	83435
Idaho Falls*, Bonneville	83401	Montpelier, Bear Lake	83254
Indian Valley, Adams	83632	Moore, Butte	83255
Inkom, Bannock	83245	Moreland, Bingham	83256
Iona, Bonneville	83427	Moscow*, Latah	83843
Irwin, Bonneville	83428	Mountain Home, Elmore	83647
Island Park, Fremont	83429	Mountain Home AFB, Elmore	83648
Jerome, Jerome	83338	Moyie Springs, Boundary	83845
Juliaetta, Latah	83535	Mullan, Shoshone	83846
Kamiah, Lewis	83536	Murphy, Owyhee	83650
Kellogg, Shoshone	83837	Murray, Shoshone	83874
Kendrick, Latah	83537	Murtaugh, Twin Falls	83344
Ketchum, Blaine	83340	Nampa*, Canyon	83651
Kimberly, Twin Falls	83341	Naples, Boundary	83847
King Hill, Elmore	83633	New Meadows, Adams	83654
Kingston, Shoshone	83839	New Plymouth, Payette	83655
Kooskia, Idaho	83539	Newdale, Fremont	83436
Kootenai, Bonner	83840	Nezperce, Lewis	83543
Kuna, Ada	83634	Nordman, Bonner	83848
Laclede, Bonner	83841	North Fork, Lemhi	83466
Lake Fork, Valley	83635	Notus, Canyon	83656
Lapwai, Nez Perce	83540	Oakley, Cassia	83346
Lava Hot Springs, Bannock	83246	Ola, Gem	83657
Leadore, Lemhi	83464	Oldtown, Bonner	83822
Lemhi, Lemhi	83465	Orofino, Clearwater	83544
Lenore, Clearwater	83541	Osburn, Shoshone	83849
Letha, Gem	83636	Paris, Bear Lake	83261
-		-	

Zip Codes (continued)

Parker, Fremont83438Shoshone, Lincoln83352Parma, Canyon83660Shoup, Lemhi83469Paul, Minidoka83347Silverton, Shoshone83867Payette, Payette83661Smelterville, Shoshone83868Peck, Nez Perce83545Soda Springs, Caribou83276Picabo, Blaine83348Spencer, Clark83446Pierce, Clearwater83546Sprint Lake, Kootenai83869Pinchurst, Shoshone83850Springfield, Bingham83277Pingree, Bingham83262Stanley, Custer83278Placerville, Boise83666Star, Ada83659Pocatello*, Bannock83201Sugar City, Madison83448Pollock, Idaho83547Sun Valley*, Blaine83353Ponderay, Bonner83853Swanlake, Bannock83281Post Falls*, Kootenai83855Tendoy, Lemhi83460Prinest River, Bonner83856Terreton, Jefferson83450Prineton, Latah83857Teton, Freanklin83451Rathdrum, Kootenai83858Tetonia, Teton83452Reubens, Lewis83548Thatcher, Franklin83263Reburg*, Madison83440Troy, Latah83871Richfield, Lincoln83449Victor, Teton83452Reburg*, Madison83440Troy, Latah83872Roberts, Jefferson83444Wallace, Shoshone83873Rockland, Power83271Warren, Idaho83671Rogerson, Twin F	Post office/County	Zip Code	Post office/County	Zip Code
Paul, Minidoka83347Silverton, Shoshone83867Payette, Payette83661Smelterville, Shoshone83868Peck, Nez Perce83545Soda Springs, Caribou83276Picabo, Blaine83343Spencer, Clark83446Pierce, Clearwater83546Spirit Lake, Kootenai83869Pinehurst, Shoshone83850Springfield, Bingham83277Pingree, Bingham83262Stanley, Custer83278Placerville, Boise83666Star, Ada83659Plummer, Benewah83851Stites, Idaho83552Pocatello*, Bannock83201Sugar City, Madison83448Pollock, Idaho83547Sun Valley*, Blaine83353Ponderay, Bonner83853Swanlake, Bannock83281Post Falls*, Kootenai83854Sweet, Gem83670Potlatch, Latah83855Tendoy, Lemhi83456Priest River, Bonner83856Terreton, Jefferson83451Rathdrum, Kootenai83858Tetonia, Teton83452Reubens, Lewis83548Thatcher, Franklin83283Rexburg*, Madison83440Troy, Latah8371Richfield, Lincoln83442Ucon, Bonneville83451Riggins, Idaho83549Victor, Teton83452Roberts, Jefferson83444Vialace, Shoshone83773Rockland, Power83271Warren, Idaho83671Riggins, Idaho83549Victor, Teton83455Riggins, Idaho <t< td=""><td>Parker, Fremont</td><td>83438</td><td>Shoshone, Lincoln</td><td>83352</td></t<>	Parker, Fremont	83438	Shoshone, Lincoln	83352
Payette, Payette83661Smelterville, Shoshone83868Peck, Nez Perce83545Soda Springs, Caribou83276Picabo, Blaine83348Spencer, Clark83446Pierce, Clearwater83546Spirit Lake, Kootenai83869Pinehurst, Shoshone83850Springfield, Bingham83277Pingree, Bingham83262Stanley, Custer83278Placerville, Boise83666Star, Ada83659Plummer, Benewah83851Stites, Idaho83552Pocatello*, Bannock83201Sugar City, Madison83444Pollock, Idaho83547Sun Valley*, Blaine83353Ponderay, Bonner83853Swan Valley, Bonneville83449Porthill, Boundary83853Swanlake, Bannock83281Post Falls*, Kootenai83855Tendoy, Lemhi83468Preston, Franklin83263Tensed, Benewah8370Priest River, Bonner83856Terreton, Jefferson83451Rathdrum, Kootenai83858Tetonia, Teton83452Reubens, Lewis83548Thatcher, Franklin83283Rexburg*, Madison83440Troy, Latah83871Richfield, Lincoln83443Viola, Latah83871Riggins, Idaho83549Victor, Teton83455Rige, Jefferson83444Wallace, Shoshone83873Rockland, Power83271Warren, Idaho83671Riggins, Idaho83549Victor, Teton83455Safe, Jeffers	Parma, Canyon	83660	Shoup, Lemhi	83469
Peck, Nez Perce83545Soda Springs, Caribou83276Picabo, Blaine83348Spencer, Clark83446Pierce, Clearwater83546Sprint Lake, Kootenai83840Pinchurst, Shoshone83850Springfield, Bingham83277Pingree, Bingham83262Stanley, Custer83278Placerville, Boise83666Star, Ada83669Plummer, Benewah83851Stites, Idaho83552Pocatello*, Bannock83201Sugar City, Madison83448Pollock, Idaho83547Sun Valley*, Blaine83353Ponderay, Bonner83852Swan Valley, Bonneville83449Porthill, Boundary83853Swanlake, Bannock83281Post Falls*, Kootenai83854Sweet, Gem83670Potlatch, Latah83855Tenedoy, Lemhi83450Priest River, Bonner83856Terreton, Jefferson83451Rathdrum, Kootenai83857Teton, Fremont83452Reubens, Lewis83548Thatcher, Franklin83283Resburg*, Madison83440Troy, Latah83871Richfield, Lincoln83442Ucon, Bonneville83454Rigby, Jefferson83444Wallace, Shoshone83873Rockland, Power83271Warren, Idaho83672Roberts, Jefferson83444Wallace, Shoshone83873Rockland, Power83271Warren, Idaho83672Saint Charles, Bear Lake83271Warren, Idaho83672Saint	Paul, Minidoka	83347	Silverton, Shoshone	83867
Picabo, Blaine83348Spencer, Clark83446Pierce, Clearwater83546Spirit Lake, Kootenai83869Pinehurst, Shoshone83850Springfield, Bingham83277Pingree, Bingham83262Stanley, Custer83278Placerville, Boise83666Star, Ada83669Plummer, Benewah83851Stites, Idaho83552Pocatello*, Bannock83201Sugar City, Madison83448Pollock, Idaho83547Sun Valley*, Blaine83353Ponderay, Bonner83852Swanlake, Bannock83281Porthill, Boundary83853Swanlake, Bannock83281Post Falls*, Kootenai83854Sweet, Gem83670Potlatch, Latah83857Tendoy, Lemhi83450Princeton, Franklin83263Tensed, Benewah8370Princeton, Latah83857Teton, Fremont83451Rathdrum, Kootenai83858Tetonia, Teton83452Reubens, Lewis83548Thatcher, Franklin83283Rexburg*, Madison83440Troy, Latah83871Righerson83442Ucon, Bonneville83454Riggins, Idaho83549Victor, Teton83455Ripeferson83444Wallace, Shoshone83671Rogerson, Twin Falls83302Wayan, Caribou83265Rupert, Minidoka8350Weippe, Clearwater83553Saint Anthony, Fremont83444Wallace, Shoshone83672Saint Anthony, Fremont834	Payette, Payette	83661	Smelterville, Shoshone	83868
Pierce, Clearwater83546Spirit Lake, Kootenai83869Pinehurst, Shoshone83850Springfield, Bingham83277Pingree, Bingham83262Stanley, Custer83278Placerville, Boise83666Star, Ada83669Plummer, Benewah83851Stites, Idaho83552Pocatello*, Bannock83201Sugar City, Madison83448Pollock, Idaho83547Sun Valley*, Blaine83353Ponderay, Bonner83852Swan Valley, Bonneville83449Porthill, Boundary83853Swanlake, Bannock83281Post Falls*, Kootenai83854Sweet, Gem83670Pottatch, Latah83855Tendoy, Lemhi83450Priest River, Bonner83856Terreton, Jefferson83450Prineeton, Latah83857Tetonia, Teton83451Rathdrum, Kootenai83858Tetonia, Teton83452Reubens, Lewis83548Thatcher, Franklin83283Rexburg*, Madison83440Troy, Latah83871Rigby, Jefferson83442Ucon, Bonneville83455Rigby, Jefferson83443Viola, Latah83872Roberts, Jefferson83444Wallace, Shoshone83673Rockland, Power83271Warren, Idaho83671Rogerson, Twin Falls83302Wayan, Caribou83285Rupert, Minidoka83350Weipe, Clearwater83553Saint Anthony, Fremont83444Wallace, Shoshone83672Saint	Peck, Nez Perce	83545	Soda Springs, Caribou	83276
Pinehurst, Shoshone83850Springfield, Bingham83277Pingree, Bingham83262Stanley, Custer83278Placerville, Boise83666Star, Ada83669Plummer, Benewah83851Stites, Idaho83552Pocatello*, Bannock83201Sugar City, Madison83448Pollock, Idaho83547Sun Valley*, Blaine83353Ponderay, Bonner83852Swan Valley, Bonneville83449Porthill, Boundary83853Swanlake, Bannock83281Post Falls*, Kootenai83854Sweet, Gem83670Potlatch, Latah83855Tendoy, Lemhi83468Preston, Franklin83263Tensed, Benewah8370Princeton, Latah83857Teton, Fremont83451Rathdrum, Kootenai83858Tetonia, Teton83452Reubens, Lewis83548Thatcher, Franklin83283Richfield, Lincoln83440Troy, Latah83871Rigby, Jefferson83442Ucon, Bonneville83454Riggins, Idaho83549Victor, Teton83453Rockland, Power83271Warren, Idaho83671Rogerson, Twin Falls83300Weipe, Clearwater83553Sagle, Bonner8360Weiser, Washington83671Rogerson, Twin Falls83302Wayan, Caribou83285Saint Anthony, Fremont83445Wendell, Gooding83553Saint Charles, Bear Lake83272Weston, Franklin83265Saint Maries, B	Picabo, Blaine	83348	Spencer, Clark	83446
Pingree, Bingham83262Stanley, Custer83278Placerville, Boise83666Star, Ada83669Plummer, Benewah83851Stites, Idaho83552Pocatello*, Bannock83201Sugar City, Madison83448Pollock, Idaho83547Sun Valley*, Blaine83353Ponderay, Bonner83852Swan Valley, Bonneville83444Porthill, Boundary83853Swanlake, Bannock83281Post Falls*, Kootenai83854Sweet, Gem83670Potlatch, Latah83855Tendoy, Lemhi83468Preston, Franklin83263Tensed, Benewah8370Priest River, Bonner83856Terton, Jefferson83451Rathdrum, Kootenai83857Teton, Fremont83452Reubens, Lewis83548Thatcher, Franklin83283Rexburg*, Madison83440Troy, Latah83871Rigby, Jefferson83442Ucon, Bonneville83454Riggins, Idaho83549Victor, Teton83453Rigby, Jefferson83444Wallace, Shoshone83873Rockland, Power83271Warren, Idaho83671Rogerson, Twin Falls83300Weipe, Clearwater8353Sagle, Bonner8360Weiser, Washington83672Saint Anthony, Fremont83444Wallace, Shoshone83673Sockland, Power83271Warren, Idaho83671Sagle, Bonner8360Weiser, Washington83672Saint Anthony, Fremont	Pierce, Clearwater	83546	Spirit Lake, Kootenai	83869
Placerville, Boise83666Star, Ada83669Plummer, Benewah83851Stites, Idaho83552Pocatello*, Bannock83201Sugar City, Malison83448Pollock, Idaho83547Sun Valley*, Blaine83353Ponderay, Bonner83852Swan Valley, Bonneville83449Porthill, Boundary83853Swanlake, Bannock83281Post Falls*, Kootenai83854Sweet, Gem83670Potlatch, Latah83855Tendoy, Lemhi83468Preston, Franklin83263Tensed, Benewah83870Priest River, Bonner83856Terreton, Jefferson83451Rathdrum, Kootenai83857Teton, Fremont83451Rathdrum, Kootenai83858Tetonia, Teton83452Reubens, Lewis83548Thatcher, Franklin83283Rexburg*, Madison83440Troy, Latah83871Richfield, Lincoln83442Ucon, Bonneville83454Riggins, Idaho83549Victor, Teton83455Rire, Jefferson83444Wallace, Shoshone8373Rockland, Power83271Warren, Idaho83671Rogerson, Twin Falls83302Wayan, Caribou83253Saint Anthony, Fremont83445Wendell, Gooding83253Saint Anthony, Fremont83445Wendell, Gooding83355Saint Maries, Benewah83861White Bird, Idaho83553Saint Maries, Benewah83861White Bird, Idaho83555Sain	Pinehurst, Shoshone	83850	Springfield, Bingham	83277
Plummer, Benewah83851Stites, Idaho83552Pocatello*, Bannock83201Sugar City, Madison83448Pollock, Idaho83547Sun Valley*, Blaine83353Ponderay, Bonner83852Swan Valley, Bonneville83449Porthill, Boundary83853Swanlake, Bannock83281Post Falls*, Kootenai83854Sweet, Gem83670Potlatch, Latah83855Tendoy, Lemhi83468Preston, Franklin83263Tensed, Benewah83470Priest River, Bonner83856Terreton, Jefferson83450Princeton, Latah83857Teton, Fremont83451Rathdrum, Kootenai83548Thatcher, Franklin83283Rexburg*, Madison83440Troy, Latah83871Richfield, Lincoln83442Ucon, Bonneville83454Riggins, Idaho83442Ucon, Bonneville83454Riggins, Idaho83444Wallace, Shoshone83873Rockland, Power83271Warren, Idaho83671Rogerson, Twin Falls83302Wayan, Caribou83285Rupert, Minidoka83350Weippe, Clearwater83553Sagle, Bonner83860Weiser, Washington83672Saint Anthony, Fremont83445Wendell, Gooding83553Saint Anthony, Fremont83445Wendell, Gooding83553Saint Maries, Bear Lake83272Weston, Franklin83266Saint Maries, Benewah83861White Bird, Idaho83553	Pingree, Bingham	83262	Stanley, Custer	83278
Pocatello*, Bannock83201Sugar City, Madison83448Pollock, Idaho83547Sun Valley*, Blaine83353Ponderay, Bonner83852Swan Valley, Bonneville83449Porthill, Boundary83853Swanlake, Bannock83281Post Falls*, Kootenai83854Sweet, Gem83670Pottatch, Latah83855Tendoy, Lemhi83468Preston, Franklin83263Tensed, Benewah83870Priest River, Bonner83856Terreton, Jefferson83451Rathdrum, Kootenai83857Teton, Fremont83452Reubens, Lewis83548Thatcher, Franklin83283Rexburg*, Madison83440Troy, Latah83871Richfield, Lincoln83449Twin Falls*, Twin Falls8301Riggins, Idaho83549Victor, Teton83455Ririe, Jefferson83444Wallace, Shoshone83873Rockland, Power83271Warren, Idaho83671Rogerson, Twin Falls83302Wayan, Caribou83283Rupert, Minidoka83300Weipep, Clearwater8353Sagle, Bonner83860Weiser, Washington83672Saint Anthony, Fremont83445Wendell, Gooding8355Saint Maries, Bear Lake83272Weston, Franklin83263Saint Maries, Benewah83861White Bird, Idaho8355Saint Maries, Benewah83861White Bird, Idaho8355Saint Maries, Benewah83861White Bird, Idaho83554 </td <td>Placerville, Boise</td> <td>83666</td> <td>Star, Ada</td> <td>83669</td>	Placerville, Boise	83666	Star, Ada	83669
Pollock, Idaho83547Sun Valley*, Blaine83353Ponderay, Bonner83852Swan Valley, Bonneville83449Porthill, Boundary83853Swanlake, Bannock83281Post Falls*, Kootenai83854Sweet, Gem83670Potlatch, Latah83855Tendoy, Lemhi83468Preston, Franklin83263Tensed, Benewah83870Princeton, Latah83856Terreton, Jefferson83450Princeton, Latah83857Teton, Fremont83451Rathdrum, Kootenai83858Tetonia, Teton83452Reubens, Lewis83548Thatcher, Franklin83283Rexburg*, Madison83440Troy, Latah83871Richfield, Lincoln83442Ucon, Bonneville83454Riggins, Idaho83549Victor, Teton83452Roberts, Jefferson83443Viola, Latah83872Roberts, Jefferson83444Wallace, Shoshone83671Rogerson, Twin Falls83302Wayan, Caribou83285Rupert, Minidoka83350Weippe, Clearwater83553Sagle, Bonner83860Weiser, Washington83672Saint Anthony, Fremont83445Wendell, Gooding83355Saint Charles, Bear Lake83272Weston, Franklin83265Saint Maries, Benewah8366White Bird, Idaho83554Saint Maries, Benewah8366Wilder, Canyon83676Sandpoint, Bonner83866Worley, Kootenai83555San	Plummer, Benewah	83851	Stites, Idaho	83552
Ponderay, Bonner83852Swan Valley, Bonneville83449Porthill, Boundary83853Swanlake, Bannock83281Post Falls*, Kootenai83854Sweet, Gem83670Potlatch, Latah83855Tendoy, Lemhi83468Preston, Franklin83263Tensed, Benewah83870Priest River, Bonner83856Terreton, Jefferson83450Princeton, Latah83857Teton, Fremont83452Reubens, Lewis83548Thatcher, Franklin83283Rexburg*, Madison83440Troy, Latah83871Richfield, Lincoln83449Twin Falls*, Twin Falls83301Riggins, Idaho83442Ucon, Bonneville83454Riggins, Idaho83443Viola, Latah83872Roberts, Jefferson83444Wallace, Shoshone83671Rogerson, Twin Falls83302Wayan, Caribou83285Rupert, Minidoka83350Weippe, Clearwater83553Sagle, Bonner83860Weiser, Washington83672Saint Anthony, Fremont83445Wendell, Gooding83355Saint Charles, Bear Lake83271Weston, Franklin83285Saint Maries, Benewah8366Winchester, Lewis83553Sandpoint, Bonner8364Winchester, Lewis83553Santa, Benewah8366Worley, Kootenai83574	Pocatello*, Bannock	83201	Sugar City, Madison	83448
Porthill, Boundary83853Swanlake, Bannock83281Post Falls*, Kootenai83854Sweet, Gem83670Potlatch, Latah83855Tendoy, Lemhi83468Preston, Franklin83263Tensed, Benewah83870Priest River, Bonner83856Terreton, Jefferson83450Princeton, Latah83857Teton, Fremont83451Rathdrum, Kootenai83858Tetonia, Teton83452Reubens, Lewis83548Thatcher, Franklin83283Rexburg*, Madison83440Troy, Latah83871Richfield, Lincoln83442Ucon, Bonneville83454Riggins, Idaho83442Ucon, Bonneville83455Rire, Jefferson83444Wallace, Shoshone83873Rockland, Power83271Warren, Idaho83671Rogerson, Twin Falls83302Wayan, Caribou83285Rupert, Minidoka83350Weippe, Clearwater83553Saint Anthony, Fremont83445Wendell, Gooding8355Saint Charles, Bear Lake83272Weston, Franklin83286Saint Maries, Benewah8361White Bird, Idaho8355Saint Maries, Benewah8364Winchester, Lewis8355Santa, Benewah8366Worley, Kootenai8357	Pollock, Idaho	83547	Sun Valley*, Blaine	83353
Post Falls*, Kootenai83854Sweet, Gem83670Potlatch, Latah83855Tendoy, Lemhi83468Preston, Franklin83263Tensed, Benewah83870Priest River, Bonner83856Terreton, Jefferson83450Princeton, Latah83857Teton, Fremont83451Rathdrum, Kootenai83858Tetonia, Teton83452Reubens, Lewis83548Thatcher, Franklin83283Rexburg*, Madison83440Troy, Latah83871Richfield, Lincoln83349Twin Falls*, Twin Falls83301Rigby, Jefferson83442Ucon, Bonneville83455Ririe, Jefferson83443Victor, Teton83455Rich, Jefferson83444Wallace, Shoshone83873Rockland, Power83271Warren, Idaho83671Rogerson, Twin Falls83302Wayan, Caribou83285Rupert, Minidoka83500Weippe, Clearwater83553Sagle, Bonner83860Weiser, Washington83672Saint Anthony, Fremont83445Wendell, Gooding83355Saint Charles, Bear Lake83272Weston, Franklin83285Salmon, Lemhi83461White Bird, Idaho83555Santa, Benewah8366Worley, Kootenai83555Santa, Benewah83861Winchester, Lewis83555Santa, Benewah83866Worley, Kootenai83555	Ponderay, Bonner	83852	Swan Valley, Bonneville	83449
Potlatch, Latah83855Tendoy, Lemhi83468Preston, Franklin83263Tensed, Benewah83870Priest River, Bonner83856Terreton, Jefferson83450Princeton, Latah83857Teton, Fremont83451Rathdrum, Kootenai83858Tetonia, Teton83452Reubens, Lewis83548Thatcher, Franklin83283Rexburg*, Madison83440Troy, Latah83871Richfield, Lincoln83349Twin Falls*, Twin Falls83301Riggins, Idaho83442Ucon, Bonneville83455Ririe, Jefferson83443Victor, Teton83472Roberts, Jefferson83444Wallace, Shoshone83873Rockland, Power83271Warren, Idaho83671Rogerson, Twin Falls83302Wayan, Caribou83285Rupert, Minidoka83350Weipe, Clearwater83553Sagle, Bonner83860Weiser, Washington83672Saint Anthony, Fremont83445Wendell, Gooding83355Saint Maries, Benewah83861White Bird, Idaho83555Santa, Benewah8366Worley, Kootenai83555Santa, Benewah8366Worley, Kootenai83555	Porthill, Boundary	83853	Swanlake, Bannock	83281
Preston, Franklin83263Tensed, Benewah83870Priest River, Bonner83856Terreton, Jefferson83450Princeton, Latah83857Teton, Fremont83451Rathdrum, Kootenai83858Tetonia, Teton83452Reubens, Lewis83548Thatcher, Franklin83283Rexburg*, Madison83440Troy, Latah83871Richfield, Lincoln83349Twin Falls*, Twin Falls83301Rigby, Jefferson83442Ucon, Bonneville83455Ririe, Jefferson83443Victor, Teton83472Roberts, Jefferson83444Wallace, Shoshone83873Rockland, Power83271Warren, Idaho83671Rogerson, Twin Falls83302Wayan, Caribou83285Rupert, Minidoka83350Weipe, Clearwater83553Sagle, Bonner83860Weiser, Washington83672Saint Anthony, Fremont83445Wendell, Gooding83355Saint Maries, Benewah8361White Bird, Idaho83554Salmon, Lemhi83467Wilder, Canyon83676Sandpoint, Bonner83864Winchester, Lewis83555Santa, Benewah83866Worley, Kootenai83876	Post Falls*, Kootenai	83854	Sweet, Gem	83670
Priest River, Bonner83856Terreton, Jefferson83450Princeton, Latah83857Teton, Fremont83451Rathdrum, Kootenai83858Tetonia, Teton83452Reubens, Lewis83548Thatcher, Franklin83283Rexburg*, Madison83440Troy, Latah83871Richfield, Lincoln83349Twin Falls*, Twin Falls83301Riggins, Idaho83442Ucon, Bonneville83455Ririe, Jefferson83443Victor, Teton83472Roberts, Jefferson83444Wallace, Shoshone83873Rockland, Power83271Warren, Idaho83671Rogerson, Twin Falls83302Wayan, Caribou83285Rupert, Minidoka83350Weippe, Clearwater83553Saitt Anthony, Fremont83445Wendell, Gooding83355Saint Charles, Bear Lake83272Weston, Franklin83286Saint Maries, Benewah83861White Bird, Idaho83554Salmon, Lemhi83467Wilder, Canyon83676Santa, Benewah83866Worley, Kootenai83555Santa, Benewah83866Worley, Kootenai83555	Potlatch, Latah	83855	Tendoy, Lemhi	83468
Princeton, Latah83857Teton, Fremont83451Rathdrum, Kootenai83858Tetonia, Teton83452Reubens, Lewis83548Thatcher, Franklin83283Rexburg*, Madison83440Troy, Latah8371Richfield, Lincoln83349Twin Falls*, Twin Falls83301Rigby, Jefferson83442Ucon, Bonneville83454Riggins, Idaho83549Victor, Teton83452Roberts, Jefferson83443Viola, Latah83872Roberts, Jefferson83444Wallace, Shoshone83873Rockland, Power83271Warren, Idaho83671Rogerson, Twin Falls83302Wayan, Caribou83285Rupert, Minidoka8350Weippe, Clearwater83553Sagle, Bonner83860Weiser, Washington83672Saint Anthony, Fremont83445Wendell, Gooding83355Saint Charles, Bear Lake83272Weston, Franklin83286Salmon, Lemhi83467Wilder, Canyon83676Sandpoint, Bonner83864Winchester, Lewis83555Santa, Benewah83866Worley, Kootenai83875	Preston, Franklin	83263	Tensed, Benewah	83870
Rathdrum, Kootenai83858Tetonia, Teton83452Reubens, Lewis83548Thatcher, Franklin83283Rexburg*, Madison83440Troy, Latah83871Richfield, Lincoln83349Twin Falls*, Twin Falls83301Rigby, Jefferson83442Ucon, Bonneville83454Riggins, Idaho83549Victor, Teton83455Ririe, Jefferson83443Viola, Latah83873Roberts, Jefferson83444Wallace, Shoshone83873Rockland, Power83271Warren, Idaho83671Rogerson, Twin Falls83302Wayan, Caribou83285Rupert, Minidoka83350Weippe, Clearwater83553Sagle, Bonner83860Weiser, Washington83672Saint Anthony, Fremont83445Wendell, Gooding83355Saint Charles, Bear Lake83272Weston, Franklin83286Saint Maries, Benewah83861White Bird, Idaho83554Salmon, Lemhi83467Wilder, Canyon83676Sandpoint, Bonner83864Winchester, Lewis83555Santa, Benewah83866Worley, Kootenai83875	Priest River, Bonner	83856	Terreton, Jefferson	83450
Reubens, Lewis83548Thatcher, Franklin83283Rexburg*, Madison83440Troy, Latah83871Richfield, Lincoln83349Twin Falls*, Twin Falls83301Rigby, Jefferson83442Ucon, Bonneville83454Riggins, Idaho83549Victor, Teton83455Ririe, Jefferson83443Viola, Latah83873Roberts, Jefferson83444Wallace, Shoshone83873Rockland, Power83271Warren, Idaho83671Rogerson, Twin Falls83302Wayan, Caribou83285Rupert, Minidoka83350Weippe, Clearwater83553Sagle, Bonner83860Weiser, Washington83672Saint Anthony, Fremont83445Wendell, Gooding83355Saint Charles, Bear Lake83272Weston, Franklin83286Saint Maries, Benewah83861White Bird, Idaho83554Salmon, Lemhi83467Wilder, Canyon83676Sandpoint, Bonner83864Winchester, Lewis83555Santa, Benewah83866Worley, Kootenai83876	Princeton, Latah	83857	Teton, Fremont	83451
Rexburg*, Madison83440Troy, Latah83871Richfield, Lincoln83349Twin Falls*, Twin Falls83301Rigby, Jefferson83442Ucon, Bonneville83454Riggins, Idaho83549Victor, Teton83455Ririe, Jefferson83443Viola, Latah83873Roberts, Jefferson83444Wallace, Shoshone83873Rockland, Power83271Warren, Idaho83671Rogerson, Twin Falls83302Wayan, Caribou83285Rupert, Minidoka83350Weippe, Clearwater83553Sagle, Bonner83860Weiser, Washington83672Saint Anthony, Fremont83445Wendell, Gooding83355Saint Charles, Bear Lake83272Weston, Franklin83286Saint Maries, Benewah83861White Bird, Idaho83554Salmon, Lemhi83467Wilder, Canyon83676Sandpoint, Bonner83864Winchester, Lewis83555Santa, Benewah83866Worley, Kootenai83876	Rathdrum, Kootenai	83858	Tetonia, Teton	83452
Richfield, Lincoln83349Twin Falls*, Twin Falls83301Rigby, Jefferson83442Ucon, Bonneville83454Riggins, Idaho83549Victor, Teton83455Ririe, Jefferson83443Viola, Latah83872Roberts, Jefferson83444Wallace, Shoshone83873Rockland, Power83271Warren, Idaho83671Rogerson, Twin Falls83302Wayan, Caribou83285Rupert, Minidoka83350Weippe, Clearwater83553Sagle, Bonner83860Weiser, Washington83672Saint Anthony, Fremont83445Wendell, Gooding83355Saint Charles, Bear Lake83272Weston, Franklin83286Saint Maries, Benewah83861White Bird, Idaho83554Salmon, Lemhi83467Wilder, Canyon83676Sandpoint, Bonner83864Winchester, Lewis83555Santa, Benewah83866Worley, Kootenai83876	Reubens, Lewis	83548	Thatcher, Franklin	83283
Rigby, Jefferson83442Ucon, Bonneville83454Riggins, Idaho83549Victor, Teton83455Ririe, Jefferson83443Viola, Latah83872Roberts, Jefferson83444Wallace, Shoshone83873Rockland, Power83271Warren, Idaho83671Rogerson, Twin Falls83302Wayan, Caribou83285Rupert, Minidoka83350Weippe, Clearwater83553Sagle, Bonner83860Weiser, Washington83672Saint Anthony, Fremont83445Wendell, Gooding83355Saint Charles, Bear Lake83272Weston, Franklin83286Saint Maries, Benewah83861White Bird, Idaho83554Salmon, Lemhi83467Wilder, Canyon83676Sandpoint, Bonner83864Winchester, Lewis83555Santa, Benewah83866Worley, Kootenai83876	Rexburg*, Madison	83440	Troy, Latah	83871
Riggins, Idaho83549Victor, Teton83455Ririe, Jefferson83443Viola, Latah83872Roberts, Jefferson83444Wallace, Shoshone83873Rockland, Power83271Warren, Idaho83671Rogerson, Twin Falls83302Wayan, Caribou83285Rupert, Minidoka83350Weippe, Clearwater83553Sagle, Bonner83860Weiser, Washington83672Saint Anthony, Fremont83445Wendell, Gooding83355Saint Charles, Bear Lake83272Weston, Franklin83286Saint Maries, Benewah83861White Bird, Idaho83554Salmon, Lemhi83467Wilder, Canyon83676Sandpoint, Bonner83864Winchester, Lewis83555Santa, Benewah83866Worley, Kootenai83876	Richfield, Lincoln	83349	Twin Falls*, Twin Falls	83301
Ririe, Jefferson83443Viola, Latah83872Roberts, Jefferson83444Wallace, Shoshone83873Rockland, Power83271Warren, Idaho83671Rogerson, Twin Falls83302Wayan, Caribou83285Rupert, Minidoka83350Weippe, Clearwater83553Sagle, Bonner83860Weiser, Washington83672Saint Anthony, Fremont83445Wendell, Gooding83355Saint Charles, Bear Lake83272Weston, Franklin83286Saint Maries, Benewah83861White Bird, Idaho83554Salmon, Lemhi83467Wilder, Canyon83676Sandpoint, Bonner83866Worley, Kootenai83876	Rigby, Jefferson		Ucon, Bonneville	83454
Roberts, Jefferson83444Wallace, Shoshone83873Rockland, Power83271Warren, Idaho83671Rogerson, Twin Falls83302Wayan, Caribou83285Rupert, Minidoka83350Weippe, Clearwater83553Sagle, Bonner83860Weiser, Washington83672Saint Anthony, Fremont83445Wendell, Gooding83355Saint Charles, Bear Lake83272Weston, Franklin83286Saint Maries, Benewah83861White Bird, Idaho83554Salmon, Lemhi83467Wilder, Canyon83676Sandpoint, Bonner83866Worley, Kootenai83876			,	83455
Rockland, Power83271Warren, Idaho83671Rogerson, Twin Falls83302Wayan, Caribou83285Rupert, Minidoka83350Weippe, Clearwater83553Sagle, Bonner83860Weiser, Washington83672Saint Anthony, Fremont83445Wendell, Gooding83355Saint Charles, Bear Lake83272Weston, Franklin83286Saint Maries, Benewah83861White Bird, Idaho83554Salmon, Lemhi83467Wilder, Canyon83676Sandpoint, Bonner83864Winchester, Lewis83555Santa, Benewah83866Worley, Kootenai83876		83443		83872
Rogerson, Twin Falls83302Wayan, Caribou83285Rupert, Minidoka83350Weippe, Clearwater83553Sagle, Bonner83860Weiser, Washington83672Saint Anthony, Fremont83445Wendell, Gooding83355Saint Charles, Bear Lake83272Weston, Franklin83286Saint Maries, Benewah83861White Bird, Idaho83554Salmon, Lemhi83467Wilder, Canyon83676Sandpoint, Bonner83864Winchester, Lewis83555Santa, Benewah83866Worley, Kootenai83876	Roberts, Jefferson	83444	Wallace, Shoshone	83873
Rupert, Minidoka83350Weippe, Clearwater83553Sagle, Bonner83860Weiser, Washington83672Saint Anthony, Fremont83445Wendell, Gooding83355Saint Charles, Bear Lake83272Weston, Franklin83286Saint Maries, Benewah83861White Bird, Idaho83554Salmon, Lemhi83467Wilder, Canyon83676Sandpoint, Bonner83864Winchester, Lewis83555Santa, Benewah83866Worley, Kootenai83876	Rockland, Power	83271	Warren, Idaho	83671
Sagle, Bonner83860Weiser, Washington83672Saint Anthony, Fremont83445Wendell, Gooding83355Saint Charles, Bear Lake83272Weston, Franklin83286Saint Maries, Benewah83861White Bird, Idaho83554Salmon, Lemhi83467Wilder, Canyon83676Sandpoint, Bonner83864Winchester, Lewis83555Santa, Benewah83866Worley, Kootenai83876	Rogerson, Twin Falls	83302	Wayan, Caribou	83285
Saint Anthony, Fremont83445Wendell, Gooding83355Saint Charles, Bear Lake83272Weston, Franklin83286Saint Maries, Benewah83861White Bird, Idaho83554Salmon, Lemhi83467Wilder, Canyon83676Sandpoint, Bonner83864Winchester, Lewis83555Santa, Benewah83866Worley, Kootenai83876	Rupert, Minidoka	83350	Weippe, Clearwater	83553
Saint Charles, Bear Lake83272Weston, Franklin83286Saint Maries, Benewah83861White Bird, Idaho83554Salmon, Lemhi83467Wilder, Canyon83676Sandpoint, Bonner83864Winchester, Lewis83555Santa, Benewah83866Worley, Kootenai83876	Sagle, Bonner	83860	Weiser, Washington	83672
Saint Maries, Benewah83861White Bird, Idaho83554Salmon, Lemhi83467Wilder, Canyon83676Sandpoint, Bonner83864Winchester, Lewis83555Santa, Benewah83866Worley, Kootenai83876	Saint Anthony, Fremont	83445	Wendell, Gooding	83355
Salmon, Lemhi83467Wilder, Canyon83676Sandpoint, Bonner83864Winchester, Lewis83555Santa, Benewah83866Worley, Kootenai83876	Saint Charles, Bear Lake	83272	Weston, Franklin	83286
Sandpoint, Bonner83864Winchester, Lewis83555Santa, Benewah83866Worley, Kootenai83876	Saint Maries, Benewah	83861	White Bird, Idaho	83554
Santa, Benewah 83866 Worley, Kootenai 83876		83467		83676
		83864		83555
Shelley Bingham 83274 Yellow Pine Valley 83677		83866	Worley, Kootenai	83876
Shency, Shightin 052/7 Tenow The, valley 050/7	Shelley, Bingham	83274	Yellow Pine, Valley	83677

* This post office has more than one five-digit Zip code, the Zip code listed is for the postmaster. Source: U.S. Postal Zip Code Directory

Index

Α

Abstract of Votes Appellate Court Judge 299 Attorney General 297, 305 Controller 296, 304 Constitutional Amendment H.J.R. 2 307 Governor 293, 302 Lieutenant Governor 294, 304 Secretary of State 295, 304 Superintendent of Public Instruction 298, 305 Supreme Court Justice 299 Treasurer 296, 305 United States Representative District 1 291, 301 United States Representative District 2 292, 301 United States Senator 290, 301 Voting Statistics 300, Accountancy, State Board of 84 Acupuncture, Board of 84 Ada County 261 Adams County 261 Aeronautics Advisory Board 85 Aging, Idaho Commission On 85

Agriculture 349 Exports 350 Top Commodities 2012 351 Alfalfa And Clover Seed Commission 85 Alpine Ski Areas 401 Annual Average Labor Force 347 Apple Commission, Idaho 86 Aquaculture Commission, Idaho 86 Architectural Examiners, Board Of 86 Arts, Idaho Commission On The 87 Attorney General 1890 through present 68 Lawrence G. Wasden 61, 69, 72

B

Bald Mountain Ski Resort 401 Bannock County 262 Barber Examiners, State Board Of 87 Barley Commission, Idaho 87 Basin Environmental Improvement Project Commission 88 Basque People in Idaho 381 Battle Creek River 411 Bean Commission, Idaho 88 Bear Lake State Park 395 Bear Lake County 262 Bear Lake National Wildlife Refuge 427 Bear River Commission 88 Bear River Massacre Site 431 Behavioral Health Planning Council, State 89 Beef Council, Idaho 89 Benewah County 263 Big Jacks Creek 411 Big Southern Butte 420 Big Springs 420 Bingham County 263 Bingo-Raffle Advisory Board 90 Birds Of Prey National Conservation Area 419 Births 377 Blaine County 264 Blind And Visually Impaired, Commission for the 90 Bogus Basin Ski Resort 401 Boise Bible College 323 Boise County 264 Boise State University 312 Bond Bank Authority, Idaho 90 Bonner County 265 Bonneville County 265 Boundary County 266 Brand Board, State 91 Brigham Young University–Idaho 324 Brundage Mountain Ski Resort 401 Bruneau Dunes 395 Bruneau River 411 West Fork 412 Building Authority, State 91 Building Code Board 91, 125 Burdick, Roger S. (Chief Justice Idaho Supreme Court) 242 Bureau Of Land Management 407 Butte County 266

С

California National Historic Trail 422 Camas County 267 Camas Meadows Battle Site 431 Camas National Wildlife Refuge 427 Canola & Rapeseed Commission, Idaho 123 Canvassers, Board Of 92 Candidates (political), Contributions Received and Expenditures Made By 287 Canyon County 267 Capitol Idaho State 20 Capitol Building 20 Building And Architectural Details 22 Capitol Grounds 25 Capitol Commission, State 92, 93 Capitol Restoration 26 Carbon Sequestration, Advisory Committee 92 Caribou County 268 Cassia County 268 Cassia Silent City Of Rocks 420 Castle Rocks 395 Cataldo Mission 431 Catastrophic Health Care Cost Program (CAT Board) 93 Cataldo Mission 431 Certified Shorthand Reporters Board 93 Cherry Commission, Idaho 94 Children At Risk Task Force 94, 97 Children's Trust Fund Board 94 Chiropractic Physicians, Board Of 95 Chronology Idaho History Chronicle 28 Idaho Territory 30 Northwest Territory 28 State Of Idaho 32 Washington Territory 30 Cities 258 City Of Rocks National Reserve 395 Clark County 269 Clearwater County 269 Clearwater River, Middle Fork 412 Climate 3 Code Commission, Idaho 111 Coeur d'Alene Parkway 396 Coeur d'Alene's Old Mission 396 Coeur d'Alene Tribe 385 College & University Newspapers 342 The College Of Idaho 326 College Of Southern Idaho 317 College Of Western Idaho 318 Colleges And Universities Albertson College Of Idaho 326 Boise Bible College 323 Boise State University 312

Brigham Young University-Idaho 324 College of Idaho (The) 326 College Of Southern Idaho 317 College Of Western Idaho 318 Idaho State University 313 Lewis-Clark State College 321 North Idaho College 322 Northwest Nazarene University 327 University Of Idaho 315 University Of Phoenix 328 Commission on Uniform State Laws 95 Community College Enrollment, Tuition, and Fees 330 Continental Divide National Scenic Trail 422 Contractors Board, Idaho 95 Controller 1890 through present 66 Brandon D. Woolf 59, 67, 73 Correction, State Board Of 96 Cosmetology, Board Of 96 Cottonwood Butte Ski Resort 401 Cottonwood Creek 412 Cost of Living (2014) 357 Council for the Deaf and Hard of Hearing 96 Council on Domestic Violence and Victim Assistance 96 Council on Indian Affairs, Idaho 97 Council on Suicide Prevention 97 Counselors And Marriage & Family Therapists, State Board Of Professional 128 County Government 258 Officials 258 Court Of Appeals 240 Crapo, Michael D. (US Senator) 46 Crane, Ron (State Treasurer) 60, 67, 73 Crater Rings 420 Craters Of The Moon National Monument And Preserve 409 Credit Rating Enhancement Committee, Idaho 98, 99 Crime & Law Enforcement 380 Criminal Justice Commission 98 Custer County 270

449

Index

D

Daily Newspapers Central & Eastern Idaho 341 Northern and North-Central Idaho 332 South-Central & Southeastern Idaho 338 Southwestern Idaho 335 Denney, Lawerence (Secretary of State) iv, 58, 66, 72 Deaf And Blind, Idaho Bureau Of Educational Services For The 99 Deaf And Hard Of Hearing, Council For The 96 Deaths Number by Year 377 Ten Leading Causes 378 Deep Creek 412 Deer Flat National Wildlife Refuge 428 Deferred Compensation Committee 99 Dentistry, Board Of 99 Denturity, Board Of 100 Departments of State 74 Administration 74 Agriculture 74 Commerce 74 Correction 75 Education 76 Environmental Quality 76 Finance 77 Fish and Game 77 Health and Welfare 78 Insurance 78 Juvenile Corrections 79 Labor 79 Lands 80 Parks and Recreation 80 Police, State 81 Self-governing Agencies 82 Tax Commission 82 Transportation 83 Water Resources 83 Developmental Disabilities Council 100, 101 Dickshooter Creek 413 Divorces 378 Domestic Violence And Victims Assistance, Council On 96 Dormitory Housing Commission 100 Drinking Water and Waste Water Professionals, Board of 101

Driving Business Licensure Board 101 Duncan Creek 413 Dworshak State Park 396

Е

Eagle Island 396 Early Childhood Coordinating Council 101 East Idaho Technical College 320 Economic Advisory Council, Idaho 102 Economic, Pacific Northwest Regiona Idaho Council (Pnwer Council) 127 Education 310 Endowment Trusts 311 Education, State Board Of 102 Eismann, Daniel T. (Supreme Court Justice) 243 Electrical Board, Idaho 103 Electronic Recording Commission 103 Elmore County 270 **Emergency Communications** Commission, Idaho 103 **Emergency Medical Services Physician** Commission, Idaho 104 Endowment Fund Invesment Board, Idaho 104 Endowment Land Transaction Advisory Committee 104 Endowment Trusts 311 Energy Resources Authority, Idaho 105 Engineers And Land Surveyoys, State Board Of Professional 128 Environmental Quality, Board Of 105 Examiners, Board Of 105 Examiners of Nursing Home Administrators, Board Of 105 Examiners of Residentail Care Facility Administrators, Board Of 106 Executive Offices 71 Executive Office Qualifications 55 Experimental Breeder Reactor #1 431 Exports 350, 352, 358

F

Farragut State Park 396 Fish And Game Commission, Idaho 106 Fishing In Idaho 436 Food Quality Assurance Institute, Idaho 106 Forest Products Commission 107 Fort Hall 431 Franklin County 271 Franklin Historic Properties 435 Fremont County 271

G

Gem County 272 General Election Registration and Turnout 1980 - 2014 284 General Fund 353 Geologists, State Board Of Registration For Professional 131 Gooding County 272 Governor 1890 through present 63 C.L. "Butch" Otter 58, 60, 64, 71 Green, Emma Edwards 12 Grand Targhee Ski Resort 402 Grape Growers And Wine Producers Commission 107 Gratton, David W. (Court of Appeals Judge) 249 Grays Lake National Wildlife Refuge 428 Great Rift System 420 Gutierrez, Sergio A. (Court of Appeals Judge) 250

Η

Hagerman Fauna Sites 420 Hagerman Fossil Bed National Monument 409 Harriman State Park 397 Hazardous Waste Facility Siting License Application Review Panel 107 Health 380 Health And Welfare, State Board 108 Health Facilities Authority, Idaho 108 Health Insurance Exchange Board, Idaho 108, 109 Health Quality Planning Commission 109 Heating Ventilation & Air Conditioning, Idaho Board 109 Hells Canyon National Recreation Area 410

Hells Gate State Park 397 Hell's Half Acre Lava Field 420 Henry's Lake 397 Here We Have Idaho 5 Heyburn State Park 397 Hispanic Affairs Commission 109 Hispanics In Idaho 382 Historical Records Advisory Board, State 110 Historical Society, Idaho State Board Of Trustees 135 Historic Sites, Idaho 433 History Chronicle 28 Hobo Cedar Grove Botanical Area 420 Honey Advertising Commission, Idaho 110 Horse Board 110 Horton, Joel (Supreme Court Justice) 244 House of Representatives (members) 170 Housing and Finance Association, Idaho 110 Humanities Council, Idaho 111 Human Rights, Idaho Commission On 111 Hunting In Idaho 436

I

Idaho Centennial Trail 422 Idaho Code Commission 111 Idaho County 273 Idaho Gobal Entrepreneurial Mission (IGEM) 112 Idaho History Chronicle 28 Idaho History Chronicle 28 Idaho Historic Sites 433 Idaho Territory 30 Idaho State University 313 Independent Living Council, State 112 Indian Affairs, Council On 97 Industrial Commission, Idaho 112 Innovation Council, Idaho 113 Insurance Fund, State Board 113

J

Jarbidge River 413 Jefferson County 273 Jerome County 274 Jones, Jim (Supreme Court Justice) 245 Jones, Warren E. (Supreme Court Justice) 246 Judges Administrative District 252 Court of Appeals, Historical Roster 251 Court of Appeals, Idaho 249 District Court 253 Magistrate 254 Supreme Court, Historical Roster 247 Supreme Court, Idaho 242 Judicial Council 113, 241 Judicial Districts, Map Of 238 Juvenile Justice Commission 114

K

Kelly Canyon Ski Resort 402 Kootenai County 274 Kootenai National Wildlife Refuge 429 Kootenai Tribe 387

L

Labor and Wages 346 Labrador, Raúl (US Congressman) 48 Lake Cascade State Park 397 Lake Pend Oreille Basin Commission 115 Lake Walcott State Park 398 Land Board 115 Land of the Yankee Fork State Park 398 Landscape Architects, Idaho Board Of 115 Lansing, Karen L. (Court of Appeals Judge) 250 Latah County 275 Lava Hot Springs Foundation 116 Law Library 241 Leadership in Nuclear Energy Commission (LINE 2.0) 117 Legislative Compensation Committee 116 Legislative Districts, Map Of 144 Legislature General Information 145 House Committees 197 House Membership 170 House Roster, Historic 219 Leadership 1891 - 2015 199

Legislation Summary 1959 - 2015 204 Membership By District 194 Senate Roster, Historic 210 Senate Committees 196 Senate Membership 158 Sessions 1890 - 2015 202 Lemhi County 275 Lemhi Pass 432 Lewis And Clark National Trail 423 Lewis And Clark Timeline 18 Lewis And Clark Trail Committee 116 Lewis-Clark State College 321 Lewis County 276 Libraries, Idaho Commission For 116 Lieutenant Governor 1890 through present 64 Brad Little 57, 65, 72 Life Expectancy 377 Lincoln County 276 Liquified Petroleum Gas Safety Board, Idaho 117 Little, Brad (Lieutenant Governor) 57, 65,72 Little Jacks Creek 413 Little Ski Hill 402 Lolo Trail 432 Lookout Pass Ski Area 402 Lost Trail Powder Mountain 402 Lottery Commission, Idaho 117 Lucky Peak 398

Μ

Madison County 277 Magic Mountain Ski And Summer Resort 403 Magistrates Commission 118 Manufactured Housing Board 119 Marriages 378 Massacre Rocks 398 Massage Therapy, Board Of 119 McCroskey State Park 399 Medal Of Honor Commission 119 Media Associations 344 Periodicals 343 Radio Stations 333, 336 Wire Service 344 Medicine, State Board Of 119, 120, 121 Melanson, John M. (Chief Judge Idaho Court Of Appeals) 249

Middle Fork Of The Clearwater 412 Midwifery, Board Of 120 Military Advocacy Commission, Idaho (IMAC) 120 Minidoka County 277 Minidoka National Wildlife Refuge 429 Minnick, Walt 48 Mint Commission, Idaho 120

Modular Building Advisory Board 121 Morticians, State Board Of 121 Motor Vehicle Dealers Advisory Board 121

Ν

National Forests And Grasslands 408 National Conservation Areas 419 National Historic And Recreation Trails 422 National Historic Landmarks 431 National Natural Landmarks 419 National Wildlife Areas 427 Native American Tribes, Idaho's Coeur d'Alene Tribe 385 Kootenai Tribe 387 Nez Perce Tribe 388 Shoshone-Bannock Tribes 390 Shoshone-Paiute Tribes 981 Nee-Me-Poo (Nez Perce) National Historic Trail 423 Nez Perce County 278 Nez Perce National Historical Park 409 Nez Perce Tribe 388 Niagara Springs 420 Non-daily Newspapers Central & Eastern Idaho 341 Northern and North-Central Idaho 332 South-Central & Southeastern Idaho 338 Southwestern Idaho 335 Nordic Ski Areas 405 North Idaho College 322 North Menan Butte 421 Northwest Nazarene University 327 Northwest Power And Conservation Council 122 Northwest Territory 28 Nursing, State Board Of 122

0

Occupational Therapy Licensure Board 122Oil & Gas Conservation Commission 122 Oilseed Commission, Idaho 123 Old Idaho Penitentiary 433 Old Mission 396 Oneida County 278 Optometry, State Board Of 123 Oregon Territory 30 Oregon Trail National Historic Trail 425 Otter, C.L. "Butch" (Governor) 56, 58, 60, 64, 71 Outfitters And Guides Licensing Board 123 Owyhee County 279 Owyhee River 413 North Fork 414 South Fork 414 Oxford Slough National Wildlife Refuge 430

Р

Pacific Northwest Economic Regional Council, Idaho (PNWER) 127 Pacific Northwest Trail 425 Pacific States Marine Fisheries Compact Commission 123 Pardons And Parole, Commission On 124 Park And Recreation Board 124 Park N' Ski Program 405 Payette County 278 Pea And Lentil Commission, Idaho 124 Peace Officer Standards And Training Council 125 Pebble Creek Ski Resort 403 Per Capita Income 348 Periodicals 343 Permanent Building Fund Advisory Council 125 Personnel Commission, Idaho 125 Petroleum Storage Tank Fund Board (PSTF) 126 Pharmacy, Board Of 126 Physical Therapy Licensure Board 126 Pierce Courthouse 436 Plumbing Board, State 126 Podiatry, State Board Of 127

Index

Political Committees, Contributions Received and Expenditures Made By 286 Political Party Officials 289 Statistics 200 Pomerelle Ski Resort 403 Ponderosa State Park 399 Population By Age and Sex 375 By Race 376 City 363 City & County 367 Estimates 380 Historical By County 362 Northwest States 376 Potato Commission, Idaho 127 Power County 280 President, Idaho Electoral Vote For 1892 - 2012 285 Priest Lake State Park 399 Private Employers, Major 348 Professional Counselors and Marriage & Family Therapists, State Board Of 128 Professional Engineers and Land Surveyors, State Board Of 128 Psychologist Examiners, Board Of 128 Public Charter School Commission 129 Public Defense Commission, State 129 Public Employee Retirement System Of Idaho Board 129 Public Safety & Security Information System, Idaho (Formerly Ilets) 129 Public Utilities Commission 130 Public Works Contractors License Board 130

Q

R

Racing Commission, Idaho State 136 Radio Stations Central & Eastern Idaho 341 Northern and North-Central Idaho 333 South-Central & Southeastern Idaho 339 Southwestern Idaho 336 Rangeland Resources Commission, Idaho 130 Rapid River 415 Real Estate Appraiser Board 130 Real Estate Commission 131 Red Canyon River 414 Registration for Professional Geologists, State Board Of 131 Risch, James E. (US Senator) 47 Rivers, Wild And Scenic 411 Roadless Rule Implementation Commission, Governor's 131 Rock Creek Station And Stricker Homesite 433 Round Lake State Park 399 Rural Partnership, Idaho 132

S

Sacajawea 17 Saint Joe River 415 Salmon River 415 Middle Fork 416 Sawtooth National Recreation Area 411 Scaling Practices, State Board Of 132 School Building Safety Code Committee 133 School, Public Charter Commission 129 Schweitzer Mountain R Secretaries of State (for each state) 440 Secretary of State 1890 through present 65 Lawerence Denney iv, 58, 66, 72 Senate (members) 158 Serve Idaho, The Governor's Commission on Service and Volunteerism 133 Sexual Offender Management Board 134 Sheep and Goat Health Board, Idaho 134 Sheep Creek 416 Sheep Rock 421 Shorthand Reporters Board, Certified 93 Shoshone-Bannock Tribes 390 Shoshone County 280 Shoshone-Paiute Tribes 981 Silver Mountain Ski, Golf And Waterpark Resort 404 Simpson, Michael (US Congressman) 49 Ski Areas Alpine 401 Nordic 405

Snake River 417 Snowhaven Ski Resort 404 Snowmobiling 406 Social Welfare 380 Social Work Examiners, Board Of 134 Soil & Water Conservation Commission, State 135 Soldier Mountain Ski Resort 404 Speech And Hearing Services Licensure Board 135, 136, 137 State Bar, Idaho 135 State Historical Society, Idaho 135 State Holidays 2 State Parks 394 Map 394 State Racing Commission, Idaho 136 State Seal Description Of, By Designer 12 Statewide Interoperability Executive Council 136 Suicide Prevention, Idaho Council On 97 Sun Valley Ski Resort 404 Sunshine Law 286 Superintendent of Public Instruction 1890 through present 68 Sherri Ybarra 62, 69, 73 Supreme Court 239 Symbols, Idaho 2 State Amphibian 6 State Bird 6 State Dance 7 State Fish 7 State Flag 7 State Flower 8 State Fossil 8 State Fruit 8 State Gem 9 State Horse 9 State Insect 9 State Raptor 10 State Tree 10 State Vegetable 10

Т

Tax Appeals, Board Of 136 Tax Commission, State 137, 140 Taxing Districts 259 Technology Authority, Idaho 137 **Television Stations** Central & Eastern Idaho 341 Northern and North-Central Idaho 333 South-Central & Southeastern Idaho 339 Southwestern Idaho 336 Territorial Creation Of Idaho Territory 13 Teton County 281 Therapy, Occcupational Licensure Board 122 Thousand Springs State Park 399 Three Island Crossing State Park 400 Time Sensitive Emergency System Council 137 Trail Of The Coeur d'Alenes 425 Transportation Board, Idaho 138 Travel Council, Idaho 138 Treasurer 1890 through present 67 Ron Crane 60, 67, 73 Treasurer's Investment Advisory Board 138 Trial Courts 240 Administrators 252 Twin Falls County 281

U

Uniform State Laws, Commission On 95 United States Congressmen Historical Roster 51 Raúl Labrador 48 Michael Simpson 49 United States Senators Historical Roster 50 Michael D. Crapo 46 James E. Risch 47 University Of Idaho 315 University Of Phoenix 328 U.S. Assay Office 431

V

Valley County 282 Veterans Affairs Commission 139 Veterinary Medicine, State Board 139 Voter Qualification and Registration 284 Voting Statistics 300, 306

W

Washington County 282 Washington Territory 30 Wasden, Lawrence G. (Attorney General) 61, 69, 72 Water Resource Board, Idaho 139 Weippe Prairie 432 Western Interstate Commission for Higher Education 140 Western States Water Council 140 Wheat Commission, Idaho 140 Wickahoney Creek 417 Wild And Scenic Rivers 411 William Pogue National Recreation Trail 426 Winchester Lake State Park 400 Wolf Depredation Control Board, Idaho 140 Woolf, Brandon D. (State Controller) 59, 67,73 Workforce Development Council 141 Wright Creek National Recreation Trail 426

Χ

Y

Ybarra, Sherri (Superintendent of Public Instruction) 62, 69, 73 Yellowstone National Park 410 Ysursa, Ben (Former Secretary of State) v

Ζ

Zip Codes 444