Elections



Idaho Capitol Building

Photo courtesy of Idaho Tourism

Voter Qualifications and Registration

The requirements for voting in Idaho are as follows. An elector must be:

- 1. a citizen of the United States,
- 2. at least 18 years old,
- 3. must have resided in this state and in the county at least thirty (30) days next preceding the election at which he desires to vote and who is registered as required by law.

Where and When to Register:

- 1. With your County Clerk or precinct registrar except during a 24 day period immediately preceding an election.
- 2. Mail registration forms are available in various public offices and must be postmarked by the 25th day before an election.

- 3. Election day registration with proof of residency, accompanied by a photo I.D.
- 4. A person must re-register if one of the following occurs:
 - a. A residence or name change.
- b. A registration is canceled by the County Clerk as provided by law.

Permanency of Registration:

Registration is on a semi-permanent basis. If a voter fails to vote at least once at an election during the four years following registration, that person's name is removed from the voter list, and re-registration is necessary.

General Election Registration and Turnout 1980 – 2016

Year	Voting Age Population	Registered Voters	Ballots Cast	% of Registration	% of Voting Age Population
1980	646,000	581,006	446,045	76.77%	69.05%
1982	668,000	541,164	332,237	61.39%	49.74%
1984	686,000	582,196	421,935	72.47%	61.51%
1986	693,000	549,934	392,909	71.45%	56.70%
1988	701,000	572,430	421,213	73.58%	60.09%
1990	698,344	540,247	328,351	60.78%	47.02%
1992	740,000	611,121	491,725	80.46%	66.45%
1994	803,000	625,803	419,330	67.01%	52.22%
1996	858,000	700,430	508,030	72.53%	59.21%
1998	888,000	661,433	386,720	58.47%	43.55%
2000	921,000	728,085	516,647	70.96%	56.10%
2002	945,000	679,535	416,533	61.30%	44.08%
2004	996,000	798,015	612,786	76.79%	61.52%
2006	1,055,000	764,880	458,927	60.00%	43.50%
2008	1,092,000	863,538	667,499	77.30%	61.13%
2010	1,138,510	790,676	457,748	57.89%	40.21%
2012	1,156,869	896,234	666,290	74.34%	57.59%
2014	1,184,355	793,709	445,307	56.10%	37.59%
2016	1,203,384	936,529	710,877	75.91%	59.07%

Idaho Electoral Vote for President 1892 - 2016

Year	Candidate	Party	Electroral Vote	Percent of Idaho's Popular Vote
1892	James B. Weaver	Populist	3	54.20*
1896	William J. Bryan	Democrat	3	78.10*
1900	William J. Bryan	Democrat	3	51.00*
1904	Theodore Roosevelt	Republican	3	65.84
1908	William H. Taft	Republican	3	53.98
1912	Woodrow Wilson	Democrat	4	32.08**
1916	Woodrow Wilson	Democrat	4	52.04
1920	Warren G. Harding	Republican	4	65.6
1924	Calvin Coolidge	Republican	4	47.28**
1928	Herbert Hoover	Republican	4	64.22
1932	Franklin D. Roosevelt	Democrat	4	58.71
1936	Franklin D. Roosevelt	Democrat	4	62.95
1940	Franklin D. Roosevelt	Democrat	4	54.36
1944	Franklin D. Roosevelt	Democrat	4	51.55
1948	Harry S. Truman	Democrat	4	49.98**
1952	Dwight D. Eisenhower	Republican	4	65.42
1956	Dwight D. Eisenhower	Republican	4	61.2
1960	Richard M. Nixon	Republican	4	53.78*
1964	Lyndon B. Johnson	Democrat	4	50.92
1968	Richard M. Nixon	Republican	4	56.79
1972	Richard M. Nixon	Republican	4	64.24
1976	Gerald Ford	Republican	4	59.88*
1980	Ronald Reagan	Republican	4	66.45
1984	Ronald Reagan	Republican	4	72.36
1988	George Bush	Republican	4	62.08
1992	George Bush	Republican	4	42.03**
1996	Bob Dole	Republican	4	52.18
2000	George W. Bush	Republican	4	67.17
2004	George W. Bush	Republican	4	68.39
2008	John McCain	Republican	4	61.53*
2012	Mitt Romney	Republican	4	64.5 %*
2016	Donald J. Trump	Republican	4	59.2 %

^{*} Received highest vote in Idaho but lost election nationwide.

^{**} Percentages less than 50 are a result of three or more candidates on the ballot.

Sunshine Law

The Sunshine Law for Political Funds and Lobbyist Activity Disclosure, (Title 67, Chapter 66, *Idaho Code*), was enacted into law by an initiative in the 1974 general election by 78% voter approval. The law was effective upon the Governor's proclamation on November 27, 1974.

Political candidates and committees are required to file periodic reports of their activities which disclose contributions and expenditures. The following tables are from records on file in the Secretary of State's office.

Contributions Received and Expenditures Made by Political Committees

D 1 10 1	Total No.	***	T 1%	p. 1
Period Covered	Committees	*Receipts	Expenditures	Balance
Through 12/22/76	118	\$548,024.92	\$504,672.28	\$43,352.64
12/23/76-12/31/78	159	\$1,173,369.87	\$1,098,509.83	\$74,860.04
01/01/79-12/31/80	141	\$1,381,235.38	\$1,270,689.67	\$110,545.71
01/01/81-12/31/82	160	\$1,796,602.21	\$1,678,146.19	\$118,456.42
01/01/83-12/31/84	157	\$1,167,217.59	\$1,032,720.41	\$134,497.18
01/01/85-12/31/86	163	\$6,495,435.34	\$6,274,894.98	\$220,540.36
01/01/87-12/31/88	154	\$3,059,688.19	\$2,816,382.61	\$243,305.58
01/01/89-12/31/90	151	\$3,011,828.18	\$2,726,331.49	\$285,496.69
01/01/91-12/31/92	146	\$4,066,651.94	\$3,735,465.66	\$331,186.28
01/01/93-12/31/94	157	\$4,880,130.94	\$4,442,013.71	\$438,117.23
01/01/95-12/31/96	167	\$7,906,796.27	\$6,921,063.91	\$985,732.36
01/01/97-12/31/98	182	\$6,527,697.19	\$5,907,356.60	\$620,340.59
01/01/99-12/31/00	148	\$4,254,259.17	\$3,369,479.68	\$884,779.49
01/01/01-12/31/02	146	\$9,780,197.31	\$9,043,993.90	\$736,203.41
01/01/03-12/31/04	168	\$4,772,012.81	\$3,827,367.49	\$944,745.32
01/01/05-12/31/06	189	\$9,159,999.66	\$9,156,474.34	\$961,996.61
01/01/07-12/31/08	184	\$6,499,846.30	\$5,444,857.05	\$1,054,989.25
01/01/09-12/31/10	191	\$6,672,281.17	\$6,874,749.45	\$870,844.56
01/01/11-12/31/12	219	\$12,233,192.52	\$11,638,454.59	\$1,465,585.40
01/01/13-12/31/14	233	\$8,261,782.49	\$8,160,345.81	\$1,525,392.29
01/01/15-12/31/16	224	\$7,446,732.18	\$6,981,725.70	\$1,849,750.45

Aggregate totals of candidates and committees should not be combined since frequently an expenditure of one is a contribution to the other.

^{*}Receipts include beginning balance for some committees.

Elections

Contributions Received and Expenditures Made by Candidates

Total No.

Period Covered	Committees	*Receipts	Expenditures	Balance			
Through 12/22/76	246	\$393,424.24	\$389,198.43	\$4,224.81			
245 state legislative candidates for primary and general - 1 supreme court judge candidate for primary							
12/23/76-12/31/78	249	\$2,042,887.25	\$2,037,584.67	\$5,302.58			
228 state legislative candidates and 19 statewide candidates for primary and general 2 supreme							

228 state legislative candidates and 19 statewide candidates for primary and general - - 2 supreme court judge candidates for primary.

01/01/79-12/31/80	257	\$839,146.79	\$795,694.09	\$43,452.70
-------------------	-----	--------------	--------------	-------------

247 state legislative candidates for primary and general - - 2 supreme court judge candidates for primary - - 8 statewide candidates not involved in an election.

01/01/81-12/31/82 252 \$2,680,273.36 \$2,635,715.63 \$44,557.73

233 state legislative candidates and 17 statewide candidates for primary and general - - 1 individual with intentions of being a statewide candidate but did not file - - 1 supreme court judge candidate for primary

01/01/83-12/31/84 280 \$1,250,992.46 \$1,144,343.30 \$106,649.16

267 state legislative candidates for primary and general - - 10 statewide candidates not involved in an election - - 2 supreme court judges and 1 court of appeals judge involved in the primary election.

01/01/85-12/31/86 315 \$4,081,178.00 \$3,954,376.87 \$126,801.13

256 state legislative candidates and 15 statewide candidates for primary and general - 2 supreme court judge candidates, 1 court of appeals judge candidate and 37 district judge candidates involved in the primary - 4 district judge candidates involved in the primary and general elections.

01/01/87-12/31/88 254 \$1,860,575.41 \$1,626,400.67 \$234,174.74

233 state legislative candidates involved in primary and general elections and 12 not involved in an election - 1 supreme court judge and 1 court of appeals judge involved in the primary - 7 statewide candidates not involved in an election.

01/01/89-12/31/90 365 \$4,600,854.71 \$4,329,728.73 \$271,125.98

271 state legislative candidates involved in primary and general elections and 36 not involved in an election - 2 supreme court judges, 1 court of appeals judge candidate and 37 district judge candidates involved in the primary - 16 statewide candidates for primary and general and 2 not involved in an election.

01/01/91-12/31/92 280 \$2,533,055.81 \$2,251,302.33 \$281,753.48

227 state legislative candidates involved in primary and general elections and 39 not involved in an election. 2 supreme court judges and 1 court of appeals judge involved in the primary election -- 11 statewide candidates not involved in an election.

01/01/93-12/31/94 304 \$7,267,866.44 \$6,918,809.85 \$349,056.59

201 state legislative candidates involved in primary and general elections and 34 not involved in an election - 1 supreme court judge, 1 court of appeals judge candidate and 36 district judge candidates involved in the primary, 2 district judge candidates involved in primary and general elections - 28 statewide candidates for primary and general and 5 not involved in an election.

01/01/95-12/31/96 304 \$2,849,902.56 \$2,449,188.99 \$400,713.57

238 state legislative candidates involved in primary and general elections and 40 not involved in an election - 2 supreme court judges, 1 court of appeals judge involved in the primary election - 23 statewide and judicial candidates not involved in an election.

Contributions/Expenditures by Candidates (continued)

Total No.

Period Covered	Committees	*Receipts	Expenditures	Balance
01/01/97-12/31/98	319	\$4,890,723.89	\$4,447,551.62	\$443,172.27

208 State legislative candidates involved in primary and general elections and 29 not involved in an election - 2 supreme court judge candidates, 1 court of appeals judge candidates and 41 district judge candidates involved in the primary, 2 supreme court judge and 2 district court candidates involved in primary and general elections, 1 supreme court judge not involved in an election - 30 statewide candidates involved in primary and general and 4 not involved in an election.

01/01/99-12/31/00 287 \$3,007,531.08 \$2,468,172.83 \$539,358.25

231 state legislative candidates involved in primary and general elections and 38 not involved in an election - 2 supreme court judge candidates, 1 court of appeals candidate involved in the primary election, 2 supreme court and 2 district judge candidates not involved in an election and 11 statewide candidates not involved in an election.

01/01/01-12/31/02 472 \$8,461,366.54 \$7,955,259.35 \$506,107.19

325 state legislative candidates involved in primary and general elections and 49 not involved in an election - 3 supreme court judge candidates, 2 supreme court judge candidates not involved in an election, 1 court of appeals judge candidate, 42 district judge candidates involved in the primary, 4 district judge candidates involved in primary and general, 39 statewide candidates involved in the primary and general, 7 statewide candidates not involved in an election.

01/01/03-12/31/04 325 \$4,427,486.71 \$3,690,118.04 \$737,368.67

236 state legislative candidates involved in primary and general elections and 56 not involved in an election - 2 supreme court judge candidates, 1 court of appeals judge candidate involved in the primary election, 1 supreme court candidate, 1 court of appeals judge candidate and 5 district judge candidates not involved in an election and 14 statewide candidates not involved in an election.

01/01/05-12/31/06 368 \$9,352,401.67 \$9,032,789.52 \$1,012,569.12

226 state legislative candidates involved in primary and general elections and 58 not involved in an election - 1 supreme court judge candidate, 1 court of appeals judge candidate involved in the primary election and 1 court of appeals judge candidates not involved in an election - 40 district judge candidates involved in the primary, 2 district judge candidates involved in the primary and general - 31 statewide candidates involved in the primary and general, 8 statewide candidates not involved in an election.

01/01/07-12/31/08 300 \$6,179,326.38 \$5,055,747.35 \$1,123,579.03

223 state legislative candidates involved in primary and general elections and 56 not involved in an election; 4 supreme court candidates, 1 court of appeals judge candidate and 2 district judge candidates not involved in an election; 14 statewide candidates not involved in an election.

01/01/09-12/31/10 378 \$7,392,576.25 \$7,355,132.85 \$1,161,694.92

239 state legislative candidates involved in primary and general elections, 61 not involved in an election; 3 supreme court candidates, 1 court of appeals judge candidate; 39 district judge candidates involved in the primary; 1 supreme court candidate, 1 appeals court candidate and 1 district judge candidate not involved in an election; 26 statewide candidates; 6 statewide candidates not involved in an election.

01/01/11-12/31/12 445 \$5,690,187.00 \$5,479,380.06 \$1,370,361.01

318 state legislative candidates involved in primary and general elections, 1 supreme court candidate, 2 court of appeals judge candidates, 8 statewide officeholders not involved in an election, 2 district judges not involved in an election, 115 previous candidates or officeholders who have not terminated their reporting requirements by reaching a zero balance.

01/01/13-12/31/14 457 \$14,962,056.32 \$14,588,771.12 \$1,736,701.45

232 State legislative candidates involved in primary and general elections; 3 supreme court candidates, 1 court of appeals judge candidate; 51 district judge candidates involved in the primary; 37 statewide candidates; 133 previous candidates or officeholders who have not terminated their reporting requirements by reaching a zero balance and were not involved in an election.

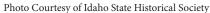
Contributions/Expenditures by Candidates (continued)

Total No.

Period Covered	Committees	*Receipts	Expenditures	Balance
01/01/15-12/31/16	412	\$6,045,234.23	\$5,617,487.59	\$2,149,820.96

237 State legislative candidates involved in primary and general elections; 7 supreme court candidates, 1 court of appeals judge candidate; 51 district judge candidates involved in the primary; 11 statewide candidates; 156 previous candidates or officeholders who have not terminated their reporting requirements by reaching a zero balance and were not involved in an election.







^{*} Receipts include beginning balance for some candidates. Source: Idaho Secretary of State, Elections Division.

Political Party Officials

Republican

Mailing Address: PO Box 2267, Boise 83701

Phone: (208) 343-6405 Web site: www.idgop.org Email: info@idgop.org

Party Chair Vacant

1st Vice Chair Mike Mathews
2nd Vice Chair Tyler Hurst
Executive Director Lyndel Strong
National Committeeman Damond Watkins
National Committeewoman Secretary Marla Lawson
Treasurer Chris Harriman

Democratic

Mailing Address: PO Box 445, Boise 83701

Phone: (208) 336-1815 Web site: www.idahodems.org Email: info@idahodems.org

Chairman Bert Marley
Vice Chair 1 Van Beechler
Vice Chair 2 Jesse Maldonado
Executive Director Dean Ferguson
National Committeeman Jerry Shriner
National Committeewoman Susan Eastlake
Treasurer A.J. Balukoff

Libertarian

Mailing Address: 1421 Dearborn Street, Caldwell 83605

Phone: (208) 459-1032 Web site: lpid.org Email: chair@lpid.org

Chairman Rob Oates

Vice Chair Mikel Hautzinger
Treasurer Cathy Smith
Secretary Dwight Zitek

Constitution

Mailing Address: PO Box 186, Coeur d'Alene, ID 83816 Phone: (208) 906.8299 Web site: www.cpidaho.org

Email: actingchairman@cpidaho.org

Chairman F.W. Whitley
Vice Chair Anthony Tomkins
Treasurer Raymond J. Writz

Secretary Vacant

Primary Election ~ **Abstract of Votes**

May 17, 2016

Issued by Lawerence Denney, Secretary of State

UNITED STATES SENATOR

	Cons	titution	Democrat	Republican
Counties	Pro-Life	Ray J. Writz	Jerry Sturgill	Mike Crapo
Ada	15	21	10,415	18,799
Adams	3	1	76	726
Bannock	8	6	1,478	4,807
Bear Lake	2	2	18	1,771
Benewah	1	0	166	542
Bingham	0	2	211	2,527
Blaine	0	1	1,644	508
Boise	1	6	107	1,241
Bonner	4	9	730	4,908
Bonneville	3	5	536	6,949
Boundary	1	4	164	1,900
Butte	1	0	26	436
Camas	0	0	14	208
Canyon	8	14	1,447	11,288
Caribou	0	1	19	1,371
Cassia	0	1	55	2,957
Clark	0	1	7	171
Clearwater	0	0	149	570
Custer	0	0	53	1,001
Elmore	1	2	300	2,663
Franklin	2	2	22	1,237
Fremont	1	2	73	2,351
Gem	5	3	163	2,168
Gooding	1	0	150	1,341
Idaho	4	2	270	2,765
Jefferson	1	7	85	3,406
Jerome	5	2	117	1,653
Kootenai	2	9	1,954	11,480
Latah	6	3	1,151	2,127
Lemhi	0	1	85	1,358
Lewis	0	0	54	546
Lincoln	0	1	52	763
Madison	3	2	57	3,899
Minidoka	2	3	83	1,705
Nez Perce	2	3	888	1,897
Oneida	0	0	16	1,091
Owyhee	0	1	56	980
Payette	2	1	143	2,277
Power	0	0	153	869
Shoshone	1	3	1,952	353
Teton	0	0	356	1,033
Twin Falls	4	7	668	6,764
Valley	0	2	204	760
Washington	0	1	104	1,467
TOTAL	89	131	26,471	119,633
Plurality	09	42	20,7/1	117,033
Percentage	40.5 %	59.5 %	100.0 %	100.0 %
1 CICCIIIage	TU.5 70	37.3 70	100.0 70	100.0 70

CHAPTER 7: Elections

Primary Election ~ Abstract of Votes (cont.)

May 17, 2016

UNITED STATES REPRESENTATIVE District 1

1		Democrat	Disti	ict i	Republican	
	Shizandra	Staniela	James	Gordon	Issac M.	Raul R.
Counties	Fox	Nikolova	Piotrowski	Counsil	Haugen	Labrador
Ada	691	469	1,820	1,355	1,109	10,233
Adams	19	15	38	85	56	610
Bannock						
Bear Lake						
Benewah	59	25	64	43	43	515
Bingham						
Blaine						
Boise	40	18	49	174	127	1,037
Bonner	188	116	396	573	560	4,024
Bonneville						
Boundary	59	19	77	154	203	1,610
Butte						
Camas						
Canyon	423	253	793	1,406	920	9,856
Caribou						
Cassia						
Clark						
Clearwater	45	23	72	57	63	502
Custer						
Elmore						
Franklin						
Fremont						
Gem	61	31	68	266	206	1,896
Gooding						
Idaho	90	47	126	288	264	2,401
Jefferson						
Jerome						
Kootenai	539	262	1,126	905	1,075	10,077
Latah	214	205	647	232	199	1,857
Lemhi						
Lewis	22	6	25	67	47	444
Lincoln						
Madison						
Minidoka						
Nez Perce	252	114	477	195	190	1,572
Oneida						
Owyhee	25	13	28	79	63	909
Payette	57	25	71	298	193	1,881
Power						
Shoshone	577	306	900	31	32	294
Teton						
Twin Falls						
Valley	41	34	125	124	83	638
Washington	26	21	52	178	172	1,212
TOTAL	3,428	2,002	6,954	6,510	5,605	51,568
Plurality			3,526			45,058
Percentage	27.7 %	16.2 %	56.2 %	10.2 %	8.8 %	81.0 %

Primary Election ∼ Abstract of Votes (cont.)

May 17, 2016

UNITED STATES REPRESENTATIVE District 2

District 2						
	Constitution	Democrat	Republican			
Counties	Anthony Tomkins	Jennifer Martinez	Lisa Marie	Mike Simpson		
Ada	13	7,526	1,768	5,825		
Adams						
Bannock	11	1,484	1,611	3,660		
Bear Lake	3	18	441	1,373		
Benewah						
Bingham	2	210	857	1,894		
Blaine	1	1,644	79	445		
Boise						
Bonner						
Bonneville	9	532	1,982	5,721		
Boundary						
Butte	0	27	139	328		
Camas	0	14	61	161		
Canyon						
Caribou	1	19	331	1,099		
Cassia	1	55	876	2,257		
Clark	1	7	47	139		
Clearwater						
Custer	0	57	396	728		
Elmore	3	306	852	2,030		
Franklin	3	23	276	1,029		
Fremont	3	71	710	1,785		
Gem						
Gooding	1	149	391	1,041		
Idaho						
Jefferson	7	82	1,136	2,618		
Jerome	7	116	506	1,266		
Kootenai						
Latah						
Lemhi	1	84	364	1,102		
Lewis						
Lincoln	1	53	186	626		
Madison	3	56	968	3,153		
Minidoka	4	84	503	1,312		
Nez Perce						
Oneida	0	17	329	828		
Owyhee						
Payette						
Power	0	162	217	695		
Shoshone						
Teton	0	362	240	841		
Twin Falls	7	658	2,176	5,160		
Valley				•		
Washington						
TOTAL	82	13,816	17,442	47,116		
Plurality				29,674		
Percentage	100.0 %	100.0 %	27.0 %	73.0 %		

Primary Election ~ Abstract of Votes (cont.) May 17, 2016

May 17, 2016							
	SUPREME COURT JUSTICE APP COUR						
To Succeed:	Roger S. Burdick	Jim Jones				Molly J. Huskey	
Counties	Roger S. Burdick	Robyn Brody	Sergio A. Gutierrez	Curt McKenzie	Clive J. Strong	Molly J. Huskey	
Ada	27,150	7,830	11,009	7,045	6,506	27,435	
Adams	658	256	118	236	136	661	
Bannock	5,900	2,284	1,151	1,693	1,221	5,836	
Bear Lake	1,669	570	122	463	361	1,657	
Benewah	560	195	119	326	99	566	
Bingham	2,779	976	405	786	784	2,783	
Blaine	2,061	881	681	228	338	2,062	
Boise	1,211	433	230	359	247	1,210	
Bonner	4,964	1,728	1,084	1,847	786	4,989	
Bonneville	6,795	2,380	1,294	2,242	1,835	6,927	
Boundary	1,739	557	240	675	337	1,736	
Butte	423	181	44	120	97	432	
Camas	211	71	28	59	43	199	
Canyon	11,478	2,483	4,784	4,749	1,925	11,939	
Caribou	1,230	430	89	390	316	1,270	
Cassia	2,919	1,371	201	637	801	2,907	
Clark	165	60	27	35	45	158	
Clearwater	711	297	108	222	152	716	
Custer	961	317	139	297	244	975	
Elmore	2,790	1,089	545	743	571	2,785	
Franklin	1,091	463	79	479	176	1,131	
Fremont	2,402	872	284	553	724	2,427	
Gem	2,133	653	454	732	476	2,153	
Gooding	1,471	476	159	374	525	1,456	
Idaho	2,640	938	505	1,026	433	2,647	
Jefferson	3,299	956	450	1,146	947	3,329	
Jerome	1,869	684	212	446	479	1,779	
Kootenai	12,111	3,975	2,094	4,675	2,242	12,137	
Latah	3,096	877	988	837	725	3,056	
Lemhi	1,244	404	122	347	452	1,235	
Lewis	600	227	80	188	108	583	
Lincoln	754	274	74	241	146	778	
Madison	3,685	1,015	473	898	1,420	3,684	
Minidoka	1,707	1,020	114	316	416	1,722	
Nez Perce	2,601	1,114	503	694	493	2,631	
Oneida	1,006	380	85	354	211	1,007	
Owyhee	970	250	185	352	170	971	
Payette	2,307	619	368	895	516	2,304	
Power	1,079	759	174	284	223	1,085	
Shoshone	2,173	856	382	690	335	2,225	
Teton	1,232	394	228	254	302	1,244	
Twin Falls	7,432	3,014	930	1,689	1,976	7,168	
Valley	899	278	306	209	229	920	
Washington	1,417	395	277	517	353	1,432	
TOTAL	135,592	45,282	31,944	41,348	30,921	136,347	
Plurality	100.000/	3,934	01.400/	07.700/	20.700/	100.000/	
Percentage	100.00%	30.30%	21.40%	27.70%	20.70%	100.00%	

Primary Election ~ Abstract of Votes (cont.) May 17, 2016


VOTING STATISTICS

	Total Number of Registered	Number Election Day	Total Number of Registered	Number of	% of Registered Voters that
Counties	Voters at Cutoff	Registrants	Voters	Ballots Cast	Voted
Ada	216,874	1,295	218,169	35,363	16.2 %
Adams	2,409	43	2,452	996	40.6 %
Bannock	40,131	282	40,413	7,547	18.7 %
Bear Lake	3,167	120	3,287	1,969	59.9 %
Benewah	4,743	31	4,774	861	18.0 %
Bingham	19,483	102	19,585	3,320	17.0 %
Blaine	11,398	168	11,566	2,962	25.6 %
Boise	4,307	115	4,422	1,693	38.3 %
Bonner	22,064	329	22,393	7,292	32.6 %
Bonneville	46,747	251	46,998	8,975	19.1 %
Boundary	5,497	161	5,658	2,550	45.1 %
Butte	1,480	21	1,501	607	40.4 %
Camas	639	21	660	274	41.5 %
Canyon	80,182	610	80,792	15,235	18.9 %
Caribou	3,524	83	3,607	1,478	41.0 %
Cassia	9,184	129	9,313	3,389	36.4 %
Clark	352	3	355	190	53.5 %
Clearwater	4,315	8	4,323	949	22.0 %
Custer	2,697	65	2,762	1,277	46.2 %
Elmore	9,488	209	9,697	3,630	37.4 %
Franklin	6,010	37	6,047	1,418	23.4 %
Fremont	6,426	104	6,530	2,704	41.4 %
Gem	8,838	146	8,984	2,781	31.0 %
Gooding	5,889	58	5,947	1,766	29.7 %
Idaho	9,292	71	9,363	3,894	41.6 %
Jefferson	12,913	120	13,033	4,165	32.0 %
Jerome	7,518	83	7,601	2,105	27.7 %
Kootenai	70,129	465	70,594	15,858	22.5 %
Latah	20,356	230	20,586	4,465	21.7 %
Lemhi	4,671	43	4,714	1,704	36.1 %
Lewis	1,972	46	2,018	727	36.0 %
Lincoln	1,923	86	2,009	966	48.1 %
Madison	16,293	281	16,574	4,480	27.0 %
Minidoka	7,476	72	7,548	2,029	26.9 %
Nez Perce	19,166	118	19,284	3,310	17.2 %
Oneida	2,406	84	2,490	1,310	52.6 %
Owyhee	4,510	63	4,573	1,198	26.2 %
Payette	9,993	87	10,080	2,830	28.1 %
Power	3,233	48	3,281	1,385	42.2 %
Shoshone	6,271	355	6,626	3,558	53.7 %
Teton	5,496	76	5,572	1,724	30.9 %
Twin Falls	32,763	538	33,301	8,822	26.5 %
Valley	5,775	25	5,800	1,179	20.3 %
Washington	4,894	69	4,963	1,871	37.7 %
TOTAL	762,894	7,351	770,245	176,806	23.0 %



Union Pacific Mainline Depot

Photo Courtesy of Jeff Harvey



Guffey Bridge

Photo Courtesy of Laura Weston



PRESIDENT OF THE UNITED STATES

		KESIDENI OF IH	1	1
	IND	DEM	CON	IND
Counties	Darrell L. Castle	Hillary Rodham Clinton	Scott Copeland	Rocky De La Fuente
Ada	1,019	75,677	481	349
Adams	12	415	11	7
Bannock	240	10,342	125	80
Bear Lake	22	255	15	2
Benewah	30	770	17	10
Bingham	144	2,924	73	34
Blaine	35	6,416	23	20
Boise	22	777	13	7
Bonner	116	5,819	84	33
Bonneville	272	8,930	169	87
Boundary	33	933	29	7
Butte	4	160	4	2
Camas	6	110	2	0
Canyon	433	16,883	261	175
Caribou	20	271	14	4
Cassia	56	1,036	28	17
Clark	4	44	4	0
Clearwater	18	704	8	12
Custer	12	427	9	9
Elmore	50	1,814	33	21
Franklin	112	385	38	4
Fremont	36	651	30	8
Gem	41	1,229	30	17
Gooding	42	930	27	16
Idaho	57	1,196	47	14
Jefferson	101	976	50	19
Jerome	46	1,329	27	16
Kootenai	372	16,264	210	86
Latah	320	8,093	73	49
Lemhi	19	733	16	9
Lewis	18	270	6	2
Lincoln	18	360	6	6
Madison	136	1,201	43	16
Minidoka	47	1,167	26	32
Nez Perce	119	4,828	74	41
Oneida	23	184	18	1
Owyhee	22	591	9	8
Payette	42	1,507	29	17
Power	19	699	12	11
Shoshone	45	1,384	22	12
Teton	27	2,159	5	7
Twin Falls	142	6,233	120	83
Valley	26	1,913	13	14
Washington	25	776	22	9
TOTAL	4,403	189,765	2,356	1,373
Plurality	1,100	107,700	2,000	1,0/0
Percentage	0.6%	27.5%	0.3%	0.2%

PRESIDENT OF THE UNITED STATES (cont.)

Counties Gary Johnson Evan McMullin McMullin Stein Donald J. Trump Ada 9,984 11,226 3,138 93,752 Adams 83 80 19 1,556 Bannock 1,471 3,449 518 17,180 Bear Lake 54 366 11 2,203 Benewah 151 61 42 3,103 Bingham 417 2,002 124 10,907 Blaine 424 289 176 3,340 Boise 173 112 35 2,673 Boise 173 112 35 2,673 Bonneville 1,634 6,022 399 26,699 Boundary 161 130 80 3,789 Butte 25 114 7 914 Cams 23 33 6 410 Camsa 23 33 6 410 Carbou 64 372 15		LIB IND IND REP				
Counties Johnson McMullin Stein Trump Ada 9,984 11,226 3,138 93,752 Adams 83 80 19 1,556 Bannock 1,471 3,449 518 17,180 Bear Lake 54 366 11 2,203 Benewah 151 61 42 3,103 Bingham 417 2,002 124 10,907 Blaine 424 289 176 3,340 Boise 173 112 35 2,673 Bonneville 1,634 6,022 399 26,699 Boundary 161 130 80 3,789 Butte 25 114 7 914 Camas 23 33 6 40 Camyon 2,778 4,216 797 47,222 Caribou 64 372 15 2,275 Casia 202 853 3						
Ada 9,984 11,226 3,138 93,752 Adams 83 80 19 1,556 Bannock 1,471 3,449 518 17,180 Bear Lake 54 366 11 2,203 Benewah 151 61 42 3,103 Bingham 417 2,002 124 10,907 Blaine 424 289 176 3,340 Boise 173 112 35 2,673 Bonner 762 372 396 13,343 Bonneville 1,634 6,022 399 26,699 Butte 25 114 7 914 Camso 23 33 6 410 Camso 2,778 4,216 797 47,222 Carsiou 64 372 15 2,275 Carsiou 64 372 15 2,275 Cassia 202 853 37	Counties					
Adams 83 80 19 1,556 Bannock 1,471 3,449 518 17,180 Bear Lake 54 366 11 2,203 Benewah 151 61 42 3,103 Bingham 417 2,002 124 10,907 Blaine 424 289 176 3,340 Boise 173 112 35 2,673 Bonner 762 372 396 13,343 Bonner 762 372 396 13,343 Bonner 161 130 80 3,789 Butte 25 114 7 914 Camas 23 33 6 410 Camas 23 33 6 410 Camas 23 33 6 410 Cambou 64 372 15 2,275 Cassia 202 853 37 5,949 <					*	
Bannock 1,471 3,449 518 17,180 Bear Lake 54 366 11 2,203 Benewah 151 61 42 3,103 Bingham 417 2,002 124 10,907 Blaine 424 289 176 3,340 Boise 173 112 35 2,673 Bonner 762 372 396 13,343 Bonnerille 1,634 6,022 399 26,699 Boundary 161 130 80 3,789 Butte 25 114 7 914 Camson 2,778 4,216 797 47,222 Caribou 64 372 15 2,275 Cassia 202 853 37 5,949 Clark 4 23 1 203 Clearwater 97 72 38 2,852 Custer 67 82 30		,		,	· ·	
Bear Lake 54 366 11 2,203 Benewah 151 61 42 3,103 Binigham 417 2,002 124 10,907 Blaine 424 289 176 3,340 Boise 173 112 35 2,673 Bonner 762 372 396 13,343 Bonneville 1,634 6,022 399 26,699 Boundary 161 130 80 3,789 Butte 25 114 7 914 Camas 23 33 6 410 Camas 23 33 6 410 Camyon 2,778 4,216 797 47,222 Caribou 64 372 15 2,275 Cassia 202 853 37 5,949 Clark 4 23 1 203 Clearwater 67 82 30 1,777						
Benewah 151 61 42 3,103 Bingham 417 2,002 124 10,907 Blaine 424 289 176 3,340 Boise 173 112 35 2,673 Bonner 762 372 396 13,343 Bonneville 1,634 6,022 399 26,699 Boundary 161 130 80 3,789 Butte 25 114 7 914 Camas 23 33 6 410 Canyon 2,778 4,216 797 47,222 Caribou 64 372 15 2,275 Cassia 202 853 37 5,949 Clark 4 23 1 203 Clear der 97 72 38 2,852 Custer 67 82 30 1,777 Elmore 332 376 77 5,816		*	*		· ·	
Bingham 417 2,002 124 10,907 Blaine 424 289 176 3,340 Boise 173 112 35 2,673 Bonner 762 372 396 13,343 Bonneville 1,634 6,022 399 26,699 Boundary 161 130 80 3,789 Butte 25 114 7 914 Camas 23 33 6 410 Camyon 2,778 4,216 797 47,222 Caribou 64 372 15 2,275 Cassia 202 853 37 5,949 Clark 4 23 1 203 Clark 4 23 1 203 Clark 4 23 1 203 Clarwater 97 72 38 2,852 Custer 67 82 30 1,777						
Blaine 424 289 176 3,340 Boise 173 112 35 2,673 Bonner 762 372 396 13,343 Bonneville 1,634 6,022 399 26,699 Boundary 161 130 80 3,789 Butte 25 114 7 914 Camas 23 33 6 410 Canyon 2,778 4,216 797 47,222 Caribou 64 372 15 2,275 Cassia 202 853 37 5,949 Clark 4 23 1 203 Clearwater 97 72 38 2,852 Custer 67 82 30 1,777 Elmore 332 376 77 5,816 Franklin 117 912 30 3,901 Fremont 127 751 20 4,090					· ·	
Boise 173 112 35 2,673 Bonner 762 372 396 13,343 Bonneville 1,634 6,022 399 26,699 Boundary 161 130 80 3,789 Butte 25 114 7 914 Camson 2,778 4,216 797 47,222 Caribou 64 372 15 2,275 Cassia 202 853 37 5,949 Clark 4 23 1 203 Clearwater 97 72 38 2,852 Custer 67 82 30 1,777 Elmore 332 376 77 5,816 Franklin 117 912 30 3,901 Fremont 127 751 20 4,090 Gem 241 357 57 5,980 Gooding 110 293 30 3,743 <td></td> <td></td> <td>,</td> <td>·</td> <td>· ·</td>			,	·	· ·	
Bonner 762 372 396 13,343 Bonneville 1,634 6,022 399 26,699 Boundary 161 130 80 3,789 Butte 25 114 7 914 Cams 23 33 6 410 Caryon 2,778 4,216 797 47,222 Caribou 64 372 15 2,275 Cassia 202 853 37 5,949 Clark 4 23 1 203 Clearwater 97 72 38 2,852 Custer 67 82 30 1,777 Elmore 332 376 77 5,816 Franklin 117 912 30 3,901 Fremont 127 751 20 4,090 Gem 241 357 57 5,980 Gooding 110 293 30 3,743						
Bonneville Boundary 1,634 6,022 399 26,699 Boundary 161 130 80 3,789 Butte 25 114 7 914 Camas 23 33 6 410 Canyon 2,778 4,216 797 47,222 Caribou 64 372 15 2,275 Cassia 202 853 37 5,949 Clark 4 23 1 203 Clearwater 97 72 38 2,852 Custer 67 82 30 1,777 Elmore 332 376 77 5,816 Franklin 117 912 30 3,901 Fremont 127 751 20 4,090 Gem 241 357 57 5,980 Gooding 110 293 30 3,743 Idaho 254 165 52 6,441 <td></td> <td></td> <td></td> <td></td> <td></td>						
Boundary Butte 161 130 80 3,789 Butte 25 114 7 914 Camas 23 33 6 410 Canyon 2,778 4,216 797 47,222 Caribou 64 372 15 2,275 Cassia 202 853 37 5,949 Clark 4 23 1 203 Clearwater 97 72 38 2,852 Custer 67 82 30 1,777 Elmore 332 376 77 5,816 Franklin 117 912 30 3,901 Fremont 127 751 20 4,090 Gem 241 357 57 5,980 Gooding 110 293 30 3,743 Idaho 254 1,65 52 6,441 Jafferson 274 1,560 55 8,436	7	• •			· ·	
Butte 25 114 7 914 Camas 23 33 6 410 Caryon 2,778 4,216 797 47,222 Caribou 64 372 15 2,275 Cassia 202 853 37 5,949 Clark 4 23 1 203 Clearwater 97 72 38 2,852 Custer 67 82 30 1,777 Elmore 332 376 77 5,816 Franklin 117 912 30 3,901 Fremont 127 751 20 4,090 Gem 241 357 57 5,980 Gooding 110 293 30 3,743 Idaho 254 165 52 6,441 Jefferson 274 1,560 55 8,436 Jerome 218 419 52 4,644					,	
Camas 23 33 6 410 Canyon 2,778 4,216 797 47,222 Caribou 64 372 15 2,275 Cassia 202 853 37 5,949 Clark 4 23 1 203 Clearwater 97 72 38 2,852 Custer 67 82 30 1,777 Elmore 332 376 77 5,816 Franklin 117 912 30 3,901 Fremont 127 751 20 4,900 Gem 241 357 57 5,980 Gooding 110 293 30 3,743 Idaho 254 165 52 6,441 Jefferson 274 1,560 55 8,436 Jerome 218 419 52 4,644 Kootenai 2,604 1,557 744 44,449	•	-			· ·	
Canyon 2,778 4,216 797 47,222 Caribou 64 372 15 2,275 Cassia 202 853 37 5,949 Clark 4 23 1 203 Clearwater 97 72 38 2,852 Custer 67 82 30 1,777 Elmore 332 376 77 5,816 Franklin 117 912 30 3,901 Fremont 127 751 20 4,090 Gem 241 357 57 5,980 Gooding 110 293 30 3,743 Idaho 254 165 52 6,441 Jefferson 274 1,560 55 8,436 Jerome 218 419 52 4,644 Kootenai 2,604 1,557 744 44,449 Latah 1,197 696 463 7,2						
Caribou 64 372 15 2,275 Cassia 202 853 37 5,949 Clark 4 23 1 203 Clearwater 97 72 38 2,852 Custer 67 82 30 1,777 Elmore 332 376 77 5,816 Franklin 117 912 30 3,901 Fremont 127 751 20 4,090 Gem 241 357 57 5,980 Gooding 110 293 30 3,743 Idaho 254 165 52 6,441 Jefferson 274 1,560 55 8,436 Jerome 218 419 52 4,644 Kootenai 2,604 1,557 744 44,449 Latah 1,197 696 463 7,265 Lemhi 138 139 31 3,011		-		· ·		
Cassia 202 853 37 5,949 Clark 4 23 1 203 Clearwater 97 72 38 2,852 Custer 67 82 30 1,777 Elmore 332 376 77 5,816 Franklin 117 912 30 3,901 Fremont 127 751 20 4,090 Gem 241 357 57 5,980 Gooding 110 293 30 3,743 Idaho 254 165 52 6,441 Jefferson 274 1,560 55 8,436 Jerome 218 419 52 4,644 Kootenai 2,604 1,557 744 44,449 Latah 1,197 696 463 7,265 Lemhi 138 139 31 3,011 Lewis 62 17 13 1,202	•	·	*			
Clark 4 23 1 203 Clearwater 97 72 38 2,852 Custer 67 82 30 1,777 Elmore 332 376 77 5,816 Franklin 117 912 30 3,901 Fremont 127 751 20 4,090 Gem 241 357 57 5,980 Gooding 110 293 30 3,743 Idaho 254 165 52 6,441 Jefferson 274 1,560 55 8,436 Jerome 218 419 52 4,644 Kootenai 2,604 1,557 744 44,449 Latah 1,197 696 463 7,265 Lemhi 138 139 31 3,011 Lewis 62 17 13 1,202 Lincoln 54 102 18 1,184				-		
Clearwater 97 72 38 2,852 Custer 67 82 30 1,777 Elmore 332 376 77 5,816 Franklin 117 912 30 3,901 Fremont 127 751 20 4,090 Gem 241 357 57 5,980 Gooding 110 293 30 3,743 Idaho 254 165 52 6,441 Jefferson 274 1,560 55 8,436 Jerome 218 419 52 4,644 Kotenai 2,604 1,557 744 44,449 Latah 1,197 696 463 7,265 Lemhi 138 139 31 3,011 Lewis 62 17 13 1,202 Lincoln 54 102 18 1,184 Madison 612 4,669 69 8,94					ŕ	
Custer 67 82 30 1,777 Elmore 332 376 77 5,816 Franklin 117 912 30 3,901 Fremont 127 751 20 4,090 Gem 241 357 57 5,980 Gooding 110 293 30 3,743 Idaho 254 165 52 6,441 Jefferson 274 1,560 55 8,436 Jerome 218 419 52 4,644 Kootenai 2,604 1,557 744 44,449 Latah 1,197 696 463 7,265 Lemhi 138 139 31 3,011 Lewis 62 17 13 1,202 Lincoln 54 102 18 1,184 Madison 612 4,669 69 8,941 Minidoka 207 463 41 4,8		-				
Elmore 332 376 77 5,816 Franklin 117 912 30 3,901 Fremont 127 751 20 4,090 Gem 241 357 57 5,980 Gooding 110 293 30 3,743 Idaho 254 165 52 6,441 Jefferson 274 1,560 55 8,436 Jerome 218 419 52 4,644 Kootenai 2,604 1,557 744 44,449 Latah 1,197 696 463 7,265 Lemhi 138 139 31 3,011 Lewis 62 17 13 1,202 Lincoln 54 102 18 1,184 Madison 612 4,669 69 8,941 Minidoka 207 463 41 4,887 Nez Perce 879 352 203 10,699 Oneida 37 271 3 1,531 Owyhee 108 108 26 3,052 Payette 247 314 59 6,489 Power 92 233 26 1,666 Shoshone 219 87 54 3,297 Teton 184 327 99 2,167 Twin Falls 1,076 2,065 Washington 138 175 26 3,283 TOTAL 28,331 46,476 8,496 409,055 Plurality					ŕ	
Franklin 117 912 30 3,901 Fremont 127 751 20 4,090 Gem 241 357 57 5,980 Gooding 110 293 30 3,743 Idaho 254 165 52 6,441 Jefferson 274 1,560 55 8,436 Jerome 218 419 52 4,644 Kootenai 2,604 1,557 744 44,449 Latah 1,197 696 463 7,265 Lemhi 138 139 31 3,011 Lewis 62 17 13 1,202 Lincoln 54 102 18 1,184 Madison 612 4,669 69 8,941 Minidoka 207 463 41 4,887 Nez Perce 879 352 203 10,699 Oneida 37 271 3 <t< td=""><td></td><td></td><td></td><td></td><td>· · · · · · · · · · · · · · · · · · ·</td></t<>					· · · · · · · · · · · · · · · · · · ·	
Fremont 127 751 20 4,090 Gem 241 357 57 5,980 Gooding 110 293 30 3,743 Idaho 254 165 52 6,441 Jefferson 274 1,560 55 8,436 Jerome 218 419 52 4,644 Kootenai 2,604 1,557 744 44,449 Latah 1,197 696 463 7,265 Lemhi 138 139 31 3,011 Lewis 62 17 13 1,202 Lincoln 54 102 18 1,184 Madison 612 4,669 69 8,941 Minidoka 207 463 41 4,887 Nez Perce 879 352 203 10,699 Oneida 37 271 3 1,531 Owyhee 108 108 26						
Gem 241 357 57 5,980 Gooding 110 293 30 3,743 Idaho 254 165 52 6,441 Jefferson 274 1,560 55 8,436 Jerome 218 419 52 4,644 Kootenai 2,604 1,557 744 44,449 Latah 1,197 696 463 7,265 Lemhi 138 139 31 3,011 Lewis 62 17 13 1,202 Lincoln 54 102 18 1,184 Madison 612 4,669 69 8,941 Minidoka 207 463 41 4,887 Nez Perce 879 352 203 10,699 Oneida 37 271 3 1,531 Owyhee 108 108 26 3,052 Payette 247 314 59					ŕ	
Gooding 110 293 30 3,743 Idaho 254 165 52 6,441 Jefferson 274 1,560 55 8,436 Jerome 218 419 52 4,644 Kootenai 2,604 1,557 744 44,449 Latah 1,197 696 463 7,265 Lemhi 138 139 31 3,011 Lewis 62 17 13 1,202 Lincoln 54 102 18 1,184 Madison 612 4,669 69 8,941 Minidoka 207 463 41 4,887 Nez Perce 879 352 203 10,699 Oneida 37 271 3 1,531 Owyhee 108 108 26 3,052 Payette 247 314 59 6,489 Power 92 233 26 <td< td=""><td></td><td>·</td><td></td><td></td><td>· ·</td></td<>		·			· ·	
Idaho 254 165 52 6,441 Jefferson 274 1,560 55 8,436 Jerome 218 419 52 4,644 Kootenai 2,604 1,557 744 44,449 Latah 1,197 696 463 7,265 Lemhi 138 139 31 3,011 Lewis 62 17 13 1,202 Lincoln 54 102 18 1,184 Madison 612 4,669 69 8,941 Minidoka 207 463 41 4,887 Nez Perce 879 352 203 10,699 Oneida 37 271 3 1,531 Owyhee 108 108 26 3,052 Payette 247 314 59 6,489 Power 92 233 26 1,666 Shoshone 219 87 54 <td< td=""><td></td><td>·</td><td></td><td></td><td></td></td<>		·				
Jefferson 274 1,560 55 8,436 Jerome 218 419 52 4,644 Kootenai 2,604 1,557 744 44,449 Latah 1,197 696 463 7,265 Lemhi 138 139 31 3,011 Lewis 62 17 13 1,202 Lincoln 54 102 18 1,184 Madison 612 4,669 69 8,941 Minidoka 207 463 41 4,887 Nez Perce 879 352 203 10,699 Oneida 37 271 3 1,531 Owyhee 108 108 26 3,052 Payette 247 314 59 6,489 Power 92 233 26 1,666 Shoshone 219 87 54 3,297 Teton 184 327 99 <td< td=""><td>Gooding</td><td>_</td><td>293</td><td>30</td><td>3,743</td></td<>	Gooding	_	293	30	3,743	
Jerome 218 419 52 4,644 Kootenai 2,604 1,557 744 44,449 Latah 1,197 696 463 7,265 Lemhi 138 139 31 3,011 Lewis 62 17 13 1,202 Lincoln 54 102 18 1,184 Madison 612 4,669 69 8,941 Minidoka 207 463 41 4,887 Nez Perce 879 352 203 10,699 Oneida 37 271 3 1,531 Owyhee 108 108 26 3,052 Payette 247 314 59 6,489 Power 92 233 26 1,666 Shoshone 219 87 54 3,297 Teton 184 327 99 2,167 Twin Falls 1,076 2,065 326						
Kootenai 2,604 1,557 744 44,449 Latah 1,197 696 463 7,265 Lemhi 138 139 31 3,011 Lewis 62 17 13 1,202 Lincoln 54 102 18 1,184 Madison 612 4,669 69 8,941 Minidoka 207 463 41 4,887 Nez Perce 879 352 203 10,699 Oneida 37 271 3 1,531 Owyhee 108 108 26 3,052 Payette 247 314 59 6,489 Power 92 233 26 1,666 Shoshone 219 87 54 3,297 Teton 184 327 99 2,167 Twin Falls 1,076 2,065 326 19,828 Valley 230 194 53			,		8,436	
Latah 1,197 696 463 7,265 Lemhi 138 139 31 3,011 Lewis 62 17 13 1,202 Lincoln 54 102 18 1,184 Madison 612 4,669 69 8,941 Minidoka 207 463 41 4,887 Nez Perce 879 352 203 10,699 Oneida 37 271 3 1,531 Owyhee 108 108 26 3,052 Payette 247 314 59 6,489 Power 92 233 26 1,666 Shoshone 219 87 54 3,297 Teton 184 327 99 2,167 Twin Falls 1,076 2,065 326 19,828 Valley 230 194 53 2,906 Washington 138 175 26 <t< td=""><td>Jerome</td><td>218</td><td>419</td><td>52</td><td>4,644</td></t<>	Jerome	218	419	52	4,644	
Lemhi 138 139 31 3,011 Lewis 62 17 13 1,202 Lincoln 54 102 18 1,184 Madison 612 4,669 69 8,941 Minidoka 207 463 41 4,887 Nez Perce 879 352 203 10,699 Oneida 37 271 3 1,531 Owyhee 108 108 26 3,052 Payette 247 314 59 6,489 Power 92 233 26 1,666 Shoshone 219 87 54 3,297 Teton 184 327 99 2,167 Twin Falls 1,076 2,065 326 19,828 Valley 230 194 53 2,906 Washington 138 175 26 3,283 TOTAL 28,331 46,476 8,496		,	*			
Lewis 62 17 13 1,202 Lincoln 54 102 18 1,184 Madison 612 4,669 69 8,941 Minidoka 207 463 41 4,887 Nez Perce 879 352 203 10,699 Oneida 37 271 3 1,531 Owyhee 108 108 26 3,052 Payette 247 314 59 6,489 Power 92 233 26 1,666 Shoshone 219 87 54 3,297 Teton 184 327 99 2,167 Twin Falls 1,076 2,065 326 19,828 Valley 230 194 53 2,906 Washington 138 175 26 3,283 TOTAL 28,331 46,476 8,496 409,055 Plurality 219,290 219,290 <t< td=""><td>Latah</td><td>1,197</td><td>696</td><td>463</td><td>7,265</td></t<>	Latah	1,197	696	463	7,265	
Lincoln 54 102 18 1,184 Madison 612 4,669 69 8,941 Minidoka 207 463 41 4,887 Nez Perce 879 352 203 10,699 Oneida 37 271 3 1,531 Owyhee 108 108 26 3,052 Payette 247 314 59 6,489 Power 92 233 26 1,666 Shoshone 219 87 54 3,297 Teton 184 327 99 2,167 Twin Falls 1,076 2,065 326 19,828 Valley 230 194 53 2,906 Washington 138 175 26 3,283 TOTAL 28,331 46,476 8,496 409,055 Plurality	Lemhi	138	139	31	3,011	
Madison 612 4,669 69 8,941 Minidoka 207 463 41 4,887 Nez Perce 879 352 203 10,699 Oneida 37 271 3 1,531 Owyhee 108 108 26 3,052 Payette 247 314 59 6,489 Power 92 233 26 1,666 Shoshone 219 87 54 3,297 Teton 184 327 99 2,167 Twin Falls 1,076 2,065 326 19,828 Valley 230 194 53 2,906 Washington 138 175 26 3,283 TOTAL 28,331 46,476 8,496 409,055 Plurality 219,290 219,290 219,290	Lewis	62	17	13	1,202	
Minidoka 207 463 41 4,887 Nez Perce 879 352 203 10,699 Oneida 37 271 3 1,531 Owyhee 108 108 26 3,052 Payette 247 314 59 6,489 Power 92 233 26 1,666 Shoshone 219 87 54 3,297 Teton 184 327 99 2,167 Twin Falls 1,076 2,065 326 19,828 Valley 230 194 53 2,906 Washington 138 175 26 3,283 TOTAL 28,331 46,476 8,496 409,055 Plurality 219,290 219,290 219,290	Lincoln	54	102	18	1,184	
Nez Perce 879 352 203 10,699 Oneida 37 271 3 1,531 Owyhee 108 108 26 3,052 Payette 247 314 59 6,489 Power 92 233 26 1,666 Shoshone 219 87 54 3,297 Teton 184 327 99 2,167 Twin Falls 1,076 2,065 326 19,828 Valley 230 194 53 2,906 Washington 138 175 26 3,283 TOTAL 28,331 46,476 8,496 409,055 Plurality 219,290 219,290 219,290	Madison	612	4,669	69	8,941	
Oneida 37 271 3 1,531 Owyhee 108 108 26 3,052 Payette 247 314 59 6,489 Power 92 233 26 1,666 Shoshone 219 87 54 3,297 Teton 184 327 99 2,167 Twin Falls 1,076 2,065 326 19,828 Valley 230 194 53 2,906 Washington 138 175 26 3,283 TOTAL 28,331 46,476 8,496 409,055 Plurality 219,290	Minidoka	207	463	41	4,887	
Owyhee 108 108 26 3,052 Payette 247 314 59 6,489 Power 92 233 26 1,666 Shoshone 219 87 54 3,297 Teton 184 327 99 2,167 Twin Falls 1,076 2,065 326 19,828 Valley 230 194 53 2,906 Washington 138 175 26 3,283 TOTAL 28,331 46,476 8,496 409,055 Plurality 219,290	Nez Perce	879	352	203	10,699	
Payette 247 314 59 6,489 Power 92 233 26 1,666 Shoshone 219 87 54 3,297 Teton 184 327 99 2,167 Twin Falls 1,076 2,065 326 19,828 Valley 230 194 53 2,906 Washington 138 175 26 3,283 TOTAL 28,331 46,476 8,496 409,055 Plurality 219,290	Oneida	37	271	3	1,531	
Power 92 233 26 1,666 Shoshone 219 87 54 3,297 Teton 184 327 99 2,167 Twin Falls 1,076 2,065 326 19,828 Valley 230 194 53 2,906 Washington 138 175 26 3,283 TOTAL 28,331 46,476 8,496 409,055 Plurality 219,290	Owyhee	108	108	26	3,052	
Shoshone 219 87 54 3,297 Teton 184 327 99 2,167 Twin Falls 1,076 2,065 326 19,828 Valley 230 194 53 2,906 Washington 138 175 26 3,283 TOTAL 28,331 46,476 8,496 409,055 Plurality 219,290	Payette	247	314	59	6,489	
Teton 184 327 99 2,167 Twin Falls 1,076 2,065 326 19,828 Valley 230 194 53 2,906 Washington 138 175 26 3,283 TOTAL 28,331 46,476 8,496 409,055 Plurality 219,290	Power	92	233	26	1,666	
Twin Falls 1,076 2,065 326 19,828 Valley 230 194 53 2,906 Washington 138 175 26 3,283 TOTAL 28,331 46,476 8,496 409,055 Plurality 219,290	Shoshone	219	87	54	3,297	
Twin Falls 1,076 2,065 326 19,828 Valley 230 194 53 2,906 Washington 138 175 26 3,283 TOTAL 28,331 46,476 8,496 409,055 Plurality 219,290	Teton	184	327	99	2,167	
Valley 230 194 53 2,906 Washington 138 175 26 3,283 TOTAL 28,331 46,476 8,496 409,055 Plurality 219,290	Twin Falls	1,076	2,065	326	· · · · · · · · · · · · · · · · · · ·	
Washington 138 175 26 3,283 TOTAL 28,331 46,476 8,496 409,055 Plurality 219,290					· · · · · · · · · · · · · · · · · · ·	
TOTAL 28,331 46,476 8,496 409,055 Plurality 219,290	,	138		26	· · · · · · · · · · · · · · · · · · ·	
Plurality 219,290						
					· ·	
	Percentage	4.1%	6.7%	1.2%	59.2%	

General Election ~ **Abstract of Votes**

November 8, 2016

Issued by Lawerence Denney, Secretary of State

UNITED STATES SENATOR

	REP	DEM	CON
Counties	Mike Crapo	Jerry Sturgill	Ray J. Writz
Ada	104,650	72,847	9,646
Adams	1,463	459	202
Bannock	19,883	11,585	2,181
Bear Lake	2,415	291	208
Benewah	3,103	746	293
Bingham	12,114	2,997	1,401
Blaine	4,562	5,961	226
Boise	2,497	860	391
Bonner	13,908	5,767	1,029
Bonneville	31,093	9,158	3,229
Boundary	3,961	920	274
Butte	948	185	100
Camas	414	126	36
Canyon	50,006	17,007	5,242
Caribou	2,450	350	234
Cassia	6,418	1,011	721
Clark	225	32	23
Clearwater	2,865	711	158
Custer	1,693	429	253
Elmore	6,059	1,752	610
Franklin	4,682	441	365
Fremont	4,521	692	498
Gem	5,779	1,378	694
Gooding	3,834	958	399
Idaho	6,272	1,247	594
Jefferson	9,120	1,196	1,067
Jerome	4,931	1,253	574
Kootenai	47,636	15,365	2,945
Latah	9,626	8,050	645
Lemhi	3,013	723	309
Lewis	1,239	257	102
Lincoln	1,263	354	123
Madison	12,826	1,473	1,117
Minidoka	5,067	1,108	591
Nez Perce	12,188	4,621	560
Oneida	1,719	206	133
Owyhee	2,909	581	344
Payette	6,480	1,549	600
Power	1,942	686	162
Shoshone	3,463	1,477	205
Teton	2,659	2,156	170
Twin Falls	20,701	6,559	2,452
Valley	3,202	1,883	240
Washington	3,218	842	331
TOTAL	449,017	188,249	41,677
Plurality	260,768		
Percentage	65.1 %	27.3 %	6.0 %

	UNITED STATES REPRESENTATIVE DISTRICT 1		UNITED STATES REPRESENTATIVE DISTRICT 2			
	REP	DEM	WRITE IN	DEM	REP	CON
Counties	Raul R. Labrador	James Piotrowski	Pro-Life	Jennifer Martinez	Mike Simpson	Anthony Tomkins
Ada	65,546	33,138	12	44,551	45,231	4,786
Adams	1,534	609	0			
Bannock				11,671	19,311	2,463
Bear Lake			_	322	2,375	218
Benewah	3,114	1,002	0			
Bingham				3,049	11,578	1,783
Blaine	0.500	1 150	0	5,640	4,820	241
Boise	2,599	1,158	0			
Bonner	13,617	6,800	0	0.600	20.652	2.746
Bonneville	2.050	1 140	0	8,699	30,653	3,746
Boundary	3,958	1,149	0	170	041	110
Butte Camas				170 125	941 416	113 40
Canyon	50,174	21,831	14	123	410	40
Caribou	30,174	21,031	14	354	2,399	248
Cassia				1,091	6,135	870
Clark				38	212	27
Clearwater	2,740	962	0	30	212	27
Custer	2,7 10	702	Ü	413	1,628	297
Elmore				1,858	5,842	615
Franklin				477	4,590	371
Fremont				735	4,351	593
Gem	5,893	1,967	3		ĺ	
Gooding		,		1,000	3,676	490
Idaho	6,406	1,701	0			
Jefferson				1,249	8,765	1,276
Jerome				1,320	4,710	663
Kootenai	46,330	18,880	0			
Latah	9,075	9,073	0			
Lemhi				716	2,940	356
Lewis	1,217	374	0			
Lincoln				376	1,221	137
Madison				1,469	12,473	1,295
Minidoka	11.160	= 000		1,221	4,785	713
Nez Perce	11,162	5,990	0	000	1.650	165
Oneida	0.007	0.41	1	223	1,653	165
Owyhee	3,027	841	1			
Payette Power	6,392	2,227	23	606	1 005	100
	2 104	1 007	0	696	1,885	198
Shoshone Teton	3,194	1,887	0	2,182	2,605	184
Twin Falls				6,295	20,097	
Valley	3,003	2,324	0	0,273	20,077	3,117
Washington	3,271	2,324 1,139	0			
TOTAL	242,252	113,052	53	95,940	205,292	25,005
Plurality	242,199	110,002		70,710	109,352	20,000
Percentage	35.1 %	31.8%	0.0%	29.4%	62.9%	7.7%

VOTING STATISTICS

Ada		Total Number of Registered	Number Election Day	Total Number of Registered	Number of	% of Registered Voters that Voted
Adams 2,527 320 2,847 2,237 78.6 % Bannock 41,309 6,546 47,855 34,388 72.7 % Bear Lake 3,318 340 3,658 3,048 83.3 % Benewah 4,966 480 5,446 4,320 79.3 % Bingham 19,283 2,792 22,075 16,965 76.9 % Blaine 12,032 2,034 14,066 11,073 78.7 % Boise 4,494 453 4,947 3,879 78.4 % Bonneville 94,055 8,965 58,020 45,024 77.6 % Boundary 5,858 553 6,411 5,348 83.4 % Butte 1,478 129 1,607 1,265 78.7 % Camsa 673 74 747 610 81.7 % Camsa 673 74 747 610 81.7 % Carbou 3,573 413 3,986 3,101 77.8 %						
Bannock 41,309 6,546 47,855 34,388 72.7 % Bear Lake 3,318 340 3,658 3,048 83.3 % Benewah 4,966 480 5,446 4,320 79.3 % Bingham 19,283 2,792 22,075 16,965 76.9 % Blaine 12,032 2,034 14,066 11,073 78.7 % Boise 4,494 453 4,947 3,879 78.4 % Bonner 23,767 2,993 26,760 21,586 80.7 % Bonneville 49,055 8,965 58,020 45,024 77.6 % Boundary 5,858 553 6,411 5,348 83.4 % Butte 1,478 129 1,607 1,265 78.7 % Cams 673 74 747 610 81.7 % Cambourd 84,351 17,056 101,407 74,648 73.6 % Caribou 3,573 413 3,986 3,101		· /	,	,	*	
Bear Lake 3,318 340 3,658 3,048 83.3 % Benewah 4,966 480 5,446 4,320 79.3 % Bingham 19,283 2,792 22,075 16,965 76.9 % Blaine 12,032 2,034 14,066 11,073 78.7 % Boise 4,494 453 4,947 3,879 78.4 % Bonner 23,767 2,993 26,760 21,586 80.7 % Bonnerlle 49,055 8,965 58,020 45,024 77.6 % 80.7 % Boundary 5,858 553 6,411 5,348 83.4 % 83.4 % Butte 1,478 129 1,607 1,265 78.7 % Camas 673 74 747 610 81.7 % Camas 673 74 747 610 81.7 % Carbou 3,573 413 3,986 3,101 77.8 % Casia 9,404 1,472 10,876 <td></td> <td>· /</td> <td></td> <td>,</td> <td>,</td> <td></td>		· /		,	,	
Benewah 4,966 480 5,446 4,320 79.3 % Bingham 19,283 2,792 22,075 16,965 76.9 % Blaine 12,032 2,034 14,066 11,073 78.7 % Boise 4,494 453 4,947 3,879 78.4 % Bonner 23,767 2,993 26,760 21,586 80.7 % Bonneville 49,055 8,965 58,020 45,024 77.6 % Bonner 23,767 2,993 26,760 21,586 80.7 % Bonneville 49,055 8,965 58,020 45,024 77.6 % Bonneville 1,478 129 1,607 1,265 78.7 % Caman 673 74 747 74 610 81.7 % Canson 3,573 413 3,986 3,101 77.8 % Cassia 9,404 1,472 10,876 8,324 76.5 % Clark 363 28 391		,	,	,	*	
Bingham 19,283 2,792 22,075 16,965 76.9 % Blaine 12,032 2,034 14,066 11,073 78.7 % Boise 4,494 453 4,947 3,879 78.4 % Bonner 23,767 2,993 26,760 21,586 80.7 % Bonneville 49,055 8,965 58,020 45,024 77.6 % Boundary 5,858 553 6,411 5,348 83.4 % Butte 1,478 129 1,607 1,265 78.7 % Camas 673 74 747 610 81.7 % Canyon 84,351 17,056 101,407 74,648 73.6 % Caribou 3,573 413 3,986 3,101 77.8 % Cassia 9,404 1,472 10,876 8,324 76.5 % Clear dard 4,514 487 5,001 3,865 77.3 % Clear water 4,514 487 5,001 3,865		′		,	,	
Blaine 12,032 2,034 14,066 11,073 78.7 % Boise 4,494 453 4,947 3,879 78.4 % Bonner 23,767 2,993 26,760 21,586 80.7 % Bonneville 49,055 8,965 58,020 45,024 77.6 % Boundary 5,858 553 6,411 5,348 83.4 % Butte 1,478 129 1,607 1,265 78.7 % Camas 673 74 747 610 81.7 % Canyon 84,351 17,056 101,407 74,648 73.6 % Caribou 3,573 413 3,986 3,101 77.8 % Cassia 9,404 1,472 10,876 8,324 76.5 % Clark 363 28 391 296 75.7 % Clearwater 4,514 487 5,001 3,865 77.3 % Custer 2,818 228 3,046 2,489 81.7 %<		,		,	*	
Boise 4,494 453 4,947 3,879 78.4 % Bonner 23,767 2,993 26,760 21,586 80.7 % Bonneville 49,055 8,965 58,020 45,024 77.6 % Boundary 5,858 553 6,411 5,348 83.4 % Butte 1,478 129 1,607 1,265 78.7 % Camsa 673 74 747 610 81.7 % Caryon 84,351 17,056 101,407 74,648 73.6 % Caryon 3,573 413 3,986 3,101 77.8 % Cassia 9,404 1,472 10,876 8,324 76.5 % Clark 363 28 391 296 75.7 % Clark 363 28 391 296 75.7 % Clark 4,514 487 5,001 3,865 77.3 % Custer 2,818 228 3,046 2,489 81.7 %	U	,	,	,		
Bonner 23,767 2,993 26,760 21,586 80.7 % Bonneville 49,055 8,965 58,020 45,024 77.6 % Boundary 5,858 553 6,411 5,348 83.4 % Butte 1,478 129 1,607 1,265 78.7 % Camas 673 74 747 610 81.7 % Canyon 84,351 17,056 101,407 74,648 73.6 % Caribou 3,573 413 3,986 3,101 77.8 % Cassia 9,404 1,472 10,876 8,324 76.5 % Clark 363 28 391 296 75.7 % Clearwater 4,514 487 5,001 3,865 77.3 % Custer 2,818 228 3,046 2,489 81.7 % Elmore 10,121 1,637 11,758 8,689 73.9 % Fremont 6,553 734 7,287 5,803 79.6 %		′	,	,	,	
Bonneville 49,055 8,965 58,020 45,024 77.6 % Boundary 5,858 553 6,411 5,348 83.4 % Butte 1,478 129 1,607 1,265 78.7 % Camas 673 74 747 610 81.7 % Canyon 84,351 17,056 101,407 74,648 73.6 % Caribou 3,573 413 3,986 3,101 77.8 % Cassia 9,404 1,472 10,876 8,324 76.5 % Clark 363 28 391 296 75.7 % Clearwater 4,514 487 5,001 3,865 77.3 % Custer 2,818 228 3,046 2,489 81.7 % Elmore 10,121 1,637 11,758 8,689 73.9 % Franklin 6,242 703 6,945 5,644 81.3 % Fremont 6,553 734 7,287 5,803 79.6 % <td></td> <td>,</td> <td></td> <td>,</td> <td>*</td> <td></td>		,		,	*	
Boundary 5,858 553 6,411 5,348 83.4 % Butte 1,478 129 1,607 1,265 78.7 % Camas 673 74 747 610 81.7 % Canyon 84,351 17,056 101,407 74,648 73.6 % Caribou 3,573 413 3,986 3,101 77.8 % Cassia 9,404 1,472 10,876 8,324 76.5 % Clark 363 28 391 296 75.7 % Clearwater 4,514 487 5,001 3,865 77.3 % Cluster 2,818 228 3,046 2,489 81.7 % Elmore 10,121 1,637 11,758 8,689 73.9 % Franklin 6,242 703 6,945 5,644 81.3 % Fremont 6,553 734 7,287 5,803 79.6 % Gem 9,205 1,356 10,561 8,140 77.1 % <		,	,	,	*	
Butte 1,478 129 1,607 1,265 78.7 % Camas 673 74 747 610 81.7 % Caryon 84,351 17,056 101,407 74,648 73.6 % Caribou 3,573 413 3,986 3,101 77.8 % Cassia 9,404 1,472 10,876 8,324 76.5 % Clark 363 28 391 296 75.7 % Clearwater 4,514 487 5,001 3,865 77.3 % Custer 2,818 228 3,046 2,489 81.7 % Elmore 10,121 1,637 11,758 8,689 73.9 % Franklin 6,242 703 6,945 5,644 81.3 % Fremont 6,553 734 7,287 5,803 79.6 % Gem 9,205 1,356 10,561 8,140 77.1 % Gooding 5,996 717 6,713 5,317 79.2 % <td></td> <td>,</td> <td>,</td> <td>,</td> <td>,</td> <td></td>		,	,	,	,	
Camas 673 74 747 610 81.7 % Canyon 84,351 17,056 101,407 74,648 73.6 % Caribou 3,573 413 3,986 3,101 77.8 % Cassia 9,404 1,472 10,876 8,324 76.5 % Clark 363 28 391 296 75.7 % Clearwater 4,514 487 5,001 3,865 77.3 % Custer 2,818 228 3,046 2,489 81.7 % Elmore 10,121 1,637 11,758 8,689 73.9 % Franklin 6,242 703 6,945 5,644 81.3 % Fremont 6,553 734 7,287 5,803 79.6 % Gem 9,205 1,356 10,561 8,140 77.1 % Gooding 5,996 717 6,713 5,317 79.2 % Jefferson 13,326 1,410 14,736 11,666 79.2 % <td>•</td> <td>,</td> <td></td> <td>,</td> <td>*</td> <td></td>	•	,		,	*	
Canyon 84,351 17,056 101,407 74,648 73.6 % Caribou 3,573 413 3,986 3,101 77.8 % Cassia 9,404 1,472 10,876 8,324 76.5 % Clark 363 28 391 296 75.7 % Clearwater 4,514 487 5,001 3,665 77.3 % Custer 2,818 228 3,046 2,489 81.7 % Elmore 10,121 1,637 11,758 8,689 73.9 % Franklin 6,242 703 6,945 5,644 81.3 % Fremont 6,553 734 7,287 5,803 79.6 % Gem 9,205 1,356 10,561 8,140 77.1 % Gooding 5,996 717 6,713 5,317 79.2 % Idaho 9,466 783 10,249 8,517 83.1 % Jefferson 13,326 1,410 14,736 11,666 79			-	,		
Caribou 3,573 413 3,986 3,101 77.8 % Cassia 9,404 1,472 10,876 8,324 76.5 % Clark 363 28 391 296 75.7 % Clearwater 4,514 487 5,001 3,865 77.3 % Custer 2,818 228 3,046 2,489 81.7 % Elmore 10,121 1,637 11,758 8,689 73.9 % Franklin 6,242 703 6,945 5,644 81.3 % Fremont 6,553 734 7,287 5,803 79.6 % Gem 9,205 1,356 10,561 8,140 77.1 % Gooding 5,996 717 6,713 5,317 79.2 % Idaho 9,466 783 10,249 8,517 83.1 % Jefferson 13,326 1,410 14,736 11,666 79.2 % Jerome 7,712 1,338 9,050 6,946 76.8 %<						
Cassia 9,404 1,472 10,876 8,324 76.5 % Clark 363 28 391 296 75.7 % Clearwater 4,514 487 5,001 3,865 77.3 % Custer 2,818 228 3,046 2,489 81.7 % Elmore 10,121 1,637 11,758 8,689 73.9 % Franklin 6,242 703 6,945 5,644 81.3 % Fremont 6,553 734 7,287 5,803 79.6 % Gem 9,205 1,356 10,561 8,140 77.1 % Gooding 5,996 717 6,713 5,317 79.2 % Idaho 9,466 783 10,249 8,517 83.1 % Jefferson 13,326 1,410 14,736 11,666 79.2 % Jerome 7,712 1,338 9,050 6,946 76.8 % Kootenai 77,885 10,301 88,186 67,952	•	,	*	,	*	
Clark 363 28 391 296 75.7 % Clearwater 4,514 487 5,001 3,865 77.3 % Custer 2,818 228 3,046 2,489 81.7 % Elmore 10,121 1,637 11,758 8,689 73.9 % Franklin 6,242 703 6,945 5,644 81.3 % Fremont 6,553 734 7,287 5,803 79.6 % Gem 9,205 1,356 10,561 8,140 77.1 % Gooding 5,996 717 6,713 5,317 79.2 % Idaho 9,466 783 10,249 8,517 83.1 % Jefferson 13,326 1,410 14,736 11,666 79.2 % Jerome 7,712 1,338 9,050 6,946 76.8 % Kootenai 77,885 10,301 88,186 67,952 77.1 % Lemhi 4,794 278 5,072 4,183 82.5		′		,	,	
Clearwater 4,514 487 5,001 3,865 77.3 % Custer 2,818 228 3,046 2,489 81.7 % Elmore 10,121 1,637 11,758 8,689 73.9 % Franklin 6,242 703 6,945 5,644 81.3 % Fremont 6,553 734 7,287 5,803 79.6 % Gem 9,205 1,356 10,561 8,140 77.1 % Gooding 5,996 717 6,713 5,317 79.2 % Idaho 9,466 783 10,249 8,517 83.1 % Jefferson 13,326 1,410 14,736 11,666 79.2 % Jerome 7,712 1,338 9,050 6,946 76.8 % Kootenai 77,885 10,301 88,186 67,952 77.1 % Lewis 1,996 198 2,194 1,648 75.1 % Lincoln 2,033 324 2,357 1,802	Cassia	9,404	1,472	10,876	8,324	76.5 %
Custer 2,818 228 3,046 2,489 81.7 % Elmore 10,121 1,637 11,758 8,689 73.9 % Franklin 6,242 703 6,945 5,644 81.3 % Fremont 6,553 734 7,287 5,803 79.6 % Gem 9,205 1,356 10,561 8,140 77.1 % Gooding 5,996 717 6,713 5,317 79.2 % Idaho 9,466 783 10,249 8,517 83.1 % Jefferson 13,326 1,410 14,736 11,666 79.2 % Jerome 7,712 1,338 9,050 6,946 76.8 % Kootenai 77,885 10,301 88,186 67,952 77.1 % Leatah 21,817 4,434 26,251 18,921 72.1 % Lemhi 4,794 278 5,072 4,183 82.5 % Lewis 1,996 198 2,194 1,648	Clark	363	28	391	296	
Elmore 10,121 1,637 11,758 8,689 73.9 % Franklin 6,242 703 6,945 5,644 81.3 % Fremont 6,553 734 7,287 5,803 79.6 % Gem 9,205 1,356 10,561 8,140 77.1 % Gooding 5,996 717 6,713 5,317 79.2 % Idaho 9,466 783 10,249 8,517 83.1 % Jefferson 13,326 1,410 14,736 11,666 79.2 % Jerome 7,712 1,338 9,050 6,946 76.8 % Kootenai 77,885 10,301 88,186 67,952 77.1 % Latah 21,817 4,434 26,251 18,921 72.1 % Lemhi 4,794 278 5,072 4,183 82.5 % Lewis 1,996 198 2,194 1,648 75.1 % Lincoln 2,033 324 2,357 1,802 76.5 % Madison 17,373 4,954 22,327 16,148 72.3 % Minidoka 7,704 1,334 9,038 6,983 77.3 % Nez Perce 20,133 2,739 22,872 17,792 77.8 % Oneida 2,500 244 2,744 2,120 77.3 % Owyhee 4,693 753 5,446 4,020 73.8 % Payette 10,216 1,863 12,079 8,884 73.5 % Power 3,322 384 3,706 2,841 76.7 % Shoshone 6,610 564 7,174 5,302 73.9 % Teton 5,726 816 6,542 5,121 78.3 % Twin Falls 34,422 6,602 41,024 30,627 74.7 % Valley 5,884 750 6,634 5,472 82.5 % Washington 5,137 745 5,882 4,570 77.7 %	Clearwater	4,514	487	5,001	3,865	
Franklin 6,242 703 6,945 5,644 81.3 % Fremont 6,553 734 7,287 5,803 79.6 % Gem 9,205 1,356 10,561 8,140 77.1 % Gooding 5,996 717 6,713 5,317 79.2 % Idaho 9,466 783 10,249 8,517 83.1 % Jefferson 13,326 1,410 14,736 11,666 79.2 % Jerome 7,712 1,338 9,050 6,946 76.8 % Kootenai 77,885 10,301 88,186 67,952 77.1 % Latah 21,817 4,434 26,251 18,921 72.1 % Lemhi 4,794 278 5,072 4,183 82.5 % Lewis 1,996 198 2,194 1,648 75.1 % Lincoln 2,033 324 2,357 1,802 76.5 % Madison 17,373 4,954 22,327 16,148	Custer	2,818	228	3,046	2,489	81.7 %
Fremont 6,553 734 7,287 5,803 79.6 % Gem 9,205 1,356 10,561 8,140 77.1 % Gooding 5,996 717 6,713 5,317 79.2 % Idaho 9,466 783 10,249 8,517 83.1 % Jefferson 13,326 1,410 14,736 11,666 79.2 % Jerome 7,712 1,338 9,050 6,946 76.8 % Kootenai 77,885 10,301 88,186 67,952 77.1 % Latah 21,817 4,434 26,251 18,921 72.1 % Lemhi 4,794 278 5,072 4,183 82.5 % Lewis 1,996 198 2,194 1,648 75.1 % Lincoln 2,033 324 2,357 1,802 76.5 % Madison 17,373 4,954 22,327 16,148 72.3 % Minidoka 7,704 1,334 9,038 6,983	Elmore	10,121	1,637	11,758	8,689	73.9 %
Gem 9,205 1,356 10,561 8,140 77.1 % Gooding 5,996 717 6,713 5,317 79.2 % Idaho 9,466 783 10,249 8,517 83.1 % Jefferson 13,326 1,410 14,736 11,666 79.2 % Jerome 7,712 1,338 9,050 6,946 76.8 % Kootenai 77,885 10,301 88,186 67,952 77.1 % Latah 21,817 4,434 26,251 18,921 72.1 % Lemhi 4,794 278 5,072 4,183 82.5 % Lewis 1,996 198 2,194 1,648 75.1 % Lincoln 2,033 324 2,357 1,802 76.5 % Madison 17,373 4,954 22,327 16,148 72.3 % Minidoka 7,704 1,334 9,038 6,983 77.3 % Nez Perce 20,133 2,739 22,872 17,792 <td>Franklin</td> <td>6,242</td> <td>703</td> <td>6,945</td> <td>5,644</td> <td>81.3 %</td>	Franklin	6,242	703	6,945	5,644	81.3 %
Gooding 5,996 717 6,713 5,317 79.2 % Idaho 9,466 783 10,249 8,517 83.1 % Jefferson 13,326 1,410 14,736 11,666 79.2 % Jerome 7,712 1,338 9,050 6,946 76.8 % Kootenai 77,885 10,301 88,186 67,952 77.1 % Latah 21,817 4,434 26,251 18,921 72.1 % Lemhi 4,794 278 5,072 4,183 82.5 % Lewis 1,996 198 2,194 1,648 75.1 % Lincoln 2,033 324 2,357 1,802 76.5 % Madison 17,373 4,954 22,327 16,148 72.3 % Minidoka 7,704 1,334 9,038 6,983 77.3 % Nez Perce 20,133 2,739 22,872 17,792 77.8 % Oneida 2,500 244 2,744 2,120 <td>Fremont</td> <td>6,553</td> <td>734</td> <td>7,287</td> <td>5,803</td> <td>79.6 %</td>	Fremont	6,553	734	7,287	5,803	79.6 %
Idaho 9,466 783 10,249 8,517 83.1 % Jefferson 13,326 1,410 14,736 11,666 79.2 % Jerome 7,712 1,338 9,050 6,946 76.8 % Kootenai 77,885 10,301 88,186 67,952 77.1 % Latah 21,817 4,434 26,251 18,921 72.1 % Lemhi 4,794 278 5,072 4,183 82.5 % Lewis 1,996 198 2,194 1,648 75.1 % Lincoln 2,033 324 2,357 1,802 76.5 % Madison 17,373 4,954 22,327 16,148 72.3 % Minidoka 7,704 1,334 9,038 6,983 77.3 % Nez Perce 20,133 2,739 22,872 17,792 77.8 % Oneida 2,500 244 2,744 2,120 77.3 % Owyhee 4,693 753 5,446 4,020 <td>Gem</td> <td>9,205</td> <td>1,356</td> <td>10,561</td> <td>8,140</td> <td>77.1 %</td>	Gem	9,205	1,356	10,561	8,140	77.1 %
Jefferson 13,326 1,410 14,736 11,666 79.2 % Jerome 7,712 1,338 9,050 6,946 76.8 % Kootenai 77,885 10,301 88,186 67,952 77.1 % Latah 21,817 4,434 26,251 18,921 72.1 % Lemhi 4,794 278 5,072 4,183 82.5 % Lewis 1,996 198 2,194 1,648 75.1 % Lincoln 2,033 324 2,357 1,802 76.5 % Madison 17,373 4,954 22,327 16,148 72.3 % Minidoka 7,704 1,334 9,038 6,983 77.3 % Nez Perce 20,133 2,739 22,872 17,792 77.8 % Oneida 2,500 244 2,744 2,120 77.3 % Owyhee 4,693 753 5,446 4,020 73.8 % Power 3,322 384 3,706 2,841	Gooding	5,996	717	6,713	5,317	79.2 %
Jerome 7,712 1,338 9,050 6,946 76.8 % Kootenai 77,885 10,301 88,186 67,952 77.1 % Latah 21,817 4,434 26,251 18,921 72.1 % Lemhi 4,794 278 5,072 4,183 82.5 % Lewis 1,996 198 2,194 1,648 75.1 % Lincoln 2,033 324 2,357 1,802 76.5 % Madison 17,373 4,954 22,327 16,148 72.3 % Minidoka 7,704 1,334 9,038 6,983 77.3 % Nez Perce 20,133 2,739 22,872 17,792 77.8 % Oneida 2,500 244 2,744 2,120 77.3 % Owyhee 4,693 753 5,446 4,020 73.8 % Payette 10,216 1,863 12,079 8,884 73.5 % Power 3,322 384 3,706 2,841	Idaho	9,466	783	10,249	8,517	83.1 %
Kootenai 77,885 10,301 88,186 67,952 77.1 % Latah 21,817 4,434 26,251 18,921 72.1 % Lemhi 4,794 278 5,072 4,183 82.5 % Lewis 1,996 198 2,194 1,648 75.1 % Lincoln 2,033 324 2,357 1,802 76.5 % Madison 17,373 4,954 22,327 16,148 72.3 % Minidoka 7,704 1,334 9,038 6,983 77.3 % Nez Perce 20,133 2,739 22,872 17,792 77.8 % Oneida 2,500 244 2,744 2,120 77.3 % Owyhee 4,693 753 5,446 4,020 73.8 % Payette 10,216 1,863 12,079 8,884 73.5 % Power 3,322 384 3,706 2,841 76.7 % Shoshone 6,610 564 7,174 5,302	Jefferson	13,326	1,410	14,736	11,666	79.2 %
Latah 21,817 4,434 26,251 18,921 72.1 % Lemhi 4,794 278 5,072 4,183 82.5 % Lewis 1,996 198 2,194 1,648 75.1 % Lincoln 2,033 324 2,357 1,802 76.5 % Madison 17,373 4,954 22,327 16,148 72.3 % Minidoka 7,704 1,334 9,038 6,983 77.3 % Nez Perce 20,133 2,739 22,872 17,792 77.8 % Oneida 2,500 244 2,744 2,120 77.3 % Owyhee 4,693 753 5,446 4,020 73.8 % Payette 10,216 1,863 12,079 8,884 73.5 % Power 3,322 384 3,706 2,841 76.7 % Shoshone 6,610 564 7,174 5,302 73.9 % Teton 5,726 816 6,542 5,121 <td< td=""><td>Jerome</td><td>7,712</td><td>1,338</td><td>9,050</td><td>6,946</td><td>76.8 %</td></td<>	Jerome	7,712	1,338	9,050	6,946	76.8 %
Lemhi 4,794 278 5,072 4,183 82.5 % Lewis 1,996 198 2,194 1,648 75.1 % Lincoln 2,033 324 2,357 1,802 76.5 % Madison 17,373 4,954 22,327 16,148 72.3 % Minidoka 7,704 1,334 9,038 6,983 77.3 % Nez Perce 20,133 2,739 22,872 17,792 77.8 % Oneida 2,500 244 2,744 2,120 77.3 % Owyhee 4,693 753 5,446 4,020 73.8 % Payette 10,216 1,863 12,079 8,884 73.5 % Power 3,322 384 3,706 2,841 76.7 % Shoshone 6,610 564 7,174 5,302 73.9 % Teton 5,726 816 6,542 5,121 78.3 % Twin Falls 34,422 6,602 41,024 30,627	Kootenai	77,885	10,301	88,186	67,952	77.1 %
Lewis 1,996 198 2,194 1,648 75.1 % Lincoln 2,033 324 2,357 1,802 76.5 % Madison 17,373 4,954 22,327 16,148 72.3 % Minidoka 7,704 1,334 9,038 6,983 77.3 % Nez Perce 20,133 2,739 22,872 17,792 77.8 % Oneida 2,500 244 2,744 2,120 77.3 % Owyhee 4,693 753 5,446 4,020 73.8 % Payette 10,216 1,863 12,079 8,884 73.5 % Power 3,322 384 3,706 2,841 76.7 % Shoshone 6,610 564 7,174 5,302 73.9 % Teton 5,726 816 6,542 5,121 78.3 % Twin Falls 34,422 6,602 41,024 30,627 74.7 % Valley 5,884 750 6,634 5,472	Latah	21,817	4,434	26,251	18,921	72.1 %
Lincoln 2,033 324 2,357 1,802 76.5 % Madison 17,373 4,954 22,327 16,148 72.3 % Minidoka 7,704 1,334 9,038 6,983 77.3 % Nez Perce 20,133 2,739 22,872 17,792 77.8 % Oneida 2,500 244 2,744 2,120 77.3 % Owyhee 4,693 753 5,446 4,020 73.8 % Payette 10,216 1,863 12,079 8,884 73.5 % Power 3,322 384 3,706 2,841 76.7 % Shoshone 6,610 564 7,174 5,302 73.9 % Teton 5,726 816 6,542 5,121 78.3 % Twin Falls 34,422 6,602 41,024 30,627 74.7 % Valley 5,884 750 6,634 5,472 82.5 % Washington 5,137 745 5,882 4,570 77.7 %	Lemhi	4,794	278	5,072	4,183	82.5 %
Madison 17,373 4,954 22,327 16,148 72.3 % Minidoka 7,704 1,334 9,038 6,983 77.3 % Nez Perce 20,133 2,739 22,872 17,792 77.8 % Oneida 2,500 244 2,744 2,120 77.3 % Owyhee 4,693 753 5,446 4,020 73.8 % Payette 10,216 1,863 12,079 8,884 73.5 % Power 3,322 384 3,706 2,841 76.7 % Shoshone 6,610 564 7,174 5,302 73.9 % Teton 5,726 816 6,542 5,121 78.3 % Twin Falls 34,422 6,602 41,024 30,627 74.7 % Valley 5,884 750 6,634 5,472 82.5 % Washington 5,137 745 5,882 4,570 77.7 %	Lewis	1,996	198	2,194	1,648	75.1 %
Minidoka 7,704 1,334 9,038 6,983 77.3 % Nez Perce 20,133 2,739 22,872 17,792 77.8 % Oneida 2,500 244 2,744 2,120 77.3 % Owyhee 4,693 753 5,446 4,020 73.8 % Payette 10,216 1,863 12,079 8,884 73.5 % Power 3,322 384 3,706 2,841 76.7 % Shoshone 6,610 564 7,174 5,302 73.9 % Teton 5,726 816 6,542 5,121 78.3 % Twin Falls 34,422 6,602 41,024 30,627 74.7 % Valley 5,884 750 6,634 5,472 82.5 % Washington 5,137 745 5,882 4,570 77.7 %	Lincoln	2,033	324	2,357	1,802	76.5 %
Nez Perce 20,133 2,739 22,872 17,792 77.8 % Oneida 2,500 244 2,744 2,120 77.3 % Owyhee 4,693 753 5,446 4,020 73.8 % Payette 10,216 1,863 12,079 8,884 73.5 % Power 3,322 384 3,706 2,841 76.7 % Shoshone 6,610 564 7,174 5,302 73.9 % Teton 5,726 816 6,542 5,121 78.3 % Twin Falls 34,422 6,602 41,024 30,627 74.7 % Valley 5,884 750 6,634 5,472 82.5 % Washington 5,137 745 5,882 4,570 77.7 %	Madison	17,373	4,954	22,327	16,148	72.3 %
Oneida 2,500 244 2,744 2,120 77.3 % Owyhee 4,693 753 5,446 4,020 73.8 % Payette 10,216 1,863 12,079 8,884 73.5 % Power 3,322 384 3,706 2,841 76.7 % Shoshone 6,610 564 7,174 5,302 73.9 % Teton 5,726 816 6,542 5,121 78.3 % Twin Falls 34,422 6,602 41,024 30,627 74.7 % Valley 5,884 750 6,634 5,472 82.5 % Washington 5,137 745 5,882 4,570 77.7 %	Minidoka	7,704	1,334	9,038	6,983	77.3 %
Oneida 2,500 244 2,744 2,120 77.3 % Owyhee 4,693 753 5,446 4,020 73.8 % Payette 10,216 1,863 12,079 8,884 73.5 % Power 3,322 384 3,706 2,841 76.7 % Shoshone 6,610 564 7,174 5,302 73.9 % Teton 5,726 816 6,542 5,121 78.3 % Twin Falls 34,422 6,602 41,024 30,627 74.7 % Valley 5,884 750 6,634 5,472 82.5 % Washington 5,137 745 5,882 4,570 77.7 %	Nez Perce	20,133	2,739	22,872	17,792	77.8 %
Payette 10,216 1,863 12,079 8,884 73.5 % Power 3,322 384 3,706 2,841 76.7 % Shoshone 6,610 564 7,174 5,302 73.9 % Teton 5,726 816 6,542 5,121 78.3 % Twin Falls 34,422 6,602 41,024 30,627 74.7 % Valley 5,884 750 6,634 5,472 82.5 % Washington 5,137 745 5,882 4,570 77.7 %	Oneida	2,500	244		2,120	77.3 %
Payette 10,216 1,863 12,079 8,884 73.5 % Power 3,322 384 3,706 2,841 76.7 % Shoshone 6,610 564 7,174 5,302 73.9 % Teton 5,726 816 6,542 5,121 78.3 % Twin Falls 34,422 6,602 41,024 30,627 74.7 % Valley 5,884 750 6,634 5,472 82.5 % Washington 5,137 745 5,882 4,570 77.7 %	Owyhee	4,693	753	5,446	4,020	73.8 %
Power 3,322 384 3,706 2,841 76.7 % Shoshone 6,610 564 7,174 5,302 73.9 % Teton 5,726 816 6,542 5,121 78.3 % Twin Falls 34,422 6,602 41,024 30,627 74.7 % Valley 5,884 750 6,634 5,472 82.5 % Washington 5,137 745 5,882 4,570 77.7 %	•	· ·	1,863	,	*	73.5 %
Shoshone 6,610 564 7,174 5,302 73.9 % Teton 5,726 816 6,542 5,121 78.3 % Twin Falls 34,422 6,602 41,024 30,627 74.7 % Valley 5,884 750 6,634 5,472 82.5 % Washington 5,137 745 5,882 4,570 77.7 %	•	· ·	384	,		76.7 %
Teton 5,726 816 6,542 5,121 78.3 % Twin Falls 34,422 6,602 41,024 30,627 74.7 % Valley 5,884 750 6,634 5,472 82.5 % Washington 5,137 745 5,882 4,570 77.7 %	Shoshone	· ·	564	,		
Twin Falls 34,422 6,602 41,024 30,627 74.7 % Valley 5,884 750 6,634 5,472 82.5 % Washington 5,137 745 5,882 4,570 77.7 %		· ·	816	,	*	
Valley 5,884 750 6,634 5,472 82.5 % Washington 5,137 745 5,882 4,570 77.7 %	Twin Falls	· ·	6,602	,	*	74.7 %
Washington 5,137 745 5,882 4,570 77.7 %	Vallev	· ·	750	,		82.5 %
	2	,		,	*	77.7 %
		805,074		936,529	710,545	

General Election ∼ **Abstract of Votes** (cont.)

November 8, 2016

CONSTITUTIONAL AMENDMENT

H.J.R. 5


Provides that the legislature may review any administrative rule; provides that the legislature may approve or reject, in whole or in part, any rule; and approval or rejection of a rule is not subject to gubernatorial veto.

	gubernatoriai veto.				
Counties	YES	NO			
Ada	83,032	90,650			
Adams	1,152	887			
Bannock	18,031	13,615			
Bear Lake	2,069	798			
Benewah	1,987	2,052			
Bingham	9,661	6,008			
Blaine	4,584	4,925			
Boise	1,960	1,692			
Bonner	9,988	8,116			
Bonneville	23,119	16,293			
Boundary	2,679	2,032			
Butte	696	507			
Camas	316	243			
Canyon	36,756	28,562			
Caribou	1,805	1,039			
Cassia	5,255	2,583			
Clark	176	101			
Clearwater	1,967	1,407			
Custer	1,188	1,152			
Elmore	4,753	3,045			
Franklin	3,545	1,458			
Fremont	3,576	1,965			
Gem	4,116	3,181			
Gooding	2,965	1,985			
Idaho	4,831	3,009			
Jefferson	7,009	3,918			
Jerome	3,914	2,412			
Kootenai	33,067	25,938			
Latah	8,943	7,895			
Lemhi	2,168	1,600			
Lewis	956	582			
Lincoln	911	710			
Madison	10,129	4,082			
Minidoka	4,004	2,281			
Nez Perce	9,101	6,493			
Oneida	1,363	593			
Owyhee	2,364	1,392			
Payette	4,942	3,130			
Power	1,465	1,150			
Shoshone	2,581	2,034			
Teton	2,531	1,985			
Twin Falls	16,590	10,597			
Valley	2,427	2,517			
Washington	2,655	1,605			
TOTAL	347,327	278,219			
Plurality	69,108	4,705			
Percentage	55.5 %	44.5 %			
	1 00.0 /0	11.0 /0			



Ririe Pegram Truss Railroad Bridge

Photo Courtesy of Idaho State Historical Society



Shoshone Union Pacific Depot

Photo Courtesy of Idaho State Historical Society