Elections



Idaho Capitol Building

Photo courtesy of Idaho Tourism

Voter Qualifications and Registration

The requirements for voting in Idaho are as follows. An elector must be:

- 1. a citizen of the United States,
- 2. at least 18 years old,
- 3. must have resided in this state and in the county at least thirty (30) days next preceding the election at which he desires to vote and who is registered as required by law.

Where and When to Register:

- With your County Clerk or precinct registrar except during a 24 day period immediately preceding an election.
- Mail registration forms are available in various public offices and must be postmarked by the 25th day before an election.

- 3. Online Registration is available at IdahoVoters.gov. You must have a valid Idaho drivers Licens or Sate issued Identification card to register online.
- 4. Election day registration with proof of residency, accompanied by a photo I.D.
- 5. A person must re-register if one of the following occurs:
 - a. A residence or name change.
 - b. A registration is canceled by the County Clerk as provided by law.

Permanency of Registration:

Registration is on a semi-permanent basis. If a voter fails to vote at least once at an election during the four years following registration, that person's name is removed from the voter list, and reregistration is necessary.

General Election Registration and Turnout 1980 – 2018

Year	Voting Age Population	Registered Voters	Ballots Cast	% of Registration	% of Voting Age Population
1982	668,000	541,164	332,237	61.39%	49.74%
1984	686,000	582,196	421,935	72.47%	61.51%
1986	693,000	549,934	392,909	71.45%	56.70%
1988	701,000	572,430	421,213	73.58%	60.09%
1990	698,344	540,247	328,351	60.78%	47.02%
1992	740,000	611,121	491,725	80.46%	66.45%
1994	803,000	625,803	419,330	67.01%	52.22%
1996	858,000	700,430	508,030	72.53%	59.21%
1998	888,000	661,433	386,720	58.47%	43.55%
2000	921,000	728,085	516,647	70.96%	56.10%
2002	945,000	679,535	416,533	61.30%	44.08%
2004	996,000	798,015	612,786	76.79%	61.52%
2006	1,055,000	764,880	458,927	60.00%	43.50%
2008	1,092,000	863,538	667,499	77.30%	61.13%
2010	1,138,510	790,676	457,748	57.89%	40.21%
2012	1,156,869	896,234	666,290	74.34%	57.59%
2014	1,184,355	793,709	445,307	56.10%	37.59%
2016	1,203,384	936,529	710,877	75.91%	59.07%
2018	1,273,151	917,612	612,536	56.75%	48.11%

Idaho Electoral Vote for President 1892 - 2016

Year	Candidate	Party	Electroral Vote	Percent of Idaho's Popular Vote
1892	James B. Weaver	Populist	3	54.20*
1896	William J. Bryan	Democrat	3	78.10*
1900	William J. Bryan	Democrat	3	51.00*
1904	Theodore Roosevelt	Republican	3	65.84
1908	William H. Taft	Republican	3	53.98
1912	Woodrow Wilson	Democrat	4	32.08**
1916	Woodrow Wilson	Democrat	4	52.04
1920	Warren G. Harding	Republican	4	65.6
1924	Calvin Coolidge	Republican	4	47.28**
1928	Herbert Hoover	Republican	4	64.22
1932	Franklin D. Roosevelt	Democrat	4	58.71
1936	Franklin D. Roosevelt	Democrat	4	62.95
1940	Franklin D. Roosevelt	Democrat	4	54.36
1944	Franklin D. Roosevelt	Democrat	4	51.55
1948	Harry S. Truman	Democrat	4	49.98**
1952	Dwight D. Eisenhower	Republican	4	65.42
1956	Dwight D. Eisenhower	Republican	4	61.2
1960	Richard M. Nixon	Republican	4	53.78*
1964	Lyndon B. Johnson	Democrat	4	50.92
1968	Richard M. Nixon	Republican	4	56.79
1972	Richard M. Nixon	Republican	4	64.24
1976	Gerald Ford	Republican	4	59.88*
1980	Ronald Reagan	Republican	4	66.45
1984	Ronald Reagan	Republican	4	72.36
1988	George Bush	Republican	4	62.08
1992	George Bush	Republican	4	42.03**
1996	Bob Dole	Republican	4	52.18
2000	George W. Bush	Republican	4	67.17
2004	George W. Bush	Republican	4	68.39
2008	John McCain	Republican	4	61.53*
2012	Mitt Romney	Republican	4	64.5 %*
2016	Donald J. Trump	Republican	4	59.2 %

^{*} Received highest vote in Idaho but lost election nationwide.

^{**} Percentages less than 50 are a result of three or more candidates on the ballot.

Sunshine Law

The Sunshine Law for Political Funds and Lobbyist Activity Disclosure, (Title 67, Chapter 66, *Idaho Code*), was enacted into law by an initiative in the 1974 general election by 78% voter approval. The law was effective upon the Governor's proclamation on November 27, 1974.

Political candidates and committees are required to file periodic reports of their activities which disclose contributions and expenditures. The following tables are from records on file in the Secretary of State's office.

Contributions Received and Expenditures Made by Political Committees

Period Covered	Total No. Committees	*Receipts	Expenditures	Balance
Through 12/22/76	118	\$548,024.92	\$504,672.28	\$43,352.64
12/23/76-12/31/78	159	\$1,173,369.87	\$1,098,509.83	\$74,860.04
01/01/79-12/31/80	141	\$1,381,235.38	\$1,270,689.67	\$110,545.71
01/01/81-12/31/82	160	\$1,796,602.21	\$1,678,146.19	\$118,456.42
01/01/83-12/31/84	157	\$1,167,217.59	\$1,032,720.41	\$134,497.18
01/01/85-12/31/86	163	\$6,495,435.34	\$6,274,894.98	\$220,540.36
01/01/87-12/31/88	154	\$3,059,688.19	\$2,816,382.61	\$243,305.58
01/01/89-12/31/90	151	\$3,011,828.18	\$2,726,331.49	\$285,496.69
01/01/91-12/31/92	146	\$4,066,651.94	\$3,735,465.66	\$331,186.28
01/01/93-12/31/94	157	\$4,880,130.94	\$4,442,013.71	\$438,117.23
01/01/95-12/31/96	167	\$7,906,796.27	\$6,921,063.91	\$985,732.36
01/01/97-12/31/98	182	\$6,527,697.19	\$5,907,356.60	\$620,340.59
01/01/99-12/31/00	148	\$4,254,259.17	\$3,369,479.68	\$884,779.49
01/01/01-12/31/02	146	\$9,780,197.31	\$9,043,993.90	\$736,203.41
01/01/03-12/31/04	168	\$4,772,012.81	\$3,827,367.49	\$944,745.32
01/01/05-12/31/06	189	\$9,159,999.66	\$9,156,474.34	\$961,996.61
01/01/07-12/31/08	184	\$6,499,846.30	\$5,444,857.05	\$1,054,989.25
01/01/09-12/31/10	191	\$6,672,281.17	\$6,874,749.45	\$870,844.56
01/01/11-12/31/12	219	\$12,233,192.52	\$11,638,454.59	\$1,465,585.40
01/01/13-12/31/14	233	\$8,261,782.49	\$8,160,345.81	\$1,525,392.29
01/01/15-12/31/16	224	\$7,446,732.18	\$6,981,725.70	\$1,849,750.45
01/01/17-12/31/18	223	\$25,015,538.37	\$24,277,308.64	\$2,511,960.98

Aggregate totals of candidates and committees should not be combined since frequently an expenditure of one is a contribution to the other.

^{*}Receipts include beginning balance for some committees.

Elections

Contributions Received and Expenditures Made by Candidates

	Total No.							
Period Covered	Committees	*Receipts	Expenditures	Balance				
Through 12/22/76	246	\$393,424.24	\$389,198.43	\$4,224.81				
245 state legislative candid	lates for primary a	nd general - 1 supreme	court judge candidate j	for primary				
12/23/76-12/31/78	249	\$2,042,887.25	\$2,037,584.67	\$5,302.58				
$228\mathrm{state}$ legislative candidates and $19\mathrm{statewide}$ candidates for primary and general $2\mathrm{supreme}$ court judge candidates for primary.								
01/01/79-12/31/80	257	\$839,146.79	\$795,694.09	\$43,452.70				
247 state legislative candidates for primary and general 2 supreme court judge candidates for primary 8 statewide candidates not involved in an election.								

01/01/81-12/31/82 252 \$2,680,273.36 \$2,635,715.63 \$44,557.73

233 state legislative candidates and 17 statewide candidates for primary and general - - 1 individual with intentions of being a statewide candidate but did not file - - 1 supreme court judge candidate for primary

01/01/83-12/31/84 280 \$1,250,992.46 \$1,144,343.30 \$106,649.16

267 state legislative candidates for primary and general - - 10 statewide candidates not involved in an election - - 2 supreme court judges and 1 court of appeals judge involved in the primary election.

01/01/85-12/31/86 315 \$4,081,178.00 \$3,954,376.87 \$126,801.13

256 state legislative candidates and 15 statewide candidates for primary and general - 2 supreme court judge candidates, 1 court of appeals judge candidate and 37 district judge candidates involved in the primary - 4 district judge candidates involved in the primary and general elections.

01/01/87-12/31/88 254 \$1,860,575.41 \$1,626,400.67 \$234,174.74

233 state legislative candidates involved in primary and general elections and 12 not involved in an election - 1 supreme court judge and 1 court of appeals judge involved in the primary - 7 statewide candidates not involved in an election.

01/01/89-12/31/90 365 \$4,600,854.71 \$4,329,728.73 \$271,125.98

271 state legislative candidates involved in primary and general elections and 36 not involved in an election - 2 supreme court judges, 1 court of appeals judge candidate and 37 district judge candidates involved in the primary - 16 statewide candidates for primary and general and 2 not involved in an election.

01/01/91-12/31/92 280 \$2,533,055.81 \$2,251,302.33 \$281,753.48

227 state legislative candidates involved in primary and general elections and 39 not involved in an election. 2 supreme court judges and 1 court of appeals judge involved in the primary election -- 11 statewide candidates not involved in an election.

01/01/93-12/31/94 304 \$7,267,866.44 \$6,918,809.85 \$349,056.59

201 state legislative candidates involved in primary and general elections and 34 not involved in an election - 1 supreme court judge, 1 court of appeals judge candidate and 36 district judge candidates involved in the primary, 2 district judge candidates involved in primary and general elections - 28 statewide candidates for primary and general and 5 not involved in an election.

01/01/95-12/31/96 304 \$2,849,902.56 \$2,449,188.99 \$400,713.57

238 state legislative candidates involved in primary and general elections and 40 not involved in an election - 2 supreme court judges, 1 court of appeals judge involved in the primary election - 23 statewide and judicial candidates not involved in an election.

Contributions/Expenditures by Candidates (continued)

Total No.

Period Covered	Committees	*Receipts	Expenditures	Balance
01/01/97-12/31/98	319	\$4,890,723,89	\$4,447,551.62	\$443.172.27

208 State legislative candidates involved in primary and general elections and 29 not involved in an election - 2 supreme court judge candidates, 1 court of appeals judge candidates and 41 district judge candidates involved in the primary, 2 supreme court judge and 2 district court candidates involved in primary and general elections, 1 supreme court judge not involved in an election - 30 statewide candidates involved in primary and general and 4 not involved in an election.

01/01/99-12/31/00 287 \$3,007,531.08 \$2,468,172.83 \$539,358.25

231 state legislative candidates involved in primary and general elections and 38 not involved in an election-2 supreme court judge candidates, 1 court of appeals candidate involved in the primary election, 2 supreme court and 2 district judge candidates not involved in an election and 11 statewide candidates not involved in an election.

01/01/01-12/31/02 472 \$8,461,366.54 \$7,955,259.35 \$506,107.19

325 state legislative candidates involved in primary and general elections and 49 not involved in an election - 3 supreme court judge candidates, 2 supreme court judge candidates not involved in an election, 1 court of appeals judge candidate, 42 district judge candidates involved in the primary, 4 district judge candidates involved in primary and general, 39 statewide candidates involved in the primary and general, 7 statewide candidates not involved in an election.

01/01/03-12/31/04 325 \$4,427,486.71 \$3,690,118.04 \$737,368.67

236 state legislative candidates involved in primary and general elections and 56 not involved in an election - 2 supreme court judge candidates, 1 court of appeals judge candidate involved in the primary election, 1 supreme court candidate, 1 court of appeals judge candidate and 5 district judge candidates not involved in an election and 14 statewide candidates not involved in an election.

01/01/05-12/31/06 368 \$9,352,401.67 \$9,032,789.52 \$1,012,569.12

226 state legislative candidates involved in primary and general elections and 58 not involved in an election - 1 supreme court judge candidate, 1 court of appeals judge candidate involved in the primary election and 1 court of appeals judge candidate not involved in an election - 40 district judge candidates involved in the primary, 2 district judge candidates involved in the primary and general - 31 statewide candidates involved in the primary and general - 8 statewide candidates not involved in an election.

01/01/07-12/31/08 300 \$6,179,326.38 \$5,055,747.35 \$1,123,579.03

223 state legislative candidates involved in primary and general elections and 56 not involved in an election; 4 supreme court candidates, 1 court of appeals judge candidate and 2 district judge candidates not involved in an election; 14 statewide candidates not involved in an election.

01/01/09-12/31/10 378 \$7,392,576.25 \$7,355,132.85 \$1,161,694.92

239 state legislative candidates involved in primary and general elections, 61 not involved in an election; 3 supreme court candidates, 1 court of appeals judge candidate; 39 district judge candidates involved in the primary; 1 supreme court candidate, 1 appeals court candidate and 1 district judge candidate not involved in an election; 26 statewide candidates; 6 statewide candidates not involved in an election.

01/01/11-12/31/12 445 \$5,690,187.00 \$5,479,380.06 \$1,370,361.01

318 state legislative candidates involved in primary and general elections, 1 supreme court candidate, 2 court of appeals judge candidates, 8 statewide officeholders not involved in an election, 2 district judges not involved in an election, 115 previous candidates or officeholders who have not terminated their reporting requirements by reaching a zero balance.

01/01/13-12/31/14 457 \$14,962,056.32 \$14,588,771.12 \$1,736,701.45

232 State legislative candidates involved in primary and general elections; 3 supreme court candidates, 1 court of appeals judge candidate; 51 district judge candidates involved in the primary; 37 statewide candidates; 133 previous candidates or officeholders who have not terminated their reporting requirements by reaching a zero balance and were not involved in an election.

Contributions/Expenditures by Candidates (continued)

Total No.

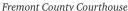
 Period Covered
 Committees
 *Receipts
 Expenditures
 Balance

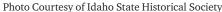
 01/01/15-12/31/16
 412
 \$6,045,234.23
 \$5,617,487.59
 \$2,149,820.96

237 State legislative candidates involved in primary and general elections; 7 supreme court candidates, 1 court of appeals judge candidate; 51 district judge candidates involved in the primary; 11 statewide candidates; 156 previous candidates or officeholders who have not terminated their reporting requirements by reaching a zero balance and were not involved in an election.

01/01/17-12/31/18 419 \$21,423,327.02 \$21,322,642.98 \$2,159,583.35

243 State legislative candidates involved in primary and general elections; 1 supreme court candidates, 2 court of appeals judge candidate; 42 district judge candidates involved in the primary; 2 district judge candidates involved in the general; 33 statewide candidates; 131 previous candidates or officeholders who have not terminated their reporting requirements by reaching a zero balance and were not involved in an election.







^{*} Receipts include beginning balance for some candidates.

Political Party Officials

Republican

Mailing Address: PO Box 2267, Boise 83701

Phone: (208) 343-6405 Web site: www.idgop.org Email: info@idgop.org

Party Chair Raúl Labrador 1st Vice Chair Jennifer Locke 2nd Vice Chair Bryan Smith Executive Director Frank Terraferma National Committeeman Damond Watkins National Committeewoman Cindy Siddoway Secretary Marla Lawson Treasurer Tom Kealv

Democratic

Mailing Address: PO Box 445, Boise 83701

Phone: (208) 336-1815 Web site: www.idahodems.org Email: info@idahodems.org

Chairman Van Beechler
Vice Chair 1 Jesse Maldonado
Vice Chair 2 Deborah Silver
Executive Director (Acting) Shelby Scott
National Committeeman Jerry Shriner
National Committeewoman Susan Eastlake

Libertarian

Mailing Address: 1421 Dearborn Street, Caldwell 83605

Phone: (208) 459-1032 Web site: lpid.org Email: chair@lpid.org

ChairmanRob OatesVice ChairW. Scott HowardTreasurerCathy SmithSecretaryDwight Zitek

Constitution

Mailing Address: PO Box 186, Coeur d'Alene, ID 83816 Phone: (208) 906.8299 Web site: www.cpidaho.org

Email: actingchairman@cpidaho.org

Chairman F.W. Whitley
Vice Chair Anthony Tomkins
Treasurer Raymond J. Writz
Secretary Jasmine Barrett



Primary Election ~ **Abstract of Votes**

May 15, 2018

UNITED STATES REPRESENTATIVE—DISTRICT 1

			TCLI TCL)L1 1 1 1 1 1 1	VL DIO	11001 1				
	DEM	DEM	DEM	REP	REP	REP	REP	REP	REP	REP
	Cristina McNeil	Michael Smith	James Vandermaas	Russ Fulcher	Alex Gallegos	Nick Henderson	David H. Leroy	Luk Malek	Christy Perry	Michael Snyder
Adams Bannock	5,841 120	945 36	1,400 24	12,947 297	1,096 12	319 11	5,652 171	3,172 80	2,783 107	1,973 84
Bear Lake Benewah Bingham Blaine	267	102	62	514	32	49	88	92	79	154
Boise Bonner Bonneville	172 1,117	24 252	30 393	521 2,980	50 220	33 306	293 345	126 1,510	139 571	144 1,572
Boundary Butte Camas	193	42	32	589	50	72	99	254	112	719
Canyon Caribou Cassia Clark	3,228	689	718	8,644	918	239	3,810	1,946	3,682	1,209
Clearwater Custer Elmore Franklin Fremont	205	54	32	477	32	47	116	82	117	102
Gem	299	50	78	1,303	100	59	675	287	304	326
Gooding Idaho Jefferson Jerome	240	74	62	1,217	72	67	385	158	323	487
Kootenai Latah Lemhi	3,257 1,681	745 327	656 334	7,191 1,213	440 103	431 103	817 381	4,631 291	934 338	1,652 500
Lewis Lincoln Madison Minidoka	68	20	14	225	13	16	90	49	63	131
Nez Perce Oneida	960	260	197	1,133	96	79	633	278	351	420
Owyhee Payette Power	116 298	27 69	36 44	690 1,187	35 89	12 50	302 691	123 460	293 365	133 216
Shoshone Teton Twin Falls	425	161	89	354	28	49	66	112	106	124
Valley Washington TOTAL	454 132 19,073	62 25 3,964	90 46 4,337	456 852 42,790	48 44 3,478	33 28 2,003	437 363 15,414	255 246 14,152	269 172 11,108	156 186 10,288
Plurality Percentage	69.7%	14,736 14.5%	15.8%	43.1%	27,376 3.5%	2.0%	15.5%	14.3%	11.2%	10.4%

Primary Election ~ Abstract of Votes (cont.)

May 15, 2018

UNITED STATES REPRESENTATIVE—DISTRICT 2


	DEM	DEM	REP
	Peter Rickards	Aaron Swisher	Mike Simpson
Counties Ada Adams	4,988	11,078	14,334
Bannock Bear Lake	922 26	2,239 44	5,389 1,239
Benewah Bingham Blaine Boise	185 619	374 1,239	5,258 913
Bonner Bonneville	491	1,134	9,587
Boundary Butte Camas	16 6	18 9	583 169
Canyon Caribou Cassia Clark	15 69 4	33 63 8	1,052 2,986 172
Clearwater Custer Elmore Franklin	26 167 24 51	64 298 30 84	895 2,163 1,185 2,501
Fremont Gem Gooding	132	132	1,696
Idaho Jefferson Jerome Kootenai	68 132	102 129	3,856 1,896
Latah Lemhi Lewis	45	106	1,078
Lincoln Madison Minidoka	28 54 88	42 95 93	594 3,865 1,801
Nez Perce Oneida Owyhee	12	15	880
Payette Power Shoshone	58	97	694
Teton Twin Falls Valley	179 582	461 722	707 6,750
Washington TOTAL Plurality	8,987	18,709 9,722	72,243
Percentage	32.4%	67.6%	100.0%

Primary Election ~ Abstract of Votes (cont.) May 15, 2018

SUPRE	EME COURT JUSTICE	APPELIATE CO	URT JUDGE
To Succeed:	G. Richard Bevan	David W. Gratton	Jessica M. Lorello
Counties	G. Richard Bevan	David W. Gratton	Jessica M. Lorello
Ada	49,241	48,624	49,235
Adams	780	726	691
Bannock	8,611	8,522	8,569
Bear Lake	1,303	1,236	1,135
Benewah	1,150	912	851
Bingham	6,041	5,969	5,986
Blaine	2,612	2,578	2,618
Boise	1,221	1,097	1,054
Bonner	6,821	6,734	6,777
Bonneville	9,314	9,093	9,088
Boundary	1,605	1,591	1,609
Butte	627	560	526
Camas	207	184	172
Canyon	20,178	20,109	20,150
Caribou	1,063	1,034	964
Cassia	3,262	3,203	3,197
Clark	168	154	135
Clearwater	1,095	1,064	1,058
Custer	1,017	924	877
Elmore	2,532	2,462	2,457
Franklin –	1,167	1,134	1,103
Fremont	2,757	2,719	2,714
Gem	2,774	2,771	2,724
Gooding	2,113	2,058	2,043
Idaho Jefferson	2,546	2,345	2,120
	3,931	3,850	3,791
Jerome Kootenai	2,258	2,201	2,203
Latah	16,597 4,340	16,720 4,282	16,800 4,270
Lemhi	1,139	1,114	1,092
Lewis	639	564	537
Lincoln	667	641	625
Madison	3,951	3,966	3,949
Minidoka	2,011	1,969	1,985
Nez Perce	3,764	3,692	3,684
Oneida	917	895	902
Owyhee	1,531	1,406	1,279
Payette	2,917	2,891	2,912
Power	822	801	818
Shoshone	1,277	1,264	1,263
Teton	1,239	1,212	1,221
Twin Falls	8,560	7,976	7,924
Valley	1,765	1,750	1,763
Washington	1,786	1,662	1,535
TOTAL	190,316	186,659	186,406
Plurality			
Percentage	100.0%	100.0%	100.0%


Primary Election ~ Abstract of Votes (cont.) May 15, 2018 VOTING STATISTICS

Counties	Total Number of Registered Voters at Cutoff	Number Election Day Registrants	Total Number of Registered Voters	Ballots Cast	% of Registered Voters That Voted
Ada Adams Bannock Bear Lake Benewah Bingham Blaine Boise Bonner Bonneville Boundary Butte Camas Canyon Caribou Cassia Clark Clearwater Custer Elmore Franklin Fremont Gem Gooding Idaho Jefferson Jerome Kootenai Latah Lemhi Lewis Lincoln Madison Minidoka Nez Perce Oneida Owyhee Payette Power Shoshone Teton Twin Falls	232,395 2,448 39,856 3,289 4,999 18,893 12,553 4,514 24,543 50,896 6,023 1,553 662 84,827 3,596 9,190 362 4,323 2,740 9,947 6,089 6,540 9,285 6,022 9,507 12,966 7,796 76,980 21,524 4,724 1,999 2,087 18,067 7,655 20,845 2,472 4,778 10,533 3,249 6,300 5,956 34,332	6,673 56 481 57 51 451 218 108 393 808 80 50 19 2,313 60 212 39 30 85 148 50 210 234 135 107 256 200 1,324 379 35 45 97 472 99 169 57 172 222 44 69 79 867	239,068 2,504 40,337 3,346 5,050 19,344 12,771 4,622 24,936 51,704 6,103 1,603 681 87,140 3,656 9,402 401 4,353 2,825 10,095 6,139 6,750 9,519 6,157 9,614 13,222 7,996 78,304 21,903 4,759 2,044 2,184 18,539 7,754 21,014 2,529 4,950 10,755 3,293 6,369 6,035 35,199	78,796 1,078 10,672 1,530 1,726 7,619 3,922 1,765 11,100 14,730 2,432 766 250 27,268 1,308 3,820 218 1,511 1,430 3,270 1,409 3,136 3,743 2,610 3,532 5,124 2,707 22,705 6,286 1,531 1,112 844 5,009 2,420 4,920 1,152 2,107 3,752 1,012 1,893 1,874 10,572	33.0% 43.1% 26.46% 45.7% 34.2% 39.4% 30.7% 38.19% 44.5% 28.49% 39.85% 47.8% 36.71% 31.29% 35.8% 40.63% 54.36% 34.71% 50.6% 32.39% 22.95% 46.46% 39.32% 42.39% 36.74% 38.75% 33.9% 29.0% 28.70% 32.17% 54.4% 38.6% 27.02% 31.21% 23.41% 45.55% 42.57% 34.89% 30.7% 29.72% 31.1% 30.03%
Valley Washington TOTAL	6,164 5,062 808,541	182 109 17,945	6,346 5,171 826,486	2,574 2,232 269,467	40.56% 43.16% 32.60%



Union Pacific Mainline Depot

Photo Courtesy of Jeff Harvey



Guffey Bridge

Photo Courtesy of Laura Weston



General Election ~ **Abstract of Votes**

November 6, 2018

UNITED STATES REPRESENTATIVE—DISTRICT 1

		-	CLI ICLULIA	1711111	Dibliddi	-		
	IND	IND	IND	REP	LIB	DEM	CON	IND
	Gordon	Paul	Natalie M	. Russ	W. Scott	Cristina	Pro-	Michael J
	Counsil	Farmer	Fleming	Fulcher	Howard	McNeil	Life	Rath (W/I)
Counties								` `
Ada	286	1,210	1,882	56,449	1,831	30,372	854	38
Adams	7	46	40	1,291	33	427	12	0
Bannock	,	10	10	1,2/1		127		Ŭ
Bear Lake								
Benewah	18	58	71	2,471	61	894	41	1
Bingham	10	30	/ 1	2,771	01	074	71	1
Blaine								
Boise	19	93	65	2,346	68	800	36	0
Bonner	42	191	303		365		188	4
	42	191	303	11,067	305	6,061	188	4
Bonneville	_	F0	75	2.005	(0	000	(0	0
Boundary	5	58	75	3,005	62	929	60	0
Butte								
Camas								
Canyon	210	1,178	1,249	40,512	1,115	17,690	713	25
Caribou								
Cassia								
Clark								
Clearwater	10	46	67	2,188	43	710	24	0
Custer								
Elmore								
Franklin								
Fremont								
Gem	30	133	158	5,173	85	1,315	90	3
Gooding								
Idaho	23	131	95	5,191	101	1,276	72	0
Jefferson								
Jerome								
Kootenai	148	385	993	36,669	810	16,665	504	6
Latah	71	197	316	6,307	317	8,177	151	2
Lemhi								
Lewis	5	31	24	1,006	21	266	11	0
Lincoln								
Madison								
Minidoka								
Nez Perce	52	224	370	8,225	206	4,930	160	0
Oneida				,		,		
Owyhee	22	66	62	2,586	37	599	30	0
Payette	49	143	134	5,464	102	1,471	95	3
Power				.,		,		
Shoshone	23	111	119	2,328	50	1,427	72	0
Teton			/	_,		-,,	, =	_
Twin Falls								
Valley	19	112	103	2,608	70	2,123	46	9
Washington	15	66	62	2,833	58	790	22	0
TOTAL	1,054	4,479		197,719	5,435	96,922	3,181	91
Plurality	1,054	T,T/7	-	100,797	J, 1 JJ	70,744	3,101	71
Percentage	0.33%	1.42%	1.96%	62.75%	1.73%	30.76%	1.01%	0.03%
1 creentage	5.5570	1.14/0	1.7070	52., 570	1.7070	20.,070	1.01/0	0.0070



General Election ~ Abstract of Votes (cont.) November 6, 2018

Counties YES NO YES NO Ada 97,835 91,405 131,918 57,475 Adams 1,074 804 1,126 739 Bannock 13,632 15,412 19,239 9,884 Bear Lake 863 1,291 1,104 1,042 Benewah 1,834 1,934 1,783 1,935 Bingham 5,411 7,853 6,905 6,290 Blaine 4,228 6,050 8,348 2,098 Boise 1,985 1,553 1,937 1,526 Bonner 6,555 11,877 9,867 8,717 Bonneville 14,495 20,714 20,243 15,030 Boundary 1,524 2,715 1,935 2,313 Butte 571 465 549 490 Camas 301 238 311 226 Canyon 32,560 30,838 35,973 27,321 Caribo		PROP ONE			PROP TWO		
Counties YES NO YES NO Ada 97,835 91,405 131,918 57,475 Adams 1,074 804 1,126 739 Bannock 13,632 15,412 19,239 9,884 Bear Lake 863 1,291 1,104 1,042 Benewah 1,834 1,934 1,783 1,935 Bingham 5,411 7,853 6,905 6,290 Blaine 4,228 6,050 8,348 2,098 Boise 1,985 1,553 1,937 1,526 Bonner 6,555 11,877 9,867 8,717 Bonner 6,555 11,877 2,9367 2,313		Historio	al Horse	Medicaid Expansion			
Adams 1,074 804 1,126 739 Bannock 13,632 15,412 19,239 9,884 Bear Lake 863 1,291 1,104 1,042 Benewah 1,834 1,934 1,783 1,935 Bingham 5,411 7,853 6,905 6,290 Blaine 4,228 6,050 8,348 2,098 Boise 1,985 1,553 1,937 1,526 Bonner 6,555 11,877 9,867 8,717 Bonneville 14,495 20,714 20,243 15,030 Butte 571 465 549 490 Camas 301 238 311 226 Canyon 32,560 30,838 35,973 27,321 Caribou 1,007 1,242 1,240 1,009 Cassia 2,442 3,736 3,037 3,145 Clark 127 124 137 113 Clearwater 1,360 1,787 1,686 1,480 Custer 1,266 884 1,070 1,068 Elmore 3,884 3,093 4,081 2,894 Franklin 1,465 2,344 1,603 2,199 Fremont 1,896 2,899 2,299 2,490 Gem 4,188 2,931 3,743 3,356 Gooding 2,276 2,154 2,445 1,969 Idaho 2,933 4,080 2,933 4,101 Jefferson 3,263 5,520 3,589 5,176 Jerome 2,639 2,748 3,073 2,321 Latah 5,156 10,573 11,269 4,661 Lemhi 1,849 1,599 1,960 1,496 Lewis 550 841 718 669 Lincoln 738 716 919 534 Madison 2,005 6,848 4,086 4,761 Minidoka 2,378 2,762 2,688 2,453 Nez Perce 6,184 8,215 9,138 5,315 Oneida 685 855 735 804 Owyhee 2,148 1,291 1,751 1,654 Payette 4,329 3,232 4,262 3,272 Power 1,259 1,024 1,306 878 Noshone 2,115 2,138 2,473 1,772 Teton 1,859 2,841 3,396 1,368 Twin Falls 10,731 13,721 14,205 10,225 Valley 2,563 2,594 3,488 1,694 Washington 2,226 1,702 2,165 1,729 TOTAL Plurality 45,712 127,540		Rae	cing		_		
Adams 1,074 804 1,126 739 Bannock 13,632 15,412 19,239 9,884 Bear Lake 863 1,291 1,104 1,042 Benewah 1,834 1,934 1,783 1,935 Bingham 5,411 7,853 6,905 6,290 Blaine 4,228 6,050 8,348 2,098 Boise 1,985 1,553 1,937 1,526 Bonner 6,555 11,877 9,867 8,717 Bonneville 14,495 20,714 20,243 15,030 Boundary 1,524 2,715 1,935 2,313 Butte 571 465 549 490 Camas 301 238 311 226 Canyon 32,560 30,838 35,973 27,321 Caribou 1,007 1,242 1,240 1,009 Cassia 2,442 3,736 3,037 3,145 <td< td=""><td>Counties</td><td>YES</td><td>NO</td><td>YES</td><td>NO</td></td<>	Counties	YES	NO	YES	NO		
Adams 1,074 804 1,126 739 Bannock 13,632 15,412 19,239 9,884 Bear Lake 863 1,291 1,104 1,042 Benewah 1,834 1,934 1,783 1,935 Bingham 5,411 7,853 6,905 6,290 Blaine 4,228 6,050 8,348 2,098 Boise 1,985 1,553 1,937 1,526 Bonner 6,555 11,877 9,867 8,717 Bonneville 14,495 20,714 20,243 15,030 Boundary 1,524 2,715 1,935 2,313 Butte 571 465 549 490 Camas 301 238 311 226 Canyon 32,560 30,838 35,973 27,321 Caribou 1,007 1,242 1,240 1,009 Cassia 2,442 3,736 3,037 3,145 <td< td=""><td>Ada</td><td>97,835</td><td>91,405</td><td>131,918</td><td>57,475</td></td<>	Ada	97,835	91,405	131,918	57,475		
Bear Lake 863 1,291 1,104 1,042 Benewah 1,834 1,934 1,783 1,935 Bingham 5,411 7,853 6,905 6,290 Blaine 4,228 6,050 8,348 2,098 Boise 1,985 1,553 1,937 1,526 Bonner 6,555 11,877 9,867 8,717 Bonneville 14,495 20,714 20,243 15,030 Boundary 1,524 2,715 1,935 2,313 Butte 571 465 549 490 Camas 301 238 311 226 Camyon 32,560 30,838 35,973 27,321 Caribou 1,007 1,242 1,240 1,009 Cassia 2,442 3,736 3,037 3,145 Clark 127 124 137 113 Clark 127 124 137 113 Clary	Adams	1,074	804		739		
Benewah 1,834 1,934 1,783 1,935 Bingham 5,411 7,853 6,905 6,290 Blaine 4,228 6,050 8,348 2,098 Boise 1,985 1,553 1,937 1,526 Bonner 6,555 11,877 9,867 8,717 Bonneville 14,495 20,714 20,243 15,030 Boundary 1,524 2,715 1,935 2,313 Butte 571 465 549 490 Camas 301 238 311 226 Canyon 32,560 30,838 35,973 27,321 Caribou 1,007 1,242 1,240 1,009 Cassia 2,442 3,736 3,037 3,145 Clark 127 124 137 113 Clearwater 1,360 1,787 1,686 1,480 Custer 1,266 884 1,070 1,068 Elmore	Bannock	13,632	15,412	19,239	9,884		
Bingham 5,411 7,853 6,905 6,290 Blaine 4,228 6,050 8,348 2,098 Boise 1,985 1,553 1,937 1,526 Bonner 6,555 11,877 9,867 8,717 Bonneville 14,495 20,714 20,243 15,030 Boundary 1,524 2,715 1,935 2,313 Butte 571 465 549 490 Camas 301 238 311 226 Canylon 32,560 30,838 35,973 27,321 Caribou 1,007 1,242 1,240 1,009 Cassia 2,442 3,736 3,037 3,145 Clark 127 124 137 113 Clearwater 1,360 1,787 1,686 1,480 Custer 1,266 884 1,070 1,068 Elmore 3,884 3,093 4,081 2,894 Frankl	Bear Lake	863	1,291	1,104	1,042		
Blaine 4,228 6,050 8,348 2,098 Boise 1,985 1,553 1,937 1,526 Bonner 6,555 11,877 9,867 8,717 Bonneville 14,495 20,714 20,243 15,030 Boundary 1,524 2,715 1,935 2,313 Butte 571 465 549 490 Camas 301 238 311 226 Canyon 32,560 30,838 35,973 27,321 Caribou 1,007 1,242 1,240 1,009 Cassia 2,442 3,736 3,037 3,145 Clark 127 124 137 113 Clearwater 1,360 1,787 1,686 1,480 Custer 1,266 884 1,070 1,068 Elmore 3,884 3,093 4,081 2,894 Franklin 1,465 2,344 1,603 2,199 Fremon	Benewah	1,834	1,934	1,783	1,935		
Boise 1,985 1,553 1,937 1,526 Bonner 6,555 11,877 9,867 8,717 Bonneville 14,495 20,714 20,243 15,030 Boundary 1,524 2,715 1,935 2,313 Butte 571 465 549 490 Camas 301 238 311 226 Canyon 32,560 30,838 35,973 27,321 Caribou 1,007 1,242 1,240 1,009 Cassia 2,442 3,736 3,037 3,145 Clark 127 124 137 113 Clearwater 1,360 1,787 1,686 1,480 Custer 1,266 884 1,070 1,068 Elmore 3,884 3,093 4,081 2,894 Franklin 1,465 2,344 1,603 2,199 Fremont 1,896 2,899 2,299 2,490 Gem </td <td>Bingham</td> <td>5,411</td> <td>7,853</td> <td>6,905</td> <td>6,290</td>	Bingham	5,411	7,853	6,905	6,290		
Bonner 6,555 11,877 9,867 8,717 Bonneville 14,495 20,714 20,243 15,030 Boundary 1,524 2,715 1,935 2,313 Butte 571 465 549 490 Camas 301 238 311 226 Canyon 32,560 30,838 35,973 27,321 Caribou 1,007 1,242 1,240 1,009 Cassia 2,442 3,736 3,037 3,145 Clark 127 124 137 113 Clearwater 1,360 1,787 1,686 1,480 Custer 1,266 884 1,070 1,068 Elmore 3,884 3,093 4,081 2,894 Franklin 1,465 2,344 1,603 2,199 Fremont 1,896 2,899 2,299 2,490 Gem 4,188 2,931 3,743 3,356 Gooding				8,348			
Bonneville Boundary 14,495 20,714 20,243 15,030 Boundary 1,524 2,715 1,935 2,313 Butte 571 465 549 490 Camas 301 238 311 226 Canyon 32,560 30,838 35,973 27,321 Caribou 1,007 1,242 1,240 1,009 Cassia 2,442 3,736 3,037 3,145 Clark 127 124 137 113 Clearwater 1,360 1,787 1,686 1,480 Custer 1,266 884 1,070 1,068 Elmore 3,884 3,093 4,081 2,894 Franklin 1,465 2,849 2,299 2,490 Gem 4,188 2,931 3,743 3,356 Gooding 2,276 2,154 2,445 1,969 Idaho 2,933 4,080 2,933 4,101	Boise	1,985	1,553	1,937	1,526		
Bonneville Boundary 14,495 20,714 20,243 15,030 Boundary 1,524 2,715 1,935 2,313 Butte 571 465 549 490 Camas 301 238 311 226 Canyon 32,560 30,838 35,973 27,321 Caribou 1,007 1,242 1,240 1,009 Cassia 2,442 3,736 3,037 3,145 Clark 127 124 137 113 Clearwater 1,360 1,787 1,686 1,480 Custer 1,266 884 1,070 1,068 Elmore 3,884 3,093 4,081 2,894 Franklin 1,465 2,849 2,299 2,490 Gem 4,188 2,931 3,743 3,356 Gooding 2,276 2,154 2,445 1,969 Idaho 2,933 4,080 2,933 4,101	Bonner						
Boundary 1,524 2,715 1,935 2,313 Butte 571 465 549 490 Camas 301 238 311 226 Canyon 32,560 30,838 35,973 27,321 Caribou 1,007 1,242 1,240 1,009 Cassia 2,442 3,736 3,037 3,145 Clark 127 124 137 113 Clearwater 1,360 1,787 1,686 1,480 Custer 1,266 884 1,070 1,068 Elmore 3,884 3,093 4,081 2,894 Franklin 1,465 2,344 1,603 2,199 Fremont 1,896 2,899 2,299 2,490 Gem 4,188 2,931 3,743 3,356 Gooding 2,276 2,154 2,445 1,969 Idaho 2,933 4,080 2,933 4,101 Jefferson	Bonneville				15,030		
Butte					· · ·		
Canyon 32,560 30,838 35,973 27,321 Caribou 1,007 1,242 1,240 1,009 Cassia 2,442 3,736 3,037 3,145 Clark 127 124 137 113 Clearwater 1,360 1,787 1,686 1,480 Custer 1,266 884 1,070 1,068 Elmore 3,884 3,093 4,081 2,894 Franklin 1,465 2,344 1,603 2,199 Fremont 1,896 2,899 2,299 2,490 Gem 4,188 2,931 3,743 3,356 Gooding 2,276 2,154 2,445 1,969 Idaho 2,933 4,080 2,933 4,101 Jefferson 3,263 5,520 3,589 5,176 Jerome 2,639 2,748 3,073 2,321 Kootenai 19,823 36,281 28,374 27,875	•		465		490		
Caribou 1,007 1,242 1,240 1,009 Cassia 2,442 3,736 3,037 3,145 Clark 127 124 137 113 Clearwater 1,360 1,787 1,686 1,480 Custer 1,266 884 1,070 1,068 Elmore 3,884 3,093 4,081 2,894 Franklin 1,465 2,344 1,603 2,199 Fremont 1,896 2,899 2,299 2,490 Gem 4,188 2,931 3,743 3,356 Gooding 2,276 2,154 2,445 1,969 Idaho 2,933 4,080 2,933 4,101 Jefferson 3,263 5,520 3,589 5,176 Jerome 2,639 2,748 3,073 2,321 Kootenai 19,823 36,281 28,374 27,875 Latah 5,156 10,573 11,269 4,661	Camas	301	238	311	226		
Caribou 1,007 1,242 1,240 1,009 Cassia 2,442 3,736 3,037 3,145 Clark 127 124 137 113 Clearwater 1,360 1,787 1,686 1,480 Custer 1,266 884 1,070 1,068 Elmore 3,884 3,093 4,081 2,894 Franklin 1,465 2,344 1,603 2,199 Fremont 1,896 2,899 2,299 2,490 Gem 4,188 2,931 3,743 3,356 Gooding 2,276 2,154 2,445 1,969 Idaho 2,933 4,080 2,933 4,101 Jefferson 3,263 5,520 3,589 5,176 Jerome 2,639 2,748 3,073 2,321 Kootenai 19,823 36,281 28,374 27,875 Latah 5,156 10,573 11,269 4,661	Canyon	32,560	30,838	35,973	27,321		
Cassia 2,442 3,736 3,037 3,145 Clark 127 124 137 113 Clearwater 1,360 1,787 1,686 1,480 Custer 1,266 884 1,070 1,068 Elmore 3,884 3,093 4,081 2,894 Franklin 1,465 2,344 1,603 2,199 Fremont 1,896 2,899 2,299 2,490 Gem 4,188 2,931 3,743 3,356 Gooding 2,276 2,154 2,445 1,969 Idaho 2,933 4,080 2,933 4,101 Jefferson 3,263 5,520 3,589 5,176 Jerome 2,639 2,748 3,073 2,321 Kootenai 19,823 36,281 28,374 27,875 Latah 5,156 10,573 11,269 4,661 Lemhi 1,849 1,599 1,960 1,496							
Clark 127 124 137 113 Clearwater 1,360 1,787 1,686 1,480 Custer 1,266 884 1,070 1,068 Elmore 3,884 3,093 4,081 2,894 Franklin 1,465 2,344 1,603 2,199 Fremont 1,896 2,899 2,299 2,490 Gem 4,188 2,931 3,743 3,356 Gooding 2,276 2,154 2,445 1,969 Idaho 2,933 4,080 2,933 4,101 Jefferson 3,263 5,520 3,589 5,176 Jerome 2,639 2,748 3,073 2,321 Kootenai 19,823 36,281 28,374 27,875 Latah 5,156 10,573 11,269 4,661 Lemhi 1,849 1,599 1,960 1,496 Lewis 550 841 718 669 Linco	Cassia	2,442			3,145		
Custer 1,266 884 1,070 1,068 Elmore 3,884 3,093 4,081 2,894 Franklin 1,465 2,344 1,603 2,199 Fremont 1,896 2,899 2,299 2,490 Gem 4,188 2,931 3,743 3,356 Gooding 2,276 2,154 2,445 1,969 Idaho 2,933 4,080 2,933 4,101 Jefferson 3,263 5,520 3,589 5,176 Jerome 2,639 2,748 3,073 2,321 Kootenai 19,823 36,281 28,374 27,875 Latah 5,156 10,573 11,269 4,661 Lemhi 1,849 1,599 1,960 1,496 Lewis 550 841 718 669 Lincoln 738 716 919 534 Madison 2,005 6,848 4,086 4,761 Minido	Clark				· · · · · · · · · · · · · · · · · · ·		
Custer 1,266 884 1,070 1,068 Elmore 3,884 3,093 4,081 2,894 Franklin 1,465 2,344 1,603 2,199 Fremont 1,896 2,899 2,299 2,490 Gem 4,188 2,931 3,743 3,356 Gooding 2,276 2,154 2,445 1,969 Idaho 2,933 4,080 2,933 4,101 Jefferson 3,263 5,520 3,589 5,176 Jerome 2,639 2,748 3,073 2,321 Kootenai 19,823 36,281 28,374 27,875 Latah 5,156 10,573 11,269 4,661 Lemhi 1,849 1,599 1,960 1,496 Lewis 550 841 718 669 Lincoln 738 716 919 534 Madison 2,005 6,848 4,086 4,761 Minido	Clearwater	1,360	1,787	1,686	1,480		
Elmore 3,884 3,093 4,081 2,894 Franklin 1,465 2,344 1,603 2,199 Fremont 1,896 2,899 2,299 2,490 Gem 4,188 2,931 3,743 3,356 Gooding 2,276 2,154 2,445 1,969 Idaho 2,933 4,080 2,933 4,101 Jefferson 3,263 5,520 3,589 5,176 Jerome 2,639 2,748 3,073 2,321 Kootenai 19,823 36,281 28,374 27,875 Latah 5,156 10,573 11,269 4,661 Lemhi 1,849 1,599 1,960 1,496 Lewis 550 841 718 669 Lincoln 738 716 919 534 Madison 2,005 6,848 4,086 4,761 Minidoka 2,378 2,762 2,688 2,453 Nez Perce 6,184 8,215 9,138 5,315 Oneida 685 855 735 804 Owyhee 2,148 1,291 1,751 1,654 Payette 4,329 3,232 4,262 3,272 Power 1,259 1,024 1,306 878 Shoshone 2,115 2,138 2,473 1,772 Teton 1,859 2,841 3,396 1,368 Twin Falls 10,731 13,721 14,205 10,225 Valley 2,563 2,594 3,488 1,694 Washington 2,226 1,702 2,165 1,729 TOTAL 278,212 323,924 365,107 237,567	Custer				· · · · · · · · · · · · · · · · · · ·		
Franklin 1,465 2,344 1,603 2,199 Fremont 1,896 2,899 2,299 2,490 Gem 4,188 2,931 3,743 3,356 Gooding 2,276 2,154 2,445 1,969 Idaho 2,933 4,080 2,933 4,101 Jefferson 3,263 5,520 3,589 5,176 Jerome 2,639 2,748 3,073 2,321 Kootenai 19,823 36,281 28,374 27,875 Latah 5,156 10,573 11,269 4,661 Lemhi 1,849 1,599 1,960 1,496 Lewis 550 841 718 669 Lincoln 738 716 919 534 Madison 2,005 6,848 4,086 4,761 Minidoka 2,378 2,762 2,688 2,453 Nez Perce 6,184 8,215 9,138 5,315 <td< td=""><td>Elmore</td><td></td><td>3,093</td><td></td><td></td></td<>	Elmore		3,093				
Fremont 1,896 2,899 2,299 2,490 Gem 4,188 2,931 3,743 3,356 Gooding 2,276 2,154 2,445 1,969 Idaho 2,933 4,080 2,933 4,101 Jefferson 3,263 5,520 3,589 5,176 Jerome 2,639 2,748 3,073 2,321 Kootenai 19,823 36,281 28,374 27,875 Latah 5,156 10,573 11,269 4,661 Lemhi 1,849 1,599 1,960 1,496 Lewis 550 841 718 669 Lincoln 738 716 919 534 Madison 2,005 6,848 4,086 4,761 Minidoka 2,378 2,762 2,688 2,453 Nez Perce 6,184 8,215 9,138 5,315 Oneida 685 855 735 804 Owyhee <td></td> <td></td> <td>,</td> <td></td> <td>· /</td>			,		· /		
Gem 4,188 2,931 3,743 3,356 Gooding 2,276 2,154 2,445 1,969 Idaho 2,933 4,080 2,933 4,101 Jefferson 3,263 5,520 3,589 5,176 Jerome 2,639 2,748 3,073 2,321 Kootenai 19,823 36,281 28,374 27,875 Latah 5,156 10,573 11,269 4,661 Lemhi 1,849 1,599 1,960 1,496 Lewis 550 841 718 669 Lincoln 738 716 919 534 Madison 2,005 6,848 4,086 4,761 Minidoka 2,378 2,762 2,688 2,453 Nez Perce 6,184 8,215 9,138 5,315 Oneida 685 855 735 804 Owyhee 2,148 1,291 1,751 1,654 Payette <td>Fremont</td> <td></td> <td></td> <td></td> <td>· · · · · · · · · · · · · · · · · · ·</td>	Fremont				· · · · · · · · · · · · · · · · · · ·		
Gooding 2,276 2,154 2,445 1,969 Idaho 2,933 4,080 2,933 4,101 Jefferson 3,263 5,520 3,589 5,176 Jerome 2,639 2,748 3,073 2,321 Kootenai 19,823 36,281 28,374 27,875 Latah 5,156 10,573 11,269 4,661 Lemhi 1,849 1,599 1,960 1,496 Lewis 550 841 718 669 Lincoln 738 716 919 534 Madison 2,005 6,848 4,086 4,761 Minidoka 2,378 2,762 2,688 2,453 Nez Perce 6,184 8,215 9,138 5,315 Oneida 685 855 735 804 Owyhee 2,148 1,291 1,751 1,654 Payette 4,329 3,232 4,262 3,272 Power<			,				
Idaho 2,933 4,080 2,933 4,101 Jefferson 3,263 5,520 3,589 5,176 Jerome 2,639 2,748 3,073 2,321 Kootenai 19,823 36,281 28,374 27,875 Latah 5,156 10,573 11,269 4,661 Lemhi 1,849 1,599 1,960 1,496 Lewis 550 841 718 669 Lincoln 738 716 919 534 Madison 2,005 6,848 4,086 4,761 Minidoka 2,378 2,762 2,688 2,453 Nez Perce 6,184 8,215 9,138 5,315 Oneida 685 855 735 804 Owyhee 2,148 1,291 1,751 1,654 Payette 4,329 3,232 4,262 3,272 Power 1,259 1,024 1,306 878 Shoshone </td <td></td> <td></td> <td></td> <td></td> <td>· · · · · · · · · · · · · · · · · · ·</td>					· · · · · · · · · · · · · · · · · · ·		
Jefferson 3,263 5,520 3,589 5,176 Jerome 2,639 2,748 3,073 2,321 Kootenai 19,823 36,281 28,374 27,875 Latah 5,156 10,573 11,269 4,661 Lemhi 1,849 1,599 1,960 1,496 Lewis 550 841 718 669 Lincoln 738 716 919 534 Madison 2,005 6,848 4,086 4,761 Minidoka 2,378 2,762 2,688 2,453 Nez Perce 6,184 8,215 9,138 5,315 Oneida 685 855 735 804 Owyhee 2,148 1,291 1,751 1,654 Payette 4,329 3,232 4,262 3,272 Power 1,259 1,024 1,306 878 Shoshone 2,115 2,138 2,473 1,772 Teton </td <td></td> <td></td> <td></td> <td></td> <td>· · · · · · · · · · · · · · · · · · ·</td>					· · · · · · · · · · · · · · · · · · ·		
Jerome 2,639 2,748 3,073 2,321 Kootenai 19,823 36,281 28,374 27,875 Latah 5,156 10,573 11,269 4,661 Lemhi 1,849 1,599 1,960 1,496 Lewis 550 841 718 669 Lincoln 738 716 919 534 Madison 2,005 6,848 4,086 4,761 Minidoka 2,378 2,762 2,688 2,453 Nez Perce 6,184 8,215 9,138 5,315 Oneida 685 855 735 804 Owyhee 2,148 1,291 1,751 1,654 Payette 4,329 3,232 4,262 3,272 Power 1,259 1,024 1,306 878 Shoshone 2,115 2,138 2,473 1,772 Teton 1,859 2,841 3,396 1,368 Twin Falls<	Jefferson		5,520		5,176		
Latah 5,156 10,573 11,269 4,661 Lemhi 1,849 1,599 1,960 1,496 Lewis 550 841 718 669 Lincoln 738 716 919 534 Madison 2,005 6,848 4,086 4,761 Minidoka 2,378 2,762 2,688 2,453 Nez Perce 6,184 8,215 9,138 5,315 Oneida 685 855 735 804 Owyhee 2,148 1,291 1,751 1,654 Payette 4,329 3,232 4,262 3,272 Power 1,259 1,024 1,306 878 Shoshone 2,115 2,138 2,473 1,772 Teton 1,859 2,841 3,396 1,368 Twin Falls 10,731 13,721 14,205 10,225 Valley 2,563 2,594 3,488 1,694 Washingto	Jerome				· · · · · · · · · · · · · · · · · · ·		
Latah 5,156 10,573 11,269 4,661 Lemhi 1,849 1,599 1,960 1,496 Lewis 550 841 718 669 Lincoln 738 716 919 534 Madison 2,005 6,848 4,086 4,761 Minidoka 2,378 2,762 2,688 2,453 Nez Perce 6,184 8,215 9,138 5,315 Oneida 685 855 735 804 Owyhee 2,148 1,291 1,751 1,654 Payette 4,329 3,232 4,262 3,272 Power 1,259 1,024 1,306 878 Shoshone 2,115 2,138 2,473 1,772 Teton 1,859 2,841 3,396 1,368 Twin Falls 10,731 13,721 14,205 10,225 Valley 2,563 2,594 3,488 1,694 Washingto	Kootenai		,		· /		
Lemhi 1,849 1,599 1,960 1,496 Lewis 550 841 718 669 Lincoln 738 716 919 534 Madison 2,005 6,848 4,086 4,761 Minidoka 2,378 2,762 2,688 2,453 Nez Perce 6,184 8,215 9,138 5,315 Oneida 685 855 735 804 Owyhee 2,148 1,291 1,751 1,654 Payette 4,329 3,232 4,262 3,272 Power 1,259 1,024 1,306 878 Shoshone 2,115 2,138 2,473 1,772 Teton 1,859 2,841 3,396 1,368 Twin Falls 10,731 13,721 14,205 10,225 Valley 2,563 2,594 3,488 1,694 Washington 2,226 1,702 2,165 1,729 TOTAL<	Latah	5,156	10,573	11,269	4,661		
Lewis 550 841 718 669 Lincoln 738 716 919 534 Madison 2,005 6,848 4,086 4,761 Minidoka 2,378 2,762 2,688 2,453 Nez Perce 6,184 8,215 9,138 5,315 Oneida 685 855 735 804 Owyhee 2,148 1,291 1,751 1,654 Payette 4,329 3,232 4,262 3,272 Power 1,259 1,024 1,306 878 Shoshone 2,115 2,138 2,473 1,772 Teton 1,859 2,841 3,396 1,368 Twin Falls 10,731 13,721 14,205 10,225 Valley 2,563 2,594 3,488 1,694 Washington 2,226 1,702 2,165 1,729 TOTAL 278,212 323,924 365,107 237,567 <t< td=""><td>Lemhi</td><td></td><td></td><td></td><td>· · · · · · · · · · · · · · · · · · ·</td></t<>	Lemhi				· · · · · · · · · · · · · · · · · · ·		
Madison 2,005 6,848 4,086 4,761 Minidoka 2,378 2,762 2,688 2,453 Nez Perce 6,184 8,215 9,138 5,315 Oneida 685 855 735 804 Owyhee 2,148 1,291 1,751 1,654 Payette 4,329 3,232 4,262 3,272 Power 1,259 1,024 1,306 878 Shoshone 2,115 2,138 2,473 1,772 Teton 1,859 2,841 3,396 1,368 Twin Falls 10,731 13,721 14,205 10,225 Valley 2,563 2,594 3,488 1,694 Washington 2,226 1,702 2,165 1,729 TOTAL 278,212 323,924 365,107 237,567 Plurality 45,712 127,540	Lewis				· /		
Minidoka 2,378 2,762 2,688 2,453 Nez Perce 6,184 8,215 9,138 5,315 Oneida 685 855 735 804 Owyhee 2,148 1,291 1,751 1,654 Payette 4,329 3,232 4,262 3,272 Power 1,259 1,024 1,306 878 Shoshone 2,115 2,138 2,473 1,772 Teton 1,859 2,841 3,396 1,368 Twin Falls 10,731 13,721 14,205 10,225 Valley 2,563 2,594 3,488 1,694 Washington 2,226 1,702 2,165 1,729 TOTAL 278,212 323,924 365,107 237,567 Plurality 45,712 127,540 237,567	Lincoln	738	716	919	534		
Minidoka 2,378 2,762 2,688 2,453 Nez Perce 6,184 8,215 9,138 5,315 Oneida 685 855 735 804 Owyhee 2,148 1,291 1,751 1,654 Payette 4,329 3,232 4,262 3,272 Power 1,259 1,024 1,306 878 Shoshone 2,115 2,138 2,473 1,772 Teton 1,859 2,841 3,396 1,368 Twin Falls 10,731 13,721 14,205 10,225 Valley 2,563 2,594 3,488 1,694 Washington 2,226 1,702 2,165 1,729 TOTAL 278,212 323,924 365,107 237,567 Plurality 45,712 127,540 237,567	Madison	2,005	6,848	4,086	4,761		
Nez Perce 6,184 8,215 9,138 5,315 Oneida 685 855 735 804 Owyhee 2,148 1,291 1,751 1,654 Payette 4,329 3,232 4,262 3,272 Power 1,259 1,024 1,306 878 Shoshone 2,115 2,138 2,473 1,772 Teton 1,859 2,841 3,396 1,368 Twin Falls 10,731 13,721 14,205 10,225 Valley 2,563 2,594 3,488 1,694 Washington 2,226 1,702 2,165 1,729 TOTAL 278,212 323,924 365,107 237,567 Plurality 45,712 127,540 237,567					· · · · · · · · · · · · · · · · · · ·		
Owyhee 2,148 1,291 1,751 1,654 Payette 4,329 3,232 4,262 3,272 Power 1,259 1,024 1,306 878 Shoshone 2,115 2,138 2,473 1,772 Teton 1,859 2,841 3,396 1,368 Twin Falls 10,731 13,721 14,205 10,225 Valley 2,563 2,594 3,488 1,694 Washington 2,226 1,702 2,165 1,729 TOTAL 278,212 323,924 365,107 237,567 Plurality 45,712 127,540 327,540	Nez Perce				· · ·		
Payette 4,329 3,232 4,262 3,272 Power 1,259 1,024 1,306 878 Shoshone 2,115 2,138 2,473 1,772 Teton 1,859 2,841 3,396 1,368 Twin Falls 10,731 13,721 14,205 10,225 Valley 2,563 2,594 3,488 1,694 Washington 2,226 1,702 2,165 1,729 TOTAL 278,212 323,924 365,107 237,567 Plurality 45,712 127,540 327,540	Oneida	685	855	735	804		
Payette 4,329 3,232 4,262 3,272 Power 1,259 1,024 1,306 878 Shoshone 2,115 2,138 2,473 1,772 Teton 1,859 2,841 3,396 1,368 Twin Falls 10,731 13,721 14,205 10,225 Valley 2,563 2,594 3,488 1,694 Washington 2,226 1,702 2,165 1,729 TOTAL 278,212 323,924 365,107 237,567 Plurality 45,712 127,540 327,540							
Power 1,259 1,024 1,306 878 Shoshone 2,115 2,138 2,473 1,772 Teton 1,859 2,841 3,396 1,368 Twin Falls 10,731 13,721 14,205 10,225 Valley 2,563 2,594 3,488 1,694 Washington 2,226 1,702 2,165 1,729 TOTAL 278,212 323,924 365,107 237,567 Plurality 45,712 127,540 237,567					· · ·		
Shoshone 2,115 2,138 2,473 1,772 Teton 1,859 2,841 3,396 1,368 Twin Falls 10,731 13,721 14,205 10,225 Valley 2,563 2,594 3,488 1,694 Washington 2,226 1,702 2,165 1,729 TOTAL 278,212 323,924 365,107 237,567 Plurality 45,712 127,540	•				· · · · · · · · · · · · · · · · · · ·		
Teton 1,859 2,841 3,396 1,368 Twin Falls 10,731 13,721 14,205 10,225 Valley 2,563 2,594 3,488 1,694 Washington 2,226 1,702 2,165 1,729 TOTAL 278,212 323,924 365,107 237,567 Plurality 45,712 127,540							
Twin Falls 10,731 13,721 14,205 10,225 Valley 2,563 2,594 3,488 1,694 Washington 2,226 1,702 2,165 1,729 TOTAL 278,212 323,924 365,107 237,567 Plurality 45,712 127,540			,		· · ·		
Valley 2,563 2,594 3,488 1,694 Washington 2,226 1,702 2,165 1,729 TOTAL 278,212 323,924 365,107 237,567 Plurality 45,712 127,540					· · · · · · · · · · · · · · · · · · ·		
Washington 2,226 1,702 2,165 1,729 TOTAL 278,212 323,924 365,107 237,567 Plurality 45,712 127,540	Valley				· · ·		
TOTAL 278,212 323,924 365,107 237,567 Plurality 45,712 127,540	•				· · · · · · · · · · · · · · · · · · ·		
Plurality 45,712 127,540				365,107	· · · · · · · · · · · · · · · · · · ·		
	Plurality		45,712	127,540			
	Percentage	46.20%	53.80%	60.58%	39.42%		

General Election ~ **Abstract of Votes** (cont.)

November 6, 2018

VOTING STATISTICS

Counties	Total Number of Registered Voters at Cutoff	Number Election Day Registrants	Total Number of Registered Voters	Number of Ballots Cast % of Registered	Voters That Voted
Ada	245,903	28,363	274,266	192,303	70.12%
Adams	2,594	178	2,772	1,917	69.16%
Bannock	41,509	3,995	45,504	29,444	64.71%
Bear Lake	3,331	145	3,476	2,193	63.09%
Benewah	5,153	225	5,378	3,943	73.32%
Bingham	19,503	1,511	21,014	13,443	63.97%
Blaine	13,011	849	13,860	10,586	76.38%
Boise	4,662	359	5,021	3,514	69.99%
Bonner	25,471	1,410	26,881	18,853	70.14%
Bonneville	51,682	4,548	56,230	35,718	63.52%
Boundary	6,160	275	6,435	4,334	67.35%
Butte	1,484	75	1,559	1,048	67.22%
Camas	689	51	740	544	73.51%
Canyon	89,114	9,907	99,021	64,247	64.88%
Caribou	3,630	179	3,809	2,290	60.12%
Cassia	9,349	663	10,012	6,244	62.37%
Clark	386	24	410	259	63.17%
Clearwater	4,441	213	4,654	3,232	69.45%
Custer	2,826	153	2,979	2,183	73.28%
Elmore	10,362	790	11,152	7,098	63.65%
Franklin	6,158	368	6,526	3,903	59.81%
Fremont	6,663	526	7,189	4,832	67.21%
Gem	9,504	860	10,364	7,216	69.63%
Gooding	6,183	370	6,553	4,469	68.20%
Idaho	9,727	416	10,143	7,130	70.29%
Jefferson	13,472	684	14,156	8,877	62.71%
Jerome	8,002	690	8,692	5,498	63.25%
Kootenai	77,986	6,117	84,103	57,232	68.05%
Latah	22,699	2,743	25,442	16,174	63.57%
Lemhi	4,811	151	4,962	3,505	70.64%
Lewis	2,032	137	2,166	1,409	65.05%
Lincoln	2,112	95	2,207	1,496	67.78%
Madison	18,343	1,693	20,036	8,923	44.53%
Minidoka	7,726	647	8,373	5,220	62.34%
Nez Perce	21,533	1,604	23,137	14,681	63.45%
Oneida	2,461	125	2,586	1,554	60.09%
Owyhee	4,926	396	5,247	3,478	66.29%
Payette	10,991	898	11,889	7,678	64.58%
Power	3,304	216	3,520	2,224	63.18%
Shoshone	6,496	364	6,860	4,344	63.32%
Teton	6,174	572	6,746	5,111	75.76%
Twin Falls	35,071	3,829	38,900	24,888	63.98%
Valley	6,567	452	7,019	5,265	75.01%
Washington	5,205	418	5,623	4,036	71.78%
TOTAL	839,406	78,284	917,612	612,536	66.75%
1011H	007,700	70,207	717,012	012,000	00.7370



Ririe Pegram Truss Railroad Bridge

Photo Courtesy of Idaho State Historical Society



Shoshone Union Pacific Depot

Photo Courtesy of Idaho State Historical Society