IDAHO BLUE BOOK 2019-2020



Published by SECRETARY OF STATE LAWERENCE DENNEY for the STATE OF IDAHO

Idaho Blue Book

The *Idaho Blue Book* is distributed free of charge to libraries, schools and government agencies in Idaho. For all others the cost is \$10.00 per copy.

First Edition	1969–1970
Second Edition	1971–1972
Third Edition	1973–1974
Fourth Edition	1975–1976
Fifth Edition	1977–1978
Sixth Edition	1979–1980
Seventh Edition	1981–1982
Eighth Edition	1983–1986
Ninth Edition	1987–1988
Tenth Edition	1989–1990
Eleventh Edition	1991–1992
Twelfth Edition	1993–1994
Thirteenth Edition	1995–1996
Fourteenth Edition	1997–1998
Fifteenth Edition	1999–2000
Sixteenth Edition	2001-2002
Seventeenth Edition	2003-2004
Eighteenth Edition	2005–2006
Nineteenth Edition	2007-2008
Twentieth Edition	2009–2010
Twenty-First Edition	2011-2012
Twenty-Second Edition	2013-2014
Twenty-Third Edition	2015-2016
Twenty-Fourth Edition	2017-2018
Twenty-Fifth Edition	2019-2020

Printed by The Caxton Printers, Ltd., Caldwell, Idaho

Suggested MLA Citation: Idaho Blue Book. Published by the Idaho Secretary of State, Boise, Idaho, 2019

Table of Contents

Dedication by Secretary of State Denney	iv
Preface	vi
Preserving Idaho's Historic Places	viii
Photographs of Historic Places in Idaho	ix
Chapter One - Profile	1
Symbols, Geography, Holidays, Climate, License Plates,	
Song, Emblems, Idaho Day, State Seal,	
Capitol Tour, Chronological History	
Chapter Two - Federal Government	45
Qualifications, District Map, Senators, Representatives,	
Historical Roster, Congressional Delegation	
Chapter Three - Executive Branch	55
Organizational Chart, Qualifications, Elected Officials,	
Historical Roster	
Chapter Four - Legislative Branch	163
Senate and House membership, legislative districts,	
committee membership, legislative services,	
roster of former members	
Chapter Five - Judicial Branch	259
Judicial districts, administrative office, law library,	
judicial council, judges, supreme court justices	
Chapter Six - County Government	279
Population, county seat, officials and addresses,	
year established, land area, origin of county names	
Chapter Seven - Elections	305
Party officials, voter qualifications, voting information,	
Sunshine Law information, abstract of votes	
Chapter Eight - Education	325
State Board of Education, endowment funds, land grants,	
state colleges and universities, independent colleges	
Chapter Nine - Media	345
Newspapers, radio, television, news services	
Chapter Ten - Economy	361
Labor force and wages, taxation, economy and industry	0.75
Chapter Eleven - Demographics	
Population of counties and cities, population statistics	400
Chapter Twelve - Recreation	409
State parks, national forests, parks, monuments,	
recreation areas, wilderness areas, wild and scenic rivers,	
natural areas and landmarks, national wildlife areas,	
national historic landmarks, hunting and fishing,	455
Appendix.	455
National Secretaries of State, zip codes and post offices in Idaho Index	160
111UCX	403



SECRETARY OF STATE DEDICATION

Dear Fellow Idahoans:

This year I am dedicating the Idaho Blue Book to a friend, a colleague, and a former Legislator, Jim Stoicheff, better known as "Stoich".

I was privileged to serve with "Stoich" in the Legislature for a number of years. While "Stoich" was a Democrat, in fact the Minority Leader for many years, he was also a populist. He always put people and issues above party polilitcs.

I can remember having "Stoich" on my side of issues that typically weren't in line with his party. He was more about getting it right for his "people".

At the end of my first session in the Legisature, I recll receiving a postcard from "Stoich" critiquing my first year in the Legislature. He told me what I needed to work on...along with a "well done" and a thank you.

Jim Stoicheff passed away in 1999.



He was truly one of a kind. I can't help but wonder what we in government service could accomplish if we all displayed the character and civility of Jim Stoicheff.

The story that follows is a tribute to Jim recalled by another of his colleagues, former State Senator Kermit Kiebert . It so accurately captured the man we both admired that I requested his permission to use it here.

Sincerely,

awar

Lawerence Denney Secretary of State



Jim "Stoich" Stoicheff

A long-time Idaho legislator, James F. Stoicheff was a man of many colors and many names. Most people knew him as "Stoich," a few might simply call him "Jim," and his acquaintances at home in Sandpoint would call him "the governor" on occasion. Those who knew him best, however, would add one more name to the list. "His middle name should have been "frugal," because he practiced it not only in his daily life, but in his Legislative endeavors, from his car to his haberdashery,"

Stoicheff was popular for his brightcolored polyester jackets, colorful character, congeniality and bipartisan politics. The fiscally conservative Democrat appealed to all parties—so much so that he often ran unopposed in election years.

Stoicheff did a five-year stint in the State Senate from 1969-1974 before trying his hand in the race for State Superintendent of Public Instruction. As an example of his frugality, Stoicheff probably didn't spend \$100 on his campaign.

Instead, he walked door to door, across the state, from Port Hill to Soda Springs. "He had tremendous will power." Stoicheff ultimately lost the superintendent race, and he had to withdraw from his position in the Senate to make the run. That opened up the seat for me. Stoicheff then ran for office in the House of Representatives, where he served from 1979 until his death in December, 1999.

Stoicheff was a champion of education, so while he never voted for a tax increase, the lawmaker voted on bills to spend the money, particularly when it came to supporting kids and the elderly.

Stoicheff and I became friends, often through basketball and friendly competition, when we were both elementary school principals in Bonner County — Stoicheff at Southside Elementary in Cocolalla, and I served at Hope Elementary.

Before moving to Idaho, Stoicheff met his wife, Jerry, while attending college in Texas, and the couple married in 1954. After settling in Sandpoint, they adopted four children: James Jr., Cynthia, Robert and Deborah. His wife, who finished Stoicheff's Legislative term in 2000, died in October, 2004.

Another example of his frugality, were his old cars, which were thought to be held together by bumper stickers — he never passed up a chance to slap on a new sticker. Nevertheless, Stoicheff would get in his old Ford Falcon, or whichever car he was driving at the time, and drive home to North Idaho each weekend during the Legislative session. I recall the one time I rode home with the man, because although Stoicheff was chain smoking across the entire state, the holes in the floorboards let in plenty of fresh air. While he never touched a drop of alcohol, he loved his cigarettes and coffee.

In all seriousness, Stoicheff was loved by many, including his students, acquaintances in the Legislature and his friends back home. "He was highly respected because of his sincerity in whatever he did." "He was a classic — there was no one before him, and there will never be another Stoich."

PREFACE

The Idaho Blue Book is published biennially under the direction of the Secretary of State. This twenty-fifth edition offers constitutional, historical and statical information about Idaho. It also details the structure of Idaho's government and includes biographies of elected officials.

The Blue Book received its name not from the color of its cover, but rather by definition of content. Bartlett's Dictionary of Americanism defines the term Blue Book as "a printed book containing the names of all persons holding office under the Government of the United States. It answers the Red Book of England." Individual states have taken this concept and expanded it to include a wealth of information about state officials and resources as well as statistical and historical profiles.

This office strives for the greatest accuracy possible with this type of publication. However, because of the constant changes, some information



contained within the book are out of date even as this book is being printed.

To make this edition of the *Idaho Blue Book* possible required the assistance of many people throughout local, county, and state government. Their help has been indispensable. You know who you are and I thank you for all of the help and support.

We hope that you find this *Idaho Blue Book* to be an interesting and useful resource on the State of Idaho.



Stanley, Idaho

Photo Courtesy of Jodi Doggett

Preserving Idaho's Historic Places

In this year's Blue Book, many of the photos depict locations that are listed in the National Register of Historic Places (NRHP). The NRHP is the official list of properties that are considered important in our past, and are worthy of preservation. But why should we bother preserving?

Think about the buildings in your community. Which stand out? Which are the properties that draw your eye as you drive down the street? The places in town that everyone knows? There's a good chance they are historic buildings.

Historic buildings make each community unique and give us a sense of place and belonging by connecting us to our past. These are the places that make us all feel a little sense of ownership, even though we don't actually own them ourselves: the big house on the edge of town; the neighborhood grocery; the town library. Even though we don't always think about it until it's too late, they are the places that, when we lose them, change our communities. They're part of the fabric of our lives and they are irreplaceable.

But historic preservation is also an economic driver. History and historic sites are one of the top tourism draws in Idaho and in the U.S. People travel to have new experiences, so they seek out those sites unique to the places they visit. Preserving a community's historic resources makes sense because it can help to draw visitors and stimulate the local economy.

The Idaho State Historic Preservation Office (SHPO) – part of the Idaho State Historical Society - administers several programs that promote historic preservation and bring value to communities throughout the state. The SHPO manages the National Register program, assisting property owners to gain the honor of recognition. The Certified Local Government program offers annual grants to communities and counties, and provides them technical assistance to pursue their own preservation priorities.

The SHPO administers the Federal Historic Rehabilitation Tax Credit program, working with owners of income-producing properties to secure federal income tax credits for the rehabilitation work they do on their historic properties. These projects, like the renovation of the Owyhee Hotel in Boise, help revitalize downtowns throughout Idaho by providing financial incentive to reuse the iconic buildings of our Main Streets. In addition, the SHPO consults with federal agencies on their projects in Idaho, giving local voice to federal action. Through the Section 106 process, the SHPO consults on approximately 1,500 federal projects a year, ensuring that consideration is given to Idaho's cultural resources in the federal decision-making process. Countless irreplaceable archaeological sites and historic buildings have been preserved through these efforts.

The SHPO also offers outreach and education programs, including Idaho Archaeology and Historic Preservation Month activities each May, and has been a leader in creating new knowledge regarding Idaho's past though collaborative projects like the Bear River Massacre archeological mapping project, that has given us a better understanding of the tragic events of 1863.

For more information on historic preservation in Idaho, or any of these programs, visit our website at: https://history.idaho.gov or contact the ISHS Administration Office at 208-334-2682, or the SHPO at 208-488-7460.


Text courtesy of Tricia Canaday, State Historic Presercation Office Outreach Historian

Photographs of Idaho's Historic Places

Idaho has over 1,000 National Register listings, comprised of over 5,500 buildings, sites, structures, objects and districts. Clearly, we cannot include them all, but you can see some of them on the pages listed below.

Union Pacific Mainline Depotx,	910 <i>1</i> 91
Idaho State Capitol Building	
Twin Falls Milling and Elevator	, 20, 303
I WIN Fails Mining and Elevator	43 F4
Hagerman State Park Cook Shelter	
Northern Pacific Railway Depot	
Owsley Bridge	72,319
Proctor Mountain Ski Lift	
Intermountain Institute	
Chesterfield Meeting House	
Beardmore Block	
Potlatch Depot	127
Old Idaho State Penitentiary	128
Lemhi County Courthouse	128
J.N. Ireland Bank	152
American Women's League Chapter House	
Wilson Theatre	213
Twin Falls Canal Company	257
St. James Church	258
Arco Baptist Community Church	258
Weiser Star Theater	278
Madison County Courthouse	279
Bayhorse Ore Mill	281
Guffey Bridge	318
Ririe Pegram Truss Railroad Bridge	324
Shoshone Union Pacific Depot	324
Glenns Ferry School	
Nampa Depot	
Payette City Hall	
White Bird Battlefield	
St. Gertrude's Convent and Chapel	
Jerome Cooperative Creamery	
Ernest Hemingway House	
Hagerman State Bank	372
Eastern Idaho Fairgrounds	373
Fort Sherman Officer's Quarters	
North Fork Payette River Bridge (Rainbow Bridge)	
Col. E.M. Heigho House	
Silver City Masonic Temple	1 00
Idaho Falls City Building	1 22 126
Boundary County Courthouse	420 197
Cataldo Mission	/ 43 ۱۸۵
Cataluu WISSIUI	44ð م ۲ م
State Bank of Kamiah Franklin Cooperative Mercantile Institution	
Franklin Cooperative Mercantile Institution	454
Orofino Post Office	459

To see a complete list of Idaho's National Register listings visit: https://history.idaho.gov/nrhp/



Union Pacific Mainline Depot

Photo Courtesy of Jeff Harvey

Idaho Profile



Tetonia

Photo Courtesy of Idaho Tourism

Idaho Facts Name: Originally suggested for Colorado, the name "Idaho" was used for a steamship which traveled the Columbia River. With the discovery of gold on the Clearwater River in 1860, the diggings began to be called the Idaho mines. "Idaho" is a coined or invented word, and is not a derivation of an Indian phrase "E Dah Hoe (How)" supposedly meaning "gem of the mountains." Nickname: The "Gem State" Motto: "Esto Perpetua" (Let it be perpetual) 1805, the last of the 50 states to be sighted **Discovered By Europeans:** Organized as Territory: March 4, 1863, act signed by President Lincoln July 3, 1890, 43rd state to join the Union Entered Union: Official State Language: English

Geography

Total Area:	83,569 square miles (14th in area size)
Water Area:	926 square miles
Highest Elevation:	12,662 feet above sea level at the summit of Mt. Borah, Custer
-	County in the Lost River Range
Lowest Elevation:	770 feet above sea level at the Snake River at Lewiston
Length:	164/479 miles at shortest/longest point
Width:	45/305 miles at narrowest/widest point
Geographic Center:	settlement of Custer on the Yankee Fork River, Custer County
Number of Lakes:	more than 2,000
Navigable Rivers:	Snake, Coeur d'Alene, St. Joe, St. Maries and Kootenai
Largest Lake:	Lake Pend Oreille, 180 square miles
Temperature Extremes:	highest, 118° at Orofino July 28, 1934; lowest, -60° at Island Park
	Dam, January 18, 1943
2010 Population:	1,567,582 (US Census Bureau)

Official State Holidays

New Year's Day
Martin Luther King, JrHuman Rights Day
Presidents Day
Memorial Day
Independence Day
Labor Day
Columbus Day
Veterans Day
Thanksgiving Day
Christmas

January 1 Third Monday in January Third Monday in February Last Monday in May July 4 First Monday in September Second Monday in October November 11 Fourth Thursday in November December 25

Every day appointed by the President of the United States, or by the governor of this state, for a public fast, thanksgiving, or holiday. Any legal holiday that falls on Saturday, the preceding Friday shall be a holiday and any legal holiday enumerated herein other than Sunday that falls on Sunday, the following Monday shall be a holiday. Section 73-108, *Idaho Code*.

Climate

Idaho's climate is diverse. It is influenced by Pacific weather patterns, which help moderate temperature extremes. Generally, the northern part of the state has greater precipitation than either southwestern or southeastern Idaho. The southern part of the state has warmer summer temperatures than the north and is drier throughout the year. Southeastern Idaho, however, tends to be cooler than the west and drier than the north. Idaho's growing season varies from about 200 days near the city of Lewiston to very brief at high altitudes. Idaho has no hurricanes, and tornadoes are extremely rare. Winds may accompany cold fronts and thunderstorms, but hail damage in the state is very small compared to that which occurs in the central United States. Geographically representative climate examples are:

		. 13.6				July Avg
		Annual Mean	Mean	July Avg	Jan Avg	Afternoon
	Elevation	Precipitation	Snowfall	High Temp	Low Temp	Humidity
Boise	2,840	11.58 in.	21.3 in.	91	25	22%
Idaho Falls	4,730	10.95 in.	37.5 in.	86	11	25%
Lewiston	1,440	12.31 in.	19.8 in.	89	30	34%
Pocatello	4,450	12.04 in.	47.2 in.	88	16	38%
Twin Falls	3,670	9.36 in.	31.3 in.	88	20	27%

Source: 2019 U.S. Climate Data

Automobile License Plates

IDAHO

The state of Idaho issued its first plates in 1913, with the price determined

by the value of the vehicle. There were only 2,083 plates issued that year (each vehicle receiving a single plate). Motorcycles were not issued an actual license plate. Instead, the owners simply painted

their registry number, state, and year of manufacture on the rear mud guard. In 1917, motorcyclists received their first actual motorcycle plates. Back then, if a license plate was lost, the motorist could purchase a blank replacement plate that was flat where the numbers would typically be embossed. The owner could then hand paint the license plate number in the flat area. Perhaps that is where Idaho's creative license plate designs first began.

Idaho has a long history of creative plate designs, in fact, it pioneered the concept. In 1928, Idaho became the first state in the nation to feature a graphic on a license plate by proudly displaying an impressive Idaho potato that filled the entire plate. The 1940 plate commemorated 50

YEARS OF STATEHOOD, and from 1941 to 1946 the words SCENIC IDAHO appeared on Idaho plates. 1947 plates proclaimed the state a VACATION WONDERLAND! The 1948 plate highlighted our

most famous product as WORLD FAMOUS POTATOES. In 1953 and 1956, the slogan was modified to read WORLD FAMOUS POTATO, but was shortened to FAMOUS POTATOES in 1957.

Displaying Idaho's passion for the outdoors, and skiing in particular, the 1947 plate featured a ski jumper. But in 1948 and 1949, the famous potato returned, this time in the form of a decal, complete with a pat of butter. From 1958 through 1968 the plates alternated between a green background with white letters to a white background with green letters. From 1968 through 1990, the standard plate format had a white background with green lettering. The award-winning 1991 issue (a modification of the optional Centennial plate) really showed the capabilities of modern vinyl graphic technique, featuring a panoramic scene of pine trees and mountains under a blazing red Idaho sky.

The following types of license plates are available in Idaho: Scenic Idaho, Centennial, Radio Amateur, Classic, Motorcycle, Purple Heart, National Guard, U.S. Military Veteran, Old Timer, Street Rod, Medal of Honor, Military Veteran Motorcycle, Pearl Harbor Survivor, Former Prisoner of War, Armed Forces Reserve, Agriculture, Appaloosa, Boy Scouts of America, Capitol Commission, Collegiate, Corvette, Famous Potatoes, Firefighter, Historic Lewiston, Lewis and Clark, Police Officer Memorial, Motorcycle Safety, School Transportation Safety Awareness, Snowmobile, Snowskier, Sawtooth, Timber, Youth, White Water Rafting, Wildlife -Bluebird, Trout and Elk.

Source: Idaho Motor Vehicle Division itd.idaho. gov/dmv/

Ada	1A	Butte	10B	Gem	1G	Minidoka	2M
Adams	2A	Camas	1C	Gooding	2G	Nez Perce	Ν
Bannock	1B	Canyon	2C	Idaho	Ι	Oneida	10
Bear Lake	2B	Caribou	3C	Jefferson	1J	Owyhee	20
Benewah	3B	Cassia	4C	Jerome	2J	Payette	1P
Bingham	4B	Clark	5C	Kootenai	Κ	Power	2P
Blaine	5B	Clearwater	6C	Latah	1L	Shoshone	S
Boise	6B	Custer	7C	Lemhi	2L	Teton	1T
Bonner	7B	Elmore	Е	Lewis	3L	Twin Falls	2T
Bonneville	8B	Franklin	1F	Lincoln	4L	Valley	V
Boundary	9B	Fremont	2F	Madison	1M	Washington	W

Automobile License Prefixes by County

State Song

The music for the Idaho state song, composed by Sallie Hume Douglas, was copyrighted on November 4, 1915, under the title "Garden of Paradise." In 1917, McKinley Helm, a student at the University of Idaho, wrote the verse which became the chorus of the Idaho State song, and Alice Bessee set the words to the music. The song was popular then, and Alice Bessee had no idea of its origin.

This song won the annual University prize

for that year, and eventually became the University alma mater. Albert J. Tompkins, Director of Music in the Boise Public Schools, wrote a set of verses for the song. In 1931, the 21st Session of the Idaho legislature designated "Here We Have Idaho," previously known at the University of Idaho as "Our Idaho," as the Idaho state song.

HERE WE HAVE IDAHO

Verses by: ALBERT J. TOMPKINS

Chorus by: MCKINLEY HELM

Music by: SALLIE HUME-DOUGLAS



You've heard of the wonders our land does possess, It's beautiful valleys and hills; The majestic forests where nature abounds, We love every nook and rill. There's only one state in this great land of ours, Where ideals can be realized; The pioneers made it so for you and me. A legacy we'll always prize.

CHORUS

And here we have Idaho, Winning her way to fame; Silver and gold in the sunlight blaze, And romance lies in her name; Singing, we're singing of you Ah, proudly too, All our lives thru, We'll go singing, singing of you, Singing of Idaho.

Idaho State Emblems



State Amphibian

It took five years for fourteen-year-old Ilah Hickman to successfully lobby for the Idaho giant salamander (Dicamptodon aterrimus) to become the official state amphibian, which the legislature adopted as of July 1, 2015. As the name suggests, the Idaho Giant Salamander is the largest salamander found in the state of Idaho, where it lives almost exclusively. Over their lifetime, these salamanders will metamorphose from a larva to a terrestrial adult, or will mature into an adult but

retain the larval form, such as keeping their gills. This is known as paedomorphism. They have robust bodies and heads and can grow to lengths of 33cm (~13 in). Terrestrial forms of the Idaho Giant Salamander have a marbled pattern of dark spots or blotches on a tan or copper ground color. However, larval forms are a solid dark gray color. Idaho Giant Salamanders are generally found in moist coniferous forests. The transformed adults are secretive and seldom found in the open, but can be found in moist areas such as under logs and bark. Adults breed in headwaters and mountain streams, and the larvae may remain in these habitats their whole lives. Description courtesy of Dr. John Cossel and Ilah Hickman

Photo courtesy of Dr. John Cossel

State Bird

The **Mountain Bluebird** (*Sialia arctcia*) was adopted as the state bird for Idaho by the legislature in 1931. The Bluebird is 6 to 7 inches long and is a member of the Thrush family. Male Bluebirds are a pale sky blue over most of their body, darker on their back. Females are blue-grey with blue wings and tail, duller than the male. Juvenile birds have blue wings with the tail area duller than the adult male, a white eye ring and spotted underparts. Mountain Bluebirds live in open grasslands and nest in holes in trees, crevices and nesting boxes. They have a zig-zagging flight pattern that easily identifies them.

Photo courtesy of: Jack Trueblood



State Dance

The 1989 legislature designated the **square dance** as the American Folk Dance of Idaho. Two of the most commonly cited ancestors to modern square dance are the English Morris dance and the French Quadrille. It is the Quadrille that most point to as the grand-daddy of our modern square dance. One of the earliest records of this type of dance in America is contained in the works of John Playford, a musician and dancing master. His book, "The English Dancing Master - Plaine and Easy Rules for the Dancing of Country Dances, with Tunes to Each Dance" was published in seventeen editions between 1650 and 1728 and contained 918 dances. As the pioneers moved



westward, many of the dances were lost or forgotten, but many were preserved, particularly in the southern Appalachians where the running set established itself as one of the deep taproots of western square dance. The running set even had a caller — America's only unique contribution to the square dance.



State Fish

The **Cutthroat Trout** was designated the state fish by the 1990 legislature. The Cutthroat, along with the Rainbow and Bull Trout, is native to Idaho. The body color varies with the back ranging from steel gray to olive green. The sides may be yellow brown with red or pink along the belly. The Cutthroat name comes from the distinctive red to orange slash on the underside of its lower jaw. The scientific name for Cutthroat Trout, *Oncorhynchus clarki*,

is in reference to William Clark who first described in detail the Cutthroats of the Columbia River. His partner Meriwether Lewis earlier encountered Cutthroats near the great falls of Montana's Missouri River in July of 1805. Cutthroat species found in Idaho are the Westslope Cutthroat which is found in northern and central Idaho and the Yellowstone Cutthroat which is found in southeastern Idaho.

Photo courtesy of: Tom Davenport, Layton UT

State Flag

A silk flag, with a blue field, 5 feet 6 inches fly, 4 feet 4 inches on pike is bordered by gilt fringe 2 ½ inches wide, with the Great Seal of Idaho in the center. The words "State of Idaho" are embroidered in gold block letters two inches high on a red band below the Great Seal. Adopted by the 1907 legislature.





State Flower

The **Syringa** (*Philadelphus lewisii*) was designated the state flower of Idaho by the legislature in 1931. The species name honors Meriwether Lewis of the Lewis & Clark expedition. Lewis wrote of the plant in his journal. It is a branching shrub growing 3 to 10 feet tall, with clusters of white, fragrant flowers. The blossoms

are similar to the mock orange. It grows in open coniferous forests, at forest edge and in moist draws in drier regions providing good coverage for wildlife. Native Americans used its branches for bows, arrows and cradles.

State Fossil

The 1988 legislature designated the **Hagerman Horse Fossil** as the official state fossil. Originally described as *Plesippus shoshonensis*, subsequent research found that the Hagerman horse is the same as a previously described species and it is now known as *Equus simplicidens*, making it the earliest-known representative of the modern horse genus *Equus*. It is now believed to be more closely related to the living



Grevy's Zebra in Africa than to horses. A rich fossil bed 3.5 million years old, which has yielded over 130 complete horse skeletons, was discovered in the 1920s near Hagerman and is said to be the best known Pleistocene-epoch fossil site in the world.

Photo courtesy of: Hagerman Fossil Beds National Monument



State Fruit

Several **huckleberry** species are native to Idaho, all belonging to genus *Vaccinium* section *Myrtillus*. The most common and popular is the black or thinleaved huckleberry (*Vaccinium membranaceum*). Plants grow slowly, taking up to 15 years to reach full maturity. Black huckleberries produce single plump, dark purple berries in the axils of leaves on new shoots. They depend on an insulating cover of snow for survival during winter and have not been

successfully grown commercially. Black huckleberries grow at elevations between 2,000 and 11,000 feet with many productive colonies between 4,000 and 6,000 feet. Black huckleberries usually grow from 1 to 6 feet tall and produce berries up to 1/2 inch in diameter. Huckleberries are a favorite food of bears.

Photo courtesy of: Danny L. Barney, Ph.D., University of Idaho

State Gem

Adopted by the 1967 legislature, the **Idaho Star Garnet** is known worldwide by collectors. Garnets are complex silicates, related to Quartz, and found almost exclusively in Idaho in Latah and Benewah counties. Star Garnets are a natural stone, not synthetically produced. Star Garnets are more rare than either Star Rubies or Star Sapphires. Normally the star in the Idaho Garnet has four rays, but occasionally one has six rays as in a



Sapphire. The color is usually dark purple or plum and the star seems to glide or float across the dark surface. The star is caused by intrusions of the mineral rutile.

Photo courtesy of Stewart's Gem Shop, Boise



State Horse

Historians believe the Nez Perce and Palouse tribes of Washington, Oregon and Idaho were the first tribes to breed horses for specific traits intelligence, speed and endurance. White settlers call these horses "Palouse horses." Over time they came to be referred to as "a Palousey" and the "Appalousey." During the Nez Perce War of 1877, **Appaloosa** horses helped the non-treaty Nez Perce, under the guidance of Chief Joseph, elude the U.S. Calvary for several months. The coloring of the Appaloosa coat is distinct in every

individual horse and ranges from white blanketed hips to a full leopard. Adopted by the 1975 legislature.

Photo courtesy of: Don Shugast & The Appaloosa Horse Club

State Insect

The **Monarch Butterfly** (*Danaus plexippus*) was adopted as the state insect by the state legislature in 1992. Early settlers to North America from Europe, particularly those from Holland and England, named the butterfly "Monarch," after King William, Prince of Orange, stateholder of Holland and later named King of England. The monarchs' color suggested the name. The Monarch



Butterfly is a great migrator, traveling many miles during its lifetime, which can be from a few weeks up to a year. Monarchs range in mass from .25 to .75 grams (a dime has a mass of 2.3 grams). Males are usually larger than females. Female Monarchs lay eggs on the underside of milkweed plants. The larvae then feed on the plants. Monarchs go through a complete metamorphosis in 3 to 6 weeks.

Photo courtesy of: Faye Sutherland, Boise



State Raptor

The **Peregrine Falcon** (*Falco peregrinus*) was adopted as the state raptor for Idaho by the legislature in 2004. The scientific name comes from the Latin words falco, meaning hook-shaped (falcate) and may refer to the beak or claws, and peregrinus, meaning to wander. Peregrines have also been called Duck Hawk, Great-footed Hawk, and Wandering Falcon. The Peregrine Falcon has a body length of 15 - 20 inches, a 3 1/2 foot wingspan, and weighs 1 1/4 - 2 3/4 pounds. The Peregrine Falcon has one of the most global distributions of any bird of prey. This falcon is found on every continent except Antarctica, and lives in a wide variety of habitats from tropics, deserts, and maritime to the tundra,

and from sea level to 12,000 feet. Peregrines are highly migratory in the northern part of their range. Boise is home to the World Center for Birds of Prey, The Peregrine Fund's world headquarters. Visit them on the web at www.peregrinefund.org/world.html or visit in person at the Velma Morrison Interpretive Center.

Photo/description courtesy of: The Peregrine Fund

State Tree

The Western White Pine (*Pinus Monticola pinaceae*), our state tree, is probably most notable since the largest remaining volume of this timber in the United States grows in the northern part of Idaho. White Pine has many fine qualities such as straight grain and soft even texture. Idaho's state tree grows to 175 feet with a trunk diameter from 5 to 8 feet. The largest western white pine in the world stands 219 ft. high near Elk River, Idaho. Adopted by



the 1935 legislature. According to the legislative bill, it was promoted by "members of Ellen Wright Camp, Franklin County Chapter, Daughters of Pioneers."

Photo courtesy of: Idaho Forest Products Commission



State Vegetable

Idaho's unique environment provides nearly perfect growing conditions for **potatoes**. The soil, water, clean air and climate in Idaho contribute to those consistently high-quality potatoes that have made Idaho famous for so many years. Idaho's rich volcanic soil is ideally suited for potatoes. Warm, sunny days, cool nights and water from melting snow in nearby mountains make the perfect combination for growing the world's best potatoes.

Photo/description courtesy: Idaho Potato Commission

History of the Great Seal of the State

Seal for Idaho Territory 1863

No official record remains of the adoption of the first Great Seal of Idaho when it became a territory in 1863. The design is attributed to Silas D. Cochran, a clerk in the office of the Secretary of State.



Idaho's Final Seal Before Statehood 1890

Dissatisfaction with the official seal caused Governor Caleb Lyon to present a seal of his own design which was accepted by the Idaho Territorial Legislature on January 11, 1866. This, too, was controversial and was redrawn several times. Nevertheless, it was used until Idaho became a state in 1890.

State Seal Now in Use

In 1957, the thirty-fourth session of the Idaho legislature authorized the updating and improvement of the Great Seal in order to more clearly define Idaho's main industries, mining, agriculture and forestry as well as highlight the state's natural beauty. Paul B. Evans and the Caxton Printers, Ltd. were commissioned to revise the seal. This painting by Paul B. Evans officially replaced the original design by Emma Edwards Green and is designated as the "Official Copy."



The official Great Seal of the State of Idaho can be seen in the office of the Secretary of State.

Only Great Seal Designed by a Woman

Idaho became a state on July 3, 1890 and that same summer a talented young woman came to the state capitol at Boise to visit relatives. Emma Sarah Etine Edwards (later she married mining man James G.

Green) was the daughter of John C. Edwards, a former Governor of Missouri (1844-48) who had emigrated to Stockton, California where he acquired large land holdings, a beautiful French Creole wife, Emma Catherine Richards, and became Mayor of Stockton, in about that order. Emma, eldest of a family of eight, was exceptionally well educated for a woman of that period and

when she dropped into Boise, it was on her way home from a year spent at art school in New York.

However, what was to be a very short

visit turned into a lifelong stay, for she fell in love with the charming city and its people and opened art classes where the young pioneers of the community learned to paint. Shortly after her classes started, she was invited to

enter a design for the Great Seal of the State of Idaho.

Acting on Concurrent Resolution No. 1, adopted by the First Legislature of the newest state in the union, a committee was appointed from that body and instructed to offer a prize of one hundred dollars for the best design submitted. Artists from all over the country entered the competition, but the unanimous winner was

young Emma Edwards, who became the first and only woman to design the Great Seal of a State. She was handed the honorarium by Governor Norman B. Willey on March 5, 1891. The state flag also carries the seal centered on a deep blue background.

Emma Edwards Green had no children of her own, but assisted in rearing a nephew, Darell B. Edwards, a distinguished Oakland attorney. Ralph Edwards of "This is Your Life," also a nephew, shows a valid artistic strain flourished in the Edwards family. Mrs. Green died in Boise January 6, 1942. She was buried beside her husband in Oakland, California.

The Idaho State Seal

By Emma Edwards Green

Before designing the seal, I was careful to make a thorough study of the resources and future possibilities of the State. I invited the advice and counsel of every member of the Legislature and other citizens qualified to help in creating a Seal of State that really represented Idaho at that time. Idaho had been admitted into the Union on July 3rd,

1890. The first state Legislature met in Boise on December 8, 1890, and on March 14th, 1891, adopted my design for the Great Seal of the State of Idaho.

The question of Woman Suffrage was being agitated somewhat, and as leading men and politicians agreed that Idaho would eventually give women the right to vote, and as mining was

the chief industry, and the mining man the largest financial factor of the state at that time, I made the figure of the man the most prominent in the design, while that of the woman, signifying justice, as noted by the scales; liberty, as denoted by the liberty cap on the end of the spear, and equality with man as denoted by her position at his side, also signifies freedom. The pick and shovel held by the miner, and the ledge of rock beside which he stands, as well as the pieces of ore scattered about his feet, all indicate the chief occupation of the State. The stamp mill in the distance, which you can see by using a magnifying glass, is also typical of the mining interest of Idaho. The shield between the man and woman is emblematic of the protection they unite in giving the state. The large fir or pine tree in the foreground in the shield refers to Idaho's immense timber interests. The husbandman plowing on the left side of the shield, together with the sheaf of grain beneath the shield, are emblematic of Idaho's agricultural resources, while the cornucopias, or horns of plenty, refer to the horticultural. Idaho has a game law, which protects the elk and moose. The elk's head, therefore, rises

above the shield. The state flower, the wild Syringa or Mock Orange, grows at the woman's feet, while the ripened wheat grows as high as her shoulder. The star signifies a new light in the galaxy of states. ... The river depicted in the shield is our mighty Snake or Shoshone River, a stream of great majesty.

In regard to the coloring of the emblems used in the making of the

Great Seal of the State of Idaho, my principal desire was to use such colors as would typify pure Americanism and the history of the State. As Idaho was a virgin state, I robed my goddess in white and made the liberty cap on the end of the spear the same color. In representing the miner, I gave him the garb of the period suggested by such mining authorities as former United States Senator George Shoup, of Idaho, former Governor Norman B. Willey of Idaho, former Governor James H. Hawley of Idaho, and other mining men and early residents of the state who knew intimately the usual garb of the miner. Almost unanimously they said, "Do not put the miner in a red shirt." "Make the shirt a grayish brown," said Captain J.J. Wells, chairman of the Seal Committee. The "Light of the Mountains" is typified by the rosy glow which precedes the sunrise.





Lewis & Clark Statues

Photo Courtesy of Idaho Tourism

The Lewis and Clark Trail Across Idaho

Lewis and Clark led an expedition from St. Louis in 1804 to explore the headwaters of the Missouri, which through the Louisiana Purchase had just become part of the United States. Their purpose was to take boats as far as they could up the Missouri, and then to cross the Continental Divide to the Columbia. At that time, no white man had seen Idaho, which was in the unexplored southern Columbia interior that belonged to no one. (Or at least if anyone had seen Idaho, he did not bother to say much about it.) So, when four members of the expedition, including Meriwether Lewis, ascended the Continental Divide, August 12, 1805, and reached the region later known as Idaho, the story of the white man in Idaho began.

Lewis and Clark had expected to pack their gear across the divide between navigable waters of the Missouri and of the Columbia with little difficulty. In this they were disappointed. The mountains of Idaho turned out to be the major obstacle in their entire journey, and they were fortunate indeed to get through before early winter snow blocked their passage.

Not long after he crossed into Idaho, Lewis succeeded in making contact with the Lemhi Shoshoni, who agreed to come with their horses to move the expedition's supplies across to Salmon River. When Lewis' detachment and the Shoshoni band got back to the main expedition, they discovered that Sacajawea, their Shoshoni interpreter who had been captured in 1800 by other Indians and taken east, was a member of that same Lemhi band, which now was led by her brother. While Lewis and the main expedition were hauling their equipment over the Continental Divide, Clark and a few men went ahead to see if the expedition could expect to build boats and float down the Salmon. He did not have to go too far into the canyon to tell that it was far rougher than any country he had ever seen-and the Indians assured him that he had seen nothing yet in the way of rugged canvons. So Lewis and Clark had to trade for Shoshoni horses and to go north 160 miles to the Lolo Trail over a route that an elderly Shoshoni guide led them. Then, when they reached Lolo Pass on September 13, 1805, they found that they had made a great unnecessary detour to the south in searching out the headwaters of the Missouri. But, at last they were on their way to the Columbia.

Early winter snow made the trip over

the Lolo Trail a hard one. And lack of game reduced them to eating horses for subsistence part of the time. Eventually, though, Clark's advance party reached a Nez Perce village on Weippe prairie, September 20, and obtained three horse loads of salmon and roots to send back to the main expedition. Then, upon reaching the forks of the Clearwater below Orofino, the party made dugout canoes and floated down to Snake River, the Columbia, and finally to the Pacific before winter set in.

Returning across the Lolo Trail in the spring of 1806 proved to be difficult. After recovering the horses which they had left in care of the Nez Perce Indians for the winter, the impatient explorers had to camp for a month or more near Kamiah waiting for the snow to melt on the upper trail, and then they started off too soon. Finally, with essential help from Nez Perce guides, they managed to complete their eastbound trip across north Idaho. Although they reported that they had been able to get from the head of navigation on the Missouri to the head of navigation on the Columbia, and that a road could be built to connect the two, they had not found a very practical early route across Idaho-at least in comparison with other routes that soon were discovered. But they had established friendly contact with the Indians of north and south Idaho, and had prepared the way for the fur trade which was to bring white explorers to all parts of Idaho.

REFERENCES FOR ADDITIONAL READING:

- Thwaites, Reuben Gold, editor <u>Original</u> Journals of the Lewis and Clark <u>Expedition, 1804-1806</u> (New York: Dodd, Mead, & Company, 1904), 7 volumes.
- De Voto, Bernard Augustin, editor, <u>The</u> <u>Journals of Lewis and Clark</u> (Boston: Houghton Mifflin, 1953), 504 pages. A condensation of the <u>Original Journals</u>.
- Fisher, Vardis, <u>Tale of Valor</u> (Garden City, New York: Doubleday & Company, 1958), 456 pages.
- Gass, Patrick, <u>Gass's Journal of the Lewis and</u> <u>Clark Expedition</u> (Chicago: A. C. McClurg & Co., 1904), 298 pages.

Source: *Reference Series #49* Idaho State Historical Society

Lewis and Clark Timeline

January 18, 1803	President Thomas Jefferson requested funds for expedition
February 28, 1803	Congress appropriates \$2,500 for expedition
June 19, 1803	Lewis makes offer to Clark to join the expedition
Summer of 1803	Lewis presides over preparations for expedition
August 31, 1803	Lewis and eleven member crew depart down the Ohio River
October 15, 1803	Lewis joins Clark in Kentucky
December 1803	Winter quarters set at Camp Wood, Illinois
May 10, 1804	Expedition leaves St. Charles, Missouri, the westernmost United
	States village
August 20, 1804	Sergeant Floyd dies, the only member of expedition to die during the
	trip
November 2, 1804	Set winter camp among the Mandans and Hidatsas at Fort Mandan
February 11, 1805	Sacagawea gives birth to Jean Baptiste Charboneau
April 7, 1805	33 members of expedition head west; remainder take keelboat to St.
	Louis

August 12, 1805 August 13, 1805	Lewis crosses Lemhi Pass into present-day Idaho Encounter 3 Shoshoni women and 1 unfurled flag outside of United
August 17, 1805	States Sacagawea recognizes her brother, Chief Cameahwait
August 19, 1805	Clark conducts reconnaissance of Salmon River
September 4, 1805	Expedition crosses Continental Divide at Lost Trail Pass
September 13, 1805	Expedition reenters Idaho at Lolo Pass
September 20, 1805	Clark and advance party enter the Weippe Prairie and meet the Nez Perce
September 26, 1805	Start building canoes near present day Orofino
October 10, 1805	Canoes reach Snake River and leave Idaho
November 7, 1805	Expedition reaches Pacific Ocean, "We are in view of the Ocean"
November 24, 1805	Expedition votes on location of winter camp, select south side
December 7, 1805	Fort Clatsop site selected
December 23, 1805 March 23, 1806	Expedition members move into Fort Clatsop in what is now Oregon Expedition leaves Fort Clatsop and begins return journey
May 5, 1806	The Corps of Discovery reenter Idaho and camp near mouth of Potlatch
Way 5, 1000	River
May 14, 1806	Party makes camp at "Camp Chopunish" along the Clearwater River
	near present day Kamiah
May 27, 1806	Sergeant Ordway and three men head for Indian fishing grounds on Snake River
June 2, 1806	Ordway party returns from Snake River and the Camas Prairie
June 9, 1806	Party departs for the Lolo Trail
June 17, 1806	Expedition finds deep snow and conducts their only retreat
June 24, 1806	Expedition departs Weippe area in the second attempt to cross the trail
June 28, 1806	Expedition reaches Lolo Pass and leaves Idaho
July 3, 1806	Party splits in two; Lewis heads east along the Blackfoot River; Clark heads south
July 26, 1806	Lewis' group kill two Blackfeet attempting to steal horses; only hostile
•	deaths on the trip
	The two groups rejoin in present day North Dakota
September 23, 1806	The expedition returns to St. Louis.
1807	Sargeant Patrick Gass' journal published. Meriwether Lewis appointed
	Governor of Upper Louisiana
October 9, 1809	Meriwether Lewis dies at age 35 in Tennessee
December 20, 1812	Sacagawea dies at Fort Manuel, age about 25 (c.1788-1812)
1822	William Clark appointed Superintendent of Indian Affairs by President
1000	Monroe
1838 May 16, 1966	William Clark dies at age 68 in St. Louis, Missouri
May 16, 1866	Jean Baptiste "Pomp" Charboneau dies in Danner, Oregon
April 2, 1870	Last living member of the expedition, Patrick Gass, dies at age 99

For Additional Information on the Lewis and Clark Expedition: www.lewisandclark.org www.visitnorthcentralidaho.org/ lewis-clark.org/

Origins of Sacajawea's Name

Sacajawea is an English word of Hidatsa language derivation. A great deal of confusion has arisen concerning its origin. No really satisfactory explanation has been something like Sacajawea from an Hidatsa source, in this case sa kaa ka wiiya (a highly simplified transcription provided by Norman Bowers, a thoroughly competent Hidatsa

substantiated, largely because Lewis and Clark did not offer more than a vague suggestion, referring to her once as a bird woman whatever that was. For that matter, they generally did not comment upon linguistic origins of other names of members of their expedition either, and no one would have expected them to. They lived in an era when standard spelling of English words was beginning to come into fashion.



linguist), which still can be recognized as their term for some kind of bird. Lewis and Clark learned of this designation through their Hidatsa interpreter Sacajawea's French husband. Toussaint Charbonneau. She may or may not have responded to such a name, but transcripts of ordinary conversation to determine that issue are unavailable. Since she could not communicate with expedition members anyway, except through

but their journals (which they did not prepare for scholarly publication) contain considerable variety, including different forms for Sacajawea's name. When a published account of their expedition appeared in 1814, Sacajawea was adopted. This became her English name, although Sacajawea never became aware of that. She did not survive a stay at Fort Manuel in 1812, so she had no opportunity to see that publication. What name she used in 1812 went unrecorded, but it most likely was not Sacajawea anyway.

Whether Sacajawea had any idea at any time that she was referred to by an Hidatsa term for some variety of bird also is unclear and certainly is undocumented. Several problems account for this situation. Shoshoni and Hidatsa personal name practices differ so much from English and French systems that such a problem could not have been explained to her in 1805 or 1806 even if anyone had wanted to. Sacajawea did not speak English or French then, and had to converse with her husband, Toussaint Charbonneau, in Hidatsa which for her was a foreign language that she may have resented anyway. But Lewis and Clark obtained her identification as non verbal means, she would have had a hard time identifying her name in alien conversation that she did not understand. Sacajawea is not a Shoshoni word, and French and English people would have had no way of discerning any Shoshoni name that she might have used even if they had wanted to.

Charbonneau's source for his wife's name cannot be ascertained. Several options are possible. Sacajawea most likely would have had more than one childhood Shoshoni name, and various bird (as well as animal) names often were used for young Shoshoni children. (She could have suggested a bird name to Charbonneau, which she would have had to have done in Hidatsa, because Charbonneau did not know Shoshoni. But no evidence supports this kind of explanation. It is only a conceivable, but undocumented, possibility.) Or her Hidatsa captors might have employed a crow, hawk, robin, eagle, or similar designation for her. This alternative certainly is credible, but also is undocumented. Charbonneau at least used an Hidatsa form that, he told Lewis and Clark, referred to Bird Woman. Another possibility, about equally plausible, is that Charbonneau named her Bird Woman. That would not have conformed

Sacajawea Statue - Photo Courtesy of Idaho Tourism

to Shoshoni tradition better than any other explanation, but Charbonneau presumably had not studied Shoshoni tradition. Shoshoni women generally took a new name when they married, and Charbonneau or Sacajawea may have arranged that upon her assignment to Charbonneau. Neither one would have had much incentive to retain a name her Hidatsa captors used, and Sacajawea, in particular might have objected to an alien name. An additional variation is that Sacajawea may have selected some variety of bird without consulting Charbonneau or anyone else. She would have had to tell Charbonneau that in Hidatsa if she did so, but that cannot be verified either. She had at least one or more Hidatsa names, but whether her Hidatsa captors ever called her Sa kaa kaa Wiiya cannot be established. Sacajawea and her Shoshoni people had no term for birds that French and English explorers referred to generically, and such a European language name would be total nonsense in their conception.

A variety of legends, mostly twentieth century, grew up concerning Sacajawea, and some of these dealt with her name. But irresponsible twentieth century attempts to tamper with a long established standard English spelling of Sacajawea's name have lacked linguistic merit, although they continue to distort many accounts of her career. If Sacajawea had been an Hidatsa rather than a Shoshoni woman, efforts to replace her English name of 1814 with a more accurate Hidatsa form of 1804 might have been more plausible. Unlike large numbers of her people, Sacajawea preferred to settle down in an Anglo French society after 1806, and certainly wanted to have nothing more to do with her Hidatsa captors. Inflicting a more authentic Hidatsa name upon her scarcely can be defended as an appropriate activity for twentieth century Lewis and Clark historians.

> Written by Dr. Merle Wells Source: Reference Series #910 Idaho State Historical Society Photo courtesy of Idaho Tourism

Creation of the Territory of Idaho

Prior to 1868 the region destined to become Idaho passed through several territorial reorganizations. For five years (from August 14, 1848 to March 2, 1853) it was included in Oregon Territory. Then it was divided between Washington Territory and Oregon Territory until February 14, 1859. Oregon then became a state, and the entire Idaho area was attached to Washington. At that time, the land that became Idaho was expected to remain unsettled for another 50 years or so. That would have been some time into the twentieth century. Then an unexpected Idaho gold rush, a year after Oregon's admission to the Union, changed the whole situation. Miners came by the thousands, and within two years the Idaho mines (as the country was known in 1862) had gained a population a lot greater than the older settlements of Washington.

When gold was discovered at Pierce,

September 30, 1860, the eastern part of Washington Territory (which included all of what is now Idaho) was undeveloped politically. The Idaho portion made up part of Spokane County, which no one had yet bothered to organize. Anticipating the Clearwater gold rush, the Washington legislature established Shoshone County, which included all the country south and east of Lewiston. In the territorial election of July 8, 1861, Shoshone County cast the largest vote in Washington, and in 1862 the Salmon River gold rush made Florence by far the biggest community in the territory. Older, more stable settlements such as Olympia and Seattle just did not compare with Florence that season. Mineral discoveries in Boise Basin, August 2, 1862, set off an even bigger gold rush to a region decidedly farther from the original settlements of western Washington. Something had to be done to provide better government for the new mining regions. Four different plans were advanced. Each was designed to fit the ambitions of one of four different communities in Washington: Olympia, Vancouver, Walla Walla, and Lewiston.

Lewiston wanted a new territory that would take in Washington east of the big bend of the Columbia River. If such a territory were to be established, Lewiston would have been a natural choice for capital. An editorial in Lewiston's pioneer newspaper, the Golden Age, expressed extreme dissatisfaction with Washington's government as administered from Olympia in the fall of 1862:

"Of what use to us is a capitol of Washington Territory located at Olympia on the forty-ninth parallel. During four months of last year no communication could be had with the place at all. Its distance is between seven and eight hundred miles, interspersed with huge forests, roaring rivers, and rocky bound shores of ice, with impassable barriers of snow. One of the editors of the Washington Statesman was elected to the Legislature by the voters of Walla, and before he left to perform those legislative duties for his constituents, he made his will, settled all of his worldly accounts, and bid his friends adieu until next summer, and perhaps forever."

Olympia actually was not quite as far north, or quite as far away, as the Golden Age made out. But many people in Lewiston strongly supported the plan for making a new territory, and a citizens' meeting there firmly endorsed the project, December 28, 1862. Walla dissented. Division of Washington Territory would leave Olympia capital of the western part, and make Lewiston capital of the new mining territory that would be established. Walla preferred to keep Washington territory intact. As a compromise, after the Boise gold rush got underway, Walla was willing to return to Washington's original boundaries which included the country later to become North Idaho and western Montana. Rapid growth of the mining population was expected to lead to Washington's admission as a state in another year or two, and Walla fully expected to be state capital.

Most of the Idaho miners-at least

the ones that voted in the 1862 electionhad favored candidates who endorsed Walla Walla's preference. The Washington legislature chosen that year opposed the plan to set up a new mining territory of Idaho, and Walla expected to become capital of Washington just as soon as reapportionment of the legislature could give control of the territory to the mining counties, which clearly had the majority of the population. West of the Cascades, Vancouver preferred an arrangement which would have kept enough of eastern Washington to advance Vancouver's claim to be territorial capital. Lack of a wagon road across the Cascades forced traffic from Puget Sound to come through Vancouver to reach eastern Washington. Thus Vancouver aspired to become territorial capital as a compromise location between the two sections.

On Puget Sound, Olympia wished to retain its status as capital. In order to prevent the mining counties from gaining a legislative majority and from taking the capital to Walla, Olympia decided that the mining region would have to be set aside as a separate territory. At the same time, Olympia wished to keep the slower growing farming areas of eastern Washington. That way state admission would not be delayed too long, and Washington would be no smaller than was absolutely necessary to preserve Olympia's power.

Olympia won the fight. A new mining territory of Idaho emerged from eastern Washington, with Lewiston on its western boundary. In this boundary settlement, Olympia and Puget Sound had enough strength to hold down Vancouver and Walla once the mining counties were taken out of Washington. A. G. Henry, an Olympia agent and Washington surveyor general, recommended the line which congress adopted and which continues to separate Idaho and Washington to this day. Of the four alternate boundary and capital city arrangements, Olympia's prevailed only after a hard battle.

Those who worked in Olympia's interest—to keep the eastern agricultural lands in Washington, but to put the new mines in Idaho—had plenty of strength in the United States Senate but faced a hard time in the House of Representatives. The chairman of the House committee preferred to restore Washington's original 1853 boundaries, and to establish a new mining territory of Montana for the Boise region and for the upper Missouri mines which now are in Montana but then were in Dakota. This proposal passed the House, February 12, 1863. Yet it looked entirely too risky to the Olympia forces, and the last night of the session, they got Congress to amend the boundaries to include all the Idaho mines that Olympia wished to exclude from Washington. Olympia's agents quietly had built up enough strength in the House that they were able to gain concurrence in the senate amendments which changed the boundary and restored the name "Idaho" to the new mining territory.

The last morning of the session— March 4, 1863—President Abraham Lincoln approved the proposal, and Idaho became a territory of the United States. Exceeding Texas substantially in size, Idaho originally included all of present Montana, along with practically all of Wyoming as well. That arrangement was a mistake. A large mountain block divided the population of the new territory of Idaho into three distinct sections. Each of them was relatively inaccessible from the others, and in 1864, Congress decided to set up a new territory of Montana, taking the northeastern part of Idaho for the purpose.

That got rid of one of the three disconnected sections, but left the other two in Idaho, still separated by a difficult mountain barrier. The remainder of the original eastern Idaho was returned temporarily to Dakota when Montana was established, May 26, 1864. Finally, when construction of the Union Pacific railroad made possible the creation of Wyoming, July 25, 1868, Idaho received its present boundaries. By that time, the territory of Idaho had been in operation for a number of years, and the foundations for a new commonwealth had been laid. When Idaho became a state, July 3, 1890, the 1868 boundaries became permanent. Number 264 March 1969

> For more information about this reference series contact: Idaho State Historical Society Public Archives (208) 334-2620 2205 Old Penitentiary Road Boise ID 83712

Midvale, Idaho

Photo Courtesy of Jodi Doggett



Idaho Day

"The name Idaho invokes images of wide open spaces, lovely winding rivers, and mountain skies fading into sunset. Romance lies in her name. Freedom lies in her name."

~Representative Linden Bateman

The connection between the founding of Idaho and President Lincoln stirs the

imagination, especially among school children. Realizing this, and that the spirit of community service grows stronger when Idaho's citizens become more fondly attached to our state's heritage, the Legislature created an official "Idaho Day" in 2014, to honor President Abraham Lincoln's creation of Idaho Territory on March 4, 1863. Though Idaho became a state

on July 3, 1890, Idaho lawmakers opted to commemorate Idaho's origin as a territory, choosing March 4th as the day of celebration each year. This date works particularly well since both the Legislature and public schools are in session, providing those institutions with the opportunity to sponsor Idaho Day activities.

Provisions of the Idaho Day Act require that, "The Governor of the State of Idaho shall issue a proclamation each year marking Idaho Day. The President Pro Tempore of the Senate and the Speaker of the House of Representatives shall conduct appropriate ceremonies and programs on Idaho Day to honor Idaho's heritage. The Idaho State Historical Society shall conduct appropriate activities and be encouraged to create exhibits commemorating Idaho Day." To honor the



satin blue in Idaho's flag, members of the Idaho legislature and staff initiated a tradition of wearing blue to celebrate Idaho Day. One hopes that this lovely tradition will spread throughout the state, for this noteworthy celebration of Idaho history.

Celebrations nourish and inspire the human spirit. The Idaho Day Act ensures such a

celebration by declaring that, "It is the purpose of this act to provide the mechanism through which state and local agencies of government, historical societies, schools, colleges and universities, Native American tribes, service organizations, clubs, the media and Idaho citizens in general can educate others about Idaho, her culture, her resources, her history and her greatness." This declaration grants Idaho Day a remarkable purpose. For, the more we learn about Idaho, the more we will love her, and the more we love her, the more we will want to serve her.

Sta	Y'	1000
THE PARTY AND A	-	1. 1. 1. 1. 1. 1. 1. 1. 1. 1. 1. 1. 1. 1
MASH	THEJO	and for
hundred and		ALC: NOT A
quit for	the Terri	27.8
ala 1	en	Sind
4	infinit for	hundred and a sty to mine for the Ferrice Alvaham

Text and images for Idaho Day Courtesy of Representative Linden Bateman

Idaho State Capitol

Boise, in the southwestern Idaho area known as the Treasure Valley, became the territorial capital in 1865 and the state capital when Idaho was admitted to statehood in 1890.

Territorial Capitol

Boise was not Idaho's first capital city. In March 1863, when President Abraham Lincoln signed the law that created Idaho Territory, he left the task of choosing a temporary capital to William Wallace, a personal friend he appointed to serve as first Territorial Governor. Wallace chose Lewiston, then a booming supply point for the mines of north Idaho. The new legislature would select the capital's permanent location. By 1864, gold discoveries in the Boise Basin had shifted the population south, and following a heated debate, the second Territorial Legislature chose Boise as the permanent capital. For the next twenty years, government proceedings took place at various locations throughout the city. In 1885, the thirteenth Territorial Legislature approved construction of a centralized government building. Erected between Jefferson and State and Sixth and Seventh streets, the building was designed by noted architect Elijah E. Myers, a prolific designer of American capitol buildings

Idaho's Second Capitol Building

By 1905, the Capitol building's lack of amenities and limited space prompted the state legislature to fund construction of a new Capitol. Construction began in 1905 and was completed in two phases. Phase one, which included construction of the central section and dome, was completed in 1912. The new Capitol and its surrounding grounds occupied two blocks and were originally located between two early Boise landmarks—the Territorial Capitol and Central School. Both buildings were demolished during phase two (1919–1921) to make way for the addition of the east and west wings. Remodeling projects during the 1950s and 1970s accommodated a growing state government, but crowding, failing mechanical systems, and decades of hard use eventually left their mark on the aging building. The state of Idaho recognized the need to save the historic Capitol by restoring it and maintaining the building as a working seat of government.

Capitol Rotunda

Photo Courtesy of Idaho Tourism





Creating a Vision for the People—The Architects

For the 1905 Capitol building design, the Capitol Commission held an open competition and selected Tourtellotte & Company, a well-known Boise firm. John E. Tourtellotte, a Connecticut native, began his career in Massachusetts before heading west in 1889. Less than a year later he arrived in Boise and began working as a contract architect. Tourtellotte's partner, Charles Hummel, was originally from Germany, where he received his architectural training. He worked in Switzerland before immigrating to the United States in 1885, eventually arriving in Idaho in 1895, and becoming Tourtellotte's partner in 1903. The successful partnership continued for many years, even after Tourtellotte relocated to Portland, Oregon. Following the deaths of both Tourtellotte and Hummel in 1939, the firm continued as Hummel Architects.

Tourtellotte was inspired to create a building that emphasized natural light and used it as a decorative element. He used light shafts, skylights, and reflective marble surfaces to capture natural sunlight and direct it to the interior space. For Tourtellotte, light was a metaphor for an enlightened and moral state government. The original design created an architecturally pleasing building that incorporated the materials and technologies of the day into a working Capitol.



Capitol West Side

Photo Courtesy of Taner Oz

Building and Architectural Details

Large "marble" columns support the rotunda. They are not solid marble but have a finished surface composed of scagliola—a mixture of gypsum, glue, marble dust, and granite dyed to look like marble. Scagliola originated in Italy during the sixteenth century and grew in popularity because polished marble, though popular, was expensive and heavy.

In addition to scagliola, true marble is also used extensively throughout the building. White marble with green veining, called American Pavonazzo, can be seen on the columns of the central portion of the building. Brocadillo marble, a greenish-white marble with green veining, was used for the wainscoting and upper wall panels of the staircases. The floors throughout the building are comprised of four different marbles from four different quarries and locations. The gray patterned marble is from Alaska, the red stone from Georgia, the green stone from Vermont, and the black stone from Italy.

Classical architectural elements include Doric, Corinthian, and Ionic columns. Corinthian columns have decorative acanthus leaves at the top. Doric and Ionic columns are less ornate.

Garden Level & Atrium Wings

In the original design, the central rotunda area of the garden level was a dark and often damp basement. The building restoration has transformed the area into the central welcoming place for visitors, with an interpretive exhibit, gift shop, and visitor information desk.

Great Seal of the State of Idaho

The Great Seal of the State of Idaho is inlaid on the floor of the central rotunda. The Latin motto *Esto perpetua* means "May it endure forever." The miner represents the chief industry at the time the seal was created, while the woman holding scales represents justice, freedom, and equality.

Atrium Wings

From the central rotunda area, the underground atrium wings run east and west the distance of a full city block. These wings were constructed to provide additional space for legislative committee hearing rooms, where the public can participate directly in the legislative process. The wings preserve the integrity of the building's architecture and improve the functionality of the building. Glass skylights run the length of the central corridors and offer a view of the Capitol dome. These skylights-specially engineered and designed for this project—are consistent with the vision of the original architects and provide a seamless bond between the old and new. The skylights are made of fritted glass-a clear safety glass fired with a pattern of dots for the purpose of shading and lowering solar gain—making artificial light unnecessary in some corridors during the summer and some sunny winter days. Senate hearing rooms and offices are located in the west wing, and House hearing rooms and offices are in the east wing. A large 240-seat auditorium, shared by the Senate and House, is also located in the west wing. The west wing contains the original basement vault doors. These vaults were once used for record storage. All of the original vault doors remain in the building.

First Floor

The Rotunda

The rotunda rises to an opening at the top of the inner dome called the oculus, or eye of the dome. You can see thirteen large stars, which represent the thirteen original colonies, and forty-three smaller stars, representing Idaho's admission as the forty-third state in the Union.

The dome is actually two domes: an inner dome constructed of wood and plaster and an outer dome constructed of steel and concrete and roofed with terracotta tiles.

The center of the rotunda is ringed by eight massive steel columns clad in scagliola. These sixty-foot-high columns support the dome and surround the gray, black, and red compass rose medallion on the floor.

The Treasurer's Office

On the east side of the first floor is the Treasurer's office. Inside, an original vault contains a large manganese steel safe made in 1905 and still used today.

The Manganese Steel Safe Company was founded in the late 1890s as Hibbard, Rodman and Ely Company. At a plant in New Jersey, the company specialized in the manufacture of safes made of manganese steel, including a model called the "cannonball." The Hibbard, Rodman and Ely Company was so successful with sales of manganese steel safes that it changed its name to reflect the company's success. The round, double-locked, tightly sealed cannonball safe is still considered one of the most secure models.

Legislative Services

The Legislative Services Office (LSO), the nonpartisan support staff for the Legislature, also occupies the first floor. The LSO conducts bill research, drafts legislation, provides budget analysis, financial compliance audits, and technology support for the Idaho Legislature.

An interesting feature of this floor is the elevator located outside the Legislative Reference Library. This private elevator transported judges to the Idaho Supreme Court Chamber, originally located on the third floor.

Second Floor

Executive Branch

The Governor's suite, which includes a ceremonial office and working office for the Governor and offices for support staff, is located in the west wing. The governor's desk in the ceremonial office has been used by Idaho governors since 1919. Official portraits of the current governor and first lady grace the walls of the office. In 1911, the Legislature commissioned artist Herbert Collins to paint portraits of Idaho's territorial and state governors. The original twenty portraits, plus portraits of all governors who have served since 1911, are hung along the walls adjacent to the governor's suite.

The second floor also houses offices for the Attorney General on the north side of the building and the Lieutenant Governor and Secretary of State in the east wing. The official copy of the Great Seal of the State of Idaho is kept in the reception area of the Secretary of State's office.

In 1957 the Legislature commissioned Caldwell artist Paul B. Evans to update the state seal. Evans colorized and "streamlined" the seal. He added a border, sharpened some of the details, modified the female figure and modernized the miner's clothing. His revision of the 1891 design is the official seal used today.

The original furnishings for the offices, supplied by Wollaeger Manufacturing Company, were constructed of Spanish mahogany. Offices had both flat and roll-top desks made with brass bases on the legs and chairs finished to match the desks. Some five hundred pieces of original furniture remain in the building. For the 2009 restoration, furniture throughout the Capitol has been replicated or reproduced in the same style as the original.

Third Floor

In the 1950s, the space above the stairs was enclosed, but during restoration the area was opened up as originally designed, to provide more natural light. Newly crafted marble balustrades were based on original designs. Drop ceilings, installed in the 1950s to hide cabling, have also been removed, recreating the original ceiling and showcasing the decorative plaster.

The light shafts visible in the hallways originally helped cool the building, but by the 1970s they had lost their original function and served as pathways for electrical wiring. The original light shafts have been retrofitted to hide the new heating system and conduits. New wiring is hidden by backlit false walls that mimic the look of the original shafts.

House and Senate Chambers

The Idaho Legislature is a citizen legislature that meets annually in sessions that typically last from January through March. The House chamber is located in the east wing. The Idaho House of Representatives includes seventy members, two from each legislative district. The perimeter wall was added in the 1970s to improve acoustics, and the blue color scheme mimics the U.S. Capitol. The Senate chamber is located in the west wing. The Senate has thirty-five members, and the Lieutenant Governor-who is not a member-serves as Senate president, voting only to break a tie. The color scheme in the Senate chamber is red, also used at the U.S. Capitol. The furniture in the House and Senate chambers has been crafted to resemble the original desks while still accommodating modern technology.

Joint Finance-Appropriations Committee

The Joint Finance-Appropriations Committee (JFAC) is located in the former Supreme Court chamber at the north end of the floor. The Idaho Supreme Court met in this chamber from 1912 through 1970, when it moved to a new building on Fifth and State streets. JFAC is comprised of ten members of the House of Representatives and ten members of the Senate. JFAC studies and recommends how the state budget will be allocated.

Fourth Floor

Public galleries for the House and Senate are located on the fourth floor. The painted concrete floor, though not marble, mimics the colors and style of the marble floors below.

Two statues are located on the south side of the rotunda and flank the entrance to Statuary Hall. The George Washington Statue was carved from a single piece of pine by Charles Ostner, an Austrian immigrant. Ostner, working at night by candlelight and from a postage stamp size likeness of the President, took four years to carve the figure. The statue was bronzed and presented to the Idaho Territory in 1869. It was displayed on the Capitol grounds until 1934, when it was brought indoors due to weather damage. The statue was repaired, restored, and covered with gold leaf in 1966.

The second statue is a replica of Winged Victory of Samothrace. The original statue was sculpted about 400-300 BC on Samothrace, an island in the Aegean Sea. Lost for centuries, the sculpture was rediscovered in 1863 and sent to the Louvre Museum in France. Idaho received this replica from the Merci (thank you) Train, which was sent to the United States in 1949 by the people of France to express their appreciation for the food, medicine, fuel, and clothing Americans sent to France following World War II. Boxcars filled with gifts from the people of France were sent to the capital cities of each state. Idaho's boxcar included this replica of Winged Victory of Samothrace.

In Statuary Hall, the barrel ceiling, hidden from view for years, has been restored to its original beauty. When Statuary Hall is filled with light and air, it exemplifies the original interior design of the building.

Capitol Grounds

The open and spacious lawn resembles the original 1905 Capitol landscape. Over time, numerous trees and bushes were planted on the grounds, eventually masking full view of the building. During renovation, many old and diseased trees were removed. The wood has been used to produce gavels, benches, and gift shop souvenirs.

The Capitol steps are the main ceremonial entrance where visitors are greeted and inaugurations are held. A replica of the Liberty Bell, molded in France, stands at the base of the stairs and was given to the state by the U.S. Department of the Treasury in 1950. Two giant spheres of Montana granite flank the thirty-three steps. Straight above the central steps, the bronze plated copper eagle perches atop the Capitol dome. It's difficult to guess its size looking upward from the ground, but it is 5'7" tall.

Erected in 1906, Pioneer Monument located on the southeast grounds—honors pioneers of the Old Oregon Trail. The national movement to preserve the Oregon Trail was organized by Ezra Meeker, who travelled west to Oregon on the trail in 1852 by oxcart. In 1906, at age 76, he began work to preserve the trail and in time he followed the trail by auto and airplane.The Model 1840 cast-iron cannon is a seacoast gun used by the Confederacy in the Civil War and was purchased by State Treasurer S. A. Hastings and Senator William Borah.

Dedicated in 1927, the Steunenberg Memorial, south of the Capitol's main entrance in Capitol Park, honors Governor Frank Steunenberg, who served Idaho from 1897 to 1900 and was assassinated in 1905.

The Abraham Lincoln Statue, south of the Steunenberg Memorial, was originally placed on the grounds of the Old Soldier's Home in 1915, approximately three miles west of the Capitol. When the Old Soldier's Home was demolished in the 1970s for construction of Veterans Memorial State Park, the Abraham Lincoln Statue was moved to the grounds of the Veterans Administration at the site of Old Fort Boise. An expansion project in 2008 led to the removal of the statue, which was placed at its current location and rededicated in a ceremony on February 12, 2009.

The Grand Army of the Republic Monument (GAR), located on the northwest grounds, was donated in 1935 by the Ladies of the Grand Army of the Republic to honor the men of the Union Army who served in the Civil War.

Capitol Mall

The capitol building sits in the southwest corner of the mall complex, which is bounded by Jefferson Street on the south, Eighth Street on the west, Washington Street on the north, and Third Street on the east. Since 1963 six new structures have been built in the complex. These include the State Library and Archives, the Supreme Court Building, the Pete T. Cenarrusa building, a five story parking structure, the Len B. Jordan Building, and the Joe R. Williams Building.

The mall area includes many older buildings as well: the Capitol Annex (old Ada County Courthouse), Marion Hall, and the Governor Alexander House built in 1897 by Governor Moses Alexander.

All of the mall buildings are heated with geothermal water. Idaho's Capitol building is the only one in the United States heated by geothermal water. A pumping station in the parking lot north of the Len B. Jordan Building can provide enough hot water to heat 750,000 square feet of building space on all but the most severe winter days. The 3,000 foot well can produce about 1,000 gallons per minute of water at 165° F under natural artesian pressure. The system was first used in the winter of 1982 - 83, and was projected to save about \$150,000 per year in natural gas heating bills.

Capitol Restoration

The nine-member Idaho State Capitol Commission was created in 1998 and charged with completing a master plan for the restoration/renovation of the State Capitol Building. The Legislature appropriated \$120,000, and the design team of CSHQA/ Isthmus was competitively selected to develop a Master Plan, which was completed in 2000. At that time the design team estimated the total cost at \$64 million.

In 2001 the Legislature provided a one-time appropriation of \$32 million and authorized the Commission to issue bonds for the remaining \$32 million. However, in early 2002, as a result of projected shortfalls in state revenues, the Commission withdrew its request to issue bonds and returned the \$32 million appropriation to the State's General Fund. The restoration project was placed on hold.

Despite the delay, the Commission was able to preserve and restore the exterior envelope of the structure to protect the interior from further deterioration. Between 2001 and 2002 about \$1.5 million was appropriated for Phase I Exterior Renovation. The following year the Legislature appropriated nearly \$3 million to complete Phase II Exterior Renovation. All exterior work was completed Spring of 2006.

The 2005 Legislature revived hope for the interior restoration by extending the cigarette tax so that a portion of the revenue collected, beginning FY07, is deposited into the Permanent Building Fund. The annual amount, estimated at \$20 million, is earmarked for the repair, remodel, and restoration of the Capitol and state facilities pertaining to the Capitol restoration.

The 2006 Legislature passed House Concurrent Resolution 47 authorizing the Capitol Commission and the Department of Administration to enter into agreements with the Idaho State Building Authority to finance the restoration and construction of two 2-story wings on each end of the Statehouse.

Subsequently, the ISBA secured \$120 million in bonds, the Idaho Div. of Public Works hired CSHQA as Architect/ Engineer, Lemley/3D+I as agency for the owner, McAlvain/Hummel as design/build professionals to construct the core and shell of the new underground wings, and finally Jacobson-Hunt Joint Venture as Construction Manager-at-risk to lead the restoration's numerous specialty sub-contractors through this once-in-a-lifetime task.

In his FY08 budget, Governor C.L. "Butch" Otter proposed that only the existing Capitol be restored, and not the addition of the 2-story underground wings. However, he and legislative leadership eventually negotiated a compromise to proceed with the addition of two single-story underground wings and to reassign the use of the first floor of the Capitol for use by the Legislature, rather than the Executive Branch.

The Capitol restoration work included the following: restore and refinish windows, repair marble flooring, repair decorative plaster, restore wood floors, refinish wood doors, restore hardware, replace/refurbish light fixtures, upgrade electrical, complete smoke and fire detection system, install fire sprinkler system throughout, improve exterior lighting, add emergency power generator, install new HVAC system, replace sewer piping, replace hot water system, improve exiting from basement, provide vertical circulation cores from the legislative chambers level to the new garden level wings, safer access to roof domes, add exiting hardware, provide accessible toilet rooms, and install ADA accessible elevator (gurney size).

The underground expansion provided approximately 25,000 square feet on each side of the Capitol, larger legislative hearing rooms and opportunities to move various functions out of the Capitol Building, such as large mechanical spaces, data centers, kitchens, and dining facilities.



Idaho State Capitol

Photo Courtesy of Taner Oz

Idaho History Chronicle

8,000 to 14,000 years ago: Paleo-Indian big game-hunters, with Clovis (11,500 to 12,500 B.P), Folsom (10,500 to 11,000 B.P), and Plano (8,000 to 10,500 B.P) cultures.

200 to 8,000 years ago: Archaic-Indian culture, with permanent houses (5,000 years ago) and bows and arrows and pottery (300 to 1,500 years ago) coming into use.

200 to 260 years ago: Shoshone bands obtained horses for transportation but were decimated by smallpox spread from European sources.

1743 Discovery of the Rocky Mountains somewhere in the vicinity of Yellowstone Park made by Pierre De la Verendrye, while in search of a western sea.

Northwest Territory 1803-1847

- 1803 The Louisiana Territory, which extended west of the Mississippi to Idaho, purchased by the United States from France for \$15 million.
- 1805 Captains Meriwether Lewis and William Clark enter area which would become Idaho at Lemhi Pass, and cross into north Idaho over the Lolo Trail August 12. Lewis and Clark canoe past Spalding October 8, meet with Nez Perce Indians at Weippe Prairie.
- 1806 Lewis and Clark spend more than six weeks with the Nez Perce Indians in the Kamiah area before returning eastward across the Lolo Trail.
- 1808 David Thompson commences fur trade near Bonners Ferry.
- 1809 David Thompson constructs Kullyspell House by Lake Pend Oreille, first non-native establishment erected in the Northwest, built for the Northwest Fur Company.
- 1810 Missouri Fur Company establishes Fort Henry near St. Anthony, first American fur post west of Rocky Mountains.
- 1811 Pacific Fur Company expedition, the Astorians, explore the Snake River Valley on their way to the Columbia River. Led by Wilson P. Hunt, the westward journey enters the Boise Valley.
- 1812 Donald Mackenzie establishes a winter fur trading post at Lewiston for the Astorians. Robert Stuart, on his return from Astoria, opens much of the Oregon Trail and is the first Euro-American to use South Pass (Wy).
- 1813 John Reid starts fur trading post on the lower Boise River, but Bannock Indians wipe it out in 1814.
- 1818 Donald Mackenzie makes first exploration of southern Idaho with his Snake River expedition of trappers. Treaty of Joint Occupation between Great Britain and the United States leaves Oregon Territory (including Idaho) open to citizens of both nations.
- 1819 Donald Mackenzie held a rendezvous with Native Americans on the Boise River. Adams-Onis treaty between Spain and the United States established Idaho's future southern border on the 42nd Parallel.
- 1821 Hudson's Bay Company and North West Company merged.
- 1822 William Ashley organized the Rocky Mountain Fur Company, which instituted the practice of annual rendezvous.
- 1823 Battle fought in Lemhi Valley between men of the Snake River country expedition and the Piegan Indians.
- 1824 Alexander Ross and Jedediah Smith lead separate expeditions in exploring much of the Salmon River country. Peter Skene Ogden begins trapping in Idaho. Russia cedes Northwest Territory to United States in a treaty.
- 1827 Rendezvous at Bear Lake for fur trading.
- 1829 Rendezvous held at Pierre's Hole, now known as the Teton Basin, where hundreds of mountain men and fur trappers congregated.

- 1830 Rendezvous with the Indians held on the Blackfoot River, where competition in fur trading became intensely keen.
- 1831 Fur trappers of the Rocky Mountain Fur Company, led by Kit Carson, winter on the Salmon River.
- 1832 Captain B.L.E. Bonneville leads the first crossing of the Rocky Mountains in covered wagons. The company reaches the Lemhi River on September 19. Rendezvous at Pierre's Hole. Battle of Pierre's Hole occurs July 18 between American fur trappers and the Gros Ventre Indians.
- 1834 Fort Hall, established by Americans under Captain Nathaniel Wyeth, becomes a hub for trails and roads to the western parts of the United States. Fort Boise erected by the Hudson's Bay Company near the mouth of the Boise River.
- 1835 Reverend Samuel Parker, guided by Nez Perce Indians, selects sites for missions.
- 1836 Henry Harmon Spalding establishes a Nez Perce Indian mission near Lapwai, where he prints the Northwest's first book, establishes first school, develops Idaho's first irrigation system and grows the state's first potatoes. Eliza Spalding and Narcissa Whitman are first EuroAmerican women to cross the Continental Divide.
- 1837 First white child born in Idaho is Eliza Spalding born at Lapwai.
- 1839 Henry Spalding starts publishing the Bible in Lapwai on the earliest printing press in the Pacific Northwest. Chief Timothy, the first native Christian leader, baptized November 17.
- 1840 Father Pierre Jean de Smet begins missionary work in Idaho.
- 1842 Father Nicholas Point establishes the Jesuit Coeur d' Alene Mission of the Sacred Heart near Saint Maries. The Mission moves to a site near Cataldo in 1846, and is transferred in 1877 to Desmet where it stands today.
- 1843 Oregon Trail wagons entered Idaho near Montpelier, passed by Fort Hall, then westward south of the Snake River to the ford below Salmon Falls, then to Fort Boise, crossing the Snake River into Oregon.
- 1846 Sacred Heart Mission established on the Coeur d'Alene River. The United States acquires all land south of 49 degrees longitude by a treaty with Great Britain.

Oregon Territory 1848-1853

- 1848 Oregon Territory established.
- 1849 Over 20,000 emigrants who join the gold rush come through southeastern Idaho on the California Trail. Heavy traffic continues on the trail for many years. U.S. Military post, Cantonment Loring, established near Fort Hall.
- 1852 French Canadians discover gold on the Pend Oreille River.

Oregon and Washington Territories 1853-1858

- 1853 Construction of the Cataldo Mission completed. Washington Territory established. Idaho divided between Washington and Oregon.
- 1854 Twenty-one emigrants led by Alexander Ward massacred in Boise Valley by the Snake River Indians. This event leads to the closing of Fort Boise the next summer and Fort Hall in 1856.
- 1855 Salmon River Mission (Fort Lemhi) established by Mormon missionaries.
- 1857 Oregon's eastern boundary (Idaho's western boundary) established by Oregon constitutional convention.
- 1858 Bannock Indians attacked the Mormons at Fort Lemhi, killing two and driving the remaining back to Utah.

Washington Territory 1859-1862

- 1859 Oregon admitted as a state, all of Idaho included in Washington Territory. Nez Perce Indian Reservation established.
- 1860 Idaho's oldest town, Franklin, is founded just north of the Utah border on April 14. Miss Hannah Cornish starts the first school for white children in Idaho. Gold discovered on Orofino Creek in August, leads to the establishment of Idaho's oldest mining town, Pierce. Mullan military wagon road built just north of Coeur d'Alene.
- 1861 Lewiston established as a service community for Idaho mines on May 13. Major mining strikes near Pierce, Florence, Idaho City and Silver City.
- 1862 Homestead Act established. First newspaper published in Idaho is the Golden Age in Lewiston. George Grimes and a party of prospectors establish the Boise Basin mines, leading to creation of Idaho City. Packer John's Cabin built between New Meadows and McCall. Gold discovered near present day Warren. Fort Lapwai established as a military post near Lewiston.

Idaho Territory 1863-1890

- 1863 Massacre of Bear River, one of the West's largest Indian battles, is fought near presentday Preston. Idaho Territory organized, capital at Lewiston. President Abraham Lincoln signed the act establishing the territory on March 4. Soda Springs founded by Colonel Patrick Conner. Boise News of Idaho City issues first copy September 29. Mining begins in the Owyhees. Fort Boise established at Cottonwood Creek by Major Pinckney Lugenbeel and the U.S. Cavalry. The townsite of Boise laid out by merchants under the lead of Cyrus Jacobs. First general election held October 31. First county established: Owyhee County, December 31.
- 1864 A resolution to make Boise the capital passes December 7. Public school system established for the territory. Ben Holliday establishes Overland stagecoach line. The Idaho Statesman begins tri-weekly publication in Boise. Ada, Alturas, Boise, Idaho, Kootenai, Lah-Toh, Nez Perce, Oneida and Shoshone counties created.
- 1865 Boise becomes the capital of Idaho. J.M. Taylor and Robert Anderson erect bridge across Snake River near present day Idaho Falls. Boise-Rocky Bar stage begins operations, later extended to Silver City.
- 1866 Gold discovered at Leesburg in Lemhi County. Survey of public lands begun, L.F. Cartee surveyor. Congress passes Federal Lode Mining Act. State of Columbia proposed by the Idaho Legislature in a petition to Congress, to include all the lands in western Montana, northern Idaho, and eastern Washington. Telegraph connects Virginia City, Montana and Salt Lake City, Utah on November 2.
- 1867 Gutzon Borglum, Mount Rushmore sculptor, born in Bear Lake County March 25. Episcopal Bishop Daniel S. Tuttle arrives in Boise October 12. Idaho Legislature repeals oath of allegiance to U.S., a riot commences and Federal troops are called out. Lah-Toh County abolished, territory annexed to Kootenai County. Fort Hall Indian Reservation established by proclamation, for Shoshoni. Coeur d'Alene Indian Reservation also established.
- 1869 Statue of George Washington, carved from native wood by Charles Ostner, is unveiled on the capitol grounds at Boise. Idaho State Law Library established. Placer gold strike made at Oro Grande. Union Pacific and Central Pacific railroads complete transcontinental railway at Promontory Summit, Utah on May 10, improves transportation to Idaho. Chinese workers flock to Idaho mines. Fort Hall Indian Reservation set aside by President Ulysses S. Grant for Shoshonis and Bannocks of southern Idaho. First telegraph office established at Franklin, linking the town with

Salt Lake City. Lemhi County created.

- 1870 Idaho population: 14,999 later census figure shows 17,804 as Utah-Idaho border was not clearly established. Caribou gold rush in southeastern Idaho. Fort Hall established as a military post.
- 1872 U.S. Assay Office and Idaho prison completed. Strike drives Chinese labor out of Owyhee mines.
- 1873 Coeur d'Alene Indian Reservation set aside by President Ulysses S. Grant for the Coeur d'Alene and Spokane Indians.
- 1874 First railroad in Idaho, Utah Northern reaches Franklin. Idaho's first daily newspaper, The Owyhee Daily Avalanche, issued at Silver City October 17. Telegraph reaches Silver City.
- 1875 Lemhi Indian Reservation set aside by President Ulysses S. Grant for Shoshonis, Bannocks, and Tukuarikas. Bear Lake County created. Bank failure ruins Silver City and South Mountain Mines.
- 1877 National Desert Land Act passed by Congress for reclaiming land by irrigation. Nez Perce Indian War: Battle fought at White Bird on June 17th, Battle of Clearwater fought July 11 and 12, fighting then moved into Montana. The war ended on October 5th with the surrender of Chief Joseph and the Nez Perce. Duck Valley Indian Reservation set aside by President Hayes for the Western Shoshonis and Paiutes.
- 1878 Bannock Indian War: Bannocks were led by Chief Buffalo Horn, and Paiutes led by Chief Egan. Battles fought at South Mountain and Bennett Creek. Fort Sherman, originally Camp Coeur d'Alene, established on Lake Coeur d'Alene.
- 1879 The Sheepeater Indian War: battles fought at Big Creek and Loon Creek. Indians surrender September 1. Utah Northern railroad completed within Idaho on its path from Salt Lake City to Helena, Montana. Cassia and Washington counties created.
- 1880 Idaho population: 32,619. Discovery of lead-silver lodes in the Wood River area, the rush to Bellevue, Hailey and Ketchum transforms southcentral Idaho. The Boise and Lewiston Independent School Districts created. North Idaho Annexation political party forms to counteract the powerful "Boise Ring."
- 1881 Historical Society of Idaho Pioneers forms to collect and preserve a reliable history of the early settlement of the territory. The Hailey Times begins daily publication. Wells Fargo office established at Challis. Custer County created. Earthquake centered 20 miles east of Mount Idaho August 9.
- 1882 Northern Pacific Railroad completed across the northern part of the Territory. Construction began on the New York Canal in Ada County. State's first electric light at the Philadelphia Smelter near Ketchum.
- 1883 First telephone service in Idaho commenced at Hailey October 1. Rexburg is founded. Oregon Short Line reaches Weiser, connecting Idaho to the Pacific Coast.
- 1884 Coeur d'Alene gold rush, followed by Tiger and Polaris mines opening lead-silver operations. The Oregon Short Line arrives in Ketchum August 19. Freight and passenger service begins on Coeur d'Alene Lake. Wallace is founded.
- 1885 The legislature approves construction of Territorial Capitol building at an expense of \$80,000. Test Oath Act adopted by legislature, designed to bar members of the Church of Jesus Christ of Latter-day Saints from voting and holding public office. Legislature locates insane asylum at Blackfoot. Famous poet Ezra Pound born at Hailey October 30. Bingham County created. Bunker Hill and Sullivan mines begin operation.
- 1886 Utah Northern merges with Oregon Short Line and joins Union Pacific system. Separate bills to annex north Idaho to Washington Territory pass each chamber of Congress, but are not reconciled. Construction on the Territorial Capitol completed. Nampa city platted.
- 1887 Wardner miner's union established after wage reductions at Bunker Hill and Sullivan mines. Compulsory education law passed. A bill to annex north Idaho to Washington Territory passes Congress, but is not signed by President Cleveland and does not become law.

- 1888 Ricks Academy, now known as Brigham Young University Idaho, established in Rexburg. Latah County created by U.S. Congress.
- 1889 As a conciliatory move to keep north Idaho from seceding, the Territorial Legislature locates the University of Idaho at Moscow. Constitutional convention composed of sixty-eight members meets at Boise July 4 and after laboring twenty-eight days, forms and adopts constitution for the state of Idaho August 6. Constitution is ratified by the people on November 5 by a vote of 12,398 to 1,773. Electric light plant goes into operation at Hailey to supply power for territory's first electric lights. Fire in Hailey causes \$750,000 worth of damage. Elmore county created.

State of Idaho 1890 - Present

- 1890 Idaho population: 88,548. Idaho admitted to the Union as the 43rd state on July 3, signed into law by President Benjamin Harrison. Great Northern Railroad completed across the northern part of the state. Congress passes Federal Forest Reserve Act. First legislative and statewide elections held. First session of the Idaho Legislature meets.
- 1891 Great Seal of the State of Idaho, a design drawn by Miss Emma Edwards, with the Latin motto "Esto Perpetua" adopted. Idaho forest reserves created. Boise's electric street railway commences operation on August 22. College of Idaho opens in Caldwell October 9. Canyon and Alta counties created. President Benjamin Harrison plants Water Oak on capitol grounds.
- 1892 High freight rates and low silver prices close Coeur d'Alene mines January 16. The Farmers Alliance and the Knights of Labor organize the Idaho Populist Party in Boise May 26. Martial law commenced in the Coeur d'Alenes on July 14 following the dynamiting of the Frisco Mill near Burke. University of Idaho opens October 3. Idaho Education Association organized. Timber and Stone Act passes Congress, paving way for commercial timber industry in Idaho.
- 1893 The "Panic of '93." Lead and silver prices collapsed, Coeur d'Alene mines shut down. Western Federation of Miners formed. Office of State Mine Inspector established. Idaho State Medical Society founded September 12. State Wool Growers Association started at Mountain Home September 25. First state game laws enacted. State Normal Schools (Colleges of Education) established at Lewiston and Albion. Legislature funds state wagon roads to connect north and south Idaho. Bannock and Fremont counties created.
- 1894 Albion Normal School opens January 8. Nez Perce Indian Reservation allotted to the Indians in parcels of 160 acres each, with the balance to be sold for the Indians' benefit. Congress passes Carey Act, first main Snake River project in Twin Falls. Gold discovered in the Thunder Mountain country.
- 1895 Comprehensive irrigation law, providing for uniform use of public water, enacted on March 9. Lincoln and Blaine counties created.
- 1896 Lewiston Normal School dedicated June 3. Idaho becomes first in the nation in production of lead. Montpelier bank robbed by Butch Cassidy August 13. Idaho Legislature calls on Congress to extend the right to vote to women. Idaho Republicans split, Silver Republicans endorse William Jennings Bryan for President. Clashes between sheep and cattle industries culminate in the murder of sheepherders allegedly by "Diamondfield" Jack Davis. Cassia County created.
- 1897 President Grover Cleveland establishes Bitterroot Forest Reserve which includes much of north Idaho. Legislature acts to protect bison within the state. State Board of Medical Examiners established to regulate the practice of medicine.

- 1898 First Idaho regiment of military volunteers called into service for the Philippine insurrection of the Spanish-American War. Fort Hall Indian Reservation allotted to the Indians.
- 1899 Position of State Fish and Game Warden created. Governor Steunenberg calls in federal troops to suppress riot in the Coeur d'Alene mining district following the dynamiting of the Bunker Hill and Sullivan concentrator.
- 1900 Idaho population: 161,772. New York Canal completed. Democrats, Silver Republicans and Populists arrange party fusion for 1900 election. Idaho State Dairymen's Association organized. Idaho Falls incorporated.
- 1901 The Free Traveling Library (now known as the Idaho State Library) established. The Academy of Idaho (now Idaho State University) opens in Pocatello.
- 1902 After concluding that "Diamondfield" Jack Davis had been convicted by mistake, in a case growing out of the most notable incident of the Idaho sheep and cattle wars, the State Board of Pardons freed him. National Reclamation Act passed, providing for federal aid for irrigation.
- 1903 Idaho's hunting and fishing licensing system began. The Idaho Industrial Training School founded at St. Anthony as a reform school for children. First Carey Act land opening at Shoshone. President Theodore Roosevelt plants maple tree on capitol grounds.
- 1904 City of Twin Falls platted. Chief Joseph dies September 21. Milner Dam on Snake River opens Twin Falls area to irrigated farming.
- 1905 \$350,000 appropriated for construction of a new capitol building in Boise, actual construction cost exceeded \$2,000,000. Insane asylum established at Orofino. The first train arrives at Twin Falls August 7. Sawtooth National Forest created. Former Governor Frank Steunenberg assassinated December 30.
- 1906 Steunenberg assassin Harry Orchard implicates three leaders of the Western Federation of Miners in the plot. The largest sawmill in the United States begins operation at Potlatch. Pioneer Monument at capitol grounds erected. "Steward Decree" adjudicates water rights along the Boise River.
- 1907 William E. Borah elected to the U.S. Senate, where he gains an international reputation during thirty-three years of service. William D. Haywood is found not guilty of conspiracy and the assassination of Frank Steunenberg, at the end of an internationally celebrated trial, Harry Orchard sentenced to life in prison for the assassination. Idaho State Flag adopted. Idaho State Historical Society founded. Bonner and Twin Falls Counties created. Weiser baseball player Walter "Big Train" Johnson signs with the Washington Senators.
- 1908 Under President Roosevelt's forest reserve policy, one-half of the state is organized into National Forest reserves.
- 1909 Idaho adopts direct primary and local option over regulation of liquor. Minidoka Dam completed. State Parks established at Heyburn, Shoshone Falls and Payette Lake. Allotment of Coeur d'Alene Indian Reservation. Provisions for rural high school districts established.
- 1910 Idaho population: 325,594. Devastating forest fire consumes one-sixth of north Idaho's forests, destroying many communities, which leads to adoption of public/ private partnership in spotting and fighting forest fires.
- 1911 State banking and highway district laws enacted. Buckeye tree planted on the capitol grounds by President William Howard Taft October 9. Search and seizure law enacted for enforcing liquor laws. Idaho State Sanitarium (now known as the Southwest Idaho Treatment Center) located at Nampa. Adams, Bonneville, Clearwater and Lewis Counties created.
- 1912 Revised revenue laws enacted, providing a new system of assessment, equalization, levy and collection of taxes. Constitutional amendments adopted authorizing

initiative, referendum, and recall. State Board of Education established to supervise all levels of education within the state of Idaho.

- 1913 Public Utilities Commission established. Northwest Nazarene College in Nampa founded. First motor vehicle laws enacted by the legislature. Comprehensive system of revenue for state, county, municipal and school purposes enacted. School for the Deaf and Blind opens in Gooding. Franklin, Gooding, Jefferson, Madison, Minidoka and Power Counties created.
- 1914 Moses Alexander first elected Jewish governor in the United States.
- 1915 Arrowrock Dam completed. Columbia and Snake River improvements for navigation to Lewiston completed. Second Idaho Regiment of Infantry Volunteers organized into service at the call of President Woodrow Wilson for the Mexican Border War. The Academy of Idaho (now Idaho State University) becomes the Idaho Technical Institute. Idaho Horse and Cattle Association organized, later to become the Idaho Cattlemen's Association. Benewah, Boundary, Gem and Teton Counties created.
- 1916 Constitutional amendment for statewide prohibition ratified. State highway program begins as part of the national good roads movement.
- 1917 Statewide prohibition goes into effect January 1. Workmen's Compensation System and State Insurance Fund established. Annual state fair established at Boise. Ricks Academy becomes a college and is accredited by the State Board of Education. Butte, Camas, Payette and Valley Counties created. The battleship Idaho launched.
- 1918 Non-Partisan League takes over Idaho Democratic primary September 3, subsequently Idaho's primary nominating system is abandoned for twelve years.
- 1919 Administrative consolidation enacted by legislature. Functions of fifty-one departments, boards and bureaus placed under nine administrative departments responsible to the governor. Bureau of Highways created to inaugurate a state highway system. Bureau of Constabulary organized May 18, with Department of Law Enforcement. First Music Week held in Boise. Lava Hot Springs established by Department of Public Welfare. City of Jerome incorporated. Jerome, Clark, and Caribou counties created.
- 1920 Idaho population: 431,866. Agricultural prices begin to deteriorate, creating a crisis which continues through the 1920's. Whitebird Hill grade, connecting north and south Idaho opens. State Capitol completed. Idaho Wheat Growers Association formed. Constitutional amendment increases State Supreme Court from three to five members. Philo Farnsworth, 15-year-old student and inventor from Rigby, develops concepts which lead to invention of television and earn him the name "Father of Television."
- 1922 State budget system established. Radio broadcasting begins in Idaho with station KFAU located at Boise High School under the direction of Harry Redeker.
- 1924 Craters of the Moon National Monument established. Black Canyon Dam completed.
- 1925 Union Pacific Railroad begins mainline service to Boise. State Forestry Board established. William E. Borah becomes Chairman of the Senate Committee on Foreign Relations.
- 1926 The Idaho State Chamber of Commerce organized. Federal air service came to the Northwest with a Pasco, Washington to Elko, Nevada flight with a stop in Boise.
- 1927 American Falls Dam completed. Perrine Memorial Bridge at Twin Falls completed. Palisades Reservoir created. Idaho Technical Institute in Pocatello redesignated the University of Idaho Southern Branch.
- 1928 Restoration of the "Old Mission" church near Cataldo begins. Commercial radio broadcasting begins in Idaho with the purchase of KFAU from Boise High School and renamed KIDO.
- 1930 Idaho population: 445,032.
- 1931 The direct primary restored for statewide offices. State income tax adopted. U.S.

Forest Service, in cooperation with the state Legislature, creates the Idaho Primitive Area. Legislature adopts "Here We Have Idaho" as state song, the syringa the official flower, and the Mountain Bluebird the state bird.

- 1932 Nonpartisan election of judges to Supreme Court and District Courts enacted. The Idaho Code annotated published. Association of Idaho Veterans of Foreign Wars organized. Boise Junior College opens.
- 1933 School Equalization Law adopted. North Idaho Junior College established at Coeur d'Alene.
- 1934 Sandpoint Bridge completed. Taylor Grazing Act passes U.S. Congress. Central and northern Idaho experience large mining developments for gold and silver. Idaho becomes first in the nation in silver production.
- 1935 Statewide prohibition repealed and State adopts Liquor Dispensary system. Indian children begin integration into public school system. State employment service established. Two percent sales tax enacted, but rejected by voters in referendum in 1936. Legislature provides for purchase of the site of Spalding Mission as a state park. Martial law declared in Teton County to put down a rebellion of pea pickers.
- 1936 Sun Valley established as a ski resort by the Union Pacific Railway in September. World's first ski chair lift opens in Sun Valley. Martial law declared in Clearwater County during I.W.W. lumber strike. Celebration held in Lewiston to commemorate the 100th anniversary of the founding of Spalding Mission. In March, William E. Borah became Idaho's first Presidential candidate.
- 1937 Open primary system does away with requirement for declaration of party affiliation.
- 1938 Paving of the north-south highway (U.S. 95) completed. Fish and Game Commission established by initiative. Idaho Senator James P. Pope sponsors Agricultural Adjustment Act.
- 1939 State Junior College district law enacted. Idaho State Police established March 13. Joe Albertson opens his first supermarket in Boise.
- 1940 Idaho population: 524,873. Senator William E. Borah dies January 19. Legislation creating a position of Comptroller to be appointed by the Governor, and taking away many powers of the State Auditor, ruled unconstitutional by the Courts.
- 1941 Gowen Field completed south of Boise and becomes a military air base. J.R. Simplot food dehydrator begins operations in Caldwell.
- 1942 Farragut Naval Training Station established at Lake Pend Oreille. A Pocatello army air base and gun relining plant established. Japanese-Americans placed in internment camp at Hunt. Two anti-liquor initiatives rejected by the voters. Mountain Home Air Base site was approved.
- 1944 Mountain Home Army Air Field officially opened.
- 1945 State Tax Commission established. Idaho's first phosphate processing plant constructed by the J.R. Simplot Company.
- 1946 Most recent Idaho Code published. A teacher's retirement system established. Election of Idaho's governor and other state officials for four-year terms begins. Two anti-liquor initiatives and an antigambling initiative defeated.
- 1947 A state school reorganization plan enacted. University of Idaho Southern Branch at Pocatello becomes Idaho State College. State Board of Corrections established. Idaho State Archives established.
- 1948 Bureau of Reclamation begins plans to construct a Hell's Canyon dam in the Snake River for flood control. Idaho Senator Glen Taylor runs for Vice-President on Progressive Party ticket.
- 1949 National Reactor Testing Station near Arco established.
- 1950 Idaho population: 588,637. State Highway Department established with provisions for nonpolitical administration.
- 1951 National Reactor Testing Station becomes site of the world's first use of nuclear

fission to produce electricity. Experimental Breeder Reactor No. 1 is later designated a National Landmark. State teacher's colleges at Lewiston and Albion are closed.

- 1952 Anderson Ranch Dam completed. In August, Presidential candidate Dwight Eisenhower visits Boise and a rally for his candidacy is held on the Capitol steps. The rally was the largest held to date on the Capitol steps, with estimates varying between 20 and 30 thousand attending.
- 1953 Television comes to Idaho with KIDO-TV (now KTVB) in Boise July 12. C.J. Strike Dam dedicated. Supreme Court rules against Idaho law legalizing slot machines and other lottery devices.
- 1954 Submarine reactor tested and perfected at the National Reactor Testing Station. Voters approve initiative to regulate dredge mining.
- 1955 State Department of Commerce and Development established. Lewis-Clark Normal School opens at Lewiston. Lucky Peak Dam dedicated July 6. The Atomic Energy Commission lights Arco with electricity generated by atomic energy.
- 1956 Construction of Palisades Dam completed. Construction in Idaho of the National Interstate Highway System commenced. Constitutional amendment ratified to permit a governor to succeed himself for reelection.
- 1958 Boise-Stanley Highway Association established. Voters defeat "Right to Work" initiative.
- 1959 Brownlee Dam completed by Idaho Power Company, one of three dams built on the lower Snake River.
- 1960 Idaho population: 667,191. Seven month strike at Bunker Hill Mine. July and August forest fires in Hells Canyon and Idaho City area. State employee group insurance system established.
- 1961 Oxbow Dam completed on Snake River. W.A. Harriman and E. Rolland Harriman provided that their holdings at Railroad Ranch eventually become a state park, providing that the state establish a professionally managed park system. Ernest Hemingway dies in Ketchum July 2.
- 1962 Lewis and Clark highway (U.S. 12) in the Lochsa Canyon completed.
- 1963 Legislative Council established. Idaho State College in Pocatello attains University status. Lewis-Clark Normal becomes a four year college. Horse Racing Act, to permit pari-mutuel betting, becomes law over Governor's veto (first override in twenty years). Idaho celebrates Territorial Centennial.
- 1964 Combined convention and primary system implemented, parties attempt to restrict the number of state primary candidates appearing on the ballot. Federal Court ends Bible reading in Boise public schools.
- 1965 State parks department, water resource board, and personnel system created. Nez Perce National Historic Park established in north-central Idaho. Boise Junior College given 4-year status as Boise College.
- 1966 Governor Smylie defeated for 4th term. Voters uphold 3 percent sales tax in referendum. Northern Pacific ends passenger service between Lewiston and Spokane.
- 1967 Legislative Compensation Commission established. International Boy Scout Jamboree held at Farragut State Park.
- 1968 Hell's Canyon Dam completed.
- 1969 Annual legislative sessions commence. Boise College was brought into the state system of higher education as Boise State College
- 1970 Idaho population: 713,015. Voters reject proposed revision of Idaho Constitution. Voters pass strict legislative pay initiative. National Farmers Organization stages 120 vehicle caravan to Boise to protest potato prices.
- 1971 Legislature enacts a stream protection law. Last log drive on the Clearwater River. Rail passenger service ends May 1 for all places in Idaho except Sandpoint. Fire destroys \$25,000 worth of property during a riot at the Idaho State Penitentiary.

- 1972 New Idaho Uniform Probate Code goes into effect. Idaho voters return to open primary system. Sawtooth National Recreation Area established, including the Sawtooth Wilderness Area. Dworshak Dam completed. Constitutional amendment adopted requiring state government reorganization into no more than 20 agencies. Fire at the Sunshine Mine in Kellogg takes the lives of 91 men.
- 1973 U.S. Congress passes a bill to replace the deteriorating American Falls Dam.
- 1974 State agencies reorganized into 19 departments. Kootenai Indians in northern Idaho declare war on the U.S. government to gain money and land. Voters pass the Sunshine Initiative to require lobbyist registration and political campaign disclosure. Boise State College attains university status as Boise State University.
- 1975 Presidential Preference Primary to be held on the fourth Tuesday of May adopted. White Bird Hill bypass opens June 16. Legislature passes Local Planning and Zoning Act. New prison opens south of Boise. Port of Lewiston opens to ocean-going shipping.
- 1976 Hells Canyon bill creates the scenic Hells Canyon National Recreation Area, and bans construction of hydroelectric projects in the canyon. Senator Frank Church becomes a candidate for President, the first Idahoan since William E. Borah in 1936. The 310 foot high Teton Dam collapses in southeastern Idaho, killing 11 and forcing 300,000 people to flee their homes. Constitutional amendment creates Citizens Committee on Legislative Compensation. The Public Utilities Commission rejects proposal by Idaho Power Company to build an electric coal-fired power plant between Boise and Mountain Home.
- 1977 Governor Cecil D. Andrus resigns to become Secretary of the Interior. Legislature rescinds their 1972 ratification of the Equal Rights Amendment. Many Idaho counties declared disaster areas due to severe drought. Boise, Nampa, Mountain Home, Shoshone, and Pocatello become stops on Amtrak's Seattle-Ogden line.
- 1978 President Jimmy Carter floats the River of No Return in central Idaho. Voters pass initiative limiting property taxes to 1 percent of market value. Pocatello businessman Bill Barlow wins U.S. Supreme Court decision against Occupational Safety and Health Administration.
- 1979 An investigation by the Idaho Statesman reveals that plutonium had been injected into the Snake River plain aquifer at the Idaho National Engineering Laboratory. Senator Frank Church becomes Chairman of the Senate Committee on Foreign Relations.
- 1980 Idaho population: 944,038. An 18 hour riot at the Idaho State Prison results in \$2 million in damages. Mount St. Helens erupts, covers north Idaho with volcanic ash. Interior Secretary Cecil Andrus, by executive order, expands the Birds of Prey Natural Area from 31,000 to 482,640 acres. Congress approves the Central Idaho Wilderness Act, establishing the 2.2 million acre River of No Return Wilderness. Congressman Steve Symms defeats Senator Frank Church in the most expensive campaign in Idaho history with over \$4 million spent by the candidates and independent committees.
- 1981 Senator James McClure becomes Chairman of the Senate Committee on Energy and Natural Resources. Keith F. Nyborg, a rancher from Ashton, is appointed ambassador to Finland by President Reagan. "Rabbit Drives" in southeastern Idaho create controversy between animal protection groups and farmers whose crops are devastated by wild jack rabbits. Gulf Resources and Chemical of Houston, Texas announced the closure of the 98-year-old Bunker Hill Mine and Smelter in Kellogg.
- 1982 Legislature outlaws insanity plea for defendants first in nation. Voters pass record eight constitutional amendments and three initiatives. Governor John Evans puts most state employees on 4-day work week for two months to lower projected budget deficit. Harriman State Park dedicated July 17. Fugitive Christopher Boyce, convicted of selling national security secrets to the Soviet Union, is captured near Bonners Ferry.
- 1983 Legislature imposes temporary 4 1/2 percent sales tax to cover state deficit. Eagle Island State Park dedicated June 25. State Supreme Court declares current legislative

apportionment unconstitutional because it divides counties. Several north Idaho local governments pass resolutions to secede from southern Idaho and form a new state. An earthquake measuring 7.3 on the Richter scale kills two Challis children and causes four million dollars worth of damage October 28. The quake, centered in the Lost River Valley, was the largest in the continental United States in 24 years and left a 10-foot high, 15 mile long shear.

- 1984 Supreme Court imposes 42 member Senate, 84 member House in Legislative Redistricting Plan. Christin Cooper of Ketchum wins silver medal in the women's giant slalom at the Olympic games in Sarajevo, Yugoslavia. Harmon Killebrew of Payette is inducted into the Baseball Hall of Fame. Permanent sales tax set at 4 percent. Legislature approves Education Reform bill, allocating \$20 million to improve teacher salaries statewide. Former Senator Frank Church dies April 7. U.S. Representative George Hansen defeated for reelection by Richard Stallings in closest Idaho congressional race in history - 170 votes. Populist Party sues for and obtains ballot status on November 6 General Election. Wallace celebrates centennial. Idaho Power Company and the State of Idaho reach agreement on Snake River Basin water rights.
- 1985 Shortest Legislative session in 12 years 66 days. Department of Commerce established. National Governor's Conference held in Boise. Jimmy Jausoro, a Basque musician from Boise is one of 12 folk artists nationwide (and the first Idahoan ever) to receive a prestigious 1985 National Heritage Fellowship from the National Endowment for the Arts. Pocatello citizens vote to remove council-manager system of city government in June. Potlatch Corporation closes lumber mills at Lewiston and Jaype (near Pierce), affecting 1,200 workers. Over six million acres of Idaho rangeland are sprayed with pesticides to battle grasshopper infestation.
- 1986 Claude Dallas, convicted in 1982 for killing two Idaho Fish & Game Wardens, escapes from the Idaho State Penitentiary March 30. He is recaptured March 8, 1987 outside a convenience store in Riverside, California. Voters retain right-to-work law in referendum; also approve state lottery initiative. Barbara Morgan of McCall becomes NASA's Teacher in Space designee.
- 1987 Permanent sales tax at 5 percent. Legislature passes mandatory daycare licensing and tort reform legislation. Dry winter leads to severe summer drought.
- 1988 Voters pass constitutional amendment removing prohibition against legislature authorizing a state lottery. Governor Andrus begins temporary ban on shipments of nuclear waste into Idaho.
- 1989 First state lottery tickets sold July 19th. Worst forest fires since 1910, burn thousands of acres in south central Idaho, partially destroying town of Lowman.
- 1990 Idaho Population: 1,006,749. Idaho celebrates Statehood Centennial July 3. Idaho State Senate split - 21 Democrats and 21 Republicans.
- 1991 Kirby Dam collapses near Atlanta, cutting off electrical power to residents and dumping arsenic, mercury and cadmium into the Middle Fork of the Boise River. Drought persists through fifth consecutive year. Sockeye salmon listed as threatened under the ESA.
- 1992 Fire on the second and third floors of the State Capitol on January 1st caused 3.2 million dollars in damage. Worst forest fire season in Idaho's recorded history. Randy Weaver and Kevin Harris surrender to federal officials on August 31st following a shootout and eleven day standoff at Weaver's Boundary County cabin that left one U.S. Deputy Marshal and Weaver's wife and son dead. Linda Copple Trout becomes the first woman appointed to the Idaho Supreme Court. Snake River Chinook salmon listed as threatened under the ESA.
- 1993 Normal winter and spring precipitation help to alleviate the drought. Kevin Harris acquitted of all charges and Randy Weaver convicted on minor charges following

a 60-day federal trial stemming from the 1992 shoot-out with federal officials in Boundary County.

- 1994 Ezra Taft Benson, native of Whitney, Idaho, died on May 30. Benson had served as U.S. Secretary of Agriculture from 1953 to 1961 and head of the Church of Jesus Christ of Latter-day Saints since 1985. Summer wildfires burn approximately 750,000 acres. Picabo Street wins silver medal in downhill skiing during the Olympic Winter Games in Lillehammer, Norway. Idaho ranks third nationwide in percentage population growth after the state added another 33,000 residents.
- 1995 Phil Batt sworn in as the first republican governor in twenty-five years. Legislature creates the Department of Juvenile Justice. Nuclear waste agreement signed. First year of five years in a row of normal or above normal water/snowpack.
- 1996 Major flooding in north Idaho. President Clinton visits Boise to discuss flooding.
- 1997 New Year's day floods in the Weiser and Payette River drainages of southwestern Idaho. Town of Banks condemned by federal government following mudslides.
- 1998 Picabo Street wins gold medal in giant slalom at Olympic winter games.
- 1999 First shipment of nuclear waste leaves INEEL for permanent storage at the federal Waste Isolation Pilot Project in New Mexico.
- 2000 Idaho Population: 1,211,537. Largest wildfires in recent history, 559,183 acres burn in Salmon-Challis National Forest, Payette National Forest and Bureau of Land Management, Idaho Falls District.
- 2001 Idaho filed suit against federal Grizzly Bear reintroduction plan. U.S. Dept of Labor grants \$1 Million to aid displaced Jaype mill workers. Twenty-four Idaho counties declared drought disaster areas. Governor orders 2% holdback for state agencies and 1.5% holdback for public schools in response to softening economy. Sawmill closings in Cascade and Horseshoe Bend leave only one mill south of the Salmon River. Largest salmon runs since 1978.
- 2002 Closure of the potato processing plant in Heyburn.
- 2003 Longest legislative session in history 118 days. Sales tax goes to 6 percent. Expansion of Boise municipal airport.
- 2004 On July 3rd Governor Kempthorne dedicated the Idaho State Veterans Cemetery. 612,786 ballots were cast in the November 2004 General Election, the highest number ever. J.R. and Esther Simplot donate residence above Bogus Basin Road to state as mansion for the governor, giving Idaho an official governor's residence for the first time in 15 years. The Idaho National Guard's 116th Brigade Combat Team called up for yearlong mission in northern Iraq, about 1,700 Idaho soldiers are part of the 4,300 member brigade.
- 2005 90 Marine Corps reservists in Company C, 4th Tank Battalion, 5th Marine Division based at Gowen Field deployed to Iraq. About 15 Boise-based Army reservists with the 321st Engineer Battalion based in Fort Lewis, WA. are in the Middle East. 100 members of the 124th Wing of the Idaho Air National Guard, including more than 20 members of the 189th Airlift Squadron, deployed to assignments in the Persian Gulf. Nez Perce water agreement passed Congress and Idaho legislature. This legislation ratifies a 30-year agreement, which calls for the Nez Perce to drop their claims to nearly all the water in the Snake River Basin. In exchange, the Tribe would have annual rights to 50,000 acre-feet of water from the Clearwater River, plus \$80 million in cash. Hydrologists with the Idaho Department of Water Resources say lack of precipitation could make 2005 one of the worst on record. Sales tax reverts to 5 percent on July 1st.
- 2006 In January, Albertsons. Inc. agreed to sell the company to Minnesota-based Super-Valu Inc. and CVS Corp. During the Legislative Session, homeowner's property tax exemption was raised from \$50,000 to \$75,000. In March, President Bush nominatesd Governor Dirk Kempthorne to be U.S. Secretary of Interior. Following confirmation

hearings in May, Kempthorne headed to Washington, leaving Jim Risch at the helm in Idaho. In June, the Idaho Shakespeare Festival celebrated the opening of its 30th season. In August, Cabela's opened its first store in Boise. Governor Risch called a special session of the Legislature to increase sales tax and revise the way the public schools are funded, the legislation passed. In November, the Rolling Stones play a sold-out show at the Idaho Center. Also in November, Boise State Broncos end their regular season with a 12-0 record, landing them a place in the Fiesta Bowl.

- 2007 Boise State Broncos won the Fiesta Bowl. Senator Larry Craig's arrest becomes the biggest news story of the year. Governor C.L. "Butch" Otter and lawmakers temporarily halt work on the Idaho Capital expansion until a compromise is reached to scale back the underground wings to half their original size.
- 2008 Barack Obama visits Boise in February and draws a crowd of 14,000. Federal protections for gray wolves were lifted in March, but a federal judge ruled the delisting plan flawed in July. At the end of the year the future of wolf management was still uncertain. Sales slumped for auto dealers as gasoline prices reached \$4 per gallon over the summer. The dour economy resulted in at least 44,000 workers without jobs in November. A record 667,506 Idahoans cast ballots in the November General Election.
- 2009 The continuing recession topped headlines in 2009. Tamarack Resort closed ski operations to the public in February due to it's ongoing solvency problems. The legislative session was the second longest in state history, 117 days. Idaho was joined by Montana in opening the first gray wolf hunts in the lower 48 states after the animal was removed from the endangered list.
- 2010 The economy was again the top news story for the second year in a row. In March, Governor C.L. "Butch" Otter was the first Governor in the nation to sue the federal government over provisions in nationwide health care reform. In August wolves were re-listed on the endangered list after a US District Judge ruled the federal government erred by delisting gray wolves in Idaho and Montana. A road permit ignited an uproar, with the first megaload ConocoPhillips trucks traveling along Highway 12 from Lewiston to Billings, Montana.
- 2011 The most hotly debated topic was education reform during the Legislative Session. There were three bills passed, one affecting teacher contracts and negotiations, one regarding performance pay, and one regarding technology and online classes for students. Opponents of the education reform laws organized and collected signatures to place referendums on the 2012 General Election Ballot. Corrections Corporation of America had numerous complaints about staffing and management of the private prison that they run for the State. Lewiston's only sawmill was acquired by on the the nations largest lumber manufacturers, Clearwater Paper for approximately \$30 million the week of Thanksgiving.
- 2012 The second Redistricting Commission produced unanimous support for a new 35 district legislative plan in 16 days, Plan L93. Hecla Mining Company announced in January that it would close the Lucky Friday silver mine in Mullan for a year to clean its main shaft as required by federal regulators. Job losses had a significant impact on the local economy. On February 3rd, Micron Technology Chairman and CEO Steve Appleton died in a small plan accident in Boise. Voters at the 2012 General Election voted on three referendums to reject the education laws that were passed by the Legislature; all three laws were rejected. In December Idaho Falls based Melaleuca broke ground on a new 371,000 square foot headquarters.
- 2013 Idaho celebrates its Territorial Sesquicentennial 150 years since Abraham Lincoln created the Idaho Territory. In January, State Controller Brandon Woolf launched "Transparent Idaho," a webite that provides public access to a vast amount of state data. In compliance with the federal Affordable Care Act, Idaho launches

Yourhealthidaho.org, the state's insurance exchange. Pete Cenarrusa, who served 9 terms in the Idaho House, and who was the Idaho Secretary of State for 36 years, died on September 29th. He is Idaho's longest serving elected official, representing the people of Idaho for 52 years.

- 2014 "Add the Words" activists, who seek to add the words "sexual orientation" and "gender identity" to the Idaho Human Rights Act, protest repeatedly throughout the legislative session. The Legislature passes two controversial bills the "Ag-Gag" bill, and the "Guns on Campus" bill. The "Ag-Gag" bill is a legislative effort to prevent interference or injury to agricultural production. The "Guns on Campus" bill allows for the carrying of concealed weapons on college campuses. Governor C.L. "Butch" Otter signed both bills into law. Army Sgt. Bowe Bergdahl, of Sun Valley, was released from being a Taliban hostage on May 31st. District and circuit courts overturn Idaho's ban on gay marriage, which Idaho appeals to the US Supreme Court. Former Governor John V. Evans died on July 8th. Mr. Evans spent 32 years in public service, as an Idaho senator, as the Mayor of Malad, as Lieutenant Governor, and as Governor.
- 2015 Idaho sees its worst fire season since 1926, with wild fires burning over 800,000 acres. The National Register of Historic Places adds the Ernest Hemingway House in Ketchum. The "Ag-Gag" law from the previous year is found unconstitutional by the U.S. District Court. President Barak Obama signs the Sawtooth National Recreation Area and the Jerry Peak Wilderness Additions Act into law, designating three new wilderness areas. Boise author Anthony Doerr wins the Pulitzer Prize for fiction with his novel, "All the Light We Cannot See." Governor Otter calls a special session of the Idaho Legislature to address the Uniform Interstate Family Support Act, which ultimately passes both the House and the Senate.
- 2016 Idaho enacts S1389, making it legal to carry a concealed gun in cities, without a permit. The Navy and U.S. Department of Energy announce plans to build a \$1.6 billion nuclear waste facility near the Idaho National Laboratory, designed to handle spent fuel from nuclear-powered warships. Paying homage to Evel Knievel and his failed attempt, stuntman Eddie Braun successfully jumps the Snake River Canyon. Harvested from the Payette National Forest near McCall, an 80-foot Englemann spruce is selected to serve as the U.S. Capitol Christmas Tree.
- 2017 With revenue projections for Fiscal Year 2018 representing the seventh consecutive year of economic growth in the state, the Legislature to increased funding for Idaho public schools by approving a 2018 General Fund increase of 6.3% for K-12, 6.7% for community colleges and 2.7% for 4-year colleges and universities. Transportation infrastructure damaged due to the harsh winter of 2016-2017, as well as long-term transportation projects, were addressed by authorizing up to \$300 million in GARVEE bonds, providing approximately \$15.2 million in sales tax revenue for a new Transportation Expansion & Congestion Mitigation Program, and extending for two additional years the transportation Strategic Initiatives Program. The sales tax on groceries was repealed as well as the grocery tax credit, which will give taxpayers a reduction of approximately \$79.3% in taxes on groceries.
- 2018 With passage of federal tax reform, the Legislature's tax package had a fiscal impact of approximately \$129.5 million less revenue to the General Fund. For the fourth year in a row, the Legislature increased the General Fund appropriation for K-12 education by more than \$100 million. Revenue projections for fiscal year 2019 represent the eighth consecutive year of economic growth in Idaho. The FY 2018 forecast was revised upward to \$3.63 billion, reflecting a 5.3% revenue growth over actual FY 2017 collections.
- 2019 Newly-elected Governor Brad Little gave his first State and budget address to a joint session of the Legislature on January 7, 2019. With the approval of a voter initiative (Medicaid expansion) passed at the 2018 general election, the Legislature approved

funding for the expansion. The Legislature adopted an agreement between various stakeholders governing water users in the Boise River Basin. Campaign finance laws were strengthened and urban renewal laws were revised requiring voter approval for the construction or remodel of a municipal building or multipurpose sports stadium complex. K-12 education budget was increased by \$100 million as well as fully funding the Governor's K-3 literacy initiative recommendation at \$13.1 million, bringing the new total K-3 literacy to \$26.1 million. FY 2020 revenue projections represent the ninth consecutive year of economic growth. The FY2019 forecast was revised upward to \$3.75 billion, reflecting a 0.5% revenue growth over actual FY 2018 collections.



Twin Falls Milling and Elevator Photo Courtesy of Idaho State Historical Society



2016 U.S. Capitol Christmas Tree

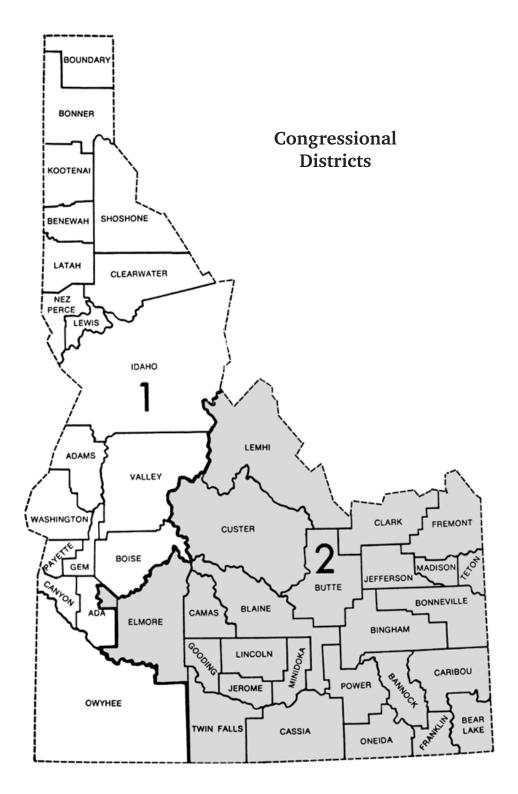
Photo Courtesy of Architect of the Capitol

Federal Government



US Capitol Building

Photo courtesy of Architect of the Capitol



U.S. Congress

Article I of the U.S. Constitution states that, "All legislative Powers herein granted shall be vested in a Congress of the United States, which shall consist of a Senate and a House of Representatives." This bicameral legislature (a governing body with two houses) is the primary lawmaking body in the U.S. government. To solve problems, Members of Congress introduce legislative proposals called bills or resolutions. After considering these proposals Members vote to adopt or to reject them. Members of Congress also review the work of executive

Members of the Senate and of the House of Representatives are known respectively as senators and representatives. Each Member of Congress is elected by receiving the greatest number of votes in the general election. Senators are

United States Senator

- At least 30 years of age
- United States citizen for at least 9 years
- Must inhabit the state for which he or she is chosen
- Term off office 6 years

US Capitol Building

agencies to determine if they are following government policy, and may introduce new legislation based on what they discover.

Bills accepted by both houses of Congress and by the President become law. However, the President may veto a bill and return it to Congress. Congress then reviews the reasons for the rejection but may still act to pass the bill. The U.S. Constitution allows Congress to override the President's veto with a two-thirds majority vote of both the House and the Senate.

Members of Congress

elected for a period of six years, while representatives are elected for a period of two years. Furthermore, senators and representatives must meet the following minimum requirements:

United States Representative

- At least 25 years of age
- United States citizen for at least 7 years
- Must inhabit the state for which he or she is chosen
- Term off office 2 years

Photo courtesy of Architect of the Capitol





United States Senator Michael D. Crapo

A lifelong Idahoan and fourth-term U.S. Senator for Idaho, Mike Crapo has learned that a willingness to listen makes for a more effective lawmaker. In the 116th Congress, Senator Crapo serves as Chairman of the Senate Banking, Housing and Urban Affairs Committee, which has jurisdiction over efforts to promote the stability of the financial system and responsible lending to families and businesses. He is the second-ranking Republican on the Senate Finance Committee, which oversees a wide range of federal policy, including the federal tax code, revenue generation, foreign trade and social and health care services programs. Mike serves on the Senate Committee on the Judiciary, and nominations to

the U.S. Supreme Court and other federal judgeships, including the Ninth Circuit Court of Appeals, are among the committee's responsibilities. Senator Crapo is also a senior member of the Senate Committee on the Budget, and he serves on the Joint Committee on Taxation. Mike is Chief Deputy Whip among Senate Republicans. He also leads or serves on more than 30 caucuses.

Prior to his Senate service, Mike served six years in the U.S. House of Representatives and eight years in the Idaho State Senate, where he served as Senate President Pro Tem. Mike was a partner in the law firm of Holden, Kidwell, Hahn & Crapo. He is a member of the Idaho and California Bar Associations and the Bar of the U.S. Supreme Court. He received his Juris Doctorate cum laude from Harvard Law School in 1977, and he graduated summa cum laude from Brigham Young University in 1973 with a B.A. in political science. Following graduation from law school, he served a one-year clerkship with the 9th Circuit Court of Appeals. A 4th generation Idahoan, Mike was born in Bonneville County, and graduated from Idaho Falls High School.

Political Party: Republican Salary: \$174,000.00

Washington DC Office: 239 Dirksen Senate Office Bldg., Washington, D.C. 20510 Phone: (202) 224-6142

State Offices: 251 E Front Street, Suite 205, Boise 83702, (208) 334-1776; 610 W Hubbard, Suite 209, Coeur d'Alene 83814, (208) 664-5490; 410 Memorial Dr, Suite 204, Idaho Falls 83402, (208) 522-9779; 313 D Street, Suite 105, Lewiston 83501, (208) 743-1492; 275 S 5th Avenue, Suite 225, Pocatello 83201, (208) 236-6775; 202 Falls Ave, Suite 2, Twin Falls 83301, (208) 734-2515

Website: crapo.senate.gov

United States Senator James E. Risch

Jim Risch, currently serving a second term as Idaho's 28th Senator, holds a longstanding commitment to public service and a passion for good government. Known for "pragmatic decision-making," Risch is what his peers call a "no-nonsense, get-thejob-done leader" with more than four decades of experience in elected office. He has been recognized by the National Journal as the "Most Conservative" Senator in the United States Senate.

Risch brings his pragmatic, results-focused approach to governance to the Senate Foreign Relations Committee, where he serves as chairman for the 116th Congress. As the lead Republican on the committee, Risch is focused on protecting the security



and interests of the American people, in addition to continuing to advance U.S. prosperity and leadership in the world.

In addition to the Foreign Relations Committee, Risch is a member of the Small Business and Entrepreneurship Committee, having served as the committee's chairman during the 115th Congress. He also serves on the Energy and Natural Resources Committee, giving Idaho a voice in legislation that dramatically shapes the West, and on the Select Committee on Intelligence and the Select Committee on Ethics.

Senator Risch was elected to the United States Senate in November of 2008, after serving as Idaho state senator, lieutenant governor, and Idaho's 31st governor. He earned a Bachelor of Science degree in Forestry from the University of Idaho, and a Juris Doctor degree from the University of Idaho, College of Law. He was a small business owner, a rancher and farmer, and senior partner in the Risch Goss Insinger Gustavel law firm at the time of his election to the U.S. Senate.

Senator Risch and his wife Vicki have been married for 50 years. Their commitment to Idaho and their work together earned them the distinction of being selected as Idaho's Healthy Marriage Ambassadors in 2007. They have three married sons and nine grandchildren. They live on a ranch outside of Boise and maintain an apartment in Washington, D.C.

Political Party: Republican Salary: \$174,000.00

Washington DC Office: 483 Russell Building, Washington DC 20510,

Phone: (202) 224-2752, Fax: (202) 224-2573

District Offices: 350 North 9th Street, Suite 302, Boise 83702, Phone: (208) 342-7985, Fax: (208) 343-2458; Harbor Plaza, Suite 213, 610 Hubbard, Coeur d'Alene 83814, Phone: (208) 667-6130, Fax: (208) 765-1743; 901 Pier View Dr, Suite 202A, Idaho Falls 83402, Phone: (208) 523-5541, Fax: (208) 523-9373; 313 D St, Suite 106, Lewiston 83501, Phone: (208) 743-0792, Fax: (208) 746-7275; 275 South 5th Ave, Suite 290, Pocatello 83201, Phone: (208) 236-6817, Fax: (208) 236-6820; 1411 Falls Avenue East, Suite 201, Twin Falls 83301, Phone: (208) 734-6780, Fax: (208) 734-3905 **Website:** www.risch.senate.gov



U.S. Congressman—District 1 Russ Fulcher

Congressman Russ Fulcher, a fourth-generation Idahoan, grew up on a dairy farm in Meridian, Idaho. He graduated from Meridian High School, earned both Bachelor's and Master's degrees in business from Boise State University, and obtained additional certifications in electronic engineering.

Congressman Fulcher spent 24 years in the technology sector, including at Micron Technology and Preco Electronics. He sold Idaho products in 60 countries around the world and in every state in America.

During the ten years Rep. Fulcher served in the Idaho Senate, six years were spent as Majority Caucus Chair. His signature legislation, the grocery tax credit, has returned some \$800 million to Idaho's hard-work-

ing families and constitutes the largest tax cut in Idaho's history. In addition, Congressman Fulcher served on the Senate State Affairs and Education Committees where he fought tirelessly to protect the rights of individual Idahoans, to limit government influence in our lives, to ease our tax burden, and to restore our God-given liberties.

Serving in the U.S. House of Representatives since January 2019, Congressman Fulcher currently serves as the Republican Deputy Leader of the Natural Resources Subcommittee on Water, Power, and Oceans, a member of the Natural Resources Subcommittee on Federal Lands, a member of the Education and Labor Subcommittee on Higher Education and Workforce Development, and a member of the Education and Labor Subcommittee on Health, Employment, Labor, and Pensions.

Political Party: Republican Salary: \$174,000.00

Washington DC Office: 1523 Longworth HOB, Washington DC 20515, Phone: (202) 225-6611, Fax: (202) 225-3029

District Offices: 1250 Ironwood Drive, #243, Coeur d'Alene ID 83814, Phone: (208) 667-0127, Fax: (208) 667-0310; 310 Main Street, Lewiston ID 83501, Phone: (208) 743-1388, Fax: (208) 743-0247; 33 E. Broadway Avenue, Meridian ID 83642, Phone: (208) 888-3188, Fax: (208) 888-0894 **Website:** fulcher.house.gov

U.S. Congressman—District 2 Michael Simpson

Michael (Mike) K. Simpson is serving his eleventh term in the House of Representatives for Idaho's Second Congressional District.

Mike serves on the House Appropriations Committee. He is the Ranking Member for the Subcommittee on Energy and Water Development. He also serves on the Interior and Environment Subcommittee. These committees have jurisdiction over funding for a number of programs critical to Idaho, including the Department of Energy, the Department of the Interior, the Forest Service, our National Parks, the National Endowment for the Arts, and Smithsonian Institute.

Simpson is one of the House's leading advocates for a new energy policy and a renewed commitment



to research and development of improved nuclear energy technologies. Mike has also gained national attention for his bill to split the massive, overburdened 9th Circuit Court of Appeals as well as his Sawtooth National Recreation Area and Jerry Peak Wilderness Additions Act which addresses the concerns of economic growth and stability for rural Idaho and resolves long time wilderness debate over the Boulder-White Clouds and was signed into law in August of 2015. Simpson has long championed a fix to fire borrowing, having authored the Wildfire Disaster Funding Act. Simpson's leadership led to the passage of the FY18 Omnibus Spending Bill that provided historic forest management reforms, most notably treating wildfires like other natural disasters.

His political career began in 1980, when he was elected to the Blackfoot City Council. In 1984, he was elected to the Idaho Legislature where he served until 1998, the last six years serving as Speaker. Simpson was born in Burley, Idaho and raised in Blackfoot. He graduated from Utah State University and earned his DMD from Washington University School of Dental Medicine in St. Louis, Missouri. After graduation, he joined his father and uncle at the Simpson Family Dental Practice in Blackfoot.

Simpson married his high school sweetheart, Kathy, and they have been married for almost 50 years. He is an avid golfer and reader who also enjoys painting and experiencing the exceptional scenery Idaho has to offer, with Kathy and their dog Charley.

Political Party: Republican Salary: \$174,000.00

Washington DC Office: 2084 Rayburn House Office Building, Washington D.C. 20515, Phone: (202) 225-5531, Fax: (202) 225-8216

District Offices: 802 W Bannock, Suite 600, Boise 83702, Phone: (208) 334-1953, Fax: (208) 334-9533; 410 Memorial Drive, Suite 203, Idaho Falls 83402, Phone: (208) 523-6701, Fax: (208) 523-2384; 1341 Fillmore Street #202, Twin Falls 83301, Phone: (208) 734-7219, Fax: (208) 734-7244; 275 S 5th Ave #275, Pocatello 83201, Phone: (208) 233-2222, Fax: (208) 233-2095

Website: simpson.house.gov

Territorial Delegates to U.S. Congress 1863-1889

Name/Party*	Term of Office	Remarks
William H. Wallace (R)	02/01/1864 to 03/03/1865	Elected 1863
Edward D. Holbrook (D)	03/04/1865 to 03/03/1869	Elected 1864; reelected 1866
Jacob K. Shafer (D)	03/04/1869 to 03/03/1871	Elected 1868
Samuel A. Merritt (D)	03/04/1871 to 03/03/1873	Elected 1870
John Hailey (D)	03/04/1873 to 03/03/1875	Elected 1872
Thomas W. Bennett	03/04/1875 to 06/23/1876	Elected 1874; election chal- lenged, unseated
Stephen S. Fenn (D)	06/23/1876 to 03/03/1879	Seated by Congress; elected 1876
George Ainslie (D)	03/04/1879 to 03/03/1883	Elected 1878; reelected 1880
Theodore F. Singiser (R)	03/04/1883 to 03/03/1885	Elected 1882
John Hailey (D)	03/04/1885 to 03/03/1887	Elected 1884
Fred T. Dubois (D)	03/04/1887 to 07/03/1890	Elected 1886; reelected 1888

Source: Biographical Directory of the American Congress

United States Senators

Position 1

Position 1		
George L. Shoup (R)	12/18/1890 to 03/03/1901	Elected by Legislature 1890, 1894
Fred T. Dubois (D - S.R.)	03/04/1901 to 03/03/1907	Elected by Legislature 1900
William E. Borah (R)	03/04/1907 to 01/19/1940	Elected by Legislature 1907, 1912; elected by voters 1918; reelected 1924, 1930, 1936; died in office
John Thomas (R)	01/27/1940 to 11/10/1945	Appointed; elected 1940; reelected 1942; died in office
Charles C. Gossett (D)	11/17/1945 to 11/5/1946	Appointed
Henry C. Dworshak (R)	11/6/1946 to 01/02/1949	Elected 1946
Bert H. Miller (D)	01/03/1949 to 10/08/1949	Elected 1948; died in office
Henry C. Dworshak (R)	10/14/1949 to 07/23/1962	Appointed; elected 1950; reelected 1954, 1960; died in office
Len B. Jordan (R)	08/06/1962 to 01/02/1973	Appointed; elected 1962; re- elected 1966
James A. McClure (R)	01/03/1973 to 01/02/1991	Elected 1972; reelected 1978, 1984
Larry E. Craig (R)	01/03/1991 to 01/02/2009	Elected 1990; reelected 1996, 2002
James E. Risch	01/03/2009 to present	Elected 2008; reelected 2014
Position 2		
William J. McConnell (R)	12/18/1890 to 03/03/1891	Elected by Legislature 1890
Fred T. Dubois (R)	03/04/1891 to 03/03/1897	Elected by Legislature 1891
Henry Heitfeld (P)	03/04/1897 to 03/03/1903	Elected by Legislature 1897
Weldon B. Heyburn (R)	03/04/1903 to 10/17/1912	Elected by Legislature 1903, 1909; died in office
Kirkland I. Perky (D)	11/18/1912 to 02/05/1913	Appointed
James H. Brady (R)	02/06/1913 to 01/12/1918	Elected by Legislature 1912; Elected by voters 1914; died in office
John F. Nugent (D)	01/22/1918 to 01/14/1921	Appointed; elected 1918; resigned

IDAHO BLUE BOOK

United States Senators (cont.)

Name/Party*	Term of Office	Remarks
Frank R. Gooding (R)	01/15/1921 to 06/24/1928	Appointed; elected 1920; reelected 1926; died in office
John Thomas (R)	06/30/1928 to 03/03/1933	Appointed; elected 1928
James P. Pope (D)	03/04/1933 to 01/02/1939	Elected 1932
D. Worth Clark (D)	01/03/1939 to 01/02/1945	Elected 1938
Glen H. Taylor (D)	01/03/1945 to 01/02/1951	Elected 1944
Herman Welker (R)	01/03/1951 to 01/02/1957	Elected 1950
Frank Church (D)	01/03/1957 to 01/02/1981	Elected 1956; reelected 1962, 1968, 1974
Steven D. Symms (R)	01/03/1981 to 01/02/1993	Elected 1980; reelected 1986
Dirk Kempthorne (R)	01/03/1993 to 01/02/1999	Elected 1992
Michael Crapo (R)	01/03/1999 to present	Elected 1998; reelected 2004, 2010, 2016

United States Representatives

One At-large Representative (1890 – 1913)

Willis Sweet (R)	1890 to 1895	Elected 1890; reelected 1892
Edgar Wilson (R)	03/04/1895 to 03/03/1897	Elected 1894
James Gunn (D-P)	03/04/1897 to 03/03/1899	Elected 1896
Edgar Wilson (D-SR)	03/04/1899 to 03/03/1901	Elected 1898
Thomas L. Glenn (D-P-SR)	03/04/1901 to 03/03/1903	Elected 1900
Burton L. French (R)	03/04/1903 to 03/03/1909	Elected 1902; reelected 1904, 1906
Thomas L. Hamer (R)	03/04/1909 to 03/03/1911	Elected 1908
Burton L. French (R)	03/04/1911 to 03/03/1913	Elected 1910

Two At-large Representatives (1913 – 1919)

Addison T. Smith (R)	01/03/1913 to 01/02/1919	Elected 1912; reelected 1914, 1916
Burton L. French (R)	01/03/1913 to 01/02/1915	Elected 1912
Robert M. McCracken (R)	01/03/1915 to 01/02/1917	Elected 1914
Burton L. French (R)	01/03/1917 to 01/02/1919	Elected 1916

District 1

Burton L. French (R)	03/04/1919 to 03/03/1933	Elected 1918; reelected 1920, 1922, 1924, 1926, 1928, 1930
Compton I. White (D)	03/04/1933 to 01/02/1947	Elected 1932; reelected 1934, 1936, 1938, 1940, 1942, 1944
Abe McGregor Goff (R)	01/03/1947 to 01/02/1949	Elected 1946
Compton I. White (D)	01/03/1949 to 01/02/1951	Elected 1948
John T. Wood (R)	01/03/1951 to 01/02/1953	Elected 1950
Gracie Pfost (D)	01/03/1953 to 01/02/1963	Elected 1952; reelected 1954, 1956, 1958, 1960
Compton I. White, Jr (D)	01/03/1963 to 01/02/1967	Elected 1962; reelected 1964
James A. McClure (R)	01/03/1967 to 01/02/1973	Elected 1966; reelected 1968, 1970
Steven D. Symms (R)	01/03/1973 to 01/02/1981	Elected 1972; reelected 1974, 1976, 1978
Larry E. Craig (R)	01/03/1981 to 01/02/1991	Elected 1980; reelected 1982, 1986, 1988
Larry LaRocco (D)	01/03/1991 to 01/02/1995	Elected 1990; reelected 1992

United States Representatives (cont.)

Name/Party*	Term of Office	Remarks
Helen Chenoweth (R)	01/03/1995 to 01/03/2001	Elected 1994; reelected 1996, 1998
C.L. "Butch" Otter (R)	01/03/2001 to 01/03/2007	Elected 2000; reelected 2002, 2004
Bill Sali (R)	01/03/2007 to 01/02/2009	Elected 2006
Walt Minnick (D)	01/03/2009 to 01/02/2011	Elected 2008
Raúl Labrador (R)	01/03/2011 to 01/07/2019	Elected 2010; reelected 2012, 2014, 2016
Russ Fulcher (R)	01/07/2019 to present	Elected 2018

District 2

Addison T. Smith (R)	03/04/1919 to 03/03/1933	Elected 1918; reelected 1920, 1924, 1926, 1928, 1930
Thomas C. Coffin (D)	03/04/1933 to 06/08/1934	Elected 1932; died 6/8/1934
D. Worth Clark (D)	01/03/1935 to 01/03/1939	Elected 1934; reelected 1936
Henry C. Dworshak (R)	01/03/1939 to 01/02/1947	Elected 1938; reelected 1940, 1942
John Sanborn (R)	01/03/1947 to 01/02/1951	Elected 1938; reelected 1940
Hamer Budge (R)	01/03/1951 to 01/02/1961	Elected 1950; reelected 1952, 1954, 1956, 1958
Ralph R. Harding (D)	01/03/1961 to 01/02/1965	Elected 1960; reelected 1962
George V. Hansen (R)	01/03/1965 to 01/02/1969	Elected 1964; reelected 1966
Orval Hansen (R)	01/03/1969 to 01/02/1975	Elected 1968; reelected 1970, 1972
George V. Hansen (R)	01/03/1975 to 01/02/1985	Elected 1974; reelected 1976, 1978, 1980, 1982
Richard Stallings (D)	01/03/1985 to 01/02/1993	Elected 1984; reelected 1986, 1990
Michael Crapo (R)	01/03/1993 to 01/02/1999	Elected 1992; reelected 1994, 1996
Michael Simpson (R)	01/03/1999 to present	Elected 1998; reelected 2000, 2002, 2004, 2006, 2008, 2010, 2012, 2014, 2016, 2018

*Party Designations: (R) Republican; (D) Democrat; (S.R.) Silver Republican; (P) Populist

Hagerman State Park Cook Shelter

Photo Courtesy of Idaho State Historical Society

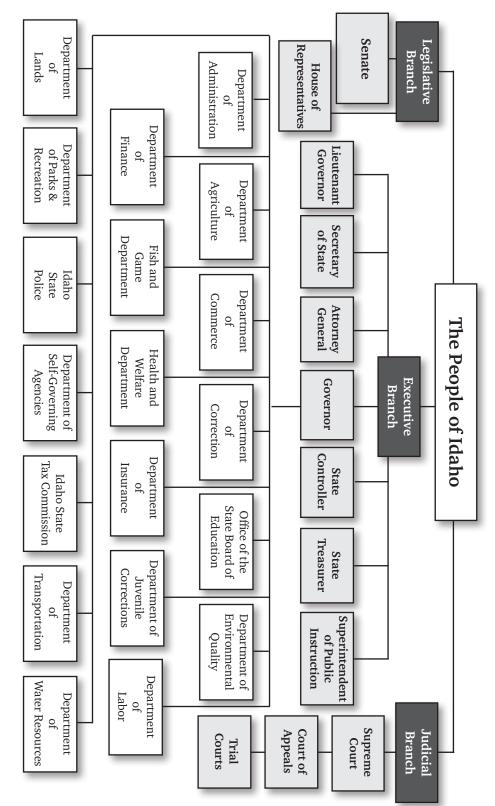


Executive Branch



Governor's Office

Photo courtesy of Taner Oz



Shading indicates elective offices

Qualifications of Executive Officers

All executive officers are elected by the greatest number of voters, to a four year term. He or she must be a U.S. citizen, and must be a resident of Idaho for at least 2 years.

Other mimimum qualifications for executive officers are:

WALLACE

Governor

• 30 Years Old

Lieutenant Governor

• 30 Years Old

Secretary of State

• 25 Years Old

State Controller

• 25 Years Old

Northern Pacific Railway Depot

State Treasurer

• 25 Years Old

Attorney General

- 30 Years Old
- Admitted to the practice of law in Idaho

Superintendent of Public Instruction

- 25 Years Old
- Have a bachelor's degree from an accredited college or university

Photo courtesy of Idaho Tourism



Governor Brad Little

The people of Idaho elected Brad Little as the state's 33rd Governor in November 2018. He became Governor on January 7, 2019.

Brad is an Emmett native who was raised on his family's sheep and cattle ranching operation. He graduated from the University of Idaho in 1977 with a Bachelor of Science in Agribusiness, and has worked in the ranching industry for his entire professional life. In 1978, Brad had good fortune and married Teresa Soulen of Weiser.

Teresa and Brad are the proud parents of two sons who have wonderful wives – Adam and Angela, and David and Kelsey. They have five beautiful grandchildren.

Brad has a heart for public service. He first served in public office in 2001 when he was selected to fill a Senate vacancy. He was then elected

to four consecutive terms to the Idaho Senate. During his service as a Senator, Brad was elected by his Republican peers during his first full term to serve in Party leadership as Majority Caucus Chair. He then served as Idaho's 37th Lt. Governor starting on January 6, 2009.

Brad is committed to making decisions through one lens: the lens of ensuring Idaho's children and grandchildren have the best opportunities to stay in Idaho and for the ones who have left to return.

Brad has advocated his whole life for limited government. He works to ensure the lightest possible hand of government in the lives of Idaho's citizens, and he seeks to build the public's confidence in State government.

Address: 700 W Jefferson Street, Suite W-223, PO Box 83720, Boise, ID 83720-0034 Phone: (208) 334-2100 Fax: (208) 854-3036

Website: gov.idaho.gov

Political Party: Republican Salary: \$138,302

Duties: The governor is vested with the supreme executive power in the state. He appoints department heads and members of boards and commissions. The governor issues executive orders which have the force and effect of law. The governor drafts and recommends a budget to the state legislature. On extraordinary occasions the governor can convene special sessions of the legislature. He must give final approval, by signing bills passed by the legislature. He has the power to veto bills but must list his objections. The legislature can override a veto by a two-thirds vote of each chamber. The governor is commander-in-chief of the military forces, except when they are called into actual service of the United States. He is President of the Board of Examiners and Chairman of the Board of Land Commissioners.

Lieutanant Governor Janice McGeachin

Janice McGeachin is the first female Lieutenant Governor to serve the State of Idaho.

Janice was born in Las Cruces, New Mexico. Janice has lived in Idaho Falls for over 40 years. Janice graduated from Skyline High School in 1981 and received her BSBA in Finance and Accounting from the University of Arizona in 1985.

Janice is a former State Representative and a successful business owner from Idaho Falls who, along with her husband Jim McGeachin, own and operate multiple businesses in the automotive industry, with stores in Idaho Falls and Boise. In 2012, she and her family renovated a historic building in downtown Idaho Falls and established the area's only Irish



restaurant. Janice and Jim have two children, Liza and James, who help manage their family businesses.

Janice was an elected State Representative from 2002-2012, and served on numerous committees including State Affairs, Revenue & Taxation, Judicial, Joint Finance and Appropriations (JFAC), and Health & Welfare where she served as the Chair.

Janice currently serves as the Chair on the Regional Government Efficiency Working Group created by Executive Order 2019-03, which aims to improve the state's customer service by identifying inefficiencies and making recommendations to the Governor. She also serves on the Career and Technical Education Board to further skills development and career training across Idaho. Janice serves on the Medal of Achievement Commission as a board member.

Janice's community service includes having served as the Chairman of the Board for the Idaho Innovation Center and as a Board Member for the Development Workshop and the Mountain River Valley American Red Cross. She is a member of the Idaho Falls Rotary Club, and was an active member of the Greater Idaho Falls Chamber of Commerce, and the United Way Disbursement Committee.

Address: 700 W Jefferson Street, Suite E-219, PO Box 83720, Boise, ID 83720-0057 Phone: (208) 334-2200 Fax: (208) 334-3259

Website: lgo.idaho.gov

Political Party: Republican Salary: \$48,406

Duties: Presides over the Senate, stands first in line of succession to the Governor, and is Acting Governor when the Governor is physically outside the state or otherwise unable to serve. Elected constitutional official, Article IV, Section 1. Title 67, Chapter 8, Idaho Code.



Secretary of State Lawerence Denney

Lawerence Denney was sworn in as Idaho's twentyseventh Secretary of State on January 5, 2015.

A life-long Idahoan, Lawerence's life experiences helped him develop a strong work ethic. Upon graduation from Midvale (Idaho) High School, Lawerence continued his education at the University of Idaho graduating with a Bachelor of Science degree in Agricultural Economics. Following graduation he served in the U.S. Army during the Vietnam War and received the Bronze Star.

After serving his country, Lawerence worked in the timber and mining industry as well as owned and worked the family farm with his wife, Donna. They raised four children (Toni, Jennifer, Stephanie, and Michael). In addition, they have eight grandchildren.

While their children were growing up, he enjoyed working with young people (coaching track and boys basketball) from the communities of Cambridge and Midvale. During the early 1980's, he drove the school bus to the ski lodge at Hitt Mountain and taught many young people to ski. Lawerence served as EMT and volunteer fireman for many years. He has been an active member of his church, serving on many of their boards.

In 1990 Lawerence began his tenure in the Idaho House of Representatives with his election as State Representative from District 13. Beginning in 1996, he represented District 9, until his election as Secretary of State. In 1998 he embarked on his leadership career serving as Assistant Majority Leader in 1998 (two terms), Majority Leader in 2002 (two terms), and three terms as Speaker starting in 2006. Following his tenure as Speaker, he served as a member of the House Resources and Conservation Committee serving as Chairman for one term (2012-2014).

Lawerence was named recipient of the Idaho Republican Party Outstanding Administrator for 2014, Idaho Republican Party Outstanding Republican Legislator for 2012, Cornerstone Institute's Cornerstone Statesman for 2006, Idaho Freedom Foundation's Friend of Freedom Innovation Award for 2013, Idaho Chooses Life's Friend for Life Award, and selected several times as a Friend of Agriculture by the Idaho Farm Bureau.

Address: 700 W Jefferson Street, Suite E-205, PO Box 83720, Boise, ID 83720-0080 Phone: (208) 334-2300 Fax: (208) 334-2282

Website: www.sos.idaho.gov

Political Party: Republican Salary: \$117,557

Duties: Member of Board of Land Commissioners, Board of Examiners, chairman of the Board of Canvassers; Chief Elections Officer; keeper of the Great Seal of the State. Prepares the Session Laws, file all bills of the Legislature, file proclamations, Executive Orders of the Governor, extraditions, tort claims, and miscellaneous legislative and executive documents. He compiles, publishes and administers the election laws and election calendar, certifies abstracts of votes from counties, and issues certificates of election. Administers the "Sunshine Law" for campaign financing and lobbyist activity disclosure. The Secretary of State's office files business registrations, UCC financing statements, trademarks, service marks and notary public appointments, administers the Health Care Directive Registry, Will Registry and the Address Confidentiality Program.

State Controller Brandon D. Woolf

Brandon Woolf, Idaho's 21st State Controller, was appointed Controller by Governor C.L. "Butch" Otter in October of 2012. He was elected to the position in November of 2014 and re-elected in 2018. Brandon started at the State Controller's Office in 1997 as an intern and quickly rose through the ranks prior to his appointment.

Brandon grew up and attended school in Preston, Idaho, merited the rank of Eagle Scout, graduated from Utah State University with a Bachelor of Arts in Political Science (Cum Laude) and a minor in Dutch, and earned a Master of Business Administration from Boise State University. In 1994 he married Janalee Balls, who also hails from Preston. They have three children and are members of the Church of Jesus Christ of Latter-day Saints.



Since becoming State Controller Brandon has spearheaded efforts to improve citizen access to government records, to modernize the state's fiscal systems, and to account for every penny of the taxpayers' money in accordance with the law. He also launched a comprehensive State of Idaho financial transparency website which provides citizens with near real-time data and historical reports about their state government.

As a national leader on issues impacting state government financial management, Brandon serves as the President-Elect on the National Association of State Comptrollers' (NASC) executive committee and is a member of the Government Finance Officers Association (GFOA). He also sits on several committees and represents the Comptrollers on the executive committee for the National Association of State Auditors, Comptrollers, and Treasurers' (NASACT).

Address: 700 W State Street, PO Box 83720, Boise, ID 83720-0011 Phone: (208) 334-3100 Fax: (208) 334-2671

Website: www.sco.idaho.gov and Transparent.Idaho.gov

Political Party: Republican Salary: \$117,557

Duties: The duties of the State Controller are enumerated in Article IV, Section 1 of the Constitution of the State of Idaho, and within Title 67, Chapter 10 *Idaho Code*. As the chief fiscal officer of state government, the Controller manages Idaho's fiscal affairs, which includes paying all obligations of the state, processing payroll for all state employees, publishing Idaho's Comprehensive Annual Financial Report (CAFR), as well as maintaining the centralized financial management reporting and accounting systems. He is the ex-officio Secretary of the Board of Examiners, a member of the Board of Land Commissioners, a member of the Idaho Deferred Compensation Board, and serves on the State Board of Canvassers. He also manages the state government's largest data center, serves as chairman of the Idaho Technology Authority (ITA), and sits as an advisor to the Commissioners of the Idaho Food Quality Assurance Institute and is Idaho's State Social Security Administrator.



State Treasurer Julie Ellsworth

Julie Ellsworth was elected Idaho's 24th State Treasurer in 2018 and took office in January, 2019.

As State Treasurer, Julie Ellsworth is responsible for the management of the IDLE Investment Pool (state agencies' funds), the Local Government Investment Pool, as well as the Diversified Bond Fund. Ellsworth also oversees the management of the Millennium Permanent Endowment Fund. As of July 2019, collectively these funds total over seven (7) billion dollars.

Ellsworth directs receipt of all state monies, the accounting and disbursement of public funds, and invests general account and pooled agency cash in various fixed income securities to produce significant

new non-tax revenue for the State of Idaho. She oversees issuance of instruments of state debt and pays all warrants issued by the State Controller's Office. Ellsworth leads the process for obtaining the state's bond rating by meeting with Wall Street rating firms.

Julie Ellsworth is a member of the State Board of Canvassers, custodian of Worker's Compensation security deposits made by insurance companies, and is an ex-officio advisor to the Idaho Housing and Finance Association. She is chairman of the IDeal Board, Chairman of the Idaho Bond Bank Authority, Chairman of the Idaho Credit Rating Enhancement Committee and the Treasurer's Investment Advisory Board.

Treasurer Ellsworth has a long history of public service. Prior to being elected State Treasurer, Julie served in the Idaho Legislature for 12 years. She was elected by her peers to a leadership position on the Legislative Council as well as the Majority House Caucus Chairman. Julie served on several House committees including State Affairs, Judiciary & Rules, Ways & Means, Transportation & Defense, Revenue & Taxation and Environment, Energy & Technology.

In addition to her legislative service, she has functioned as a Civil Mediator/Facilitator and Business Consultant. She was a Foundation Grant Evaluator/Judge as well as a teacher in Idaho's public schools. She holds an Education Bachelor of Science degree from BYU. Julie Ellsworth grew up in Idaho and graduated from Boise High School. She and her husband, Maurice, are the parents of three children and have two grandchildren.

Address: 700 W Jefferson Street, Suite E-102, PO Box 83720, Boise, ID 83720-0091 Phone: (208) 334-3200 Fax: (208) 332-2950

Website: sto.idaho.gov

Political Party: Republican Salary:\$117,556

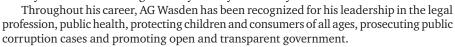
Duties: The State Treasurer operates as the central chief fiscal officer and banker of monies collected by Idaho. The Treasurer is responsible for managing more than seven (7) billion dollars. The Treasurer's Office also acts as the state's bank, receiving all monies. The Office invests idle state monies and funds for local government and state agencies. The Idaho State Treasurer's Office also administers the Idaho Millennium Fund, Idaho Unclaimed Property, Idaho Bond Bank, and the Idaho College Savings Program.

Attorney General Lawrence G. Wasden

Lawrence Wasden is Idaho's 32nd Attorney General. He was elected to his fifth term in November 2018, and is the longest serving attorney general in the state's history.

Mr. Wasden has dedicated most of his professional career to public service. He started working in the Attorney General's Office in 1989, when he was appointed as a Deputy Attorney General and assigned to the Idaho State Tax Commission. He was promoted to Deputy Chief of Staff, then to Chief of Staff. He was elected Attorney General in 2002.

Before serving in the Attorney General's Office, Mr. Wasden was a Deputy Prosecuting Attorney in Canyon County and the Prosecuting Attorney in Owyhee County.



Mr. Wasden is a past Chair of the Conference of Western Attorneys General and past President of the National Association of Attorneys General. In his role with the Conference of Western Attorneys General, AG Wasden has been active in the Alliance Partnership, a program devoted to strengthening Mexico's justice system.

AG Wasden served for more than a decade on the Board of Directors of the American Legacy Foundation, a nonprofit created in the wake of the national tobacco settlement. Recognizing Mr. Wasden's service, the Foundation donated \$350,000 to the University of Idaho College of Law to create a scholars program in his name. In 2007, Mr. Wasden received "The People First" Award from the Idaho Newspaper Foundation for his work to promote Idaho's Open Meeting Law and Public Records Law.

AG Wasden earned his J.D. from the University of Idaho and was admitted to the state bar in 1985. He earned his Bachelor of Arts in political science from Brigham Young University in 1982.

Lawrence and Tracey Wasden were married in 1980 and live in Nampa. They are proud parents of four children and 11 grandchildren.

Address: 700 W Jefferson Street, Suite C-210, PO Box 83720, Boise, ID 83720-0010 Phone: (208) 334-2400 Fax: (208) 854-8071

Website: www.ag.idaho.gov

Political Party: Republican Salary: \$134,000

Duties: The Attorney General is Idaho's chief legal officer and is responsible for advising and representing state officers and agencies in legal matters. He issues written opinions on important legal questions at the request of designated government officials. He represents the State of Idaho in all federal and state courts, including all criminal appellate work. In addition to his legal duties, he serves as a member of the State Board of Land Commissioners and the State Board of Examiners.





Superintendent of Public Instruction Sherri Ybarra

Superintendent Sherri Ybarra was elected in 2014 and re-elected in 2018, and has served as Idaho's 25th Superintendent of Public Instruction, overseeing K-12 education statewide, since 2015.

As Superintendent of Public Instruction, Sherri understands the importance of supporting schools and students to achieve and embedded this vision in her administration's goals:

All Idaho students persevere in life and are ready for college and careers.

All education stakeholders in Idaho are mutually responsible for accountability and student progress.

Idaho attracts and retains great teachers and leaders.

In leading the State Department of Education, Sherri oversees more than 307,000 students, 736 schools, 115 districts and 56 charter schools. She also serves as an exofficio voting member and executive secretary of the Idaho State Board of Education, as Chairman of the Board of Idaho Educational Services for the Deaf and the Blind and as a member of the State Board of Land Commissioners.

For more than two decades Sherri has dedicated her career to education, starting as a third grade teacher and advancing to serve as a federal programs director, vice-principal and principal in Idaho elementary and junior high schools. She was named "Outstanding Educator" twice.

Sherri earned a B.A. in Elementary Education from West Liberty State College in West Virginia, an M.A. in Educational Leadership and an Ed.S. with an emphasis in the superintendency from the University of Idaho. She's currently pursuing a doctorate in education.

Sherri and her husband have a son who graduated from Mountain Home High School and is attending the University of Idaho.

Address: 650 W State Street, Rm 200, PO Box 83720, Boise, ID 83720-0027 Phone: (208) 332-6800 Fax: (208) 334-2228

Internet: www.sde.idaho.gov

Political Party: Republican Salary: \$117,557

Duties: She serves as an ex-officio member of the State Board of Education and serves on the Board of Land Commissioners. She serves as chief executive officer of the State Department of Education and exercises general supervision of the Department. The State Superintendent provides technical and professional assistance and advice to all school districts in reference to all aspects of education including finances, buildings, equipment, administration, organization of school districts, curriculum and instruction, transportation of pupils and interpretation of school laws and state regulations.

State Executive Officers Party designations: (R) Republican; (D) Democrat; (S.R.) Silver Republican; (P) Populist

Governors Territorial Government (1863 – 1890)

Name	Appointed
Wallace, William H	03/10/1863
Lyon, Caleb	02/26/1864
Ballard, David M.	04/10/1866
Bard, Samuel	03/30/1870
Marston, Gilman	06/07/1870
Connor, Alexander H.	01/12/1871
Bowen, Thomas M.	04/19/1871
Bennett, Thomas W.	10/24/1871
Thompson, David P.	12/16/1875
Brayman, Mason	07/24/1876
Hoyt, John P.	08/07/1878
Neil, John B.	07/12/1880
Irwin, John N.	03/02/1883
Bunn, William M.	03/26/1884
Stevenson, Edward A.	09/29/1885
Shoup, George L.	04/01/1889

Shoup, George L. (R) $10/1890$ to $12/1890$ Elected 1890; resigned to become U.S. SenatorWilley, N.B. (R) $12/1890$ to $01/1893$ Succeeded to officeMcConnell, William J. (R) $01/1893$ to $01/04/1897$ Elected 1892; reelected 1894Steunenberg, Frank (P, D) $01/04/1897$ to $01/07/1901$ Elected 1896; reelected 1898Hunt, Frank W. (D) $01/07/1901$ to $01/05/1903$ Elected 1900Morrison, John T. (R) $01/05/1903$ to $01/02/1905$ Elected 1902Gooding, Frank R. (R) $01/03/1905$ to $01/04/1909$ Elected 1904; reelected 1906Brady, James H. (R) $01/04/1909$ to $01/02/1911$ Elected 1908Hawley, James H. (R) $01/06/1913$ to $01/04/1915$ Elected 1910Haines, John M. (R) $01/06/1913$ to $01/04/1915$ Elected 1912Alexander, Moses (D) $01/04/1915$ to $01/01/1923$ Elected 1914; reelected 1916Davis, D.W. (R) $01/06/1913$ to $01/03/1927$ Elected 1918; reelected 1920Moore, Charles C. (R) $01/03/1927$ to $01/03/1927$ Elected 1926; reelected 1928Baldridge, H.C. (R) $01/04/1937$ to $01/02/1939$ Elected 1930; reelected 1932, 1934Clark, Barzilla W. (D) $01/04/1937$ to $01/02/1939$ Elected 1930Clark, Chase A. (D) $01/04/1943$ to $01/01/1945$ Elected 1944; resigned 11/17/1945Gossett, Chas. C. (D) $01/01/1945$ to $11/17/1945$ Elected 1944; resigned 11/17/1945Williams, Arnold (D) $11/01/1951$ to $01/03/1955$ Elected 1944; resigned 11/17/1945Williams, Arnold (D) $11/01/1951$ to $01/03/1955$ Elected	Name/Party	Term of Office	Remarks
$\begin{array}{llllllllllllllllllllllllllllllllllll$	Shoup, George L. (R)	10/1890 to 12/1890	, 0
Steunenberg, Frank (P, D) $01/04/1897$ to $01/07/1901$ Elected 1896; reelected 1898Hunt, Frank W. (D) $01/07/1901$ to $01/05/1903$ Elected 1900Morrison, John T. (R) $01/05/1903$ to $01/02/1905$ Elected 1902Gooding, Frank R. (R) $01/03/1905$ to $01/04/1909$ Elected 1904; reelected 1906Brady, James H. (R) $01/04/1909$ to $01/02/1911$ Elected 1908Hawley, James H. (R) $01/06/1913$ to $01/04/1915$ Elected 1910Haines, John M. (R) $01/06/1913$ to $01/04/1915$ Elected 1912Alexander, Moses (D) $01/04/1915$ to $01/06/1919$ Elected 1914; reelected 1916Davis, D.W. (R) $01/06/1919$ to $01/03/1927$ Elected 1918; reelected 1920Moore, Charles C. (R) $01/03/1927$ to $01/03/1927$ Elected 1922; reelected 1924Baldridge, H.C. (R) $01/05/1931$ to $01/04/1937$ Elected 1936; reelected 1930; reelected 1932, 1934Clark, Barzilla W. (D) $01/04/1937$ to $01/02/1939$ Elected 1936Bottolfsen, C.A. (R) $01/04/1943$ to $01/01/1945$ Elected 1944Gossett, Chas. C. (D) $01/01/1945$ to $11/07/1945$ Elected 1944; resigned $11/17/1945$ Williams, Arnold (D) $11/17/1945$ to $01/06/1947$ Succeeded to officeRobins, Dr. C.A. (R) $01/06/1947$ to $01/03/1955$ Elected 1950; reelected 1954; reelected 1954; reelected 1958, 1962	Willey, N.B. (R)	12/1890 to 01/1893	Succeeded to office
Hunt, Frank W. (D) $01/07/1901$ to $01/05/1903$ Elected 1900Morrison, John T. (R) $01/05/1903$ to $01/02/1905$ Elected 1902Gooding, Frank R. (R) $01/03/1905$ to $01/04/1909$ Elected 1904; reelected 1906Brady, James H. (R) $01/04/1909$ to $01/02/1911$ Elected 1908Hawley, James H. (R) $01/02/1911$ to $01/06/1913$ Elected 1910Haines, John M. (R) $01/06/1913$ to $01/04/1915$ Elected 1912Alexander, Moses (D) $01/06/1919$ to $01/01/1923$ Elected 1914; reelected 1916Davis, D.W. (R) $01/06/1919$ to $01/01/1923$ Elected 1918; reelected 1920Moore, Charles C. (R) $01/03/1927$ to $01/03/1927$ Elected 1922; reelected 1924Baldridge, H.C. (R) $01/05/1931$ to $01/04/1937$ Elected 1926; reelected 1928Ross, C. Ben (D) $01/04/1937$ to $01/02/1939$ Elected 1930; reelected 1932, 1934Clark, Barzilla W. (D) $01/04/1937$ to $01/02/1939$ Elected 1936Bottolfsen, C.A. (R) $01/04/1943$ to $01/01/1945$ Elected 1942Gossett, Chas. C. (D) $01/01/1945$ to $11/07/1945$ Elected 1942Gossett, Chas. C. (D) $01/06/1947$ to $01/06/1947$ Succeeded to officeRobins, Dr. C.A. (R) $01/06/1947$ to $01/06/1947$ Succeeded to officeRobins, Dr. C.A. (R) $01/06/1947$ to $01/03/1955$ Elected 1950Smylie, Robert E. (R) $01/03/1955$ to $01/02/1967$ Elected 1954; reelected 1958, 1962	McConnell, William J. (R)	01/1893 to 01/04/1897	Elected 1892; reelected 1894
Morrison, John T. (R) $01/05/1903$ to $01/02/1905$ Elected 1902Gooding, Frank R. (R) $01/03/1905$ to $01/04/1909$ Elected 1904; reelected 1906Brady, James H. (R) $01/04/1909$ to $01/02/1911$ Elected 1908Hawley, James H. (R) $01/02/1911$ to $01/06/1913$ Elected 1910Haines, John M. (R) $01/06/1913$ to $01/04/1915$ Elected 1912Alexander, Moses (D) $01/04/1915$ to $01/06/1919$ Elected 1914; reelected 1916Davis, D.W. (R) $01/06/1919$ to $01/01/1923$ Elected 1918; reelected 1920Moore, Charles C. (R) $01/03/1927$ to $01/03/1927$ Elected 1926; reelected 1924Baldridge, H.C. (R) $01/05/1931$ to $01/04/1937$ Elected 1930; reelected 1932, 1934Clark, Barzilla W. (D) $01/04/1937$ to $01/02/1939$ Elected 1936Bottolfsen, C.A. (R) $01/04/1943$ to $01/01/1945$ Elected 1942Gossett, Chase A. (D) $01/04/1943$ to $01/01/1945$ Elected 1942Gossett, Chas. C. (D) $01/01/1945$ to $11/17/1945$ Elected 1944; resigned $11/17/1945$ Williams, Arnold (D) $11/17/1945$ to $01/06/1947$ Succeeded to officeRobins, Dr. C.A. (R) $01/06/1947$ to $01/03/1955$ Elected 1950Smylie, Robert E. (R) $01/03/1955$ to $01/02/1967$ Elected 1954; reelected 1958, 1962	Steunenberg, Frank (P, D)	01/04/1897 to 01/07/1901	Elected 1896; reelected 1898
Gooding, Frank R. (R) $01/03/1905$ to $01/04/1909$ Elected 1904; reelected 1906Brady, James H. (R) $01/04/1909$ to $01/02/1911$ Elected 1908Hawley, James H. (R) $01/02/1911$ to $01/06/1913$ Elected 1910Haines, John M. (R) $01/06/1913$ to $01/04/1915$ Elected 1912Alexander, Moses (D) $01/04/1915$ to $01/06/1919$ Elected 1914; reelected 1916Davis, D.W. (R) $01/06/1919$ to $01/01/1923$ Elected 1918; reelected 1920Moore, Charles C. (R) $01/01/1923$ to $01/03/1927$ Elected 1922; reelected 1924Baldridge, H.C. (R) $01/05/1931$ to $01/04/1937$ Elected 1926; reelected 1928Ross, C. Ben (D) $01/05/1931$ to $01/04/1937$ Elected 1930; reelected 1932, 1934Clark, Barzilla W. (D) $01/04/1937$ to $01/02/1939$ Elected 1936Bottolfsen, C.A. (R) $01/06/1941$ to $01/04/1943$ Elected 1940Bottolfsen, C.A. (R) $01/01/1945$ to $11/01/1945$ Elected 1942Gossett, Chas. C. (D) $01/01/1945$ to $11/07/1945$ Elected 1944; resigned $11/17/1945$ Williams, Arnold (D) $11/17/1945$ to $01/06/1947$ Succeeded to officeRobins, Dr. C.A. (R) $01/06/1947$ to $01/03/1955$ Elected 1950Smylie, Robert E. (R) $01/03/1955$ to $01/02/1967$ Elected 1954; reelected 1958, 1962	Hunt, Frank W. (D)	01/07/1901 to 01/05/1903	Elected 1900
Brady, James H. (R) $01/04/1909$ to $01/02/1911$ Elected 1908Hawley, James H. (R) $01/02/1911$ to $01/06/1913$ Elected 1910Haines, John M. (R) $01/06/1913$ to $01/04/1915$ Elected 1912Alexander, Moses (D) $01/04/1915$ to $01/06/1919$ Elected 1914; reelected 1916Davis, D.W. (R) $01/06/1919$ to $01/01/1923$ Elected 1918; reelected 1920Moore, Charles C. (R) $01/01/1923$ to $01/03/1927$ Elected 1922; reelected 1924Baldridge, H.C. (R) $01/03/1927$ to $01/05/1931$ Elected 1926; reelected 1928Ross, C. Ben (D) $01/05/1931$ to $01/04/1937$ Elected 1930; reelected 1932, 1934Clark, Barzilla W. (D) $01/04/1937$ to $01/02/1939$ Elected 1936Bottolfsen, C.A. (R) $01/06/1941$ to $01/04/1943$ Elected 1940Bottolfsen, C.A. (R) $01/04/1943$ to $01/01/1945$ Elected 1942Gossett, Chas. C. (D) $01/01/1945$ to $11/07/1945$ Elected 1944; resigned $11/17/1945$ Williams, Arnold (D) $11/17/1945$ to $01/06/1947$ Succeeded to officeRobins, Dr. C.A. (R) $01/06/1947$ to $01/01/1951$ Elected 1946Jordan, Len B. (R) $01/03/1955$ to $01/02/1967$ Elected 1958, 1962	Morrison, John T. (R)	01/05/1903 to 01/02/1905	Elected 1902
Hawley, James H. (R) $01/02/1911$ to $01/06/1913$ Elected 1910Haines, John M. (R) $01/06/1913$ to $01/04/1915$ Elected 1912Alexander, Moses (D) $01/04/1915$ to $01/06/1919$ Elected 1914; reelected 1916Davis, D.W. (R) $01/06/1919$ to $01/01/1923$ Elected 1918; reelected 1920Moore, Charles C. (R) $01/01/1923$ to $01/03/1927$ Elected 1922; reelected 1924Baldridge, H.C. (R) $01/03/1927$ to $01/05/1931$ Elected 1926; reelected 1928Ross, C. Ben (D) $01/05/1931$ to $01/04/1937$ Elected 1930; reelected 1932, 1934Clark, Barzilla W. (D) $01/04/1937$ to $01/02/1939$ Elected 1936Bottolfsen, C.A. (R) $01/01/1939$ to $01/06/1941$ Elected 1938Clark, Chase A. (D) $01/06/1941$ to $01/04/1943$ Elected 1944Gossett, Chas. C. (D) $01/01/1945$ to $11/17/1945$ Elected 1944; resigned $11/17/1945$ Williams, Arnold (D) $11/17/1945$ to $01/06/1947$ Succeeded to officeRobins, Dr. C.A. (R) $01/01/1951$ to $01/03/1955$ Elected 1950Smylie, Robert E. (R) $01/03/1955$ to $01/02/1967$ Elected 1954; reelected 1958, 1962	Gooding, Frank R. (R)	01/03/1905 to 01/04/1909	Elected 1904; reelected 1906
Haines, John M. (R) $01/06/1913$ to $01/04/1915$ Elected 1912Alexander, Moses (D) $01/04/1915$ to $01/06/1919$ Elected 1914; reelected 1916Davis, D.W. (R) $01/06/1919$ to $01/01/1923$ Elected 1918; reelected 1920Moore, Charles C. (R) $01/01/1923$ to $01/03/1927$ Elected 1922; reelected 1924Baldridge, H.C. (R) $01/03/1927$ to $01/05/1931$ Elected 1926; reelected 1928Ross, C. Ben (D) $01/05/1931$ to $01/04/1937$ Elected 1930; reelected 1932, 1934Clark, Barzilla W. (D) $01/04/1937$ to $01/02/1939$ Elected 1936Bottolfsen, C.A. (R) $01/01/1939$ to $01/06/1941$ Elected 1938Clark, Chase A. (D) $01/06/1941$ to $01/04/1943$ Elected 1940Bottolfsen, C.A. (R) $01/01/1945$ to $11/17/1945$ Elected 1942Gossett, Chas. C. (D) $01/01/1945$ to $01/06/1947$ Succeeded to officeWilliams, Arnold (D) $11/17/1945$ to $01/06/1947$ Succeeded to officeRobins, Dr. C.A. (R) $01/01/1951$ to $01/03/1955$ Elected 1950Smylie, Robert E. (R) $01/03/1955$ to $01/02/1967$ Elected 1954; reelected 1958, 1962	Brady, James H. (R)	01/04/1909 to 01/02/1911	Elected 1908
Alexander, Moses (D) $01/04/1915$ to $01/06/1919$ Elected 1914; reelected 1916Davis, D.W. (R) $01/06/1919$ to $01/01/1923$ Elected 1918; reelected 1920Moore, Charles C. (R) $01/01/1923$ to $01/03/1927$ Elected 1922; reelected 1924Baldridge, H.C. (R) $01/03/1927$ to $01/05/1931$ Elected 1926; reelected 1928Ross, C. Ben (D) $01/05/1931$ to $01/04/1937$ Elected 1930; reelected 1932, 1934Clark, Barzilla W. (D) $01/04/1937$ to $01/02/1939$ Elected 1936Bottolfsen, C.A. (R) $01/01/1939$ to $01/06/1941$ Elected 1938Clark, Chase A. (D) $01/06/1941$ to $01/04/1943$ Elected 1940Bottolfsen, C.A. (R) $01/01/1945$ to $11/17/1945$ Elected 1942Gossett, Chas. C. (D) $01/01/1945$ to $11/17/1945$ Elected 1944; resigned $11/17/1945$ Williams, Arnold (D) $11/17/1945$ to $01/06/1947$ Succeeded to officeRobins, Dr. C.A. (R) $01/01/1951$ to $01/03/1955$ Elected 1950Smylie, Robert E. (R) $01/03/1955$ to $01/02/1967$ Elected 1954; reelected 1958, 1962	Hawley, James H. (R)	01/02/1911 to 01/06/1913	Elected 1910
Davis, D.W. (R) $01/06/1919$ to $01/01/1923$ Elected 1918; reelected 1920Moore, Charles C. (R) $01/01/1923$ to $01/03/1927$ Elected 1922; reelected 1924Baldridge, H.C. (R) $01/03/1927$ to $01/05/1931$ Elected 1926; reelected 1928Ross, C. Ben (D) $01/05/1931$ to $01/04/1937$ Elected 1930; reelected 1932, 1934Clark, Barzilla W. (D) $01/04/1937$ to $01/02/1939$ Elected 1936Bottolfsen, C.A. (R) $01/01/1939$ to $01/06/1941$ Elected 1938Clark, Chase A. (D) $01/06/1941$ to $01/04/1943$ Elected 1940Bottolfsen, C.A. (R) $01/01/1945$ to $11/17/1945$ Elected 1942Gossett, Chas. C. (D) $01/01/1945$ to $11/17/1945$ Elected 1944; resigned $11/17/1945$ Williams, Arnold (D) $11/17/1945$ to $01/06/1947$ Succeeded to officeRobins, Dr. C.A. (R) $01/01/1951$ to $01/03/1955$ Elected 1950Smylie, Robert E. (R) $01/03/1955$ to $01/02/1967$ Elected 1954; reelected 1958, 1962	Haines, John M. (R)	01/06/1913 to 01/04/1915	Elected 1912
Moore, Charles C. (R) $01/01/1923$ to $01/03/1927$ Elected 1922; reelected 1924Baldridge, H.C. (R) $01/03/1927$ to $01/05/1931$ Elected 1926; reelected 1928Ross, C. Ben (D) $01/05/1931$ to $01/04/1937$ Elected 1930; reelected 1932, 1934Clark, Barzilla W. (D) $01/04/1937$ to $01/02/1939$ Elected 1936Bottolfsen, C.A. (R) $01/01/1939$ to $01/06/1941$ Elected 1938Clark, Chase A. (D) $01/06/1941$ to $01/04/1943$ Elected 1940Bottolfsen, C.A. (R) $01/01/1945$ to $11/01/1945$ Elected 1942Gossett, Chas. C. (D) $01/01/1945$ to $11/17/1945$ Elected 1944; resigned $11/17/1945$ Williams, Arnold (D) $11/17/1945$ to $01/06/1947$ Succeeded to officeRobins, Dr. C.A. (R) $01/01/1951$ to $01/03/1955$ Elected 1950Smylie, Robert E. (R) $01/03/1955$ to $01/02/1967$ Elected 1954; reelected 1958, 1962	Alexander, Moses (D)	01/04/1915 to 01/06/1919	Elected 1914; reelected 1916
Baldridge, H.C. (R) 01/03/1927 to 01/05/1931 Elected 1926; reelected 1928 Ross, C. Ben (D) 01/05/1931 to 01/04/1937 Elected 1930; reelected 1932, 1934 Clark, Barzilla W. (D) 01/04/1937 to 01/02/1939 Elected 1936 Bottolfsen, C.A. (R) 01/06/1941 to 01/04/1943 Elected 1938 Clark, Chase A. (D) 01/06/1941 to 01/04/1943 Elected 1940 Bottolfsen, C.A. (R) 01/01/1943 to 01/01/1945 Elected 1942 Gossett, Chas. C. (D) 01/01/1945 to 11/17/1945 Elected 1944; resigned 11/17/1945 Williams, Arnold (D) 11/17/1945 to 01/06/1947 Succeeded to office Robins, Dr. C.A. (R) 01/01/1951 to 01/03/1955 Elected 1950 Smylie, Robert E. (R) 01/03/1955 to 01/02/1967 Elected 1954; reelected 1958, 1962	Davis, D.W. (R)	01/06/1919 to 01/01/1923	Elected 1918; reelected 1920
Ross, C. Ben (D) 01/05/1931 to 01/04/1937 Elected 1930; reelected 1932, 1934 Clark, Barzilla W. (D) 01/04/1937 to 01/02/1939 Elected 1936 Bottolfsen, C.A. (R) 01/01/1939 to 01/06/1941 Elected 1938 Clark, Chase A. (D) 01/06/1941 to 01/04/1943 Elected 1940 Bottolfsen, C.A. (R) 010/4/1943 to 01/01/1945 Elected 1942 Gossett, Chas. C. (D) 01/01/1945 to 11/17/1945 Elected 1944; resigned 11/17/1945 Williams, Arnold (D) 11/17/1945 to 01/06/1947 Succeeded to office Robins, Dr. C.A. (R) 01/01/1951 to 01/03/1955 Elected 1950 Smylie, Robert E. (R) 01/03/1955 to 01/02/1967 Elected 1954; reelected 1958, 1962	Moore, Charles C. (R)	01/01/1923 to 01/03/1927	Elected 1922; reelected 1924
Ross, C. Ben (D) 01/05/1931 to 01/04/1937 reelected 1932, 1934 Clark, Barzilla W. (D) 01/04/1937 to 01/02/1939 Elected 1936 Bottolfsen, C.A. (R) 01/01/1939 to 01/06/1941 Elected 1938 Clark, Chase A. (D) 01/06/1941 to 01/04/1943 Elected 1940 Bottolfsen, C.A. (R) 010/4/1943 to 01/01/1945 Elected 1942 Gossett, Chas. C. (D) 01/01/1945 to 11/17/1945 Elected 1944; resigned 11/17/1945 Williams, Arnold (D) 11/17/1945 to 01/06/1947 Succeeded to office Robins, Dr. C.A. (R) 01/01/1951 to 01/03/1955 Elected 1950 Jordan, Len B. (R) 01/03/1955 to 01/02/1967 Elected 1954; reelected 1958, 1962	Baldridge, H.C. (R)	01/03/1927 to 01/05/1931	Elected 1926; reelected 1928
Bottolfsen, C.A. (R) 01/01/1939 to 01/06/1941 Elected 1938 Clark, Chase A. (D) 01/06/1941 to 01/04/1943 Elected 1940 Bottolfsen, C.A. (R) 010/4/1943 to 01/01/1945 Elected 1942 Gossett, Chas. C. (D) 01/01/1945 to 11/17/1945 Elected 1944; resigned 11/17/1945 Williams, Arnold (D) 11/17/1945 to 01/06/1947 Succeeded to office Robins, Dr. C.A. (R) 01/01/1951 to 01/01/1951 Elected 1946 Jordan, Len B. (R) 01/01/1955 to 01/02/1967 Elected 1954; reelected 1954; Smylie, Robert E. (R) 01/03/1955 to 01/02/1967 Elected 1954;	Ross, C. Ben (D)	01/05/1931 to 01/04/1937	,
Bottolfsen, C.A. (R) 01/01/1939 to 01/06/1941 Elected 1938 Clark, Chase A. (D) 01/06/1941 to 01/04/1943 Elected 1940 Bottolfsen, C.A. (R) 010/4/1943 to 01/01/1945 Elected 1942 Gossett, Chas. C. (D) 01/01/1945 to 11/17/1945 Elected 1944; resigned 11/17/1945 Williams, Arnold (D) 11/17/1945 to 01/06/1947 Succeeded to office Robins, Dr. C.A. (R) 01/01/1951 to 01/01/1951 Elected 1946 Jordan, Len B. (R) 01/01/1955 to 01/02/1967 Elected 1954; reelected 1954; Smylie, Robert E. (R) 01/03/1955 to 01/02/1967 Elected 1954;	Clark, Barzilla W. (D)	01/04/1937 to 01/02/1939	Elected 1936
Bottolfsen, C.A. (R) 010/4/1943 to 01/01/1945 Elected 1942 Gossett, Chas. C. (D) 01/01/1945 to 11/17/1945 Elected 1944; resigned 11/17/1945 Williams, Arnold (D) 11/17/1945 to 01/06/1947 Succeeded to office Robins, Dr. C.A. (R) 01/01/1951 to 01/01/1951 Elected 1946 Jordan, Len B. (R) 01/01/1951 to 01/03/1955 Elected 1950 Smylie, Robert E. (R) 01/03/1955 to 01/02/1967 Elected 1954; reelected 1958, 1962		01/01/1939 to 01/06/1941	Elected 1938
Gossett, Chas. C. (D) 01/01/1945 to 11/17/1945 Elected 1944; resigned 11/17/1945 Williams, Arnold (D) 11/17/1945 to 01/06/1947 Succeeded to office Robins, Dr. C.A. (R) 01/06/1947 to 01/01/1951 Elected 1946 Jordan, Len B. (R) 01/01/1951 to 01/03/1955 Elected 1950 Smylie, Robert E. (R) 01/03/1955 to 01/02/1967 Elected 1954; reelected 1958, 1962	Clark, Chase A. (D)	01/06/1941 to 01/04/1943	Elected 1940
Gossett, Chas. C. (D) 01/01/1945 to 11/17/1945 resigned 11/17/1945 Williams, Arnold (D) 11/17/1945 to 01/06/1947 Succeeded to office Robins, Dr. C.A. (R) 01/06/1947 to 01/01/1951 Elected 1946 Jordan, Len B. (R) 01/01/1951 to 01/03/1955 Elected 1950 Smylie, Robert E. (R) 01/03/1955 to 01/02/1967 Elected 1954; reelected 1958, 1962	Bottolfsen, C.A. (R)	010/4/1943 to 01/01/1945	Elected 1942
Robins, Dr. C.A. (R) 01/06/1947 to 01/01/1951 Elected 1946 Jordan, Len B. (R) 01/01/1951 to 01/03/1955 Elected 1950 Smylie, Robert E. (R) 01/03/1955 to 01/02/1967 Elected 1954; reelected 1958, 1962	Gossett, Chas. C. (D)	01/01/1945 to 11/17/1945	
Jordan, Len B. (R) 01/01/1951 to 01/03/1955 Elected 1950 Smylie, Robert E. (R) 01/03/1955 to 01/02/1967 Elected 1954; reelected 1958, 1962	Williams, Arnold (D)	11/17/1945 to 01/06/1947	Succeeded to office
Smylie, Robert E. (R) 01/03/1955 to 01/02/1967 Elected 1954; reelected 1958, 1962	Robins, Dr. C.A. (R)	01/06/1947 to 01/01/1951	Elected 1946
Smylle, Robert E. (R) 01/03/1955 to 01/02/1967 reelected 1958, 1962	Jordan, Len B. (R)	01/01/1951 to 01/03/1955	Elected 1950
	Smylie, Robert E. (R)	01/03/1955 to 01/02/1967	,
Samuelson, Don (R) 01/02/1967 to 01/04/1971 Elected 1966	Samuelson, Don (R)	01/02/1967 to 01/04/1971	Elected 1966

Governorb (continued)		
Name/Party	Term of Office	Remarks
Andrus, Cecil D. (D)	01/04/1971 to 01/24/1977	Elected 1970; reelected 1974; resigned 01/24/1977
Evans, John V. (D)	01/24/1977 to 01/05/1987	Succeeded to office; Elected 1978; reelected 1982
Andrus, Cecil D. (D)	01/05/1987 to 01/02/1995	Elected 1986; reelected 1990
Batt, Phil (R)	01/02/1995 to 01/04/1999	Elected 1994
Kempthorne, Dirk (R)	01/04/1999 to 05/26/2006	Elected 1998; reelected 2002
Risch, James (R)	05/26/2006 to 01/01/2007	Succeeded to office
C.L. "Butch" Otter (R)	01/01/2007 to 01/06/2019	Elected 2006; reelected 2010, 2014
Little, Brad (R)	01/07/2019 to present	Elected 2018

Governors (continued)

Lieutenant Governors State Government (1890 through present)

Name/Party	Term of Office	Remarks
Willey, N.B. (R)	12/1890	Appointed to succeed
Willey, N.B. (K)	12/1090	Governor Shoup
Gray, John S. (R)	12/1890 to 01/02/1893	Pres. Pro-Tempore
Gray, 50111 5. (10)	12/10/01/02/10/5	became Lt. Governor
Willis, F.B. (R)	01/02/1893 to 01/07/1895	Elected 1892
Mills, F.J. (R)	01/07/1895 to 01/04/1897	Elected 1894
Moore, George F. (P, D)	01/04/1897 to 01/02/1899	Elected 1896
Hutchinson, J.H. (S.R., D)	01/02/1899 to 01/07/1901	Elected 1898
Terrell, Thomas F. (D)	01/07/1901 to 01/05/1903	Elected 1900
Stevens, James M. (R)	01/05/1903 to 01/02/1905	Elected 1902
Steeves, Burpee L. (R)	01/02/1905 to 01/07/1907	Elected 1904
Burrell, Ezra A. (R)	01/07/1907 to 01/04/1909	Elected 1906
Sweetser, Lewis H. (R)	01/04/1909 to 01/06/1913	Elected 1908; reelected 1910
Taylor, Herman H. (R)	01/06/1913 to 01/01/1917	Elected 1912; reelected 1914
Parker, Ernest L. (D)	01/01/1917 to 01/06/1919	Elected 1916
Moore, C.C. (R)	01/06/1919 to 01/01/1923	Elected 1918; reelected 1920
Baldridge, H.C. (R)	01/01/1923 to 01/03/1927	Elected 1922; reelected 1924
Hailey, O.E. (R)	01/03/1927 to 01/07/1929	Elected 1926
Kinne, W.B. (R)	01/07/1929 to 09/30/1929	Elected 1928; died in office
Hailey, O.E. (R)	01/03/1927 to 01/07/1929	Appointed to fill vacancy
Mix, G.P. (D)	01/05/1931 to 01/02/1933	Elected 1930
Hill, George E. (D)	01/02/1933 to 01/07/1935	Elected 1932
Mix, G.P. (D)	01/07/1935 to 01/03/1937	Elected 1934
Gossett, Charles C. (D)	01/03/1937 to 01/02/1939	Elected 1936
Whitehead, Donald S. (R)	01/02/1939 to 01/06/1941	Elected 1938
Gossett, Charles C. (D)	01/06/1941 to 01/04/1943	Elected 1940
Nelson, Edwin (R)	01/04/1943 to 01/01/1945	Elected 1942
		Elected 1944, succeeded to
Williams, Arnold (D)	01/01/1945 to 11/17/1945	governor upon resignation of Charles C. Gossett
McCabe, A.R. (D)	03/20/1946 to 01/06/1947	Appointed to fill vacancy
Whitehead, Donald S. (R)	01/06/1947 to 01/01/1951	Elected 1946
Deal, Edson H. (R)	01/01/1951 to 01/03/1955	Elected 1950
Larsen, J. Berkeley (R)	01/03/1955 to 01/05/1959	Elected 1954
Drevlow, W.E. (D)	01/5/1959 to 01/2/1967	Elected 1958; reelected 1962
Murphy, Jack M. (R)	01/2/1967 to 01/06/1975	Elected 1966; reelected 1970

Lieutenant Governors	(continued)
----------------------	-------------

Name/Party	Term of Office	Remarks
Evans, John V. (D)	01/6/1975 to 01/24/1977	Elected 1974, succeeded to governor upon resignation of Cecil D. Andrus
Murphy, William J. (D)	01/28/1977 to 01/01/1979	Appointed to fill vacancy
Batt, Philip E. (R)	01/01/1979 to 01/03/1983	Elected 1978
Leroy, David H. (R)	01/03/1983 to 01/05/1987	Elected 1982
Otter, C.L. "Butch" (R)	01/05/1987 to 01/03/2001	Elected 1986; reelected 1990, 1994, 1998; resigned 01/03/2001
Riggs, Jack (R)	01/30/2001 to 01/6/2003	Appointed to fill vacancy
Risch, James (R)	01/06/2003 to 05/26/2006	Elected 2002, succeeded to governor upon resignation of Dirk Kempthorne
Ricks, Mark (R)	06/15/2007 to 01/01/2007	Appointed to fill vacancy
Risch, James (R)	01/01/2007 to 01/02/2009	Elected 2006
Little, Brad (R)	01/06/2009 to present	Appointed to fill vacancy; Elected 2010; reelected 2014
McGeachin, Janice (R)	01/07/2019 to present	Elected 2018

Secretaries of State Territorial Government (1863 – 1890)

Name	Appointed
Daniels, William B.	03/10/1863
Smith, C. DeWitt	07/04/1864
Gilson, Horace G.	09/04/1865
Howlett, S.R.	07/26/1866
Curtis, Edward J.	05/04/1869, reappointed 02/05/1874
Sidebotham, Robert A.	04/29/1878
Singiser, Theodore F.	12/22/1880
Curtis, Edward L.	03/03/1883
Pride, David P.B.	07/02/1884
Curtis, Edward J.	02/12/1885, reappointed 02/12/1889

Name/Party	Term of Office	Remarks
Pinkham, A.J. (R)	01/05/1891 to 01/02/1893	Elected 1890
Curtis, J.F. (R)	01/02/1893 to 01/07/1895	Elected 1892
Garrett, I.W. (R)	01/07/1895 to 01/04/1897	Elected 1894
Lewis, George (P-D)	01/04/1897 to 01/02/1899	Elected 1896
Patrie, M.A. (R)	01/02/1899 to 01/07/1901	Elected 1898
Bassett, Charles (S.RD)	01/07/1901 to 01/05/1903	Elected 1900
Gibson, Will H. (R)	01/05/1903 to 01/07/1907	Elected 1902; reelected 1904
Lansdon, Robert (R)	01/07/1907 to 01/02/1911	Elected 1906; reelected 1908
Gifford, Wilford L. (R)	01/02/1911 to 01/04/1915	Elected 1910; reelected 1912
Barker, George R. (R)	01/04/1915 to 01/01/1917	Elected 1914
Dougherty, William T. (D)	01/01/1917 to 01/06/1919	Elected 1916
Jones, Robert O. (R)	01/06/1919 to 01/01/1923	Elected 1918; reelected 1920
Jeter, F.A. (R)	01/01/1923 to 01/03/1927	Elected 1922; reelected 1924
Lukens, Fred E. (R)	01/03/1927 to 01/02/1933	Elected 1926; reelected 1928, 1930

Secretaries of State (continued)

Name/Party	Term of Office	Remarks
Girard, Franklin (D)	01/02/1933 to 01/03/1937	Elected 1932; reelected 1934
Masters, Ira H. (D)	01/03/1937 to 01/02/1939	Elected 1936
Curtis, George H. (D)	01/02/1939 to 01/01/1945	Elected 1938; reelected 1940, 1942
Masters, Ira H. (D)	01/01/1945 to 01/06/1947	Elected 1944
Price, J.D. (Cy) (R)	01/06/1947 to 01/01/1951	Elected 1946
Masters, Ira H. (D)	01/01/1951 to 02/19/1956	Elected 1950; reelected 1954; died in office
Young, James H. (R)	02/27/1956 to 01/05/1959	Appointed to fill vacancy
Williams, Arnold (D)	01/05/1959 to 03/29/1966	Elected 1958; reelected 1962; resigned 03/29/1966
Clapp, Louis E. (D)	03/29/1966 to 01/02/1967	Appointed to fill vacancy
Deal, Edson H. (R)	01/02/1967 to 04/22/1967	Elected 1966; died in office
Cenarrusa, Pete T. (R)	05/01/1967 to 01/06/2003	Appointed to fill vacancy; Elected 1970; reelected 1974, 1978, 1982, 1986, 1990, 1994, 1998
Ysursa, Ben (R)	01/06/2003 to 01/05/2015	Elected 2002; reelected 2006, 2010
Denney, Lawerence (R)	01/05/2015 to present	Elected 2014, 2018

Auditors and Controllers Territorial Government (1863 – 1890)

Name	Appointed
Bacon, John M.	07/23/1863
Lamkin, Benjamin F.	09/23/1863, reappointed 02/06/1864, 12/23/1864
Lane, Horace B.	01/27/1867
Bishop, William R.	05/14/1867
Cram, Daniel	01/01/1868, reappointed 01/16/1869, 01/16/1871, 01/06/1873
Perrault, Joseph	01/15/1875, reappointed 01/15/1877
Onderdonk, James L.	02/14/1881, reappointed 02/14/1883
Moody, Silas W.	02/07/1885
Wickersham, J.H.	02/11/1887, reappointed 02/08/1889

Name/Party	Term of Office	Remarks
Moody, Silas W. (R)	01/05/1891 to 01/02/1893	Elected 1890
Ramsey, Frank C. (R)	01/02/1893 to 01/07/1897	Elected 1892; reelected 1894
Anderson, J.H. (P-D)	01/07/1897 to 01/02/1899	Elected 1896
Sinclair, Bartlett (R)	01/02/1899 to 01/07/1901	Elected 1898
Jones, E.W. (P-D-S.R.)	01/07/1901 to 01/05/1903	Elected 1900
Turner, Theo (R)	01/05/1903 to 01/02/1905	Elected 1902
Bragaw, Robert S. (R)	01/02/1905 to 01/04/1909	Elected 1904; reelected 1906
Taylor, S.D. (R)	01/04/1909 to 01/06/1913	Elected 1908; reelected 1910
Huston, Fred L. (R)	01/06/1913 to 01/01/1917	Elected 1912; reelected 1914
Van Deusen, Clarence (D)	01/01/1917 to 01/06/1919	Elected 1916
Gallett, Edward G. (R)	01/06/1919 to 01/02/1933	Elected 1918; reelected 1920, 1922, 1924, 1926, 1928, 1930

Name/Party	Term of Office	Remarks
Parsons, Harry C. (D)	01/02/1933 to 01/02/1939	Elected 1932; reelected 1934, 1936
Wright, Calvin E. (D)	01/02/1939 to 01/01/1945	Elected 1938; reelected 1940, 1942
Hansen, Ernest G. (D)	01/01/1945 to 01/06/1947	Elected 1944
Nielson, N.P. (R)	01/06/1947 to 04/30/1957	Elected 1946; reelected 1950, 1954; died in office
Swensen, Rulon (R)	06/18/1957 to 01/05/1959	Appointed to fill vacancy
Williams, Joe R. (D)	01/05/1959 to 02/28/1989	Elected 1958; reelected 1962, 1966, 1970, 1974, 1978, 1982, 1986; resigned 02/28/1989
Williams, J.D. (D)	03/01/1989 to 09/30/2002	Appointed to fill vacancy; elected 1990; reelected 1994, 1998; resigned 09/30/2002
Johnson, Keith (R)	01/06/2003 to 01/01/2007	Elected 2002
Jones, Donna M. (R)	01/01/2007 to 10/15/2012	Elected 2006; reelected 2010; resigned 10/15/2012
Woolf, Brandon D. (R)	10/15/2012 to present	Appointed to fill vacancy; Elected 2014, 2018

Auditors and Controllers (continued)

Treasurers Territorial Government (1863 – 1890)

Name	Appointed
Kenyon, Derrick S.	09/07/1863, reappointed 02/08/1864
Smith, Ephraim	02/23/1864
Sterling, Edward C.	01/07/1867, reappointed 01/16/1869
Gray, John S.	01/16/1871
Huntoon, John	02/16/1872, reappointed 01/07/1873, 01/15/1875, 01/15/1877, 01/15/1879, 01/15/1883
Perrault, Joseph	02/12/1885
Himrod, Charles	02/12/1887, reappointed 02/08/1889

Name/Party	Term of Office	Remarks
Coffin, Frank R. (R)	01/05/1891 to 01/02/1893	Elected 1890
Hill, W.C. (R)	01/02/1893 to 01/07/1895	Elected 1892
Bunting, Charles (R)	01/07/1895 to 01/04/1897	Elected 1894
Storer, George H. (P-D)	01/04/1897 to 01/02/1899	Elected 1896
Rice, L.C. (D-S.RP)	01/02/1899 to 01/07/1901	Elected 1898
Plummer, J.J. (D)	01/07/1901 to 01/05/1903	Elected 1900
Coffin, Henry C. (R)	01/05/1903 to 01/07/1907	Elected 1902; reelected 1904
Hastings, C.A. (R)	01/07/1907 to 01/02/1911	Elected 1906; reelected 1908
Allen, O.V. (R)	01/02/1911 to 10/17/1914	Elected 1910; reelected 1912; resigned 10/17/1914
Dewey, E.H. (R)	10/17/1914 to 01/04/1915	Appointed to fill vacancy
Eagleson, John W. (R)	01/04/1915 to 01/03/1921	Elected 1914; reelected 1916, 1918
Banks, Daniel F. (R)	01/03/1921 to 01/07/1927	Elected 1920; reelected 1922, 1924
Defenbach, Byron (R)	01/07/1927 to 01/05/1931	Elected 1926; reelected 1928
Barrett, George (R)	01/05/1931 to 01/02/1933	Elected 1930

Treasurers (continued)

Name/Party	Term of Office	Remarks
Enking, Myrtle P. (D)	01/02/1933 to 01/01/1945	Elected 1932; reelected 1934, 1936, 1938, 1940, 1942
Moon, Ruth G. (D)	01/01/1945 to 01/06/1947	Elected 1944
Painter, Lela D. (R)	01/06/1947 to 03/11/1952	Elected 1946; reelected 1950; died in office
Gilbert, Margaret (R)	03/18/1952 to 01/03/1955	Appointed to fill vacancy
Moon, Ruth G. (D)	01/03/1955 to 06/20/1959	Elected 1954; reelected 1958; died in office
Swensen, Rulon A. (R)	06/20/1959 to 01/07/1963	Appointed to fill vacancy
Moon, Marjorie Ruth (D)	01/07/1963 to 01/05/1987	Elected 1962; reelected 1966, 1970, 1974, 1978, 1982
Edwards, Lydia Justice (R)	01/05/1987 to 01/04/1999	Elected 1986; reelected 1990, 1994
Crane, Ron (R)	01/04/1999 to 01/07/2019	Elected 1998; reelected 2002, 2006, 2010, 2014
Ellsworth, Julie (R)	01/07/2019 to present	Elected 2018

Attorneys General Territorial Government (1863 – 1890)

Name	Appointed
Pride, D.P.B.	02/07/1885
Johnson, Richard Z.	02/05/1887, reappointed 02/08/0889

Name/Party	Term of Office	Remarks
Roberts, George H. (R)	01/05/1891 to 01/02/1893	Elected 1890
Parsons, George M. (R)	01/02/1893 to 01/04/1897	Elected 1892; reelected 1894
McFarland, Robert (P-D)	01/04/1897 to 01/02/1899	Elected 1896
Hays, S.H. (D)	01/02/1899 to 01/07/1901	Elected 1898
Martin, Frank (D)	01/07/1901 to 01/05/1903	Elected 1900
Bagley, John A. (R)	01/05/1903 to 01/02/1905	Elected 1902
Guheen, John (R)	01/02/1905 to 01/04/1909	Elected 1904; reelected 1906
McDougall, D.C. (R)	01/04/1909 to 01/06/1913	Elected 1908; reelected 1910
Peterson, Joseph H. (R)	01/06/1913 to 01/01/1917	Elected 1912; reelected 1914
Walters, T.A. (D)	01/01/1917 to 01/06/1919	Elected 1916
Black, Roy L. (R)	01/06/1919 to 01/01/1923	Elected 1918; reelected 1920
Conner, A.H. (R)	01/01/1923 to 01/03/1927	Elected 1922; reelected 1924
Stephan, Frank L. (R)	01/03/1927 to 01/07/1929	Elected 1926
Gillis, W.D. (R)	01/07/1929 to 01/05/1931	Elected 1928
Babcock, Fred J. (R)	01/05/1931 to 01/02/1933	Elected 1930
Miller, Bert H. (D)	01/02/1933 to 01/03/1937	Elected 1932; reelected 1934
Taylor, J.W. (D)	01/03/1937 to 01/06/1941	Elected 1936; reelected 1938
Miller, Bert H. (D)	01/06/1941 to 01/01/1945	Elected 1940; reelected 1942
Langley, Frank (D)	01/01/1945 to 01/06/1947	Elected 1944
Ailshie, Robert (R)	01/06/1947 to 11/16/1947	Elected 1946; died in office
Smylie, Robert E. (R)	11/24/1947 to 01/03/1955	Appointed to fill vacancy; Elected 1950
Smith, Graydon W. (R)	01/03/1955 to 01/05/1959	Elected 1954

Attorneys General (continued)

Name/Party	Term of Office	Remarks
Benson, Frank L. (D)	01/05/1959 to 01/07/1963	Elected 1958
Shepard, Allan (R)	01/07/1963 to 01/06/1969	Elected 1962; reelected 1966; resigned 01/06/1969
Robson, Robert M. (R)	01/06/1969 to 01/04/1971	Appointed to fill vacancy
Park, W. Anthony (D)	01/04/1971 to 01/06/1975	Elected 1970
Kidwell, Wayne (R)	01/06/1975 to 01/01/1979	Elected 1974
Leroy, David H. (R)	01/01/1979 to 01/05/1983	Elected 1978
Jones, Jim (R)	01/05/1983 to 01/07/1991	Elected 1982; reelected 1986
EchoHawk, Larry (D)	01/07/1991 to 01/02/1995	Elected 1990
Lance, Alan G. (R)	01/02/1995 to 01/06/2003	Elected 1994; reelected 1998
Wasden, Lawrence (R)	01/06/2003 to present	Elected 2002; reelected 2006, 2010, 2014, 2018

Superintendents of Public Instruction Territorial Government (1863 – 1890)

Name	Appointed
Hittenden, J.R.	12/23/1864
Bishop, W.R.	07/25/1866
Moody, Silas W.	02/11/1887
Stevenson, Charles C.	02/11/1889

Name/Party	Term of Office	Remarks
Harroun, Joseph (R)	01/05/1891 to 01/02/1893	Elected 1890
Lower, B.B. (R)	01/02/1893 to 01/07/1895	Elected 1892
Foresman, C.A. (R)	01/07/1895 to 01/04/1897	Elected 1894
Anderson, Louis N.B. (P-D)	01/04/1897 to 01/02/1899	Elected 1896
French, Permeal (D)	01/01/1899 to 01/05/1903	Elected 1898; reelected 1900
Scott, May L. (R)	01/05/1903 to 01/07/1907	Elected 1902; reelected 1904
Chamberlain, S. Belle (R)	01/07/1907 to 01/02/1911	Elected 1906; reelected 1908
Shepherd, Grace M. (R)	01/02/1911 to 01/04/1915	Elected 1910; reelected 1912
McCoy, Bernice (R)	01/04/1915 to 01/01/1917	Elected 1914
Redfield, Ethel E. (R)	01/01/1917 to 01/01/1923	Elected 1916; reelected 1918, 1920
Russum, Elizabeth (R)	01/01/1923 to 01/03/1927	Elected 1922; reelected 1924
Lyman, Mabelle McConnell (R)	01/03/1927 to 01/07/1929	Elected 1926
Davis, Myrtle R. (R)	01/07/1929 to 01/02/1933	Elected 1928; reelected 1930
Condie, John W. (D)	01/02/1933 to 01/06/1941	Elected 1932; reelected 1934, 1936, 1938
Roberts, C.E. (D)	01/06/1941 to 03/13/1944	Elected 1940; reelected 1942; resigned 02/13/1944
Chatburn, Acel H. (R)	03/13/1944 to 01/01/1945	Appointed to fill vacancy
Sullivan, G.C. (D)	01/01/1945 to 01/06/1947	Elected 1944
Jones, Alton B. (R)	01/06/1947 to 01/05/1959	Elected 1946; reelected 1950, 1954
Engelking, D.F. (D)	01/05/1959 to 01/06/1975	Elected 1958; reelected 1962, 1966, 1970
Truby, Roy F. (D)	01/06/1975 to 01/01/1979	Elected 1974

Superintendents of Public Instruction (continued)

Name/Party	Term of Office	Remarks
Evans, Jerry L. (R)	01/01/1979 to 01/02/1995	Elected 1978;
Evans, Jerry L. (R)	01/01/19/91001/02/1993	reelected 1982, 1986, 1990
Fox, Anne C. (R)	01/02/1995 to 01/04/1999	Elected 1994
Howard, Marilyn (D)	01/04/1999 to 01/01/2007	Elected 1998; reelected 2002
Luna, Tom (R)	01/01/2007 to 01/05/2015	Elected 2006; reelected 2010
Sherri Ybarra	01/05/2015 to present	Elected 2014, 2018

Inspectors of Mines State Government (1890 – 1974)

Name/Party	Term of Office	Remarks
Haskins, William S.	01/02/1893 to 01/07/1895	Appointed 1892
Dewey, E.H. (R)	01/07/1895 to 01/04/1897	Appointed 1894
Hastings, Benjamin (P-D)	01/04/1897 to 01/02/1899	Elected 1896
Czizek, Jay A. (D-S.R.)	01/02/1899 to 01/07/1901	Elected 1898
Jacobs, Martin (P-D-S.R.)	01/07/1901 to 01/05/1903	Elected 1900
Bell, Robert N. (R)	01/05/1903 to 01/04/1909	Elected 1902; reelected 1904, 1906
Moore, F. Cushing (R)	01/04/1909 to 01/02/1911	Elected 1908
Bell, Robert N. (R)	01/02/1911 to 01/03/1921	Elected 1910; reelected 1912, 1914, 1916, 1918
Campbell, Stewart (R)	01/03/1921 to 01/02/1933	Elected 1920; reelected 1922, 1924, 1926, 1928, 1930
Simons, W.H. (D)	01/02/1933 to 01/07/1935	Elected 1932
Campbell, Arthur (D)	01/07/1935 to 01/06/1947	Elected 1934; reelected 1936, 1938, 1940, 1942, 1944
McDowell, Geo. A. (R)	01/06/1947 to 09/01/1958	Elected 1946; reelected 1950, 1954; resigned 09/01/1958
Hansen, O.T. (R)	09/01/1958 to 01/05/1959	Appointed to fill vacancy
Fletcher, George D. (D)	01/05/1959 to 01/07/1963	Elected 1958
Hansen, O.T. (R)	01/07/1963 to 01/04/1971	Elected 1962; reelected 1966
Griner, W. Carl	01/04/1971 to 01/01/1974	Appointed*

* Inspector of Mines became appointive position effective January, 1971.

The Inspector of Mines office was abolished by the Legislature and its duties were delegated to the Department of Labor and Industrial Services, effective July 1, 1974.

Owsley Bridge

Photo courtesy of Jeff Harvey



Executive Offices

Governor, Executive Office of the

Brad Little

(208) 334-2100 gov.idaho.gov

Chief executive officer of the state. Elected constitutional officer, Article IV, Section 1. Title 67, Chapter 8, *Idaho Code*.

334-3833
334-2119
334-3220
769-7077
525-7028
799-5009
236-6392
736-2140
854-3040
332-1660
334-3900
334-2263
947-9400
514-6996
251-0442
699-8978
272-5755
422-5245
258-6526
422-3040
422-3040
258-6565
288-4011
288-4020
288-4002
288-4005
288-4050
288-4061
334-6970
334-3365
800-451-8228
334-2189
334-1249

Lieutenant Governor, Office of the

Janice McGeachin

(208) 334-2200 lgo.idaho.gov

Presides over the Senate, stands first in line of succession to the Governor, and is Acting Governor when the Governor is physically outside the state or otherwise unable to serve. Elected constitutional officer, Article IV, Section 1. Title 67, Chapter 8, *Idaho Code*.

At the direction of the Governor, the Lieutenant Governor may represent the State in negotiations, compacts, hearings, and other matters dealing with State and federal government.

Current responsibilities include gubernatorial appointments to state boards and commissions, and other duties at the request of the Governor.

Secretary of State, Office of the

Lawerence Denney

(208) 334-2300 sos.idaho.gov

Responsible for the custody and use of the Great Seal of the State of Idaho and for other administrative, elections, commercial, and legislative filings. The secretary is a voting member of the Land Board, Board of Examiners, and the Board of Canvassers. Elected constitutional officer; Article IV, Sections 6, 10-11, 15-16, 18-20, 103, Article IX, Section 7. Title 67, Chapter 9, *Idaho Code*.

Address Confidentiality Program	334-2836
Code Commission	794-2084
Commercial Affairs Division	334-2301
Business Entity Filings	334-2301
Notary Public/Trademark Filing	332-2849
Uniform Commercial Code Filing (UCC)	334-3191
Election Division	334-2852
Health Care Directive Registry & Will Registry	332-2836
Legislative Affairs Division	332-2836

Attorney General, Office of the

Lawrence G. Wasden

(208) 334-2400 ag.idaho.gov

Chief legal advisor to the state; voting member of the Land Board and Board of Examiners. Elected constitutional official, Article IV, Section 1. Title 67, Chapter 14, *Idaho Code*.

Administration & Budget Division	334-2400
Civil Litigation Division	332-3092
Consumer Protection Division	334-2424
Contracts & Administrative Law Division	334-4111
Criminal Law Division	334-4545
Natural Resources Division	334-4124

Controller, Office of the

Brandon Woolf

(208) 334-3100 sco.idaho.gov

The Chief Fiscal Officer of Idaho State Government. Elected constitutional officer, Article IV, Section 1. Title 67, Chapter 10, *Idaho Code*.

Administration	334-3100
Computer Services	334-4808
Examiners, Board of	334-3100
Division of Statewide Accounting	334-3150
Statewide Payroll	334-2394

Treasurer, Office of the

Julie Ellsworth

(208) 334-3200 sto.idaho.gov

The State Treasurer operates as the central chief fiscal officer and banker of monies collected by Idaho. The Treasurer is responsible for managing more than three billion dollars. The Treasurer's Office also acts as the state's bank, receiving and disbursing all monies. The Office invests idle state monies and funds for local government and state agencies. The Idaho State Treasurer's Office also administers the Idaho Millennium Fund, the College Savings Program and the Idaho Prime Loan Program. Elected constitutional officer, Article IV, Section 1. Title 67, Chapter 12, *Idaho Code*.

Superintendent of Public Instruction, Office of the

Sherri Ybarra

(208) 332-6800 sde.idaho.gov

To carry out regulatory responsibilities as they relate to public schools and the state agency; to provide service to school districts to maintain or improve educational opportunities for children; to provide leadership in the field of elementary and secondary education. Superintendent is an elected constitutional officer, Article IV, Section 1. Title 33, Chapter 1, *Idaho Code*.

Administration (Superintendent's Office)	332-6815
Communications	332-6934
Human Resources / Employment	332-6873
Accounting	332-6874
Student Transportation Services	332-6856
Technology Services	332-6970
Public School Finance	332-6843
Educational Programs	332-6814
Assessment	332-6976
Certification / Professional Standards Commission	332-6886
Child Nutrition	332-6823
Academic Services, Support, and Professional Development	332-6927
Federal Programs	332-6978
English Learners and Migrant Education	332-6905
Special Education / Exceptional Children	332-6806
School Improvement and Support	332-6869
Student Engagement / Career and Technical Readiness	332-6961
Indian Education	332-6968
Mastery Education	332-6890

Departments of State

Department directors are appointed by, and serve at the pleasure of, the Governor.

Administration

Bryan Mooney, Director

(208) 332-1824 adm.idaho.gov

To provide administrative, information technology, telecommunications, facility management, and procurement services to agencies of state government. Appointed by the Governor. Title 67, Chapter 57, *Idaho Code*.

Insurance & Internal Support, Division of	
Administrative Rules Coordinator, Office of the	332-1822
Group Insurance	332-1860
Industrial Special Indemnity Fund	332-1836
Risk Management	332-1869
Public Works, Division of	332-1900
Purchasing, Division of	327-7465

Agriculture

Celia R. Gould, Director (208) 332-8500 agri.idaho.gov

To encourage, promote, assist and regulate in every practical manner the interests of agriculture, including horticulture and apiculture, aquaculture, the livestock industry, domestic arts, dairying, cheesemaking, poultry raising, the production of wool, fur-bearing animals, and all other allied industries. Appointed by the Governor. State Constitution Article IV, Section 20; Title 22, Chapter 1, *Idaho Code*.

ISDA Bureau of Labs	332-8526
Administration, Division of	332-8514
Agricultural Inspections, Division of	332-8677
Agricultural Resouces, Division of	332-8531
Animal Industries, Division of	332-8540
Marketing	332-8533
Plant Industries, Division of	332-8620
Idaho Sheep and Goat Health Board	334-3115
Idaho Soil and Water Conservation Commission	332-1790

Commerce

Tom Kealey, Director (208) 334-2470 commerce.idaho.gov

The Idaho Department of Commerce works to create jobs and advance the welfare and prosperity of its citizens, upgrade public facilities necessary for economic growth and promote Idaho's products, people and places. Services provided include:

- BUSINESS/ECONOMIC DEVELOPMENT SERVICES providing resources to help Idaho businesses start up, expand and find new markets; attract new businesses to Idaho; and fund local economic development efforts.
- THE COMMERCIAL INNOVATION DIVISION helps entrepreneurs create new businesses and job opportunities across the industry sector; bolsters industry-related research and development activities; and brings together the state's government, education, private sector and research resources to foster long-term growth in science and technology.
- COMMUNITY AND RURAL DEVELOPMENT provides financial and technical assistance to Idaho's cities and counties for construction and rehabilitation of public facilities necessary to support economic diversification, job creation, business expansion and a sense of community.
- INTERNATIONAL TRADE helps Idaho's businesses export goods and services, develops new markets, increases foreign awareness and acceptance of Idaho's products and services, attracts international investment and coordinates the state's protocol efforts.
- TOURISM DEVELOPMENT works to expand Idaho's tourism and recreation industry by marketing the state's travel opportunities at home and abroad; distributing grants to communities to promote tourism; developing, soliciting and promoting tourism events and attractions; and developing the state's film industry.
- •MARKETING works with all Commerce divisions to create targeted marketing plans, public relations campaigns, and positive image and branding programs for Idaho.

Correction

Josh Tewalt, Director

(208) 658-2000 idoc.idaho.gov

Responsible for the care, custody, and rehabilitation of all offenders convicted and sentenced according to law to imprisonment in state facilities. Appointed by the Board of Correction. State Constitution Article X, Section 5; Title 20, Chapter 2, *Idaho Code*.

Board of Correction	658-20	000
Special Investigations Unit	658-22	137
Legal	658-20	097
Human Resource Services	658-2111	
Budget and Policy, Division of	658-23	132
Prisons Division	658-23	123
Idaho Correctional Institution-Orofino	476-30	655
Idaho Maximum Security Institution-Boise	338-10	635
Idaho State Correctional Center (ISCC)	331-22	760
Idaho State Correctional Institution-Boise	336-02	740
North Idaho Correctional Institution-Cottonwood	962-32	276
Pocatello Women's Correctional Center	236-63	360
St. Anthony Work Camp-St. Anthony	624-32	775
South Idaho Correctional Institution-Boise	336-12	260
South Boise Women's Correctional Center	334-22	731
Probation and Parole, Division of	658-23	118
District 1, Coeur d'Alene	769-14	444
District 2, Lewiston	799-50	030
District 3, Caldwell	454-70	501
District 4, Boise	327-70	008
District 5, Twin Falls	736-30	080
District 6, Pocatello	237-93	194
District 7, Idaho Falls	528-42	220
Community Reentry Centers	658-23	132
Community Reentry Center-Boise	334-34	448
Community Reentry Center-Idaho Falls	525-72	143
Community Reentry Center-Nampa	465-84	490
Community Reenetry Center-Treasure Valley	334-22	241
Sexual Offender Management Board	658-20	002
Contract Services	658-23	172
Correctional Industries	577-55	555

Education, State Board of

Matt Freeman, Executive Director

(208) 334-2270 boardofed.idaho.gov

Constitutional body responsible for the general supervision of the state educational institutions and public school system. Constitution, Article IX, Section 2; Title 33, Chapter 1, *Idaho Code*.

Boise State University	boisestate.edu
College of Southern Idaho	csi.edu
College of Western Idaho	cwi.edu
Deaf and The Blind, Idaho Educational Services for the	iesdb.org
College of Eastern Idaho	cei.edu
Idaho State University	isu.edu
Lewis-Clark State College	lcsc.edu
North Idaho College	nic.edu
Career and Technical Education, Idaho	cte.idaho.gov
Public Television, Idaho	idahoptv.org
University of Idaho	uidaho.edu
Vocational Rehabilitation	vr.idaho.gov

Environmental Quality (D.E.Q.)

John H. Tippets, Director

(208) 373-0502 deq.idaho.gov

Protecting human health and preserving the quality of Idaho's air, land and water for enjoyment today and in the future. Title 39, Chapter 1, *Idaho Code*.

Environmental Quality, Board of	373-0240
State Office Switchboard	373-0502
Air Quality Division	373-0440
Environmental Management and Information Division	373-0528
INL Oversight	373-0498
Regions:	
Boise Regional Office	373-0550
Coeur d'Alene Regional Office	769-1422
Idaho Falls Regional Office	528-2650
Lewiston Regional Office	799-4370
Pocatello Regional Office	236-6160
Twin Falls Regional Office	736-2190
Technical Services Division	373-0193
Waste and Remediation Division	373-0148
Water Quality Division	373-0487

Finance

Mary E. Hughes, Acting Director

(208) 332-8000 finance.idaho.gov

To regulate state chartered financial institutions including banks, savings banks, and credit unions; regulate and license money transmitters, collection agencies, credit/debt counselors, credit repair organizations, finance companies, payday lenders, automobile title lenders, residential mortgage brokers, lenders, and loan originators, securities issuers, broker-dealers and stockbrokers, investment advisers and sales personnel, and endowed care cemeteries; to administer the Idaho Bank Act including the Bank Holding Company, Interstate Banking, Interstate Branching, and International Banking Acts, the Idaho Savings Bank Act, Idaho Trust Institutions Act, Idaho Credit Union Act, Idaho Money Transmitters Act, Idaho Mortgage Company and Idaho Residential Mortgage Practices Act, Idaho Credit Code, Idaho Uniform Securities Act, Idaho Endowment Care Cemetery Act, Business and Industrial Development Corporation (BIDCO) Act, Idaho Commodity Code, Business Combination Law, Control Share Acquisition Law, Idaho Loan Broker Act, and Idaho Financial Fraud Prevention Act. Appointed by the Governor. Title 67, Chapter 27, *Idaho Code*.

Administration	332-8010
Financial Institutions Bureau	
Bank and Savings Bank Examinations	332-8005
Credit Union Examinations	332-8003
Consumer Finance Bureau	
Collection Agency Licensing	332-8002
Finance Company/Payday and Title Lending Licensing	332-8002
Loan Originator Licensing	332-8002
Residential Mortgage Brokers & Lenders Licensing	332-8002
Securities Bureau	
Securities Issuers, Broker/Dealers, Agent Licensing	332-8004
Money Transmitters Licensing	332-8004
Supporting Services Bureau	332-8020

Fish and Game

Ed Schriever, Director

(208) 334-3700 fishandgame.idaho.gov

To preserve, protect, and manage the state's wildlife resources for the use and enjoyment of all the people now and in the future. Appointed by the Fish and Game Commission. State Constitution Article IV, Section 20; Title 36, Chapter 1, *Idaho Code*.

Administration	334-3781
Communications	334-3746
Director's Office	334-3771
Enforcement	334-3736
Engineering	334-3730
Fisheries	334-3791
Legal	334-3715
Human Resources	334-3773
Wildlife	334-2920

Fish and Game (continued)

Regional Offices	
Panhandle, Coeur d'Alene	769-1414
Clearwater, Lewiston	799-5010
Southwest, Nampa	465-8465
McCall, Southwest Region Office	634-8137
Magic Valley, Jerome	324-4359
Southeast, Pocatello	232-4703
Upper Snake, Idaho Falls	525-7290
Salmon Region	756-2271

Health & Welfare

Dave Jeppasen, Director

(208) 334-5500 Idaho CareLine: 211 or 1-800-926-2588 healthandwelfare.idaho.gov

Dedicated to fostering a productive, healthful and independent quality of life in Idaho. Services and regulatory programs are designed to promote environmental quality, enhance public health and economic well-being and assist vulnerable children and adults. Appointed by the Governor. Title 39, Chapter 1, *Idaho Code*.

Health & Welfare, Board of	334-0612
Attorney General, Division of Human Services	334-5537
Behavioral Health, Division of	334-6997
Policy Unit	334-6611
Quality Assurance Unit	334-4757
Operations Unit	334-5934
Wits Automation	334-5727
State Hospital North, Orofino	476-4511
State Hospital South, Blackfoot	785-8401
Family and Community Services, Division of	334-0641
Health Districts	
Health District I (Panhandle)	www.phd1.idaho.gov
Health District II (North Central)	idahopublichealth.com
Health District III (Southwest)	swdh.org
Health District IV (Central)	cdhd.idaho.gov
Health District V (South Central)	www.phd5.idaho.gov
Health District VI (Southeastern)	siphidaho.org
Health District VII (Eastern)	phd7.idaho.gov
Licensing and Certification, Division of	364-1959
Medicaid, Division of	334-1804
Public Health, Division of	334-5950
Welfare, Division of	334-5696

Insurance

Dean L. Cameron, Director

(208) 334-4250 doi.idaho.gov

To administer state insurance laws and regulations, to protect the interests of the public in all insurance transactions, and to provide for the safety and stability of insurance institutions. Appointed by the Governor. Title 41, Chapter 2, *Idaho Code*.

Insurance (continued)

Consumer Services, Bureau of	334-4340
Director	334-4250
Fire Marshal, Division of State	334-4377
Region 1, Coeur d'Alene	769-1447
Region 2, Boise	334-4371
Region 3, Idaho Falls	525-7209
Senior Health Insurance Benefits Advisor (SHIBA)	1-800-247-4422

Juvenile Corrections

Monty Prow, Director

(208) 334-5100 idjc.idaho.gov

Mission: Reduce juvenile crime in partnership with communities through prevention, rehabilitation and reintegration.

Responsible for the care and custody of juvenile offenders committed to it by the courts of this state for confinement. Appointed by the Governor. Title 20, Chapter 5, *Idaho Code*.

Director and Headquarters	334-5100
District 1, Coeur d'Alene	769-1449
District 2, Lewiston	799-3332
District 3, Nampa	465-8443
District 4, Boise	334-5100
District 5, Twin Falls	736-4776
District 6, Pocatello	236-6395
District 7, St. Anthony	624-3462
Juvenile Corrections Center - Nampa	465-8443
Juvenile Corrections Center - Lewiston	799-3332
Juvenile Corrections Center - St. Anthony	624-3462

Labor

Jani Revier, Director

(208) 332-3570 labor.idaho.gov

Services to business include employee recruitment and retention, labor market information, assistance complying with labor laws, business seminars and workshops, employee training and business expansion. Services to job seekers include local, statewide, national and government job listings, job search assistance, job search workshops and networking opportunities, career guidance and assessments, applying for unemployment insurance benefits, specialized services for veterans, youth, adults, dislocated and senior workers. Appointed by the Governor. Title 72, Chapter 13, *Idaho Code*.

Director	334-6110
Administration and Workforce Development	332-3570 Ext 3883
Communications and Research	332-3570 Ext 2102
Disability Determinations Service Division	327-7333 Ext 2327
Unemployment Insurance Division	332-3570 Ext 3082
US Department of Labor / Veteran's Employment & Training Svc Idaho	332-8947
Wage and Hour/State Labor Laws	332-3579
Work Opportunity Tax Credit (WOTC)	332-3570 Ext 3153

Lands

Dustin Miller, Director

(208) 334-0200 idl.idaho.gov

The Department of Lands has two separate missions: (1) to professionally and prudently manage Idaho's endowment assets to maximize long-term financial returns to public schools and eight other trust beneficiary groups; and (2) to provide professional assistance to the citizens of Idaho to use, protect and sustain their natural resources. Appointed by the Board of Land Commissioners. Title 58, Chapter 1, *Idaho Code*.

Cataldo Supervisory Area, Kingston	682-4611
Clearwater Supervisory Area, Orofino	476-4587
Craig Mt Supervisory Area, Craigmont	924-5571
Eastern Idaho Area, Idaho Falls	525-7167
Executive Division	334-0200
Fire Management Bureau, Coeur d'Alene	666-8650
Forestry Assistance Bureau, Coeur d'Alene	666-8632
Forest Management Bureau, Coeur d'Alene	666-8610
Kootenai Valley Supervisory Area, Bonners Ferry	267-5577
Maggie Creek Supervisory Area, Kamiah	935-2141
Mica Supervisory Area, Coeur d'Alene	769-1577
Payette Lakes Supervisory Area, McCall	634-7125
Pend Oreille Lake Supervisory, Sandpoint	263-5104
Ponderosa Supervisory Area, Deary	877-1121
Priest Lake Supervisory Area, Coolin	443-2516
St. Joe Supervisory Area, St. Maries	245-4551
Scaling Practices, State Board of	666-8642
South Central Supervisory Area, Jerome	324-2561
Southwestern Supervisory Area, Boise	334-3488

Parks & Recreation

David Langhorst, Director

(208) 334-4199 parksandrecreation.idaho.gov

To formulate and put into execution a long range, comprehensive plan and program for the acquisition, planning, protection, operation, maintenance, development, and wise use of areas of scenic beauty, recreational utility, historic, archaeological or scientific interest, to the end that the health, happiness, recreational opportunities, and wholesome enjoyment of life of the people may be further encouraged. Appointed by the Idaho Parks & Recreation Board. Title 67, Chapter 42, *Idaho Code*.

Administrative Services	514-2251
Operations Division	514-2450
Management Services Division	514-2252
North Region Office, Coeur d'Alene	769-1511
East Region Office, Idaho Falls	525-7121

Police, Idaho State

Colonel Kedrick Wills, Director

(208) 884-7003 isp.idaho.gov

Enforces all federal and state laws regarding highway and public safety; investigates and assists in investigating drug crimes, homicides, financial crimes and sex crimes. Provides forensic laboratory services; maintains the state's criminal records system and a variety of registries such as concealed weapons permits and the sex offender registry. Licenses and regulates the alcohol beverage industry; enforces laws relating to certain livestock; and regulates horse racing, simulcast and pari-mutuel betting on horse racing. Provides law enforcement, dispatch, detention and corrections training. Appointed by the Governor. Titles 18 and 23; Title 37, Chapter 27; Title 67, Chapter 29, and sections 19-5109-5117, 19-5202, *Idaho Code*.

General Information	884-7000
Director, Office of the	884-7003
Attorney General – Idaho State Police Unit Management Services	884-7050
Financial Services – Fiscal and Purchasing	884-7030
Human Resources	884-7017
Deputy Director	884-7200
Alcohol Beverage Control (ABC)	884-7060
Patrol and Investigations	884-7200
District 1, Coeur d'Alene	209-8620
Regional Communications Center – North (RCC-N)	209-8730
District 2, Lewiston	750-9300
District 3, Meridian	884-7360
Regional Communications Center – South (RCC-S)	846-7500
District 4, Jerome	324-6000
District 5, Pocatello	239-9800
District 6, Idaho Falls	525-7377
Training, ISP	884-7215
Police Services	
Criminal Identification, Bureau of (BCI)	884-7130
Applicant Fingerprinting Unit	884-7159
Criminal Records and AFIS Unit	884-7134
Sex Offender Registry	884-7305
Information Technology	884-7150
Communication Center IT/ILETS	884-7150
Forensic Services	
Forensic Lab, Coeur d'Alene	209-8700
Forensic Lab, Meridian	884-7170
Forensic Lab, Pocatello	239-9900
Brand Inspection Board	884-7070
Racing Commission	884-7080
Peace Officer Standards & Training Academy (POST)	884-7250

Self-governing Agencies

To insure the proper and effective administration of the state's various agricultural commissions and professional and occupational licensing boards. Individual appointing authorities. Title 67, Chapter 26, *Idaho Code*.

Accountancy, State Board of	334-2490
Appellate Public Defender, State	334-2712
Apple Commission	722-5111
Barley Commission	334-2090
Bean Commission	334-3520
Building Safety, Division of	334-3950
Cherry Commission	722-5111
Dairy Products Commission	327-7050
Dentistry, Board of	334-2369
Engineers and Land Surveyors, Board of Professional	373-7210
Forest Products Commission, Idaho	334-3292
Hispanic Affairs, Idaho Commission on	334-3776
Historical Society, Idaho State	334-2682
Libraries, Idaho Commission for	334-2150
Lottery, Idaho State	334-2600
Medicine, Board of	327-7000
Nursing, Board of	577-2476
Occupational Licenses, Bureau of	334-3233
Outfitters and Guides Licensing Board	327-7380
Pea and Lentil Commission	882-3023
Pharmacy, Board of	334-2356
Potato Commission	334-2350
Public Defense Commission, State	332-1735
Rangeland Resource Commission	398-7002
Real Estate Commission	334-3285
Rural Partnership, Idaho	332-1731
State Bar, Idaho	334-4500
Veterans Services, Division of	780-1300
Veterinary Medicine, Idaho State Board of	332-8588
Wheat Commission	334-2353
Wine Commission	332-1538

Tax Commission

Tom Harris, Chairman Tom Katsilometes Janet Moyle Elliot Werk (208) 334-7660

tax.idaho.gov

To provide the state with an agency to oversee issues dealing with the administration of tax laws and the collection of revenues. Appointed by the Governor. Title 63, Chapter 5, *Idaho Code*.

Audit, Division of	334-7615
Commissioners	334-7500
Legal and Tax Policy	334-7530
Property Tax, Division of	334-7730
Revenue Operations, Division of	334-7839
Taxpayer Services	334-7660 or 800-972-7660

Transportation

Brian Ness, Director

(208) 334-8000 itd.idaho.gov

To construct and maintain the state highway system and to encourage the establishment of airports and public transportation within the state. Appointed by the Idaho Transportation Board. Title 40, Chapter 1, *Idaho Code*.

Administration	334-8839
Aeronautics	334-8775
Director & Chief Deputy	334-8807
District 1, Coeur d'Alene	772-1200
District 2, Lewiston	799-5090
District 3, Boise	334-8300
District 4, Shoshone	886-7800
District 5, Pocatello	239-3300
District 6, Rigby	745-7781
Highway Division	334-8839
Motor Vehicles Division	334-8165
Driver Services	334-8736
Vehicle Services	334-8663
Federal Highway Administration	334-9180

Water Resources

Gary Spackman, Director

(208) 287-4800 idwr.idaho.gov

Administers the development, utilization and protection of the state's water resources. Appointed by the Governor. Title 42, *Idaho Code*.

Regional Offices	
Eastern Region, Idaho Falls	525-7161
Northern Region, Coeur d'Alene	762-2800
Southern Region, Twin Falls	736-3033
Western Region, Boise	334-2190

Opposite Page: Proctor Mountain Ski Lift

Photo Courtesy of Idaho State Historical Society



Boards and Commissions

Note: Board and commission members whose terms have expired, continue to serve until either re-appointed or a replacement is named. The information contained here is current through June 2019. This list reflects appointment information that has come from the governor, the internet listings and information provide by other State of Idaho agencies and entities. Not all appointments listed are verified by documentation from the governor's office. Succession statute: 67-303, Idaho Code.

- Listings include Member, City of Residence, Date Appointment Expires
- SAP means "Serves at the Pleasure of the Governor."
- CWT means "Concurrent with Term of Office."

Accountancy, State Board of

Riverfront Plaza, 3101 Main Street, Suite 210, Boise, ID 83702 (208 334-2490 https://.isba.idaho.gov

Regulates the professional conduct of practitioners of public accountancy through the adoption of rules and the enforcement of statutes regarding qualifications, professional ethics and conduct for all certified public accountants and licensed public accountants in the state of Idaho. Appointed by the governor, Title 54, Chapter 2, *Idaho Code*.

Jim Bell	Idaho Falls	8/31/2022
Scott Dockins	Moscow	8/31/2020
D.Jae Hallett	Boise	8/31/2019
Cythia Harmon	Twin Falls	8/31/2023
Larry Hunter	Eagle	8/31/2022
Jason Peery	Boise	8/31/2021
T. Layne VanOrden	Blackfoot	8/31/2019

Acupuncture, Board of

700 W State Street, Boise, ID 83702 (208) 334-3233 https://.ibol.idaho.gov

To determine the qualifications of persons applying for licensure, certification and acupuncture technician certificates. Appointed by the governor. Title 54, Chapter 47, *Idaho Code*.

John Downey	Caldwell	7/1/2021
Gretchen A. Huettig	Boise	7/1/2022
Charles W. Raymond	Boise	7/1/2019
Marlene F. Strong	Boise	7/1/2022

Aeronautics, Advisory Board 3483 Rickenbacker Street, PO Box 7129, Boise, ID 83707 (208) 334-8775 https://itd.idaho.gov/aero

Created to consult with and advise the Idaho Transportation Department on matters concerning aeronautics. Appointed by the governor. Title 21, Chapter 1, *Idaho Code*.

John Blakley	Boise	1/1/2022
Chip Kemper	Rigby	1/1/2023
Dan Scott	McCall	1/1/2021
Rodger Sorensen	Soda Springs	1/1/2020
Mark Sweeney	Lewiston	1/1/2019

Aging, Idaho Commission on

341 W Washington Street, Boise, ID 83702 (208) 334-3833 https://aging.idaho.gov

To provide the services and supports that improve the quality of life for seniors and people with disabilities so they can live independent, meaningful, and dignified lives within the community of their choice.

Lorraine Marie Elfering	Parma	7/1/2023
Christiane Magera	Athol	7/1/2021
Dean Nielson	Idaho Falls	7/1/2022
David Pankey	Lewiston	7/1/2021
Debra Reiland	Pocatello	7/1/2022

Alfalfa and Clover Seed Commission

55 SW Fifth Avenue, Suite 100, Meridian, ID 83642 (208) 888-0988 www.tvalfaseed.org

To protect and improve the quality of alfalfa production, Title 22, Chapter 42, Idaho Code.

Jim Briggs	Marsing	6/30/2021
Jeff Hartman	Parma	6/30/2021
Steve Lejardi	Homedale	6/30/2020
David Alan Reynolds	Kuna	6/30/2020

Apple Commission, Idaho

PO Box 909, Parma, ID 83660 (208) 722-5111 www.idahoapples.com

To regulate and control the tax levied on apples and to utilize the funds thereby provided for the development of new markets, production research, and promotion of the apple industry. Appointed by the governor. Title 22, Chapter 36, *Idaho Code*.

Kathy Brooke	Weiser	7/1/2021
Jim Carver	Caldwell	7/1/2019
Ryan Henggeler	Fruitland	7/1/2021
Charlie Robinson	Caldwell	7/1/2020
Daniel Rowley	Caldwell	7/1/2019

Architectural Examiners, Board of

700 W State Street, Boise, ID 83702 (208) 334-3233 https://ibol.idaho.gov

To examine the qualifications of architect in order to grant them licenses to practice in Idaho. Appointed by the governor. Tile 54, Chapter 3, *Idaho Code*.

Jay W. Cone	Hailey	1/6/2020
Rann W. Haight	Coeur d'Alene	1/16/2022
Garth J. Jensen	Rexburg	1/6/2021
Allison McClintick	Meridian	1/6/2023
Daniel K. Mullin	Moscow	1/6/2019
Peter Rockwell	Boise	1/6/2019

Arts, Idaho Commission on the

2410 Old Penitentiary Road, Boise, ID 83712 (208) 334-2119 https://arts.idaho.gov

To stimulate and encourage the study and presentation of the performing and fine arts. Appointed by the governor. Title 67, Chapter 56, *Idaho Code*.

Steve Allred	Montpelier	6/30/2021
Marsha Bjornn	Rexburg	6/30/2022
Mary Cerise	Salmon	6/30/2019
Diana Livingston Friedley:	Pocatello	6/30/2019
Marshall Garrett	Boise	6/30/2022

Kay Hardy	Boise	6/30/2019
Deena Heath	Lewiston	6/30/2020
Delphine Keim	Moscow	6/30/2022
Jeanne Meyers	Ketchum	6/30/2020
Jan Mittleider	Twin Falls	6/30/2021
Adrian San Miguel	Eagle	6/30/2022
Blair Williams	Coeur d'Alene	6/30/2022
Dana Zuckerman	Boise	6/30/2020

Athletic Commission, Idaho

700 W State Street, Boise, ID 83702 (208) 334-3233 https://ibol.idaho.gov

To protect the public health, safety, and welfare through the registration and regulation of athlete agents in Idaho. Title 54, Chapter 4, *Idaho Code*.

Kip Dribnak	Nampa	10/1/2022
Thomas Fleming	Meridian	10/1/2022
James W. Grow, Jr.	Lewiston	10/1/2022
Kaleb Redden	Meridian	10/1/2022
Blake Richardson	Mountain Home	10/1/2022
Kyle Jared Wills	Boise	10/1/2022

Barber and Cosmetology Services Licensing Board, Idaho

700 W State Street, Boise, ID 83702 (208) 334-3233 https://ibol.idaho.gov

To supervise the licensing of barbers and cosmetologists. Appointed by the governor. Title 54, Chapter 58, *Idaho Code*.

Merrilyn Cleland	Meridian	7/1/2019
Thomas E. Grimsman	Twin Falls	7/1/2020
Lindy High	Boise	7/1/2021
K. Ryan Nave	Eagle	7/1/2019
Wendy S. Rucker	Ponderay	7/1/2021
Debra J. Thompson	Post Falls	7/1/2020
Geneal Thompson	Ketchum	7/1/2021

Barley Commission, Idaho 821 W State Street, Boise, ID 83702-5632 (208) 334-2090 www.barley.idaho.gov

To provide for the protection, promotion, study, research, analysis and development of markets concerning the growing and marketing of Idaho barley. Appointed by the governor. Title 22, Chapter 40, *Idaho Code*.

Scott Brown	Soda Spring	7/1/2021
Wes Hubbard	Bonners Ferry	7/1/2019
Mike Wilkins	Rupert	7/1/2021

Basin Environmental Improvement Project Commission (BEIPC)

1005 W McKinley, Kellogg, ID 83837 (208) 783-4561 www.basincommission.com

To protect and promote the health, safety and general welfare of the people of Idaho in a manner consistent with local, state, federal and tribal participation and resources.

Brook Beeler	Spokane	SAP
Jack Buell	St. Maries	SAP
Phillips Cernera	Coeur d'Alene	SAP
Leslie Duncan	Hayden	SAP
Mike Fitzgerald	Wallace	SAP
Chris Hladick	Seattle	SAP
John H. Tippets	Montpelier	SAP

Bean Commission, Idaho

821 W State Street, Boise, ID 83702 (208) 334-3520 https://bean.idaho.gov

To promote Idaho's premier reputation as a consistent, disease-free, dry and green bean seed producer and to promote beans as a nutritious and healthy food. Appointed by the governor. Title 22, Chapter 29, *Idaho Code*.

John Dean	Twin Falls	7/1/2022
Michael Goodson	Parma	7/1/2020
Monty Hamilton	Kimberly	7/1/2019
Doug Huettig	Hazelton	7/1/2019
Kelly Lootens	Marsing	7/1/2021

Gina Lohnes	Eden	7/1/2021
Dana Rasmussen	Paul	7/1/2022
Don Tolmie	Parma	7/1/2020

Bear River Commission

106 W 500 S, Ste 101, Bountiful, UT 84010 (801) 292-4662 www.bearrivercommission.org

To enter into agreements regarding the regulation and utilization of the waters of Bear River and all tributary streams. Appointed by the governor. Title 42, Chapter 35, *Idaho Code*.

Kerry D. Romrell	Montpelier	12/31/2022
Gary Spackman	Eagle	12/31/2019
Curtis L. Stoddard	Grace	12/31/2024

Beef Council, Idaho

2118 Airport Way, Boise, ID 83705 (208) 376-6005 https://www.idbeef.org

To increase consumer beef demand through programs of promotion, research and education to influence beef sales both at home and abroad. Appointed by the governor. Chapter 25, Title 29, *Idaho Code*.

Ira Brackett	Homedale	7/1/2021
Lee Bradshaw	Caldwell	7/1/2020
Trish Dowton	Ellis	7/1/2019
Jeff Johnson	Parma	7/1/2021
Bill Lickley	Jerome	7/1/2020
Lou Murgoitio	Boise	7/1/2021
Matt Nelson	Jerome	7/1/2021
Steven Taylor	Jerome	7/1/2019

Behavioral Health Planning Council, Sate

Email: bhcoadmin@dhw.idaho.gov www.healthandwelfare.idaho.gov

To promote advocacy, collaboration, education and policy development to create a seamless behavioral health delivery system. Appointed by the governor. Title 39, Chapter 31, *Idaho Code*.

Rosie Andueza	Boise	7/1/2019
Evangeline Beechler	Boise	7/1/2020
Abraham Broncheau	Kamiah	7/1/2019
Marie "Elda" Catalano	Caldwell	7/1/2019
Denise Chapin	Twin Falls	7/1/2019
Brady Ellis	Boise	7/1/2019
Melanie Fowers	Idaho Falls	7/1/2020
Judy Gabert	Nampa	7/1/2020
Jennifer Haddad	Boise	7/1/2020
Magni Hamso	Boise	7/1/2019
Kim Hokanson	Ammon	7/1/2019
Rick Lee Huber	Rupert	7/1/2019
Marianne C. King	Boise	7/1/2019
Gregory Lewis	Boise	7/1/2019
Angenie McCleary	Hailey	7/1/2020
Tammy K. Rubino	Hayden	7/1/2020
Gabriel Rudow	Boise	
Jon J. Shindurling	Idaho Falls	
Jason Stone	Boise	7/1/2020
Tiffany Kinzler	Nampa	7/1/2020

Bingo-Raffle Advisory Board

1199 Shoreline Lane, Ste 100, Boise, ID 83702 (208) 334-2600 https://www.idaholottery.com

Responsible for making recommendations for the improvement of bingo and raffle operations and regulation to the state lottery commission, the governor and the legislature. Tile 67, Chapter 77, Idaho Code.

Rayelle Anderson	Coeur d'Alene	1/7/2019
Dennis P. Duehren	Montpelier	1/7/2020
Shane Gehring	Nampa	1/7/2021

Russ Ludlow	Burley	1/7/2021
Valisa Say	Idaho Falls	1/7/2021

Blind & Visually Impaired, Commission for the

341 W Washington Street, Boise, ID 83702 (208) 334-3220 www.icbvi.idaho.gov

To empower persons who are blind or visually impaired by providing vocational rehabilitation, skills training, and educational opportunities to achieve self-fulfillment through employment and independent living. Appointed by the governor. Title 67, Chapter 54, *Idaho Code*.

Mike Gibson	Nampa	7/1/2020
Britt Raubenheimer	Sandpoint	7/1/2021
Allan Schneider	Emmett	7/1/2021
BJ Stinger	Pocatello	7/1/2021
Sue Walker	Boise	7/1/2019

Bond Bank Authority, Idaho

Idaho State Treasurer 700 W Jefferson, Room E 110, Boise, ID 83702 (208) 334-3200 https://sto.idaho.gov

To allow municipalities to achieve economies of scale that will reduce costs to those paying principal, interest and other costs associated with the pay ment of municipal bonds. Title 67, Chapter 87, *Idaho Code*.

Len Crosby	Post Falls	7/1/2020
Julie Ellsworth	Boise	CWT
Seth Grigg	Boise	7/1/2020
Dan Johnson	Lewiston	11/30/2020
John Vander Woude	Nampa	11/30/2020

Brand Board, State

Idaho State Police 700 S Stratford Drive, Meridian, ID 83680-1177 (208) 884-7070 https://isp.idaho.gov

The board is empowered to make rules for governing itself, and such rules as it may deem necessary for the enforcement of all of the duties of the state brand inspector, the laws of the state of Idaho providing registration and use of stock growers' brands, and the laws of the state of Idaho providing inspection and other requirements for the transportation of livestock, and all laws of the state enacted for the identification, inspection and transportation of livestock, and all laws of the state designed to prevent theft and illegal butchering of livestock. Title 25, Chapter 11, *Idaho Code*.

Thomas J. Basabe	Grandview	1/1/2022
Jack Davis	Kuna	1/1/2021
Ronald E. Davison	Prairie	1/1/2020
Merle Olsen	Bonners Ferry	1/1/2023
Kenneth J. Wood	Greenleaf	1/1/2024

Building Authority, State

755 W Front, Suite 200, Boise, ID 83702 (208) 345-6057

To provide sufficient office space and the necessary related facilities for state government and thus provide a more efficient and economical operation of state government. Title 67, Chapter 64, *Idaho Code*.

Timothy N. Anderson	Pocatello	1/1/2023
Shelly Jo Enderud	Post Falls	1/1/2021
James C. Hammond	Coeur d'Alene	11/1/2022
Gregory J. Shade	Boise	1/1/2022
Bud Tracy	Malta	1/1/2021

Building Code Board, Idaho

1090 E Watertower Street, Meridian, ID 83642 (208) 334-3896 https://dbs.idaho.gov

To act as an appeals board, code adoption and variance board, and an advisory board. Appointed by the governor. Title 39, Chapter 41, *Idaho Code*.

Andrew Bick	Boise	7/1/2020
Chuck Bleth	Weiser	7/1/2021
Jason Blais	Boise	7/1/2021
Stan Browning	Boise	7/1/2021
John Cotner	Nampa	7/1/2022
Nick Guho	Eagle	7/1/2021
V. Allen Jensen	Blackfoot	7/1/2019
Mike Tracy	Boise	7/1/2019
Phil Roberts	Nampa	7/1/2022
Kent Soelberg	Eagle	7/1/2021

Canvassers, State Board of

Secretary of State 700 W Jefferson, Room E 205, Boise, ID 83702 (208) 334-2300 https://sos.idaho.gov

To canvass the abstracts of votes cast for all candidates for federal, state and district offices. Title 34, Chapter 12, *Idaho Code*.

Lawerence Denney	Midvale	CWT
Julie Ellsworth	Boise	CWT
Brandon Woolf	Boise	CWT

Capitol Commission, State

502 N Fourth Street, Boise, ID 83702 (208) 332-1826 https://capitolcommission.idaho.gov

To ensure that the historical character and architectural integrity of the capitol building and its grounds be preserved and promoted, and to promote cooperation between the public and private sectors to fund necessary enhancements to and the preservation of the capitol building and its grounds in all respects and particularly its historical character and architectural integrity. Title 67, Chapter 16, *Idaho Code*.

Andrew Erstad	Boise	7/1/2019
Janet Gallimore	Boise	Ex Officio
Eric Milstead	Boise	Ex Officio
Jason Monks	Nampa	11/30/2020
Bryan Mooney	Boise	Ex Officio
Mary Symms-Pollot	Boise	7/1/2022
Nancy Sue Wallace	Hayden Lake	7/1/2021
Marilyn Whitney	Boise	7/1/2023
Chuck Winder	Boise	6/30/2022

Carbon Sequestration Advisory Committee

2270 Old Penitentiary Road, Boise, ID 83712 (208) 332-8650 https://agri.idaho.gov

To quantify and verify carbon sequestration on agricultural and forest lands will enhance the ability of the state's agricultural and nonindustrial private forest landowners to participate in any system of carbon sequestration marketing or trading. Title 22, Chapter 52, *Idaho Code*.

Anthony Bennett	Boise	SAP
-----------------	-------	-----

Karl Bokenkamp	Boise	SAP
Claude Bruce	Payette	SAP
Don Buehler	Malad	SAP
Richard Furman	St. Maries	SAP
Brian Kummet	Lapwai	SAP
Thomas Lamar	Moscow	SAP
Paul Mann	Caldwell	SAP
Jodi Maynard	Moscow	SAP
Jacqueline McCloughan	Boise	SAP
Travis McLing	Idaho Falls	SAP
Sian Mooney	Boise	SAP
Brian Oakey	Boise	SAP
Jay O'Laughlin	Moscow	SAP
Randy Purser	Moore	SAP
Charlotte Reid	Firth	SAP
John Welhan	Pocatello	SAP
Dick Wittman	Culdesac	SAP

Catastrophic Health Care Cost Program (CAT Board)

3100 S Vista Ave #200, Boise, ID 83705 (208) 345-9126 www.idcounties.org

Administered by the Idaho Association of Counties, the "CAT Fund" is a re-insurance fund which uses state funds to support the county indigent program when healthcare costs exceed county guidelines. Title 57, Chapter 8, *Idaho Code*.

Roger Christensen	Bonneville County	12/1/2019
Mat Erpelding	Boise	CWT
Jim Guthrie	McCammon	CWT
Steve Harris	Meridian	CWT
David High	Boise	SAP
Dave Jeppesen	Boise	Ex Officio
Greg Johnson	Lewis County	12/1/2019
Maryanne Jordan	Boise	CWT
Bill Lasley	Power County	12/1/2020
Kent McClellan	Minidoka County	12/1/2020
Dan McDonald	Bonner County	12/1/2020
Rick Visser	Ada County	12/1/2020

Certified Shorthand Reporters Board, Idaho

700 W State Street, Boise, ID 83702 (208) 334-3233 https://ibol.idaho.gov

To help protect the public health, safety and welfare through the licensure and regulation of those who provide shorthand and reporting services in Idaho. Title 54, Chapter 31, *Idaho Code*.

Byrl Cinnamon	Hayden	7/1/2021
Susan G. Gambee	Boise	7/1/2020
Susan P. Israel	Ketchum	7/1/2020
Ryan Scott Lewis	Pocatello	7/1/2021
Darren B. Simpson	Blackfoot	7/1/2021

Cherry Commission, Idaho

118 N Second, PO Box 909, Parma, ID 83660 (208) 772-5111 www.idahocherries.com

To protect the public health; prevent fraudulent practices; provide the means for the development of markets; production research; and new product development and promotion of the cherry industry. Title 22, Chapter 37, *Idaho Code*.

Keith Green	Caldwell	7/1/2021
Kelly Henggeler	Fruitland	7/1/2021
Richard Lloyd Kincheloe	Caldwell	7/1/2020
Sally Megan Symms	Boise	7/1/2019
Everardo "Lalo" Gonzalez, Jr.	Caldwell	7/1/2019

Children at Risk Task Force

450 W State Street, 5th Floor, Boise, ID 83702 (208) 334-6618 https://idcartf.org

Dedicated to providing informed recommendations to the governor of the State of Idaho regarding the full scope of issues related to child abuse and neglect. Created by Executive Order No. 2006-30.

L

Tahna Barton	Twin Falls	4/1/2023
Jim Baugh	Boise	4/1/2022
Jennifer Bergin	Twin Falls	4/1/2023
V. Susan Bradford	Meridian	4/1/2022
Galen Carlson	Boise	4/1/2023

Stephen Clark	Salmon	4/1/2021
Sheila Sturgeon Freitas	Meridian	4/1/2022
JoAnn Gemar	Twin Falls	4/1/2023
Doug Giddings	White Bird	4/1/2022
Nadine McDonald	Grangeville	4/1/2022
Lisa Nordstrom	Boise	4/1/2020
Melissa Osen	Twin Falls	4/1/2023
Mark Rammell	Rexburg	4/1/2021
Jill Robertson	Pocatello	4/1/2022
Molly Vaughn	Boise	4/1/2023
Michelle Weir	Boise	4/1/2023

Children's Trust Fund Board

PO Box 2015, Boise, ID 83701-2015 (208) 386-9317 www.idahochildrenstrustfund.org

To reduce the occurrence of child abuse and neglect, and facilitate the exchange of information between groups concerned with families and children. Appointed by the governor. Tile 39, Chapter 60, *Idaho Code*.

Jill R. Andrus	Jerome	6/30/2022
Shannon Dunstan	Boise	SAP
Cheryl George	Boise	SAP
Janet Goodliffe	Rexburg	6/30/2022
Richard A. Jurvelin	Coeur d'Alene	6/30/2020
Sarah Leeds	Boise	6/30/2022
Amanda Pena	Boise	SAP
Jeanette S. Pinkham	Lapwai	6/30/2022
Brenda S. Stanley	Blackfoot	6/30/2020
Alex Zamora	Caldwell	6/30/2020

Chiropractic Physicians, Board of

700 W State Street, Boise, ID 83702 (208) 334-3233 https://ibol.idaho.gov

To help protect the public health, safety and welfare through the licensure and regulation of chiropractic physicians in Idaho. Title 54, Chapter 7, *Idaho Code*.

Shannon Gaertner-Ewing

Emmett

7/1/2020

Lynn A. Hansen	Declo	7/1/2020
Craig Manning	Twin Falls	7/1/2022
Herbert W. Oliver	Boise	7/1/2020
	VACANT	

Commission on Uniform State Laws

Secretary of State 700 W Jefferson, Room E 205, Boise, ID 83702 (208) 334-2300 https://sos.idaho.gov

To attend the national conference on uniform state laws; to report o the legislature an account of its transactions, and its advice and recommendations for legislation. Appointed by the governor. Title 67, Chapter 17, *Idaho Code*.

Michael Brassey	Boise	9/30/2021
Rex Blackburn	Boise	9/30/2021
Dale G. Higer	Boise	9/30/2021
David S. Jensen	Boise	9/30/2021

Contractors Board, Idaho

700 W State Street, Boise, ID 83702 (208) 334-3233 https://ibol.idaho.gov

To protect the public health, safety and welfare through the registration and regulation of those who provide contracting services in Idaho. Title 54, Chapter 52, *Idaho Code*.

Gary R. Bond	Twin Falls	7/1/2019
Justin (Jessee) Rosin	Boise	5/8/2023
David S. Shurtleff	Boise	2/6/2020
Todd B. Webb	Idaho Falls	7/1/2021
Rodney Underhill	Rathdrum	7/1/2020

Correction, State Board of

1299 N Orchard, Ste 110, PO Box 82720, Boise, ID 83720-0018 (208) 658-2000 https://idoc.idaho.gov

To administer the state penitentiary; to appoint a state board of pardons; and to supervise all person placed on probation or on parole. Appointed by the governor. Title 20, Chapter 2, Idaho *Code*.

David McClusky	Twin Falls	1/30/2025
----------------	------------	-----------

John D. Hayden, Jr.	Boise	1/30/2025
Karen Neill	Pocatello	1/1/2021

Council for Deaf and Hard of Hearing 7950 King Street, Suite 101, Boise, ID 83704 (208) 334-0879 https://cdhh.idaho.gov

Responsible for increasing awareness, advocate for equal access, provide information and referral, monitor consumer protection, recommend public policies and programs, conduct research, and submit reports to the Governor and policymakers. Title 67, Chapter 73, *Idaho Code*.

Joelynne Ball	Nampa	7/1/2021
Emilie Banasiak	Boise	7/1/2021
Steven Birkby	Meridian	7/1/2021
Gretchen Fors	Boise	7/1/2019
Heidi Jeffs	Nampa	7/1/2019
Marva Kubalik	Nampa	7/1/2021
Jacob Robison	Boise	7/1/2019
Kate E. Savage	Nampa	7/1/2020
David Wilding	Gooding	7/1/2019

Council on Domestic Violence and Victim Assistance

304 N 8th Street, Suite 140, Boise, ID 82702 (208) 332-1540 https://icdv.idaho.gov

To serve as an advisory body for state programs and services affecting victims of domestic violence. Appointed by the governor. Title 39, chapter 52, *Idaho Code*.

Alan Boehme	Pocatello	7/1/2020
Dan Bristol	Burley	7/1/2019
Doug Graves	Caldwell	7/1/2021
Len Humphries	St. Anthony	7/1/2021
Monica Morrison	Boise	7/1/2020
Sarah Swanson	Moscow	7/1/2021
Wesley Somerton	Post Falls	7/1/2020

Council on Indian Affairs, Idaho

Commission on Human Rights 317 W Main Street, Boise, ID 83735 (208) 334-2873

Monitors and reviews legislation and state policies that impact state/tribal relations; advises governor, legislature and state departments. Title 67, Chapter 40, *Idaho Code*.

Chris Abernathy	Pocatello	CWT
Neil Anderson	Blackfoot	CWT
Cherie Buckner-Webb	Boise	CWT
Jim Guthrie	Inkom	CWT
Bobbi-Jo Mueleman	Boise	SAP

Council on Suicide Prevention, Idaho

450 W State Street, 3rd Floor, Boise, ID 83702 (208) 334-4953 https://healthandwelfare.idaho.gov/families/suicidepreventionprogram

To oversee the implementation of the Idaho Suicide Prevention Plan, to ensure the continued relevance of the Plan by evaluating implementation and developing changes and new priorities to update the Plan, to be a proponent for suicide prevention in Idaho, and to prepare an annual report on Plan implementation for the Governor and Legislature.

Linda Hatzenbuehler	Pocatello	10/25/2020
Kim Kane	Boise	10/252020
Matt McCarter	Boise	10/25/2018
Matthew Olsen	Pocatello	10/25/2021
Pamela Oliason	Eagle	10/25/2019
Mary Pierce	Midvale	10/25/2020
Jeni Griffin	Idaho Falls	10/25/2020
Neva Santos	Eagle	10/25/2020
John Reusser	Boise	10/25/2019
Fred Martin	Boise	10/25/2018
Krissy Broncho	Pocatello	10/25/2020
Catherine Perusse	Sandpoint	10/25/2021
William Wilder	Boise	10/25/2021
Jeff Kirkman	Nampa	10/25/2021
Carmen Stanger-Barney	Boise	10/25/2021
Tobias Gopon	Boise	10/25/2019
Jessica Harris	Boise	10/25/2021

Credit Rating Enhancement Committee, Idaho

Idaho State Treasurer 700 W Jefferson, Suite E 110, Boise, ID 83702 (208)334-3900 https://sto.idaho.gov

Advises the Governor and the Legislature regarding policies and actions that enhance and preserve Idaho's credit rating and maintain the future availability of low cost capital financing.

Julie Ellsworth	Boise	CWT
Len Crosby	Post Falls	7/1/2019
David Fulkerson	Boise	SAP
Timothy D. Hill	Boise	7/1/2019
Gerald Hunter	Boise	7/1/2019
Richard Jackson		6/24/2021
Wayne Meuleman	Boise	7/1/2019
Chuck Winder	Boise	11/30/2020
Rick Youngblood	Nampa	11/30/2020

Criminal Justice Commission

PO Box 700, Meridian, ID 83680-0700 (208) 884-7160 https://icjc.idaho.gov

To provide policy-level direction and to promote efficient and effective use of resources, based on a data-driven approach and evidenced-based practices, for matters related to the state's criminal justice system.

Dave Jeppesen	Boise	SAP
Darrell Bolz	Caldwell	7/1/2021
Lisa Bostaph	Boise	7/1/2021
Grant Burgoyne	Boise	11/30/2020
James Cawthon	Boise	7/20/2019
Daniel Chadwick	Boise	SAP
Denton Darrington	Declo	7/1/2021
Elisha D. Figueroa	Eagle	SAP
Eric Fredericksen	Meridian	SAP
Margie Gonzalez	Caldwell	SAP
Dan Hall	Jerome	7/20/2019
Sharon Harrigfeld	Boise	SAP
Cassandra Jones	Boise	SAP

Kendra Knighten	Boise	SAP
Patti Anne Lodge	Huston	11/30/2020
Grant Loebs	Twin Falls	7/1/2019
Lynn Luker	Boise	11/30/2018
Matt McCarter	Boise	7/1/2019
Paul Panther	Nampa	SAP
Ralph Powell	Meridian	SAP
John Stegner	Moscow	7/1/2019
Sara B. Thomas	Meridian	SAP
Paul Wilde	Idaho Falls	7/20/2019
Melissa Wintrow	Boise	11/30/2018

Damage Prevention Board

1090 E Watertower Street, Suite 150, Meridian, ID 83642 (208) 334-3950 https://damageprevention.dbs.idaho.gov

To reduce damages to underground facilities and to promote safe excavation practices through education directed toward excavators, underground facility owners and the public at large. Title 55, Chapter 22, *Idaho Code*.

Jeanna Anderson	Meridian	7/1/2022
Robert Chandler	Coeur d'Alene	7/1/2019
Jeffrey Diehl	Boise	7/1/2020
Roy Ellis	Rigby	7/1/2020
Julie Maki	Boise	7/1/2022
Jerry Piper	Cambridge	7/1/2020
Vaughn Rasmussen	Georgetown	7/1/2020
Nichole Rush	Meridian	7/1/2019
Scott Spears	Boise	7/20/2020
Mark Van Slyke	Eagle	7/1/2019

Deaf and Blind, Idaho Bureau of Educational Services for The

1450 Main Street, Gooding, ID 83330 (208) 934-4457 https://www.iesdb.org

To provide supplemental educational services, early intervention/education, consultation, and transition support to families and local school districts throughout the state of Idaho. Title 33, Chapter 34, *Idaho Code*.

Kathleen Crowley	Boise	7/1/2020
------------------	-------	----------

Michael Gibson	Nampa	7/1/2019
Allison Gonzalez	Boise	7/1/2019
Jason Hillman	Nampa	7/1/2020
Ramona Lee	Boise	7/1/2019
Cathi Denise Pierson	Gooding	7/1/2019
William James Russell	Eagle	7/1/2019
Steven Stubbs	Boise	7/1/2020
Sherri Ybarra	Mountain Home	CWT

Deferred Compensation Committee

State Controller 700 W State Street, Boise, ID 83702 (208) 334-3100 https://sco.idaho.gov

Oversees administration of the deferred compensation program for enrolled state employees. Title 59, Chapter 5, *Idaho Code*.

Brian Kane	Boise	SAP
Lisa Mason	Boise	SAP
Brandon Woolf	Boise	CWT
Ben Ysursa	Boise	SAP

Intermountain Institute

Photo Courtesy of Idaho State Historical Society



Dentistry, Idaho Board of

350 N Ninth, Suite M-100, Boise ID 83702 (208) 334-2369 https://isbd.idaho.gov

To assure the public health, safety and welfare in the state of Idaho by the licensure and regulation of dentists and dental hygienists. Appointed by the governor. Title 54, Chapter 9, *Idaho Code*.

Carolyn Brammer	Meridian	2/1/2019
Nathan A. Catmull	Heyburn	2/1/2020
Brian R. Crawford	Pocatello	2/1/2024
Daniel B. Davidson	Dalton Gardens	2/1/2022
Spencer Lloyd	Caldwell	2/1/2021
Margaret Long Woodhouse	Pocatello	2/1/2021
Tina Gustaveson Wilson	Star	2/1/2021
Scott Alan Wright	Boise	2/1/2018

Denturitry, Idaho Board of

700 W State Street, Boise, ID 83702 (208) 334-3233 https://ibol.idaho.gov

To help protect the public health, safety and welfare through the licensure and regulation of those who provide prosthetic dental appliances and services to the public in Idaho. Title 54, Chapter 33, *Idaho Code*.

Richard Howell	Idaho Falls	1/1/2021
Sally C. Kane	Boise	5/14/2022
Jacqueline Mabrey	Hayden	1/1/2022
Pamela W. Miller	Nampa	1/1/2020

Developmental Disabilities Council

700 W State Street, 1st Floor, Boise, ID 83702-5868 (208) 334-2178 https://icdd.idaho.gov

To promote the capacity of people with developmental disabilities and their families to determine, access, and direct the services and/or support they need to live the lives they choose, and to build the communities ability to support their choices. Title 67, Chapter 67, *Idaho Code*.

James Baugh	Boise	7/1/2020
Ian Bott	Boise	7/1/2020

Art Evans	Nampa	7/1/2021
Korynne Donehey	Idaho Falls	7/1/2019
Julie Fodor	Moscow	7/1/2021
Rebekah Forster	Coeur d'Alene	7/1/2019
Holly Giglio	Ammon	7/1/2019
Nanna Hanchett	Boise	7/1/2021
Jacob Head	Rexburg	7/1/2020
Valerie Hurst	Boise	7/1/2021
Kristie Oakes	Rexburg	7/1/2020
Natali Pellens	Boise	7/1/2021
Emily Peterson	Kimberly	7/1/2019
Jessica Rachels	Ponderay	7/1/2019
Joe Raiden	Moscow	7/1/2019
Danielle Reff	Boise	7/1/2021
Carly Saxe	Eagle	7/1/2021
Charlie Silva	Boise	7/1/2020
Colleen Sisk	Hayden	7/1/2020
James Steed	Blackfoot	7/1/2021
Claudia Suastegui	Boise	7/1/2020
Jacqueline Watson	Boise	7/1/2019

Dormitory Housing Commission

To prepare, carryout, acquire, lease and operate dormitory housing projects. Appointed by the governor. Title 33, Cahpter 21, *Idaho Code*.

College of Southern Idaho

Grandstaff, Cally	Fairfield	4/8/2020
Michael Williams	Jerome	4/8/2019
Terry Winkle	Twin Falls	4/8/2021

College of Western Idaho

Keith Bird	Meridian	5/31/2018
Gerald Hunter	Boise	5/31/2020
Deborah A. Kling	Nampa	5/31/2019

North Idaho College

Michael "Mic" Armon	Coeur d'Alene	6/16/2020
John N. Marcheso	Coeur d'Alene	6/16/2021
Sandra E. Potano	Coeur d'Alene	6/16/2019

Drinking Water and Waste Water Professionals, Board of

700 W State Street, Boise, ID 83702 (208) 334-3233 https://ibol.idaho.gov

To help protect the public health, safety and welfare through the regulation of water and wastewater facility operators in Idaho. Title 54, Chapter 24, *Idaho Code*.

Jerri Henry	Boise	SAP
Daniel Messier	Coeur d'Alene	4/23/2021
Michale Parker	Moscow	4/23/2020
Michale Shepherd	Weiser	4/23/2021
Paul Sifford	Worley	4/23/2020
John Tippets	Meridian	SAP

Driving Businesses Licensure Board, State

700 W State Street, Boise, ID 83702 (208) 334-3233 https://ibol.idaho.gov

To help the public health, safety and welfare through the licensure and regulation of Driving Businesses. Chapter 54, Title 54, *Idaho Code*.

Theresa A. Bradford	Caldwell	7/1/2020
Robert M. Fenn	Boise	7/1/2021
Jared Hugh Haustveit	Meridian	7/1/2021
Faith Todd	Emmett	7/1/2020
C. Randal Willie	Malad City	7/1/2019

Economic Advisory Council, Idaho

700 W State Street, 2nd Floor, Boise, ID 83702 (208) 334-2470 https://commerce.idaho.gov

To advise the Governor and Idaho Commerce on goals and objectives that further economic development within the state. Appointed by the governor. Title 67, Chapter 47, *Idaho Code*.

John Craner	Burley	7/1/2021
Stephen F. Meyer	Hayden Lake	7/1/2021
Sandra E. Patano	Coeur d'Alene	7/1/2020
Rick G. Phillips	Pocatello	7/1/2020
David F. Wilson	Ketchum	7/1/2020
Robin Woods	Moscow	7/1/2020
Mark Steven Young	Idaho Falls	7/1/2020

Education, State Board of

650 W State Street, Room 307, Boise, ID 83702 (208) 334-2270 https://boardofed.idaho.gov

Responsible for the general supervision of the state educational institutions and public school system. Appointed by the governor. Title 67, Chapter 47, *Idaho Code*.

Emma Lou Atchley	Ashton	7/1/2020
Linda Clark	Boise	7/1/2020
Deborah Critchfiled	Oakley	7/1/2023
David John Hill	Boise	7/1/2020
Andrew Scoggin	Boise	7/1/2021
Donald J. Soltman	Rathdrum	7/1/2019
Richard D. Westerberg	Preston	7/1/2019
Sherri Ybarra	Mountain Home	CWT

Education Commission of the States

700 Broadway St #810, Denver CO 80203 (303) 299-3600 https://ecs.org

To provide a clearing house of information on matters relating to educational problems and how they are being met in different places throughout the nation, so that the executive and legislative branches of state government and of local communities may have ready access to the experience and records of the entire country, and so that both lay and professional groups in the field of education may have additional avenues for the sharing of experience and the interchange of ideas in the formation of public policy in education. Title 33, Chapter 41, *Idaho Code*.

Matt Freeman	Boise	SAP
Rod Gramer	Boise	SAP
Wendy Horman	Idaho Falls	SAP
Brad Little	Emmett	CWT
Dean Mortimer	Idaho Falls	SAP
Sherri Ybarra	Mountain Home	CWT

Electrical Board, Idaho

1090 E Watertower Street, Meridian, ID 83642 (208) 334-7142 https://dbs.idaho.gov

To license electrical contractors and examine and license journeymen and to make inspections of electrical installations. Title 54, Chapter 10, *Idaho Code*.

Gregory Lyle Eagy	Boise	7/1/2020
Todd Feusier	Rathdrum	7/1/2021
Joseph Harbacheck	Boise	7/1/2019
Jim Marchetti	Pocatello	7/1/2022
Dale Pippitt	Twin Falls	7/1/2019
Robert D. Scott	Boise	7/1/2019
Richard W. Stark	Meridian	7/1/2019
Jeff Wheeler	Idaho Falls	7/1/2022

Electronic Recording Commission

Secretary of State 700 W Jefferson, Room E 205, Boise, ID 83702 (208) 334-2300 https://sos.idaho.gov

Keeps the standards and practices of recorders in this state in harmony with the standards and practices of recording office in other jurisdictions. Title 31, Chapter 29, *Idaho Code*.

Alan Butcher	Boise	7/1/2021
Betty J. Dressen	Fruitland	7/1/2022
John Holt	Eagle	7/1/2019
Joseph W. Larsen	Burley	7/1/2019
Dianna Lords	Boise	7/1/2021
Abbie Dawn Mac	St. Anthony	7/1/2022
Christopher D. Rich	Boise	7/1/2021

Emergency Medical Services Physician Commission, Idaho

590 W Washington, Boise, ID 83720-0036 (208) 334-4000 https://healthandwelfare.idaho.gov

Responsible for establishing the EMS Clinical Standards, the EMS Scope of Practice, medical protocols, personnel responsibilities and duties, medical supervision of licensed EMS personnel, air medical services, ambulance services, and non-transport services that are licensed by the State of Idaho. Title 56, Chapter 10, *Idaho Code*.

Ian Butler-Hall	Boise	8/1/2021
Sandy Curtis	Pocatello	8/1/2020
James Joseph Karambay	Sandpoint	8/1/2020
Michael L. Lemon	Idaho Falls	8/1/2020
Ann Lima	Orofino	8/1/2021
Veronica Mitchell-Jones	Coeur d'Alene	8/1/2020

Terry O'Conner	Ketchum	8/1/2021
Kari Peterson	Boise	8/1/2021
Mark R. Urban	Boise	8/1/2021

Endowment Fund Investment Board, Idaho

816 W Bannock Street, Suite 301, Boise, ID 83702 (208) 334-3311 https://efib.idaho.gov

Established to manage investment of the proceeds generated by the endowment lands within the State of Idaho. Appointed by the governor. Title 57, Chapter 7, *Idaho Code*.

Jerry Aldape	Boise	4/11/2021
Neil Anderson	Blackfoot	4/11/2019
Warren Bakes	Hayden	4/11/2020
M. Dean Buffington	Boise	4/11/2019
Irving Littman	Boise	4/11/2021
Gary L. Mahn	Boise	4/11/2020
Richelle Sugiyama	Boise	4/11/2021
Thomas J. Wilford	Boise	4/11/2023
Charles "Chuck" Winder	Boise	4/11/2019

Energy Resources Authority, Idaho

1015 W Hays Street, Boise, ID 83702 (208) 344-6633 https://iera.info

To diversify and expand the state's economy through improvements in Idaho's electric generation and transmission infrastructure to allow the development or expansion of electric facilities in Idaho or the import of low-cost energy from other parts of the region. Title 67, Chapter 89, *Idaho Code*.

Michael P. Elliott	Eagle	7/1/2021
George Eskridge	Dover	7/1/2019
Randolph J. Hill	Eagle	7/1/2022
Daniel Kunz	Boise	7/1/2018
Mark Lliteras	Boise	7/1/2021
Michael "Mike" Mooney	Boise	7/1/2020
Travis "Bear" Prairie	Idaho Falls	7/1/2023

Environmental Quality, Board of

1410 N Hilton, Boise, ID 83706-1255 (208) 373-0465 https://deq.idaho.gov To protect human health and preserve the quality of Idaho's air, land, and water for use and enjoyment today and in the future. Created by the Environmental Protection and Health Act. Title 39, Chapter 1, Idaho Code.

Kevin C. Boling	Coeur d'Alene	7/1/2019
Mark Bowen	Boise	7/1/2022
Beth Elroy	Meridian	7/1/2020
Kermit Kiebert	Ponderay	7/1/2022
J. Randy MacMillan	Buhl	7/1/2019
Carol Mascarenas	Idaho Falls	7/1/2020
Nick Purdy	Picabo	7/1/2019

Examiners, Board of

State Controller 700 W State Street, 5th Floor, Boise, ID 83702 (208) 334-3100 https://sco.idaho.gov

Examines all claims against the state except salaries and compensation fixed by law and ordinary operations of state government for which appropriations have been made. Idaho Constitution Article IV, Section 18: title 67, Chapters 10 and 20, Idaho Code.

Lawerence Denney	Midvale	CWT
Brad Little	Emmett	CWT
Lawrence Wasden	Nampa	CWT
Brandon Woolf	Boise	CWT

Examiners of Nursing Home Administrators, Board of

700 W State Street, Boise, ID 83702 (208) 334-3233 https://ibol.idaho.gov

To help protect the health, safety and welfare of the public through the licensure and regulation of nursing home administrators in Idaho. Title 54, Chapter 16, Idaho Code.

Cathy Hart	Star	7/1/2020
Mary Elizabeth Leonard	Boise	7/1/2019
Zendi Meharry	Emmett	7/1/2019
Joshua Thompson	Pocatello	7/1/2021
John Williams	Malad	7/1/2020

Examiners of Residential Care Facility Administrators, Board of

700 W State Street, Boise ID 83702 (208) 334-3233 https://ibol.idaho.gov

To help protect the public health, safety and welfare through the licensure and regulation of residential care facility administrators in Idaho. Title 54, Chapter 42, *Idaho Code*.

Heidi Brough Nye	Nampa	7/1/2020
Kristen E. Hyde	Star	7/1/2020
Natalie Nathan	Garden City	7/1/2019
Linda Simon	Boise	7/1/2021
Ann F. Wheeler	American Falls	7/1/2021

Fish and Game Commission, Idaho

600 S Walnut Street, Boise, ID 83712 (208) 334-5159 http://idfg.idaho.gov

To supervise the Department of Fish and Game; establish regulations and other needed controls on fishing, hunting, trapping and management of wildlife in line with the state's wildlife policy; approve department budgets for submission to the legislature; hold public hearings and make decisions on the management of the state's wildlife. Appointed by the governor. Title 36, Chapter 1, *Idaho Code*.

Derick Attebury	Idaho Falls	6/30/2019
Daniel Blanco	Moscow	6/30/2019
Gregory Cameron	Rupert	6/30/2020
Lane Clezie	Pocatello	6/30/2020
Brad Corkill	Cataldo	6/30/2020
Jerry Meyers	North Fork	6/30/2020
Tim Murphy	Boise	6/30/2022

Factory Built Structures Advisory Board

1090 E Watertower Street, Suite 150, Meridian, ID 83642 (208) 334-3950 https://dbs.idaho.gov

To advise the director of Labor and Industrial Services in the administration and enforcement of manufactured home dealers and brokers licensing. Appointed by the governor. Tile 44, Chapter 21, *Idaho Code*.

Markus Alley	Eagle	7/1/2021
Jeff Chrisman	Boise	7/1/2021

Kenna Draper	Boise	7/1/2020
Michael Hampton	Boise	7/1/2019
Michael Jensen	Caldwell	7/1/2021
Brian Mattson	Blackfoot	7/1/2019
Spencer McLean	Boise	7/1/2020
Kenneth Roche	Boise	7/1/2019

Food Quality Assurance Institute, Idaho

315 Falls Avenue, Twin Falls, ID 83301 (208) 732-5325

To oversee the management and operation of the Idaho Food Quality Assurance Laboratory in Twin Falls and to support Idaho agriculture. Appointed by the governor. Title 67, Chapter 83, *Idaho Code*.

Celia Gould	Boise	SAP
Kelly Henggeler	Fruitland	7/1/2020
Wayne Hurst	Burley	7/1/2022
Frank Muir	Boise	7/1/2022
Robert Naerebout	Twin Falls	7/1/2020
Heidi Adams Campbell	Twin Falls	7/1/2019
Sally Symms Gottschall	Boise	7/1/2020
Barry Pate	File	7/1/2020
Dell Ray Winegar	Fruitland	7/1/2022

Forest Products Commission

350 N 9th Street, Suite 102, Boise, ID 83702 (208) 334-3292 https://idahoforests.org

To promote the economic and environmental welfare of the state by providing a means for the collection and dissemination of information regarding the management of the state's public and private forest lands and the forest products industry. Appointed by the governor. Tile 38, chapter 15, *Idaho Code*.

Michael D. Boeck	Sandpoint	7/1/2019
Jack A. Buell	St. Maries	7/1/2021
Dennis Becker	Moscow	SAP
Laura Michele Johnson	Eagle	SAP
Shawn Keough	Coeur d'Alene	SAP
Mark Mahon	Council	7/1/2021
Dustin Miller	Boise	SAP

Cheryl Probert	Kamiah	SAP
Jake Reynolds	Boise	SAP
Jesse Short	Lewiston	7/1/2019
Trevor Stone	Lewiston	7/1/2021

Genetic Counselor Licensing Board

700 W State Street, Boise, ID 83702 (208) 334-3233 https://ibol.idaho.gov

To protect the health, safety, and welfare of the public through the licensure and regulation of genetic counselors. Appointed by the governor. Title 54, Chapter 56, *Idaho Code*.

Thomas Beck	Boise	7/1/2021
Jennifer Eichmeyer	Boise	7/1/2020
Heather Hussey-Johnson	Boise	7/1/2019
Jack Zarybnisky	Boise	7/1/2019

Grape Growers and Wine Producers Commission

117 N 9th Avenue, Suite 2, Caldwell, ID 83606 (208) 455-8354 https://idahowines.org

To encourage the planting and development of native vineyards and the production of wine. Appointed by the governor. Title 54, Chapter 36, *Idaho Code*.

Jacob Joseph Cragin	Caldwell	7/1/2021
Gregory Koenig	Boise	7/1/2020
Crystal Dawn Potter	Garden City	7/1/2020
Earl Sullivan	Hidden Springs	7/1/2019
Mike Williamson	Caldwell	7/1/2021

Hazardous Waste Facility Siting License Application Review Panel

1410 N Hilton, Boise, ID 83706 (208) 373-0458

https://www.deq.idaho.gov

To insure public input in the licensing process and to recommend to the director conditions which should be included in the siting license. Title 39, Chapter 58, *Idaho Code*.

Suzanne Budge	Boise	3/6/2021
Jay Kunze	Pocatello	3/6/2021
Mark P. VonLindern	Lewiston	3/6/2021

Health and Welfare, State Board of

450 W State Street, Boise, ID 83702 (208) 334-5500 https://healthandwelfare.idaho.gov

To formulate overall rules and regulations for the Department of Health and Welfare and to advise its director. Appointed by the governor. Title 39, Chapter 1, *Idaho Code*.

James V. Giuffre	Boise	2/13/2023
Linda Hatzenbuehler	Pocatello	2/13/2023
Wendy Jaquet	Ketchum	1/1/2021
David Jeppesen	Boise	SAP
Darrell Kerby	Bonners Ferry	2/12/2023
Fred Martin	Boise	CWT
Timothy Rarick	Rexburg	1/1/2021
Sara Stover	Boise	SAP
Tom Stroschein	Moscow	1/7/2021
Fred Wood	Burley	CWT

Health Facilities Authority, Idaho

1087 W River Street, Suite 250, Boise, ID 83707 (208) 342-8772 https://www.idhfa.org

To improve the health, welfare and living conditions of the people of Idaho through adequate medical care and health facilities. Appointed by the governor. Title 39, Chapter 14, *Idaho Code*.

Sean J. Coletti	Ammon	7/1/2023
John Katovich	St. Maries	7/1/2019
Tom Katsilometes	Meridian	7/1/2019
Ruth Keeth	Boise	7/1/2020
B.J. Swanson	Troy	7/1/2021
Michael P. Wilson	Coeur d'Alene	7/1/2023
Thomas Zabala	Boise	7/1/2022

Health Insurance Exchange Board, Idaho

https://www.yourhealthidaho.org

To establish a state-created, market driven health insurance exchange that will facilitate the selection and purchase of individual and employer health insurance plans. Title 42, Chapter 61, *Idaho Code*.

Russ Barron	Emmett	SAP
Dean Cameron	Rupert	SAP
Sage Dixon	Ponderay	CWT
Greg Donaca	Boise	4/10/2021
Jerry Roy Edgington	Boise	4/10/2021
Matt Erpelding	Boise	CWT
Hyatt Erstad	Boise	4/10/2021
Janice E. Fulkerson	Meridian	4/10/2021
Heidi Hart	Boise	
Margaret Henbest	Boise	4/10/2021
David J. Jeppesen	Eagle	4/10/2021
John Livingston	Boise	4/10/2021
Carolyn Lodge		
Fernando Veloz	Meridian	4/10/2021
Jim Rice	Caldwell	CWT
John Rusche	Lewiston	4/10/2020
Kevin Coyne Settles	Boise	4/10/2021
Tom Shores	Boise	4/10/2021
Karen Vauk	Boise	4/10/2021
Stephen Weeg	Pocatello	4/10/2021
Paul Zurlo	Boise	



Chesterfield Meeting House

Photo Courtesy of Idaho State Historical Society

Health Quality Planning Commission

450 W State Street, Boise, ID 83702 (208) 334-5500 https://healthandwelfare.idaho.gov

To promote improved quality of care and improved health outcomes through investment in health information technology and in-patient safety and quality initiatives in the state of Idaho. Appointed by the governor. Title 56, Chapter 10, *Idaho Code*.

Angela L. Beauchaine	Boise	7/1/2021
Kenneth Bramwell	Boise	7/1/2019
Charles Davis	Boise	7/1/2021
Tim Dunnagan	Boise	7/1/2021
Ted Epperly	Meridian	7/1/2021
Barton Fred Hill	Boise	7/1/2020
Margaret Henbest	Boise	7/1/2020
Daniel Louis Meltzer	Boise	7/1/2020
Patricia L. Richesin	Athol	7/1/2020
John Rusche	Lewiston	7/1/2021

Heating, Ventilation and Air Conditioning Board, Idaho

1090 E Watertower Street, Meridian, ID 83642 (208)334-3950 https://dbs.idaho.gov

To administer and supervise the design, construction and installation, improvement, extension and alteration of heating, ventilation and air conditioning systems in all

Beardmore Block

Photo Courtesy of Idaho State Historical Society



buildings, residences and structures in the state. Appointed by the governor. Title 54, Chapter 50, *Idaho Code*.

William Carter	Boise	5/8/2021
Garret Christoffersen	Idaho Falls	5/8/2021
Mark Ferm	Boise	5/8/2021
Randy A. Hart	Nampa	5/8/2019
Bill Hatch	Rigby	5/8/2020
Ted Sermon	Idaho Falls	5/8/2019
Judy Van Cleave	Boise	5/8/2020

Hispanic Affairs, Commission on

304 N 8th Street, Suite 236, Boise, ID 83702 (208) 334-3776 https://icha.idaho.gov

Working toward economic, educational, and social equality, the Commission identifies and monitors programs and legislation, and researches problems and issues facing Idaho's Hispanic community. The Commission identifies solutions and provides recommendations to the governor, legislature, and other organizations concerning issues facing the State's Hispanic population. Appointed by the governor. Title 67, Chapter 72, *Idaho Code*.

Juan Alvarez	Idaho Falls	7/1/2019
Erika L. Allen	Lewiston	7/1/2021
Raquel Romero Arenz	Twin Falls	7/1/2020
Mauricio Cardona	Sagle	7/1/2022
Ivan Castillo-Teran	Nampa	7/1/2021
Brooke Green	Boise	11/30/2020

Historical Records Advisory Board, State

2205 E Old Penitentiary Road, Boise, ID 83712 (208) 514-2321 https://history.idaho.gov

To consider historical records planning and to encourage preservation of historical records. Appointed by the governor. The board is authorized under Federal regulations governing the National Historical Publications and Records Commission (36 CFR Chapter 12) and 44 U.S.C. Chapter 25.

Jeffrey Bryant	Boise	10/20/2019
Debbie Geyer	Caldwell	10/20/2021
David Matte	Boise	10/20/2019
Jim Riley	Boise	10/20/2019

Wendy Scott	Twin Falls	12/31/2020
Jennifer Stevens	Boise	10/20/2019
Mackenzie Stone	Boise	10/20/2020

Honey Commission, Idaho

55 SW 5th Avenue, Suite 100, Meridian, ID 83642 (208) 888-0988 https://agri.idaho.gov

To plan and conduct a campaign for honey and honey byproduct advertising, publicity, merchandising, sales promotion and research. Appointed by the governor. Title 22, Chapter 28, *Idaho Code*.

Celia Gould	Boise	SAP	
Benjamin Kelly	Meridian	SAP	
Jay Miller	Blackfoot	6/30/2021	
Daniel Mudd	Salmon	6/30/2019	
Phil Puckett	Kamiah	6/30/2020	
Rick Waitley	Meridian	SAP	

Horse Board, Idaho

PO Box 140446, Garden City, ID 83714 www.idahohorseboard.com

To further the interests of horsemen in areas such as breeding, racing, competitive events, trail and pleasure riding in the state of Idaho. Appointed by the governor. Title 25, Chapter 25, *Idaho Code*.

Connie Blayney	Caldwell	7/1/2021
A. Mark Brown	American Falls	7/1/2019
Charlene Cooper	Caldwell	7/1/2019
Kimberly Stanger Kvamme	Idaho Falls	7/1/2020
Annalucy Keller	Pocatello	7/1/2021
Harry "Tosch" Keshian	Star	7/1/2021
Edward McNelis	Nampa	7/1/2020

Housing and Finance Association, Idaho

565 W Myrtle Street, Boise, ID 83707 (208) 331- 4889 https://www.ihfa.org

To coordinate between private enterprise and state and local government, housing for low income families. Appointed by the governor. Title 67, Chapter 62, *Idaho Code*.

Darlene M. Bramon	Eagle	7/1/2020
Ralph G. Cottle	Pocatello	7/1/2022
Mark P. Dunham	Boise	7/1/2020
John Insinger	Boise	7/1/2020
Steven R. Keep	Boise	7/1/2022
Jeff Nesset	Lewiston	7/1/2022
Nancy Vannorsdel	Eagle	7/1/2020

Humanities Council, Idaho

217 W State Street, Boise, ID 83702 (208) 345-5346 https://www.idahohumanities.org

Dedicated to serving Idaho citizens by promoting greater public awareness, appreciation, and understanding of the humanities.

Trent Clark	Soda Springs	10/31/2019
Susan F. Gibson	Boise	10/31/2019
Jo Ann K. Nelson	Coeur d'Alene	10/31/2019
John M. Ysursa	Boise	10/31/2019

Human Rights, Idaho Commission on

317 W Main Street, Suite 400, Boise, ID 83702 (208) 334-2873 https://humanrights.idaho.gov

To provide for execution within the state policies embodied in the federal Civil Rights Act of 1964. To secure for all individuals within the state freedom from discrimination because of race, color, religion, national origin, or sex. To investigate complaints by any person claiming to be aggrieved by a discriminatory practice. Appointed by the governor. Tile 67, Chapter 59, *Idaho Code*.

Katie Brodie	Hayden Lake	7/1/2020
Daniel Cravens	Blackfoot	7/1/2020
Hyrum Erickson	Rexburg	7/1/2020
Paul Jagosh	Boise	7/1/2021
Joe McNeal	Mountain Home	7/1/2021
Megan Ronk	Meridian	7/1/2019
Brian Scigliano	Boise	7/1/2019
Kevin Settles	Boise	7/1/2021
Estella O. Zamora	Caldwell	7/1/2019

Idaho Code Commission

Secretary of State 700 W Jefferson, Room E 205, Boise, ID 83702 (208) 334-2300 https://sos.idaho.gov

To keep current so far as practicable, a compilation known as the *Idaho Code*. Appointed by the governor. Title 73, Chapter 2, *Idaho Code*.

R. Daniel Bowen	Boise	12/1/2020
Lawerence Denney	Midvale	Ex-officio Secretary
Andrew Paul Doman	St. Maries	12/1/2024
Jill Holinka	Boise	12/1/2022

Idaho Global Entrepreneurial Mission Council (IGEM)

https://igem.idaho.gov

To advance the program's overall goal of economic through investments in technological advancements and innovation. Appointed by the governor. Title 67, Chapter 47.

Paul Amador	Coeur d'Alene	SAP
Kelly Anthon	Burley	SAP
Noël Bakhtian	Idaho Falls	SAP
Harold Blackman	Boise	SAP
William Gilbert, Jr.	Boise	SAP
Von Hansen	Eagle	SAP
David Hill	Boise	SAP
Janet Nelson	Moscow	SAP
Rick Stott	Meridian	SAP
Michael Wilson	Coeur d'Alene	SAP

Independent Living Council, Idaho State

380 S 4th Street, Suite 102, Boise, ID 83702 (208) 334-3800 https://silc.idaho.gov

To promote the independent living philosophy for all Idahoans with disabilities: choice, self-determination and access for all. Appointed by the governor. Title 56, Chapter 12, *Idaho Code*.

Steve Achabal	Boise	SAP
Eric Bjork	Boise	5/28/2020
Shilo Blackburn	Pocatello	5/6/2022

Jane Donnellan	Boise	SAP
Melva Heinrich	Twin Falls	5/28/2018
Roger Howard	Boise	5/28/2019
Rick Huber	Rupert	5/28/2019
Maxwell Hudson	Boise	5/28/2019
Elizabeth Kriete	Caldwell	SAP
Ray Lockary	Boise	5/28/2020
Angela McDonald	Post Falls	5/28/2019
Denise Myler	Ammon	5/28/2019
Molly Pollastrini		
Mike G. Smith	Moscow	5/28/2019
Judy Taylor	Boise	SAP

Industrial Commission, Idaho

317 Main Street, Boise, ID 83702 (208) 334-6000 https://iic.idaho.gov

To fairly administer the Idaho Workers' Compensation Law. Appointed by the governor. Title 72, Chapter 7.

Thomas P. Baskin	Boise	1/13/2021
R.D. Maynard	Meridian	1/13/2023
Aaron White	Meridian	1/13/2023

Infant Toddler Coordinating Council

450 W State Street, Boise, ID 83702 (208) 334-5500 https://healthandwelfare.idaho.gov

To advise, assist and collaborate to build capacity within families through the provision of quality early intervention services.

David Allen	Rexburg	9/1/2021
Cindy Brock	Emmett	9/1/2023
Christy Cronheim	Boise	9/1/2023
Charlene Davis	Boise	9/1/2020
Shannon Dunstan	Boise	9/1/2023
Mary Gauthier	Payette	9/1/2021
Hillary Haro	Boise	9/1/2021
Carrie Hull	Sagle	9/01/2021

Teresa F. Kross	Boise	9/1/2021
Angela Lindig	Boise	9/1/2021
Paula June Mason	Gooding	9/1/2020
Kathryn McGill	Boise	9/1/2023
Ellen Neff	Twin Falls	9/1/2020
Judith Neil	Boise	9/1/2020
Suzanne Marie Peck	Caldwell	9/1/2021
Emily Peterson	Kimberly	9/1/2021
Ericka Rupp	Boise	9/1/2021
Omar Shamim	Meridian	9/1/2020
Mechelle Wilson	Eagle	9/1/2020

Insurance Fund Board, State

1215 W State Street, Boise, ID 83702 (208) 332-2200 https://www.idahosif.org

To assure that the State Insurance Fund is run as an efficient insurance company, remains actuarially sound, and maintains public purposes for which the State Insurance Fund was created. Appointed by the governor. Title 72, Chapter 9, *Idaho Code*.

Max C. Black	Boise	4/3/2022
Terry Gestrin	Donnelly	12/01/2020
Rod Higgins	Eagle	4/3/2020
Todd Lakey	Nampa	4/30/2020
Steve Landon	Chubbuck	4/30/2020

Judicial Council

PO Box 1397, Boise, ID 83701 (208) 334-2253 https://judicialcouncil.idaho.gov

To conduct studies for the improvement of administration of justice; make reports to the Supreme Court and legislature, recommend the removal, discipline and retirement of judicial officers and such other duties as assigned by law. Title 1, Chapter 21, *Idaho Code*.

Lamont Berecz	Cascade	7/1/2024
Roger Burdick	Boise	CWT
Jeff Brudie	Lewiston	7/1/2024
Elizabeth "Liz" Susan Chavez	Lewiston	7/1/2023
Reed Larsen	Pocatello	6/30/2021
J. Philip Reberger	Boise	7/1/2021

Kathy Simpson	Idaho Falls	6/30/2019
Bruce Owens	Hayden	6/30/2023

Juvenile Corrections, Board of

954 W Jefferson, Boise, ID 83702 (208) 334-5100 https://idjc.idaho.gov

To advise the governor and the department director on fiscal, policy, and administrative matters concerning Idaho's juvenile correctional system. Appointed by the governor. Title 20, Chapter 5, *Idaho Code*.

Barry M. Black	Coeur d'Alene	12/31/2021
Denton C. Darrington	Declo	12/31/2023
Steven Jett	Greenleaf	12/31/2019
Patti Anne Lodge	Huston	CWT
Thomas Dayley	Boise	CWT

Juvenile Justice Commission

400 N 10th Street, 2nd Floor, Boise, ID 83702 (208) 334-5100 https://ijjc.idaho.gov

To develop the state's three-year Juvenile Justice Plan and to review the federal grant fund applications from the districts. To perform such other duties that the Juvenile Justice and Delinquency Prevention Act requires to be performed by the advisory group referenced in Title 42, Section 5633(a)(3), *U.S. Code*.

Denise J. Blevins	Moscow	7/1/2020
Darrell Bolz	Caldwell	7/1/2020
Stacy Sharp Brown	Bonners Ferry	7/1/2021
Darin Brent Burrell	Rexburg	7/1/2020
Kyle D. Fisher	Kimberly	7/1/2020
Mark Alan Ingram	Shoshone	7/1/2020
Nancy Lopez	Shelley	7/1/2020
Aide Samantha Moore	Garden City	12/14/2020
Lorin Nielsen	Arimo	7/1/2020
Matthew B. Olsen	Pocatello	7/1/2020
Dayo Onanubosi	Nampa	7/1/2021
David E. Peters	Blackfoot	7/1/2020
Andrew R. Rodriguez	Nampa	7/1/2020
Natella Irene Shaw	Owyhee	12/14/2020

Abigail Lynn Solomon	Kimberly	7/1/2021
Korey Solomon	Kimberly	7/1/2020
William W. Thompson	Moscow	7/1/2021

Lake Pend Oreille Basin Commission

1224 Washington Avenue, Suite 101, Sandpoint, ID 83864 (208) 263-5310


Charged with studying, investigating, and selecting ways and means of controlling the water quality and water quantity as they relate to waters of Lake Pend Oreille, Pend Oreille River, Priest Lake and Priest River for the communities' interests and the interests of the State of Idaho and for the survival of the native species fish contiguous to the Pend Oreille/Priest River.

Brent Baker	Athol	7/24/2020
Marc Brinkmeyer	Sandpoint	7/24/2020
Karen Cathey	US Fish & Wildlife Services	
Darrell Early	Boise	7/24/2020
Ford Elsaesser	Priest River	7/24/2021
Craig Hill	Priest Lake	7/24/2022
Linda Mitchell	Sagle	7/24/2021
Kate Wilson	Montana	SAP



Potlatch Depot

Photo Courtesy of Idaho State Historical Society



Old Idaho State Penitentiary

Photo courtesy of Laura Weston



Lemhi County Courthouse

Photo Courtesy of Idaho State Historical Society

Land Board, State

300 N 6th Street, Boise, ID 83702 (208) 334-0200 https://www.idl.idaho.gov

To professionally and prudently manage Idaho's endowment assets to maximize long-term financial returns to public schools and other trust beneficiaries and to provide professional assistance to the citizens of Idaho to use, protect and sustain their natural resources. State Constitution, Article IX, Sections 7 and 8: Title 58, Chapter 1, *Idaho Code*.

Lawerence Denney	Midvale	CWT
Brad Little	Emmett	CWT
Lawrence Wasden	Nampa	CWT
Brandon Woolf	Boise	CWT
Sherri Ybarra	Mountain Home	CWT

Landscape Architects, Idaho Board of

700 W State Street, Boise, ID 83702 (208) 334-3233 http://ibol.idaho.gov

To help safeguard human health and property, and to promote the public welfare through the licensure and regulation of landscape architects in Idaho. Appointed by the governor. Title 54, Chapter 30, *Idaho Code*.

Jon F. Breckon	Boise	7/1/2020
Bryce Olberding	Coeur d'Alene	7/1/2023
James Opdahl	Payette	7/1/2022

Lava Hot Springs Foundation

PO Box 669, Lava Hot Springs, ID 83246 (208) 776-5221 https://lavahotsprings.com

To have a general supervision of all personal property and the lands and property of the state situated within and near Lava Hot Springs. Appointed by the governor. Title 67, Chapter 44, *Idaho Code*.

Irene "Cookie" Bergendorf	Lava Hot Springs	5/1/2019
C. Kelly Pearce	Boise	5/1/2023
Shawnae Hamilton Somsen	Wayan	5/1/2020
Gradyn D. Staley	Inkom	5/1/2018
Lisa Wood	Pocatello	5/1/2019

Legislative Compensation Committee

Legislative Services, PO Box 83720, Boise, ID 83720-0054 (208) 334-2475 https://legislature.idaho.gov

To set the rate of compensation and allowable expenses of legislators. Three members are appointed by the governor. Title 67, Chapter 4, *Idaho Code*.

Bill Daniels	Boise	6/30/2019
John Goedde	Coeur d'Alene	6/30/2022
Dennis Johnson	Boise	6/30/2022
Reed Larsen	Pocatello	6/30/2022
Bruce Newcomb	Boise	6/30/2022
Eva Gay Yost	Meridian	6/30/2021

Lewis and Clark Trail Committee, Idaho

112 W 4th Street, Moscow, ID 83843 (208) 882-1504 https://history.idaho.gov

To promote public awareness of the historical significance of the Lewis and Clark Expedition and encourage the development and protection of historical sites and outdoor recreational resources along the Lewis and Clark Trail. Appointed by the governor. Title 67, Chapter 86, *Idaho Code*.

Hope Ann Benedict	Salmon	SAP
Charles Chase	Lewiston	SAP
Dax Chizum	Boise	SAP
James R. Fazio	Moscow	SAP
Brian Miller	Boise	SAP
Allen Pinkham	Lenore	SAP
Patricia Rathman	Moscow	SAP
Robert Russell	Salmon	SAP
Anne Schorzman	Boise	SAP
Stephan Matz	Coeur d'Alene	SAP

Leadership In Nuclear Energy Commission (LINE)

Office of the Governor PO Box 83720, Boise, ID 83720 https://line.idaho.gov

The LINE Commission make recommendations to the governor on policies and actions of the state of Idaho to support and enhance the long-term viability and mission of the Idaho

National Laboratory and other nuclear industries in Idaho. Appointed by the governor. By Executive Order.

Doul Arrington	Boise	SAP
Paul Arrington		
Noël Bakhtian	Idaho Falls	SAP
Scott Bedke	Oakley	SAP
Harold Blackman	Boise	SAP
Rose Bernal	Butte County	SAP
Rebecca Casper	Idaho Falls	SAP
John Catburn	Boise	SAP
John Grossenbacher		SAP
Wendy Horman	Idaho Falls	SAP
Fred Hughes	Iona	SAP
Tom Kealey	Boise	SAP
Steve Laflin	Idaho Falls	SAP
Janice McGeachin	Idaho Falls	CWT
Bobbi-Jo Meuleman	Boise	SAP
Janet Nelson	Moscow	SAP
Mark Nye	Pocatello	SAP
Mark Peters	Idaho Falls	SAP
Scott Snyder	Pocatello	SAP
Daniel Stone	Pocatello	SAP
John Tippets	Meridian	SAP
Lawrence Wasden	Boise	CWT
Joe Wismann	Boise	SAP
Jim Woodward	Sagle	SAP
Brian Wonderlich	Boise	SAP

Liquefied Petroleum Gas Safety Board, Idaho

700 W State Street, Boise, ID 83702 (208) 334-3233 https://ibol.idaho.gov

To help protect the public health, safety and welfare through the licensure and regulation of LPG dealers and facilities in Idaho. Appointed by the governor. Title 54, Chapter 53, *Idaho Code*.

Tom C. Daniels	Kimberly	7/1/2020
Richard B. Davies	Nampa	7/1/2021
Ben Estes	Pocatello	4/1/2021

Rick J. Harris	Rexburg	7/1/2022
Larry L. Simms	Post Falls	7/1/2019

Lottery Commission, Idaho 1199 Shoreline Lane, Suite 100, Boise, ID 83702 (208) 334-2600 https://www.idaholottery.com

To establish goals and objectives for the state lottery to generate revenue for the state. Appointed by the governor. Title 67, Chapter 74, *Idaho Code*.

Grant Brackebusch	Silverton	1/1/2021
William Craig Corbett	Grace	1/1/2020
Melville W. Fisher II	Garden City	1/1/2023
Susan D. Kerrick	Lewiston	1/1/2019
Gary Glenn Michael	Boise	1/1/2022

Massage Therapy, Board of

700 W State Street, Boise, ID 83702 (208) 334-3233 https://ibol.idaho.gov

To protect the health, safety, and welfare of the public through the licensure and regulation of massage therapists. Appointed by the governor. Title 40, Chapter 40, *Idaho Code*.

Marcia Gary	Kuna	7/1/2020
Riki Nagle-Ker	Idaho Falls	7/1/2021
Justin Kobbe Solace	Boise	7/1/2019
Carla A. Steen	Idaho Falls	7/1/2019
Mary Jo White	Post Falls	7/1/2020

Medal of Honor Commission

Office of the Governor PO Box 83702, Boise, ID 83720-0034 (208) 334-4155 www.medalofhonor.idaho.gov

To provide for awarding the medal of honor, to provide for posthumous awards, and to set forth the design of the medal and rules establishing the qualifications for the Idaho law enforcement and firefighting medal of honor and the governing protocol.

Wayne Denny	Boise	7/1/2021
Dennis Doan	Boise	7/1/2020
Louis Hougaard	Boise	7/1/2023

Brad E. Johnson	Boise	7/1/2023
Jeff Lavey	Boise	7/1/2020
Bart May	Dubois	7/1/2020
Tim Miller	Twin Falls	7/1/2020
Bryan Taylor	Caldwell	7/1/2020
Lawrence G. Wasden	Boise	CWT

Medicine, Idaho Board of

Logger Creek Plaza 345 W Bobwhite Court, Suite 150 Boise, ID 83706 https://bom.idaho.gov

To protect the general public through the regulation of physicians and surgeons. Appointed by the governor. Title 54, Chapter 18, *Idaho Code*.

John B. Brown III	Moscow	3/17/2019
Julia K. Bouchard	Boise	3/17/2023
Michele Sherrer Chadwick	Emmett	7/1/2020
Erich W. Garland	Idaho Falls	3/17/2021
Mark Grajcar	Meridian	3/17/2019
Steven Malek	Post Falls	7/1/2021
David McClusky III	Ketchum	3/17/2023
Kedrick Wills	Meridian	SAP
Erwin Sonnenberg	Boise	7/1/2020
Kathleen Sutherland	Boise	3/17/2019

Midwifery, Board of

700 W State Street, Boise, ID 83702 (208) 334-3233 https://ibol.idaho.gov

To help protect the public health, safety and welfare through the licensure and regulation of midwives in Idaho. Appointed by the governor. Title 54, Chapter 55, *Idaho Code*.

Barbara N. Rawlings	Bonners Ferry	7/1/2019
Carol Johnson	Boise	7/1/2022
Valerie J. Hall	Ammon	7/1/2023
Clarence W. Blea	Boise	7/1/2021
Amy B. Redman	Athol	7/1/2020

Military Advocacy Commission, Idaho (IMAC)

Office of the Governor PO Box 83720, Boise, ID 83720 (208) 334-2100 https://gov.idaho.gov

To advocate for Department of Defense platforms in Idaho; encourage, support, and facilitate collaboration toward improving public awareness, operational viability, and functionality of military installations both existing and proposed; and form subcommittees to leverage the strengths, functionalities, and operational advantages of military installations in Idaho.

David E. Bergh	Mountain Home	SAP
David H. Bieter	Boise	SAP
Rebecca L. Hupp	Boise	SAP
Clark Kauffman	Filer	11/30/2018
Tod Lakey	Nampa	11/30/2018
Brad Little	Emmett	CWT
Lori Otter	Star	SAP
Randall Mark Schmidt	Garden City	SAP
William Shawver	Eagle	SAP
Bruce T. Wright	Nampa	SAP

Mint Commission, Idaho

55 SW Fifth Avenue, Ste 100, Meridian, ID 83642 (208) 888-0988 www.idahomint.org

Sets standards and funds plant and bio-technology research to benefit the mint industry. Elected by the Mint Growers. Title 22, Chapter 38, *Idaho Code*.

Tony Weitz	Caldwell	2019
Paul Rasgorshek	Nampa	2020
Cleo Miller	Nampa	2020
Leland Earnest	Nampa	2021
Sid Naito	Nampa	2021
J.P. Lete	Caldwell	2020

Morticians, State Board of

700 W State Street, Boise, ID 83702 (208) 334-3233 https://ibol.idaho.gov

To help protect the health, safety and welfare of the public through the licensure and

regulation of the facilities and those who provide mortician and funeral directing services in Idaho. Appointed by the governor. Title 54, Chapter 11, *Idaho Code*.

Craig L. Geary	Shelley	5/1/2020
Steve Gordon	Boise	5/1/2021
James "Jim" Sommer	Twin Falls	5/1/2019

Motor Vehicle Dealer Advisory Board

3311 S State Street, Boise, ID 83707 (208) 334-8660 https://itd.idaho.gov

To advise and assist the Idaho Transportation Department in the administration of the Dealers and Salesmen Licensing Act. Appointed by the governor. Title 49, Chapter 16, *Idaho Code*.

Scott M. Anderson	Boise	7/1/2019
Mark Dukes	Eagle	7/1/2019
Ken House	Nampa	7/1/2019
Eric Knudtsen	Post Falls	7/1/2019
Con Paulos	Twin Falls	7/1/2021
Bob Petersen	Boise	7/1/2019
Grant Petersen, Jr.	Boise	7/1/2020
Scott Albert Reynolds	Sandpoint	7/1/2019
Thomas Robideaux	Sandpoint	7/1/2021
Timothy Philip Sexton	Idaho Falls	7/1/2019
Stafford Smith	Idaho Falls	7/1/2019

Northwest Power and Conservation Council

450 W State Street, 3rd Floor, Boise, ID 83702 (208) 334-6970 https://www.nwcouncil.org

The 1980 Northwest Power Act authorized Idaho, Montana, Oregon, and Washington to develop a regional power plan and fish and wildlife program to balance the Northwests environment and energy needs. Title 61, Chapter 12, *Idaho Code*.

Jeffery C. Allen	Star	1/15/2022
Jim Yost	Meridian	1/15/2021

Nursing, State Board of 280 N 8th Street, Ste 210, Boise ID 83702 (208) 334-3110 https://ibn.idaho.gov

To regulate nursing practice and education for the purpose of safeguarding the public health, safety, and welfare. Appointed by the governor. Title 54, Chapter 14, Idaho Code.

Jennifer Hines-Josephson	Rathdrum	4/1/2020
Whitney L. Hunter	Boise	4/1/2021
Jan V. Moseley	Coeur d'Alene	4/1/2021
Carrie Nutsch	Jerome	4/1/2020
Rebecca Reese	Post Falls	4/1/2019
Clayton B. Sanders	Boise	4/1/2019
Merrilee Stevenson	Wendell	4/1/2019
Judy Taylor	Boise	4/1/2021
Renee Watson	Boise	4/1/2020

Occupational Therapy Licensure Board

700 W State Street, Boise, ID 83702 (208) 334-3233 https://ibol.idaho.gov

To help protect the public health, safety and welfare through the licensure and regulation of occupational therapists in Idaho. Title 54, Chapter 37, *Idaho Code*.

Cherie Strand	Challis	12/31/2019
Jori A. Bathina	Boise	12/31/2020
Brenda P. Krueger	Boise	1/2/2021
Farrell Lindley-Kessler	Boise	12/31/2021
Cari J. Moodie	Boise	12/31/2021

Oil and Gas Conservation Commission

300 N 6th Street, Suite 103, Boise ID 83702 (208) 334-0200 https://ogcc.idaho.gov

Regulates the exploration, drilling and production of oil and gas resources to ensure the conservation of oil and gas and the protection of correlative rights and surface and groundwater. Appointed by the governor. Title 47, Chapter 3, *Idaho Code*.

James Classen	Boise	7/1/2021
Betty Coppersmith	Eagle	7/1/2023

Renee Love	Moscow	7/1/2019
Dustin Miller	Boise	SAP
Marc Shigeta	Payette	7/1/2021

Oilseed Commission, Idaho

55 SW Fifth Avenue, Suite 100, Meridian, ID 83642 (208) 888-0988 https://agri.idaho.gov

To implement a program of research, promotion and consumer and industry information designed to strengthen the position in the marketplace of the Idaho canola and rapeseed industry, to expand existing markets, and to develop new markets for canola and rapeseed and their products. Appointed by the governor. Title 22, Chapter 47, *Idaho Code*.

Cordell R. Kress	Rockland	7/4/2020
Erik James Olsen	Bonners Ferry	7/1/2021
Steven Tyler Riggers	Craigmont	7/1/2019

Optometry, State Board of

700 W State Street, Boise, ID 83702 (208) 334-3233 https://ibol.idaho.gov

To help protect the public health, safety and welfare through the licensure and regulation of the practice of optometry in Idaho. Appointed by the governor. Title 54, Chapter 15, *Idaho Code*.

Lance W. Fagan	Coeur d'Alene	7/1/2022
Raymond C. Goodman	Gooding	7/1/2019
Terri L. Haley	Hayden	7/1/2023
William Von Tagen	Boise	7/1/2021
Aaron J. Warner	Star	7/1/2020

Outfitters and Guides Licensing Board

1365 N Orchard, Room 172, Boise, ID 83706 (208) 327-7380 https://oglb.idaho.gov

To properly regulate the outfitting and guiding industry in Idaho for the purpose of safeguarding the health, safety, and welfare of the public. By doing so, they contribute to the conservation of Idaho's fish, wildlife, and natural resources. Appointed by the governor. Tile 36, Chapter 21, *Idaho Code*.

Robert "Bob" Barowsky	Fruitland	5/31/2020
-----------------------	-----------	-----------

C. Wayne Hunsucker	Lucile	4/20/2019
Tom Long	Eagle	4/20/2019
George E. McQuiston, Jr.	Challis	4/20/2020
Louise D. Stark	Challis	4/20/2021

Pacific Northwest Economic Regional Council, Idaho (PNWER)

World Trade Center West, 2200 Alaskan Way, Suite 460, Seattle, WA 98121 (206) 443-7723 www.pnwer.org

To increase the economic well-being and quality of life for all citizens of the region, while maintaining and enhancing our natural environment. Appointed by the governor. Title 67, Chapter 78, *Idaho Code*.

Bill Barton	Eagle	4/19/2022
John Chatburn	Boise	4/19/2022
Barbara Cosens	Moscow	4/19/2022
Celia Gould	Boise	SAP
Lori Hausegger	Boise	4/19/2022
Tom Kealey	Boise	SAP
Janice McGeachin	Idaho Falls	CWT
Brian Ness	Eagle	4/19/2022
Brian Oakey	Boise	4/19/2022
Tom Power	Post Falls	4/19/2022
William "Brad" Richy	Garden City	4/19/2022
Chuck Winder	Boise	SAP

Pacific States Marine Fisheries Compact Commission

205 SE Spokane Street, Portland, OR 97202 (503) 595-3100 https:///wwwpsmfc.org

To promote the better utilization of fisheries – marine, shell, and anadromous, which are of mutual concern, and to develop a joint program of protection and prevention of physical waste of such fisheries in all of those areas of the Pacific Ocean over which the compacting states jointly or separately now have or may hereafter acquire jurisdiction. Title 36, Chapter 20, *Idaho Code*.

Lee Heider	Twin Falls	3/8/2022
Jerry Meyers	North Fork	7/1/2019
Ed Schriever	Boise	3/8/2022

Pardons and Parole, Commission on

3056 Elder Street, Boise, ID 83702 (208) 334-2520 https://parole.idaho.gov

Committed to the protection of the public, the rights of victims and to the fair and individualized assessment of each offender. We support the Department of Correction in its effort to provide services, programs and opportunities for offenders to promote their successful reintegration into the community. Appointed by the governor. Title 20, Chapter 2, *Idaho Code*.

Lisa Growette Bostaph	Boise	1/1/2021
Cortney Dennis	Emmett	1/1/2021
Janie Dressen	Coeur a'Alene	1/1/2019
Mike H. Matthews	Declo	1/1/2019
Raymond Moore	Blackfoot	1/1/2020
Rich Wills	Glenns Ferry	1/1/2020

Parks and Recreation Board

5657 Warm Springs Avenue, Boise, ID 83716 (208) 334-4199 https://parksandrecreation.idaho.gov

To improve the quality of life in Idaho through outdoor recreation and resource stewardship. Appointed by the governor. Title 67, Chapter 42, *Idaho Code*.

Brian Beckley	Meridian	7/1/2025
Peter "Pete" Black	Pocatello	6/30/2021
Doug Eastwood	Post Falls	7/1/2022
Gordon Hansen	Burley	6/30/2019

Pea and Lentil Commission, Idaho

2780 W Pullman Road, Moscow, ID 83843-4024 (208) 882-3023 https://www.usapulses.org

To manage the funds collected from the assessment on dry peas, lentils and chickpeas, and to allocate funding for research, domestic and international marketing, government affairs and education. Appointed by the governor. Title 22, Chapter 35, *Idaho Code*.

Jay Anderson	Genesee	6/30/2020
Dennis Dau	Reubens	6/20/2019
Richard Grant	Culdesac	7/1/2019
Dirk Hammond	Kendrick	6/30/2020

Kevin Meyer	Moscow	6/30/2021
Pat L. Smith	Kendrick	6/20/2019

Peace Officer Standards and Training Council

700 S Stratford, Meridian, ID 83860-0700 (208) 884-7250 https://www.post.idaho.gov

To establish minimum requirements for training, education, and probationary periods, and to certify and keep permanent records on peace officers in this state. Appointed by the governor. Title 19, Chapter 51, *Idaho Code*.

Jan M. Bennetts	Eagle	12/31/2020
James Fry Jr.	Moscow	12/31/2020
Shaun Gough	Rathdrum	12/31/2018
Seth Grigg	Boise	SAP
Jessica Harrison	Boise	SAP
Doug Hart	Boise	SAP
Jeff Lavey	Boise	12/31/2018
Lorin Nielsen	Arimo	12/31/2021
Paul Panther	Nampa	SAP
Monty Prow	Boise	SAP
Josh Tewalt	Boise	SAP
Shane Turman	Rexburg	12/31/2021
Kedrick Wills	Meridian	SAP
Benton Wolfinger	Coeur d'Alene	12/31/2020
Greg Wooten	Nampa	SAP

Permanent Building Fund Advisory Council

502 N Fourth Street, Boise, ID 83705 (208) 332-1900 https://dpw.idaho.gov

To review and approve all planning and construction, removation, remodeling or repairs for buildings financed from the permanent building fund. Appointed by the governor. Title 67, Chapter 57, *Idaho Code*.

Robert Anderst	Nampa	11/30/2018
Cindy Bateman	Meridian	7/1/2019
Ed (Dee) Jameson	Hayden	7/1/2018
Randy Steed	Eagle	7/1/2020
Steven Vick	Dalton Gardens	11/11/2021

Personnel Commission, Idaho

304 N 8th Street, Boise, ID 83702 (208) 334-2263 https://dhr.idaho.gov

To hear appeals of non-probationary, classified employees who, after completing departmental due process, appeal a disciplinary dismissal, demotion or suspension. Appointed by the governor. Title 67, Chapter 53, *Idaho Code*.

J. Michael Brassey	Boise	7/1/2023
Sarah Griffin	Boise	7/1/2021
Mark J. Holubar	Idaho Falls	7/1/2023
Amy Manning	Pocatello	7/1/2023
Nancy Merrill	Eagle	7/1/2024

Petroleum Storage Tank Funk Board (PSTF)

1215 W State Street, Boise, ID 83702 (208) 332-8100 www.idahopstf.org

To direct policies and operation of the fund to assure that it is run as an efficient insurance company, remains actuarily sound and maintains the public purposes for which the Petroleum Clean Water Trust Fund was created. Appointed by the governor. Title 41, Chapter 49, *Idaho Code*.

Brett Adams	Burley	9/24/2021
Randy Armstrong	Inkom	11/30/2020
Kirk Clarich	Nampa	9/24/2019
Dennis DeRoche	Blackfoot	9/24/2021
John Jackson	Boise	9/24/2019
Bob Nonini	Coeur d'Alene	1/1/2023
Steven Thayn	Emmett	3/27/203

Pharmacy, Board of

1199 W Shoreline Lane, Suite 303, Boise, ID 83702 (208) 334-2356 https://bop.idaho.gov

Determines the minimum qualifications necessary to obtain a license or registration; regulates the standards of conduct and scope of practice for the profession; adopts and administers examinations;

adopts and monitors continuing education requirements; reviews complaints against licensees/registrants and takes appropriate disciplinary action against those who have violated the laws. Appointed by the governor. Title 54, Chapter 17, *Idaho Code*.

Richard Allan De Blaquiere	Sandpoint	6/30/2022
Holly A. Henggeler	Fruitland	6/30/2020
Kristina Marie Jonas	Boise	6/30/2021
Scott Killian	Pocatello	6/30/2019
Edmund "Ed" L. Sperry	Boise	6/30/2023

Physical Therapy Licensure Board

700 W State Street, Boise, ID 83702 (208) 334-3233 https://ibol.idaho.gov

To help protect the public health, safety and welfare through the licensure and regulation of physical therapists in Idaho. Appointed by the governor. Title 54, Chapter 22, *Idaho Code*.

Mike D. Bailey	Coeur d'Alene	12/31/2019
Craig Esplin	Meridian	12/31/2020
Angela Lynn Lippiello	Pocatello	12/31/2019
Andrew Mix	Twin Falls	12/31/2021
Gladys B. Schroeder	Boise	12/31/2020

Plumbing Board, State

1090 E Watertower Street, Meridian, ID 83642 (208) 334-3442 https://dbs.idaho.gov

To provide for the health and safety of the citizens of Idaho in private and public buildings by ensuring that plumbing practices are in compliance with the Uniform Plumbing Code as adopted. Appointed by the governor. Title 54, Chapter 26, *Idaho Code*.

Mathew N. Gardner	Pocatello	4/1/2022
John Richard "Rick" Garrett	Boise	4/1/2020
Gilbert Pond	Meridian	4/1/2020
Shaun Urwin	Boise	4/1/2019

Podiatry, State Board of

700 W State Street, Boise, ID 83702 (208) 334-3233 https://ibol.idaho.gov

To help protect the public health, safety and welfare through the licensure and regulation of those who practice podiatry in the state of Idaho. Appointed by the governor. Title 54, Chapter 6, *Idaho Code*.

Jeanne Marie Arnold	Post Falls	7/1/2021	
---------------------	------------	----------	--

Scott Graviet	Nampa	7/1/2020
Stewart O. Jones	Meridian	7/1/2022
Ione Springer	Caldwell	7/1/2019
Douglas S. Williams	Blackfoot	7/1/2019

Potato Commission, Idaho

661 S Rivershore Lane, Suite 230, Eagle, ID 83616 (208) 334-2350 https://idahopotato.com

To define potato and onion grades that may be advertised, and to designate the character of the brands, labels or stencils under which potatoes or onion may be marketed. Appointed by the governor. Title 22, Chapter 12, *Idaho Code*.

Nickolas Blanksma	Hammett	9/15/2020
Tommy H. Brown	Pocatello	9/15/2019
Todd Lee Cornelison	Idaho Falls	9/15/2021
Peggy Sue Grover	Rexburg	9/15/2019
Randy Lloyd Hardy	Oakley	9/15/2020
Mary L. Hasenoehrl	Lewiston	9/15/2020
Brett Jensen	Idaho Falls	9/15/2021
Daniel T. Nakamura	Idaho Falls	9/15/2021
Ritchey Toevs	Aberdeen	9/15/2019

Professional Counselors and Marriage & Family Therapists, Idaho Licensing Board of

700 W State Street, Boise, ID 83702 (208)334-3233 http://ibol.idaho.gov

To protect the public health, safety and welfare through the licensure and regulation of those who provide counseling and marriage and family therapy services in Idaho. Appointed by the governor. Title 54, Chapter 34, *Idaho Code*.

Dennis M. Baughman	Fruitland	7/1/2021
Judith Crews	Boise	7/1/2020
Piper Field	Boise	7/1/2019
Tami S. Kammer	Bellevue	7/1/2021
Steven I. Lanzet	Boise	7/1/2022
Sandra Sweesy	Boise	7/1/2021

Executive

Psychologist Examiners, Idaho Board of

700 W State Street, Boise, ID 83702 (208) 334-3233 https://ibol.idaho.gov

To help protect the public health, safety and welfare through the licensure and regulation of those who practice psychology in Idaho. Title 54, Chapter, *Idaho Code*.

Denton Darrington	Declo	11/29/2021
Jason Gage	Boise	7/1/2020
Linda Hatzenbuehler	Pocatello	7/1/2022
Helen Napier	Meridian	7/1/2019
Theresa Ross	Pocatello	7/1/2022

Public Charter School Commission

304 N 8th Street, Suite 242, Boise, ID 83702 (208) 332-1561 https://chartercommission.idaho.gov

To implement best practices for the evaluation of new charter petitions, oversight of operating schools, and consideration of charter renewals. Appointed by the governor. Title 33, Chapter 52, *Idaho Code*.

Sherrilyn Bair	Firth	5/12/2020
Kathleen "Kitty" Kunz	Boise	5/12/2024
Nils Peterson	Moscow	5/12/2024
Wanda Quinn	Coeur d'Alene	5/12/2020
Alan Reed	Idaho Falls	5/12/2022
Brian Scigliano	Boise	5/12/2020
Julie Van Orden	Blackfoot	6/30/2022

Public Defense Commission, State

816 W Bannock Street, Suite 201, Boise, ID 83702 (208) 332-1735 https://pdc.idaho.gov

To improve the delivery of trial-level indigent defense services by serving the Counties and Indigent Defense Providers of Idaho. Appointed by the governor. Tile 19, Chapter 8, *Idaho Code*.

Angela Barkell	Murphy	
Darrell Bolz	Caldwell	7/1/2020
Eric Fredricksen	Meridian	7/1/2020
Jonathan Loschi	Boise	7/1/2021

Paige Nolta	Moscow	7/1/2020
Linda Trout	Boise	7/1/2018
Chuck Winder	Boise	11/30/2018
Melissa Wintrow	Boise	11/30/2018
Dan Dinning	Bonners Ferry	7/1/2021

Public Safety Communications Commission

4040 Guard Street, Building 600, Boise, ID 83705 (208) 422-3040 https://ioem.idaho.gov

To assist cities, counties, ambulance districts and fire districts in the establishment, management, operations and accountability of consolidated emergency communications systems and interoperable public safety communications and data systems. Title 31, Chapter 48, *Idaho Code*.

Stephen Bartlett	Meridian	7/1/2022
Carmen Boeger	Caldwell	7/1/2022
Michele Carreras	Boise	7/1/2022
David Gates	Pocatello	7/1/2022
Jacob Greenberg	Hailey	7/1/2020
Kevin Haight	Meridian	7/1/2020
Sam Hulse	Shelley	7/1/2020
Len Humphries	St. Anthony	7/1/2020
Wes Jones	Blackfoot	7/1/2022
Craig Kingsbury	Twin Falls	7/1/2022
Travis Myklebust	Lewiston	7/1/2020
Garrett Nancolas	Caldwell	7/1/2020
Lorin Nielsen	Arimo	7/1/2022
William Richy	Garden City	7/1/2020
Lan Smith	Emmett	7/1/2020
Charlie Spencer	Meridian	7/1/2023
Jeff Weak	Eagle	7/1/2022
Kedrick Wills	Meridian	7/1/2020
Benton Wolfinger	Coeur d'Alene	7/1/2022

Public Safety & Security Information System, Idaho

700 S Stratford, Meridian, ID 83860-0700 (208) 884-7136 https://www.isp.idaho.gov

The board has exclusive management control over the entire Idaho public safety and security information system, which includes all hardware, software, electronic switches, peripheral gear, microwave links, and circuitry which make up the system and any access thereto. Title 19, Chapter 52, *Idaho Code*.

Shaun Gough	Gooding	1/1/2020
Craig Kingsbury	Twin Falls	7/1/2022
Jeff Lavey	Boise	1/1/2022
Eric Snarr	Rupert	1/12021
Charlie Spencer	Meridian	1/1/2023
Kedrick Wills	Meridian	SAP

Public Employees Retirement System of Idaho

607 N 8th Street, Boise, ID 83702 (208) 33403365 https://persi.idaho.gov

To manage a retirement system and disability benefit system for public employees. Appointed by the governor. Title 59, Chapter 13, *Idaho Code*.

Jeff Cilek	Boise	7/1/2020
Darin DeAngeli	Boise	7/1/2021
Joy Fisher	Moscow	7/1/2019
Celia R. Gould	Boise	7/1/2023
Park Price	Idaho Falls	7/1/2022

Public Utilities Commission

472 W Washington, Boise, ID 83702 (208) 334-0300 https://www.puc.idaho.gov

To fix rates which are just and equitable, to maintain a schedule of common carrier's rates, fares and charges open to public inspection, and generally enforce the statues of this state affecting public utilities. Appointed by the governor. Title 61, Chapter 2, *Idaho Code*.

Eric Anderson	Priest Lake	1/10/2025
Paul Kjellander	Boise	1/10/2023
Kristine Raper	Boise	1/13/2021

Public Works Contractors License Board

1090 E Watertower Street, Meridian, ID 83642 (208) 344-4057 https://dbs.idaho.gov

To examine and license contractors, builders, and subcontractors interested in bedding on and performing public works construction for the state and its political subdivisions. Appointed by the governor. Title 54, Chapter 19, *Idaho Code*.

Robbie Ray Austin	Blackfoot	1/1/2021
Brian B. Bailey	Sandpoint	1/1/2020
Karen Echeverria	Boise	1/1/2022
Evan H. Goodwin	Idaho Falls	1/1/2021
Charles Graves	Boise	1/1/2022
Joe Jackson	Boise	1/1/2021
James John Roletto	Hayden	1/1/2022

Rangeland Resources Commission

PO Box 126, Emmett, ID 83617 (208) 398-7002 https://idrange.org

To sustain and enhance Idaho's rangelands and ranching heritage through public education. Appointed by the governor. Title 58, Chapter 12, *Idaho Code*.

Ross K. Goddard	Tendoy	6/30/2024
Todd Holbrook	Bancroft	6/30/2020
John Peavey	Hailey	7/1/2022
Royce Scwenkfelder	Cambridge	6/30/2021

Real Estate Appraiser Board

700 W State Street, Boise, ID 83702 (208) 334-3233 https://ibol.idaho.gov

To help safeguard life, health and property and to promote the public welfare through the licensure and regulation of those who provide real estate appraisals in Idaho. Appointed by the governor. Title 54, Chapter 41, *Idaho Code*.

Eric J. Brinton	Coeur d'Alene	7/1/2022
H. Scott Calhoun	Boise	7/1/2021
B. Jane McClaran	Boise	7/1/2020
Paul J. Morgan	Idaho Falls	7/1/2021
Brent Lee Stanger	Twin Falls	7/1/2022

Real Estate Commission

575 E Parkcenter Blvd., Suite 180, Boise, ID 83706 (208) 334-3285 https://realestatecommission.idaho.gov

To act as an advisory group to the Commission and to recommend real estate education policy and course content quality for the Commission's education programs. Appointed by the governor. Title 54, Chapter 20, *Idaho Code*.

Kim Cooper	Coeur d'Alene	7/1/2023
Martin Espil	Boise	7/1/2021
Michael L. Gambline	Boise	7/1/2021
Michael J. Johnston	Idaho Falls	7/1/2022
Jill Stone	Twin Falls	7/1/2020

Registration for Professional Geologists, Idaho Board of

700 W State Street, Boise, ID 83701 (208) 334-3233 https://ibol.idaho.gov

To help safeguard life, health, and property, and to promote the public welfare through the registration and regulation of geologists in Idaho. Appointed by the governor. Title 54, Chapter 28, *Idaho Code*.

Steven L. Derricott	Marsing	7/1/2019
Thomas F. Mullen	Coeur d'Alene	7/1/2020
Kurt Leslie Priebe	Nampa	7/1/2023
Mickey E. Gunter	Moscow	7/1/2022
Donna R. Welch	Boise	7/1/2021

Roadless Rule Implementation Commission, Governor's

Office of the Governor PO Box 84720, Boise, ID 83720 (208) 334-2100

To cooperate and advise on proposed and ongoing projects, plans and policies occurring within or affecting "Idaho roadless areas," as defined in 36 CFR 294.21.

William K. Barquin	Portland	SAP
Jim Caswell	Emmett	SAP
Bob Cope	Salmon	SAP
Dan Dining	Bonners Ferry	SAP
Michael T. Gibson	Boise	SAP
Bradley J. Gilbert	Coeur d'Alene	SAP

Dale R. Harris	Missoula	SAP
D. William Higgins	Grangeville	SAP
Alex Irby	Orofino	SAP
Richard "Rick" E. Johnson	Boise	SAP
Jonathan Oppenheimer	Boise	SAP
Alan Proudy	Boise	SAP
Pete Stegner	Boise	SAP

Rural Partnership, Idaho

1090 E Watertower Street, Suite 100, Meridian, ID 83643 (208) 332-1730 www.irp.idaho.gov

Assess conditions in rural Idaho, advises the governor and the legislature on public policy and strategies to improve the quality of life in rural Idaho. Executive Order No. 2004-03.

Lovmo Domoortor	Boise	SAP
Layne Bangerter		
Richard Berndt	Seattle	SAP
Art Beal	Sweet	12/13/2021
Trent Clark	Soda Springs	12/13/2021
Stephanie Cook	Idaho Falls	SAP
Brian Dale	Boise	SAP
Barry Daniels	Pocatello	4/23/2019
Thomas Dayley	Boise	SAP
Peter Ditton	Boise	SAP
Celia Gould	Boise	SAP
Seth Grigg	Boise	12/13/2021
Jessica Harrison	Boise	21/13/2021
Carleen Herring	Twin Falls	12/13/2021
Alexie James	Coeur d'Alene	SAP
Rick Keller	Pocatello	4/23/2019
Tom Kealey	Boise	SAP
Erik Kingston	Boise	4/23/2019
Kermit Mankiller	Lapwai	SAP
Brian Ness	Eagle	SAP
Mark Nye	Pocatello	SAP
Barbara Petty	Moscow	SAP
Jani Revier	Boise	SAP
Jim Rice	Caldwell	SAP

Marjorie Scmaehl	Kamiah	12/13/2021
Cecilia Seesholtz	Boise	SAP
Tim Solomon	Rexburg	4/23/2019
John Tippets	Meridian	SAP
Sally Toone	Gooding	SAP
Caroline Troy	Genesee	SAP
Jim Werntz	Boise	SAP

Scaling Practices, Idaho Board of

3284 W Industrial Loop, Coeur d'Alene, ID 83815 (208) 769-1445

To enforce log scaling standards prescribed by statute and regulations. The Board tests and licenses scaling practitioners and subjects them to routine, unannounced check scales to assure proficiency.

Brett T. Bennett	Moscow	4/1/2021
Jack A. Buell	St. Maries	4/1/2022
Alan Harper	Rathdrum	4/1/2021
Gerry Ikola	McCall	4/1/2020
Dustin Miller	Boise	SAP
H. Larry Stewart	Spirit Lake	4/1/2020
Trevor M. Stone	Viola	4/1/2022

School Building Safety Code Committee

650 W State Street, Room 200, Boise, ID 83702 (208)332-6853

Candis Donicht	Moscow	SAP
Milford Terrell	Eagle	SAP
Tina Gustaveson Wilson	Star	SAP

School Safety & Security Advisory Board

1090 E Watertower Street, Suite 150, Meridian, ID 83642 (208) 334-3950

To develop annual review and modify, if necessary, school safety and security guidelines for the office of school safety and security to use in conducting its annual assessments, training and technical assistance. Title 33, Chapter 59, *Idaho Code*.

Logan Easley	Kuna	7/1/2019
Matt Freeman	Boise	7/1/2020

James Fry, Jr.	Troy	7/1/2019
John Ganske	Pocatello	7/1/2020
David Gates	Pocatello	7/1/2020
Jeff Gunter	Hailey	7/1/2020
Matthew Handelman	Coeur d'Alene	7/1/2019
Charles "Chad" Huff	Fruitland	7/1/2020
Matt McCarter	Boise	7/1/2020
William "Brad" Richy	Garden City	7/1/2020

Serve Idaho, The Governor's Commission on Service and Volunteerism

317 Main Street, Boise, ID 83735-0785 (208 332-3578 https://serveidaho.gov

To advise and assist in the development and implementation of a comprehensive, statewide plan for promoting volunteer involvement and citizen participation in Idaho, as well as to serve as the state's liaison to national, state and community organizations which support the intent of the National and Community Service Trust Act of 1993.

Douglas Brown	Garden City	3/1/2020
April Durrant	Boise	SAP
Brady Fuller	Boise	3/1/2022
Lori Henden	Boise	SAP
Donald Heuer	Caldwell	3/1/2021
Farhana Hibbert	Pocatello	3/1/2022
Kristie Keeler	Grangeville	3/1/2021
Charlette P. Kremer	Lewiston	3/1/2020
William Langer	Coeur d'Alene	3/1/2020
Amy Little	Boise	SAP
Jesse Maldonado	Lewiston	3/1/2020
Ronald Marsden	Firth	3/1/2020
Camille McCashland	Boise	3/1/2020
Susan Potucek	Twin Falls	3/1/2021
Carrie Reese	Hayden Lake	3/1/2022
Katie Roberts	Nampa	3/1/2022
Cody Roell	Nampa	3/1/2020
Lisa Sanchez	Boise	3/1/2021
Kayeloni Scott	Lapwai	3/1/2022
Kristen Tracy	Boise	3/1/2021
Bryan Wewers	Boise	3/1/2020

Sexual Offender Management Board

1299 N Orchard, Suite 110, Boise, ID 83706 (208) 658-2149 https://somb.idaho.gov

To assess the risk of re-offense of any offender convicted or incarcerated for the commission of a crime as set forth in Title 18, Chapters 15, 40, 45, 61 or 65, *Idaho Code*.

Jeffrey A. Betts	Boise	1/1/2022
William Crawford	Caldwell	1/1/2021
Jean M. Fisher	Boise	1/1/2021
Paula K. Garay	Meridian	1/1/2020
Melissa Hultberg	Boise	1/1/2021
Michael D. Johnston	Boise	1/1/2022
Moira Lynch	Boise	1/1/2021
Brian Marx	Boise	1/1/2020
Ryan Porter	Boise	1/1/2021
Erwin Sonnenberg	Boise	1/1/2020
Matthew Thomas	Weiser	1/1/2022

J.N. Ireland Bank

Photo Courtesy of Idaho State Historical Society



Sheep and Goat Health Board, Idaho

2270 Old Penitentiary Road, Boise, ID 83712 (208) 332-8500 https://agri.idaho.gov

To make and supervise rules and regulations concerning sheep and all other matters pertaining to sheep in the state of Idaho or which may be brought or shipped into the state. Appointed by the governor. Title 25, Chapter 1, *Idaho Code*.

Marie S. Bulgin	Caldwell	1/1/2022
John R. Peterson	Emmett	1/1/2020
Glenn Dalling	Hamer	1/1/2024
Kimberly Smith Royer	Cambridge	1/1/2020
Michael G. Secrest	Hagerman	1/1/2024

Social Work Examiners, Board of

700 W State Street, Boise, ID 83702 (208) 334-3233 https://ibol.idaho.gov

To help protect the public health, safety and welfare through the licensure and regulation of those who practice social work in Idaho. Appointed by the governor. Title 54, Chapter 32, *Idaho Code*.

Joan M. Cloonan	Garden City	7/1/2019
Virginia K. Dickman	Meridian	7/1/2023
Eleanor P. Downey	Lewiston	7/1/2021
Donna L. Hatch	Boise	7/1/2022
Lynnet R. Keeley	Hayden	7/1/2020
Robert Payne	Hailey	7/1/2019

Soil & Water Conservation Commission, State

322 E Front Street, Suite 560, Boise, ID 83702-0083 (208) 332-1790 www.swc.idaho.gov

To offer such assistance as may be appropriate to the various supervisors of the soil conservation districts in carrying out their duties. Appointed by the governor. Title 22, Chapter 27, *Idaho Code*.

Erik Olson	Bonners Ferry	7/1/2023
Catherine Roemer	Meridian	7/1/2020
Gerald "Jerry" Trebesch	Boise	7/1/2021
H. Norman Wright	American Falls	7/1/2022

Speech and Hearing Services Licensure Board

700 W State Street, Boise, ID 83702 (208) 334-3233 https://ibol.idaho.gov

To help protect the public health, safety and welfare through the licensure and regulation of those who provide speech, hearing and communication services in Idaho. Title 54, Chapter 29, *Idaho Code*.

La Vona Andrew	Boise	7/1/2020
Gayle L. Chaney	Boise	7/1/2021
Cynthia K. Olsen	Meridian	7/1/2019
Barbara Osterhout	Boise	7/1/2019
Teresa L. Rose	Boise	7/1/2020
Kevin C. Woodall	Boise	7/1/2021

State Bar, Idaho

The Law Center, 525 W Jefferson St, Boise, ID 83702 (208) 334-4500 https://isb.idaho.gov

To administer granting the privilege to practice law in Idaho; to control and regulate the legal profession; to protect the public from the unauthorized practice of law and from unprofessional conduct by members of the bar; to promote high standards of professional conduct; and to aid in the advancement of the administration of justice. The ISB operates under power and authority delegated by the Idaho Supreme Court through its rule-making power and under statutory authority of the Legislature.

Donald F. Carey	Idaho Falls	7/1/2021
Anne-Marie Fulfer	Moscow	7/1/2022
Kurt D. Holzer	Boise	7/1/2022
David E. Kerrick	Caldwell	7/1/2020
Michael J. Oths	Boise	7/1/2020

State Historical Society, Idaho

2205 Old Penitentiary Rd, Boise, ID 83712 (208) 334-2682 https://history.idaho.gov

To preserve and protect the state's historic, archaeological, architectural, and cultural heritage resources. Appointed by the governor. Title 67, Chapter 41, *Idaho Code*.

Hope Benedict	Salmon	12/31/2020
Earl Bennett	Genesee	12/31/2022

Bill Butticci	Emmett	12/13/2019
Ernest A. Hoidal	Boise	12/31/2019
W. James Johnston	Pocatello	12/31/2019
Don Pischner	Coeur d'Alene	12/31/2021
Paul Smith	Twin Falls	12/31/2024

State Racing Commission, Idaho

700 S Stratford, PO Box 700, Meridian, ID 83680-0700 (208) 884-7080 https://isp.idaho.gov/racing

To enhance and protect the live horse race industry in the state of Idaho. Appointed by the governor. Title 54, Chapter 25, *Idaho Code*.

Mark Browning	Meridian	1/15/2024
James C. Hammond	Coeur d'Alene	1/1/2019
Fred H. Snook	Salmon	1/1/2019

STEM Action Center Board

802 W Bannock St, Ste 701, Boise, ID 83702 (208) 332-1729 https://stem.idaho.gov

Engineering innovative opportunities for educators, students, communities, and industry to build a competitive Idaho workforce and economy through STEM and computer science education. Title 67, Chapter 8, *Idaho Code*.

Paul Casey	Twin Falls	7/1/2021
David J. Hill	Boise	7/2020
Von Hansen	Eagle	7/1/2019
Jennifer Jackson	Idaho Falls	7/1/2021
Tom Kealey	Boise	SAP
Tim McMurtrey	Boise	7/1/2019
Dee Mooney	Boise	7/1/2019
Jani Revier	Boise	SAP
Jeff Rosser	Coeur d'Alene	7/1/2021

Tax Appeals, Board of 1673 W Shoreline Dr, Ste 120, Boise, ID 83702 (208) 334-3354 https://bta.idaho.gov

To provide a fully independent and fair review of taxpayer appeals. Appointed by the governor. Title 63, Chapter 38, *Idaho Code*.

Lee Heinrich	Cascade	6/30/2021
David E. Kinghorn	Lewisville	6/30/2019
Kenneth Nuhn	Moscow	6/30/2020

Tax Commission, State

11321 W Chinden Blvd, Bldg 2, Boise, ID 83714 (208) 334-7660 https://tax.idaho.gov

To administer all areas of tax equalization, assessment and collection. Appointed by the governor. Title 63, Chapter 5, *Idaho Code*.

Tom Harris	Boise	4/26/2025
Tom Katsilometes	Meridian	3/8/2023
Janet Moyle	Star	12/6/2023
Elliot Werk	Boise	3/8/2021

Technology Authority, Idaho

650 W State St, Room 100, Boise, ID 83702 (208) 332-1876 https://ita.idaho.gov

Reviews and evaluates IT and telecommunications systems and prepares statewide IT and telecommunications plan. Additionally, the ITA identifies technology opportunities and facilitates and monitors statewide programs to ensure they are effective, beneficial, and utilized on a statewide basis.

Nelson, David	Moscow	11/30/2020
Beck, Eric T.	Boise	SAP
Robertson, Wilma	Boise	SAP
Donaldson, Pat	Boise	SAP
Freeman, Matt	Boise	SAP
Fulkerson, David	Boise	SAP
Raybould, Britt	Rexburg	11/30/2020
Iwersen, Kevin	Boise	SAP
Kondeff, Terri	Boise	SAP

McArthur, Charlene	Boise	SAP
Spencer,Charlie	Boise	SAP
Jeppesen, Dave	Boise	SAP
Lipple, Collier	Boise	SAP
Weak, Jeff	Boise	SAP
Whitworth, Joshua	Boise	SAP
Bryan Mooney	Boise	SAP
Zickau, Greg	Boise	SAP

Time Sensitive Emergency System Council

514 W Jefferson, Boise, ID 83702 (208) 334-2124 https://tse.idaho.gov

The Idaho Time Sensitive System was created to address the top three preventable causes of death in Idaho; Trauma, Stroke, and heart attacks. This is a collaborative approach from all stakeholders throughout the state including but not limited to hospitals, EMS agencies, public health districts, and Idaho Department of Health and Welfare. Title 56, Chapter 10, *Idaho Code*.

Steve Blados	Caldwell	7/1/2020
Ondrej Choutka	Boise	7/1/2020
Drew Forney	Boise	7/1/2020
Nathan Green	Boise	7/1/2020
Brad Huerta	Pocatello	7/1/2022
Kelly McGrath	Orofino	7/1/2020
Jana Perry	Boise	7/1/2020
Bill Spencer	Grangeville	7/1/2020
Greg Vickers	Pocatello	7/1/2020
Mike Weimer	Meridian	7/1/2022

Transportation Board, Idaho

3311 W State Street, Boise, ID 83707 (208) 334-8000 https://itd.idaho.gov

To plan, develop, construct and maintain a system of state highways. Appointed by the governor. Title 40, Chapter 3, *Idaho Code*.

Julie DeLorenzo	Boise	1/31/2021
Robert "Bob" Hoff	Idaho Falls	1/31/2020
Dwight Horsch	Pocatello	1/31/2023

Jim Kempton	Albion	1/31/2024
Bill Moad	Caldwell	SAP
Jim Thompson	Sandpoint	1/31/2025
Janice (Jan) Vassar	Lewiston	1/31/2022

Travel Council, Idaho

700 W State St, 2nd Floor, Boise, ID 83720-0093 (208) 334-2470 https://commerce.idaho.gov

To advise the Department of Commerce on matter related to the travel and convention industry. Appointed by the governor. Title 67, Chapter 47, *Idaho Code*.

Lonnie Allen	Warm River	1/1/2022
Shawn Barigar	Twin Falls	1/1/2022
Douglas D. Burnett	Rathdrum	1/1/2020
Mike Fitzpatrick	Sun Valley	1/1/2022
Matthew Hunter	Pocatello	1/1/2021
Arthur McIntosh	Lewiston	1/1/2022
Pat Morandi	Meridian	1/1/2022
Richard Shaffer	Wallace	1/1/2021

Treasurer's Investment Advisory Board

700 W Jefferson, Room E102, Boise, ID 83702 (208) 332-2942 https://sto.idaho.gov

To evaluate and recommend the types and kinds of investments the State Treasurer or an investment manager would utilize to manage idle funds and such other funds the treasurer is authorized to invest, as well as review and recommend investment policies relating to these funds. Title 67, Chapter 12, *Idaho Code*.

Veterans Affairs Commission

320 Collins Road, Boise, ID 83702 (208) 577-2310 https://www.veterans.idaho.gov/IVAC

Dedicated to serving Idaho's veterans and their families by providing superior advocacy, excellent assistance with benefits and education, high quality long-term care, and respectful interment services in a dignified final resting place.

Virginia "Jinny" Cash	Grangeville	1/16/2020
Leo Dub	Orofino	1/15/2021
Patrick Grace	Meridian	1/16/2020

Art Gimpel	Idaho Falls	1/15/2021
Mel Napier	Boise	1/16/2020

Veterinary Medicine, State Board of 2270 Old Penitentiary Rd, Boise, ID 83702 (208) 332-8588 https://bovm.idaho.gov

To conduct examinations to ascertain qualifications of applicants to practice veterinary medicine and prescribe rules and regulations defining what constitutes a school, college or university and its reputability in accordance with such rules and regulations. Appointed by the governor. Chapter 54, Title 21, *Idaho Code*.

Matthew Dredge	Rexburg	10/1/2019
William Maupin	Nampa	10/1/2020
Robert Pierce	Sandpoint	10/1/2021
Jeff Heins	Rupert	10/1/2022
Wayne Cutler	Soda Springs	10/1/2023
Kathy Simpson	Idaho Falls	10/1/2019

Water Resource Board, Idaho

322 E Front Street, Boise, ID 83720-0098 (208) 287-4800 https://idwr.idaho.gov

To promote water sustainability in the state. Appointed by the governor. Title 42, Chapter 17, *Idaho Code*.

Vince Alberdi	Kimberly	1/1/2021
Albert P. Barker	Boise	1/1/2021
Roger Chase	Pocatello	1/1/2021
Jo Ann Cole-Hansen	Lewiston	1/1/2019
Jeffery D. Raybould	St. Anthony	1/1/2023
John A. Stevenson	Rupert	1/1/2021
Peter Van Der Meulen	Hailey	1/1/2023
Dale Van Stone	Норе	1/1/2023

Western Interstate Commission for Higher Education

650 W State Street, Boise, ID 83720-0027 (208) 332-6800 https://www.wiche.edu

To facilitate resource sharing among the higher educations of the west.

Richard "Rick" Aman	Ammon	3/7/2022
Matt Freeman	Boise	1/24/2020
Dave Lent	Idaho Falls	3/7/2022

Western States Water Council

Idaho Water Center, 322 E. Front Street, Boise, ID 8370-7371 (208) 287-4803 www.westernstateswater.org

To accomplish effective cooperation among western states in the conservation, development and management of water resources; to maintain vital state prerogatives, while identifying ways to accommodate legitimate federal interests; to provide a forum for the exchange of views, perspectives, and experiences among member states; and to provide analysis of federal and state developments in order to assist member states in evaluating impacts of federal laws and programs and the effectiveness of state laws and policies.

Brad Little	Emmett	CWT
Jerry R. Rigby	Rexburg	SAP
John Simpson	Boise	SAP
Gary Spackman	Eagle	SAP
John Tippets	Meridian	SAP

Wheat Commission, Idaho

821 W State Street, Boise, ID 83702 (208) 334-2353 https://www.idahowheat.org

To promote the public health and welfare of the citizens of our state by providing means for the protection, promotion, study, research, analysis and development of markets concerning the growing and marketing of Idaho wheat. Appointed by the governor. Title 22, Chapter 33, *Idaho Code*.

Joseph R. Anderson	Genesee	6/30/2022
Gerald "Jerry" Brown	Soda Springs	6/30/2019
Bill Flory	Culdesac	6/30/2023
Celia R. Gould	Boise	SAP
Clark Hamilton	Ririe	6/30/2020
Ned R. Moon	Heyburn	6/30/2021

Wolf Depredation Control Board, Idaho

2270 Old Penitentiary Rd, Boise, ID 83712 (208) 332-8500 https://agri.idaho.gov

To administer the wolf control fund including setting the procedures and standards for payment from the fund. The board has the authority to enter into agreements, including contracts, memoranda of understanding or memoranda of agreement with any federal agency, state agency, political subdivision of the state of Idaho or agency of another state in order to implement the provisions of this act. Title 22, Chapter 53, *Idaho Code*.

Celia Gould	Boise	SAP
Anthony McDermott	Sagle	7/1/2020
Carl Dean Rey	Meridian	7/1/2019
Richard Savage	Hamer	7/1/2020
Ed Schriever	Boise	SAP

Workforce Development Council, Idaho

317 W Main St, Boise, ID 83735 (208) 332-3570 https://labor.idaho.gov

Develop and implement a statewide strategic workforce development plan that meets industry's needs today and tomorrow. Title 72, Chapter 12, *Idaho Code*.

Shelli Bardsley	Pocatello	9/1/2021
Elli Brown	Meridian	9/1/2021
Donna Butler	Blackfoot	12/1/2020
Trent Clark		9/1/2020
	Soda Springs	
Linda Clark	Boise	9/1/2019
Jane Donnellan	Boise	9/1/2021
Audrey Fletcher	Idaho Falls	12/1/2020
Jeff Greene	Boise	9/1/2021
Dave Hannah	Meridian	12/1/2020
Marie Hattaway	Boise	12/1/2020
Angela Hemingway	Meridian	12/1/2020
Steinar Hjelle	Boise	9/1/2021
Deni Hoehne	Eagle	12/1/2020
Dwight Johnson	Boise	9/1/2021
Tom Kealey	Boise	SAP
Kelly Kolb	Lewiston	12/1/2020
Kate Lenz	Boise	12/1/2020

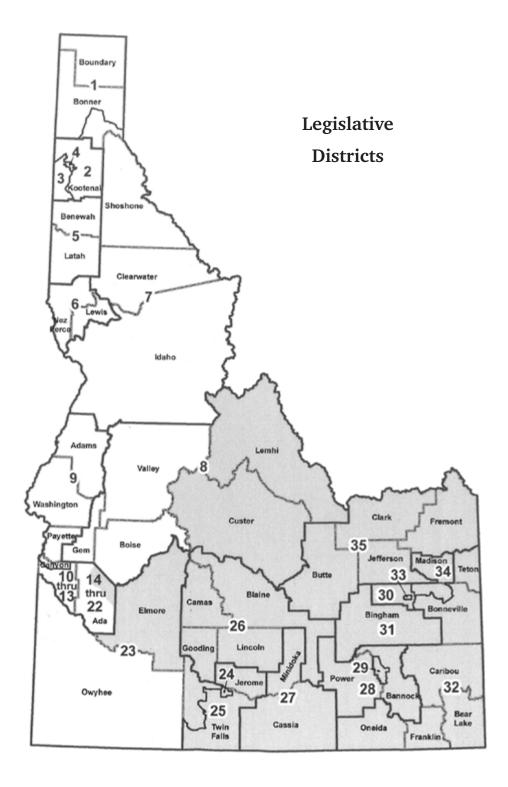
	l	
Joe Maloney	Filer	9/1/2021
Jeff McCray	Burley	9/1/2021
Bret Moffett	Boise	9/1/2021
Jan Nielsen	Rexburg	9/1/2021
Jani Revier	Meridian	SAP
Angelique Rood	Meridian	9/1/2021
B.J. Swanson	Troy	9/1/2021
Todd Schwarz	Twin Falls	9/1/2020
John W. Smith	Orofino	12/1/2020
Michelle Stennett	Ketchum	12/1/2020
Scott Syme	Wilder	9/1/2021
Matt Van Vleet	Spokane	12/1/2020
Steve Widmyer	Coeur d'Alene	12/1/2020
Kenneth Wiesmore	Twin Falls	9/1/2019
Lori Wolff	Meridian	12/1/2020
Travis Woolsey	Pocatello	9/1/2021
Matthew Wrobel	Meridian	9/1/2021
John Young	Hayden	9/1/2021

Legislative Branch



Chamber and 4th Floor Gallery

Photo Courtesy of Taner Oz



IDAHO BLUE BOOK

Legislative Branch

The Idaho Legislature is responsible for translating the public will into public policy for the state, levying taxes, appropriating public funds, and overseeing the administration of state agencies. These responsibilities are carried out through the legislative process -- laws passed by elected representatives of the people, legislators. Since statehood in 1890, Idaho's legislators have enjoyed a rich and successful history of charting the state's growth. Much of that

The Legislature's Mission

The Idaho Legislature is committed to carrying out its mission in a manner that inspires public trust and confidence in elected government and the rule of law. The mission of the Legislature is to:

- Preserve the checks and balances of state government by the independent exercise of legislative powers;
- Adopt a system of laws that promote the health, education and well-being of Idaho's citizens;

The Chambers

The Idaho State Capitol, constructed in the same classical style of architecture as our nation's Capitol, was started in 1905 and the central portion was finished in 1911. The east and west wings occupied by the Legislature were finished in 1921. Idaho sandstone was used in facing the outside walls and Alaskan marble was used for the floors, staircases and trimmings. The inside walls are of Vermont marble. The interior of the Capitol Building has been remodeled several times during it's 100-year history. Interior changes were made during the 1950s and 1970s to

The Membership

Presently, the Idaho Legislature is composed of 35 Senators and 70 Representatives elected for two-year terms. The state is divided into 35 legislative districts, each represented by one Senator and two Representatives. Reapportionment, which must take place soon after the U.S. success can be attributed to the fact that Idaho's legislators are "citizen" legislators, not career politicians. They are farmers and ranchers, business men and women, lawyers, doctors, sales people, loggers, teachers. Elected for two-year terms and in session at the Capitol just three months each year, Idaho's citizen legislators are able to maintain close ties to their communities and a keen interest in the concerns of the electorate.

- Preserve the state's environment and ensure wise, productive use of the state's natural resources;
- Carry out oversight responsibilities to enhance government accountability; and
- Raise revenues and appropriate monies that support necessary government services.

accommodate a growing Legislature.

By the 1990s, crowding, outdated mechanical systems, and decades of hard use left their mark on the aging building. Recognizing the need to save the historic Statehouse and keep the building a working seat of government, the Legislature authorized creation of the Idaho Capitol Commission in 1998 to plan for and oversee a complete restoration, refurbishment, and expansion of the Idaho Capitol and its grounds. This massive undertaking was completed in December 2009.

Census figures are published every ten years, realigns legislative districts proportionately with the census population totals. This had been the responsibility of the Legislature prior to 1994, when an amendment to the Idaho Constitution was adopted creating an independent commission to reapportion starting in 2001 and thereafter.

Elections are held in November of evennumbered years, and the newly elected legislators officially take office December 1 following the election. Representatives and senators must be citizens of the United States, electors of the state and residents of their legislative district for at least one year prior to election.

The Sessions

Until 1969, sessions of the Idaho Legislature were held every two years. In November of 1968, the citizens of Idaho approved a Constitutional Amendment which authorized annual sessions. Since 1969, the Idaho Legislature convenes each January

The Officers

Presiding over the Senate is the Lieutenant Governor, who is an elected executive official. When presiding over the Senate, he is designated the President of the Senate. The Senate also has a President Pro Tempore, who is elected each session by the Senate membership. In the House of Representatives, the Speaker of the House presides over the sessions. He is elected at the beginning of the session by the members and is a member of the majority party.

The majority party of both houses also selects majority and assistant majority floor leaders, who assist in the orderly process of the session, along with the minority and Legislative compensation is established by a citizens' committee, subject to rejection by the full Legislature. Legislators receive \$16,684 per year, plus expenses for housing and travel during the session, and a constituent service allowance of \$2,250. The President Pro Tem and Speaker receive an additional \$4,000 per year.

on the Monday on or closest to January 9th.

Extraordinary sessions of the Legislature may be called only by the Governor by proclamation and legislators may then act only upon those subjects specified in the proclamation.

assistant minority floor leaders, who are elected by the members of the minority party.

The Speaker of the House, in cooperation with the members of the majority party, assigns the chairmanships of all committees and the memberships of the committees in the House. In the Senate, the President Pro Tem, with the approval of the Senate, assigns members to committees.

The President of the Senate and the Speaker of the House assign all bills to committees as they are processed "across the desk" during the sessions.

-		
Lt. Governor	Janice McGeachin	(208) 334-2200
President Pro Tempore	Brent Hill	(208) 332-1300
Majority Leader	Chuck Winder	(208) 332-1305
Assistant Majority Leader	Steve Vick	(208) 332-1308
Majority Caucus Chair	Kelly Arthur Anthon	(208) 332-1304
Minority Leader	Michelle Stennett	(208) 332-1410
Assistant Minority Leader	Cherie Buckner-Webb	(208) 332-1411
Minority Caucus Chair	Maryanne Jordan	(208) 332-1412

Senate Leadership

Speaker of the House	Scott Bedke	(208) 332-1111
Majority Leader	Mike Moyle	(208) 332-1120
Assistant Majority Leader	Jason Monks	(208) 332-1120
Majority Caucus Chair	Megan Blanksma	(208) 332-1120
Minority Leader	Mathew W. Erpelding	(208) 332-1132
Assistant Minority Leader	Ilana Rubel	(208) 332-1132
Minority Caucus Chair	Elaine Smith	(208) 332-1132

House of Representatives Leadership

Lobbyists

Any person who contacts a legislator or a legislative committee with the intent to influence the approval, modification or rejection of any legislation is a lobbyist. If this person accepts payment for his services as a lobbyist, he must register with the office of the Secretary of State and comply with the "Sunshine Law" for political funds and lobbyist disclosure.

The Sunshine Law for Political Funds and Lobbyist Activity Disclosure (Title 67, Chapter 66, Idaho Code) was enacted into law by an initiative in the 1974 general election by 78 percent voter approval. The law was effective upon the Governor's proclamation on November 27, 1974.

Registered lobbyists are required to file periodic reports of their activities which disclose contributions and expenditures. The following tables are from records on file in the Secretary of State's office.

Year	No. of Registered Lobbyists	Total Expenditures
1974*	28	\$3,812.70
1975	488	\$128,537.32
1976	424	\$140,177.65
1977	298	\$264,143.25
1978	278	\$134,179.01
1979	290	\$105,560.31
1980	274	\$126,950.16
1981	296	\$169,693.58
1982	268	\$150,884.74
1983	258	\$137,924.59
1984	290	\$154,304.95
1985	291	\$165,162.40
1986	289	\$160,120.39
1987	262	\$220,746.88
1988	283	\$233,383.37
1989	284	\$228,539.28
1990	304	\$329,419.01
1991	269	\$293,655.21
1992	300	\$268,455.78
1993	290	\$280,516.82
1994	287	\$272,151.84
1995	296	\$266,523.93
1996	312	\$271,648.14
1997	325	\$278,374.37

1998	322	\$457,151.62
1999	340	\$403,446.49
2000	355	\$368,657.36
2001	331	\$464,249.76
2002	336	\$397,031.48
2003	366	\$492,137.78
2004	309	\$487,340.65
2005	321	\$506,766.91
2006	392	\$869,663.60
2007	372	\$502,528.22
2008	393	\$588,188.18
2009	395	\$505,977.75
2010	408	\$503,862.17
2011	423	\$942,631.35
2012	422	\$650,863.58
2013	414	\$667,047.27
2014	421	\$565,609.34
2015	449	\$758,043.31
2016	427	\$662,217.86
2017	470	\$658,759.90
2018	405	\$726,707.00

The Legislature at Work

Each daily session of each house of the Legislature begins with the roll call of the members and a prayer by the Chaplain, who is selected by the members the first day of the session.

Traditionally, the sessions begin at 10:00 a.m. each morning and last until all immediate business to be considered is finished. In the early morning and late afternoon, committee meetings are scheduled to prevent any conflict with the sessions. Late in the session, late afternoon sessions are common. The sessions held at the beginning of the year are of a shorter duration as committees are meeting much of the time to consider legislation referred to their committees.

Some of the activity on the floor is necessary daily routine. For this reason,

The Committee Structure

The House of Representatives has 14 committees and the Senate has 10. Committee membership is determined basically by the interest of the individual members. Although no one member can be expected to be an expert in all fields, the vast at times, members will be away from their desks. Some may be in caucuses, which are informal meetings of the members of one political party, or perhaps testifying for their own bills before Senate or House committees. Others may be involved in hurried conferences with other members, or be seeing constituents or groups from their home districts who are visiting the Capitol. Some of the informal conferences on controversial issues will occur on the floor itself.

Press, radio and television correspondents assigned to the Legislature have been allocated desks along the sides of the podium of the chamber floor so they can follow closely the session business. Most of the media quarters are located on the garden level of the Capitol.

majority of the members, through training or inclination, are highly conversant in certain areas. Effort is made to see that each member is assigned the committee of his choice. When appointments of committee chairmanships are made, it is customary to appoint a member of the majority party as chairman.

Once the legislative session gets underway, the committees concern themselves with all bills assigned to them. Those interested in a particular bill are encouraged to testify before the committee to which the bill is assigned.

Committee study guarantees a fair and impartial hearing upon each bill before committee members vote upon its merits and then determine whether or not it should

Voting

The members are seated at desks facing the Speaker or President. Their desks have microphones to be used when addressing the session. When members wish to address the House, they request recognition from the presiding officer.

The members of the House of Representatives vote through electric scoreboards at the sides of the chamber. By punching a button on their desk, they indicate "yes" or "no" votes through the lighting up of a green or red bulb alongside their names on the boards. These votes are

Senate and House Staff

The staff, at the desks just below the Speaker and the President, process all bills and resolutions through the Legislature.

The Secretary of the Senate and the Chief Clerk of the House, the parliamentarians of their respective chambers, administer the legislative process. Directly responsible to the presiding officers, they are in charge of keeping a record of all business transacted during the sessions. They are responsible for the distribution of all printed bills and in charge of all documents for the session. They record and process each document for each day's business. A bill is said to be "read across the desk" when this processing has

Secretary of the Senate

Jennifer Novak P.O. Box 83720 Boise, ID 83720-0081 (208) 332-1309 be sent out to the Senate or House for consideration by the entire body. Much of the decision-making and evaluation of bills, or proposed laws, is done by committees. Usually the respective houses will follow the recommendations of its committees. However, the members who support or oppose bills will often speak on controversial measures in an attempt to influence the final vote by the entire House or Senate.

automatically totalled. The presiding officer announces the vote after the machine has recorded the same. In the Senate, voting is done by voice roll call vote and recorded on a tally sheet by the Secretary of the Senate. The President of the Senate then announces the vote.

A majority vote in the House and the Senate is 51% of the members present at the time of the vote. There is an exception to this rule which applies in certain issues when a two-thirds majority is required.

been completed. In addition, the Secretary of the Senate and the Chief Clerk of the House have general responsibility for all Senate and House employees, including journal clerks, docket clerks, secretaries and committee staff.

The Idaho Legislature employs approximately 70 to 80 people during legislative sessions to fill various support positions. The Sergeant at Arms in the Senate and the House, under the direction of the Secretary of the Senate and the Chief Clerk of the House, oversee security, pages and doorkeepers.

Chief Clerk of the House

Carrie Maulin P.O. Box 83720 Boise, ID 83720-0038 (208) 332-1141

Publications

Three publications are printed daily by the Legislature. The Senate and House Journals give a chronological account of the daily proceedings, including the roll call vote upon all actions which require a recorded vote.

The Journals are printed during the night and distributed to members before each session in the morning. The Mini-Data, published daily except Monday and available before the session begins each morning, lists House and Senate bills in numerical order, gives an abbreviated description and the last action on each bill. The Weekly Bill Status is published weekly on Monday, lists all bills and resolutions in numerical order, gives more detailed descriptive information and recaps all action on that bill, including roll call votes. The Weekly Bill Status also includes a complete subject index of legislation introduced. Each house of the Legislature prints and distributes all bills, resolutions and memorials introduced the previous legislative day.

Copies of these publications and all bills, resolutions and memorials are available from the Legislative Mail Room located on the garden level of the Capitol.

Legislative Council

The Legislative Council oversees the management responsibilities and permanent staff of the Legislature. The Council, established in 1963, consists of the President Pro Tempore of the Senate, the Speaker of the House of Representatives,

Senate Members

Sen. Brent Hill Sen. Chuck Winder Sen. Abby Lee Sen. Carl Crabtree Sen. Michelle Stennett Sen. Cherie Buckner-Webb Sen. Grant Burgoyne the majority and minority leaders of each house, four senators appointed by the parties of the Senate, two from each party, and four representatives chosen in caucus by the parties of the House of Representatives, two from each party.

House Members

Rep. Scott Bedke Rep. Mike Moyle Rep. Clark Kauffman Rep. Wendy Horman Rep. Mathew W. Erpelding Rep. John McCrostie Rep. Sally Toome

Joint Finance-Appropriations Committee (JFAC)

The Senate Finance Committee and the House Appropriations Committee meet as the Joint Finance-Appropriations Committee (JFAC) to establish the state budget. Meeting daily through most of the legislative session, JFAC members review the executive budget and budget requests of each state department, agency and institution, including requests for construction of capital improvements, as well as other requests for appropriations submitted to the Legislature. JFAC's recommendations on agency budgets are submitted to the Legislature in the form of appropriation bills, and rarely fail to be approved by the full Legislature. JFAC also has been asked by the Legislative Council to review legislative audits of state and local governments.

JFAC Members

Senate Finance Sen. Steve Bair Sen. Dan Johnson Sen. Abby Lee Sen. Jeff Agenbroad Sen. Carl Crabtree Sen. C. Scott Grow Sen. Van T. Burtenshaw Sen. Jim Woodward Sen. Janie Ward-Engelking Sen. Mark Nye

Legislative Services Office

Eric Milstead, Director (208) 334-2475

The Legislative Services Office was created by the Legislature in 1993 to consolidate the nonpartisan staff support to Idaho's citizen legislators. In an effort to coordinate services, a Director of Legislative Services was named to oversee three formerly separate offices. Functions of the Legislative Services Office include:

- Budget and Policy Analysis: assists legislators with the state's budget making process and provides policy advice to individual legislators and legislative committees.
- Legislative Audits: conducts financial post-audits of state agencies -- an effort to ensure state and local government agencies spend funds properly and in accordance with government accounting standards.

House Appropriations

- Rep. Rick Youngblood Rep. Wendy Horman Rep. Neil A. Anderson Rep. Paul Amador Rep. Clark Kauffman Rep. Britt Raybould Rep. Scott A. Syme Rep. Caroline Nilsson Troy Rep. Melissa Wintrow Rep. Sally Toome
- Research and Legislation: conducts research for legislators, drafts legislation, staffs legislative study committees, reviews administrative agency rules, and provides information on the legislative process and legislative history to the public and other state agencies.
- Information Technology: maintains the Legislature's comprehensive computer network, which links all legislative and staff offices, and supports other legislative technology initiatives.

Streamlining legislative staff services represents the Legislature's commitment to "reinventing government" and improving the way government works. An effort to modernize services, the team management concept encourages communication and coordination among all areas of legislative support staff.

Office of Performance Evaluations

Rakesh Mohan, Director (208) 332-1470

Under the direction of the Joint Legislative Oversight Committee, a staff of performance evaluators examines the effectiveness of state agency administration, makes recommendations to the Legislature

Senate Members

Sen. Mark Harris Sen. Dan Johnson Sen. Michelle Stennett Sen. Cherie Buckner-Webb about ways in which state agency operations might be improved, and helps legislators ensure that agencies operate as intended, to maximize the quality of state services provided to Idaho citizens.

House Members

Rep. Mathew W. Erpelding Rep. Paul Amador Rep. Caroline Nilsson Troy Rep. Elaine Smith

Definitions

- **Bill:** A proposal created for the enactmentofanewlaw, the amendment or repeal of a law already in existence, or the appropriation of public money. There is no other vehicle for the enactment of an Idaho law by the Legislature.
- **Concurrent Resolution:** A measure not having the force of law, and normally used for one of three purposes -- to manage and regulate the internal affairs of the Legislature, such as providing for the printing of bills; to express appreciation on the part of the Legislature; or to direct interim studies by the Legislative Council or by executive agencies. Essentially, a concurrent resolution is acted upon in the same manner as a bill. It is not signed by the Governor.
- Joint Memorial: A petition usually addressed to the President, the Congress, or some official or department of the federal government, requesting an action that is within the jurisdiction of the official or body addressed. Essentially, a joint memorial is acted upon in the same manner as a bill and must be passed by both houses. It is not signed by the Governor.
- Joint Resolution: A measure requiring approval of two-thirds majority of both houses; does not have to be signed by the Governor; and is used only to

Referendum and Initiative

The people of the State of Idaho have the power to approve or reject at the polls any act or measure passed by the Legislature. This power is known as the referendum and is granted by the State Constitution in Article III, Section 1. This section also grants the people the power to propose laws and enact them at the polls independent of the Legislature. This power is known as the initiative.

Legal voters may, under such provisions

propose amendments to the Idaho Constitution and to ratify amendments to the United States Constitution.

- Simple Resolution: A measure similar to a joint resolution, but passed by one house of the Legislature. Simple resolutions do not deal with the passing of laws. They are used primarily to express appreciation of the Legislature to companies, individuals, etc., or to make a point on some subject more definite than debate on the floor.
- **Proclamation:** A petition that includes, but is not limited to, a vote of thanks, praise or honor for a special achievement, accomplishment, anniversary or birthday. It is voted upon by both houses.
- Session Laws: The published compilation of bills and resolutions that have passed and become law as a result of action by the current Legislature. The volume of session laws is printed in bill format, showing striking and underscoring, and in the order in which the bills became law.
- Idaho Code: A set of books, approximately 28 volumes, containing all laws of the State of Idaho. These volumes are updated at the close of each legislative session with pocket supplements to reflect all recently passed legislation.

set forth in Chapter 18, Title 34, *Idaho Code*, initiate legislation for consideration by the voters, or demand a referendum vote by the people on any act or measure passed by the Legislature. The referendum was first used in 1936; the initiative in 1938.

To date, twenty-eight initiatives have been attempted, fourteen have been approved by popular vote. Seven referendums have been attempted, and six approved.

How a Bill Becomes a Law

A bill is a proposal for the enactment, amendment, or repeal of an existing law, or for the appropriation of public money. A bill may originate in either the House or the Senate, with the exception of revenue measures, which originate in the House of Representatives. Both the House and the Senate must pass the bill by a majority vote, and the Governor must then sign the bill into law. If the Governor vetoes a bill it can become law if both the House and the Senate approve the bill with a two-thirds majority of those present. If the Governor does not sign or veto a bill within five days (Sundays excepted) of receipt, the bill becomes law. Once the Legislature adjours "sine die," the Governor has ten days to act on a bill.

Introduction

A member, group of members, or a standing committee, of the House or Senate, may introduce a bill. After the 20th day of the session in the House and the 12th day in the Senate, only a committee can introduce a bill. Only certain committees can introduce bills after the 35th day of the session. In the House: State Affairs, Appropriations, Education, Revenue and Taxation, and Ways and Means. In the Senate: State Affairs, Finance, and Judiciary and Rules.

The original bill and fifteen copies are presented to the Chief Clerk who assigns the bill a number. The bill is then introduced by being read on the Order of Business "Introduction and First Reading of Bills." Bills that have been passed by the other house are received and placed on the same Order of Business and treated in the same manner as new bills.

First Reading

If a bill is introduced in the House of Representatives, the bill is read for the first time, then the Speaker of the House refers it to the Judiciary, Rules, and Administration Committee for printing. Upon printing, the House receives the bill once again, where the Speaker refers it to one of the standing committees. A similar proceedure takes place when a bill is introduced in the Senate.

Reports of Standing Committees

Each committee to which a bill is referred conducts a study of all information that may help the committee determine the scope and effect of the proposed law. Studies may include research, hearings, expert testimony, and statements of interested parties. A bill may report out of committee with one of the following recommendations:

- 1. Do pass.
- 2. Without recommendation.
- 3. To be placed on General Orders for Amendment.
- 4. Do not pass. (Bills are seldom released from committee with this recommendation.)
- 5. Withdrawn with the privilege of introducing another bill.
- 6. Referred to another standing committee.

If a committee reports a bill out and does not recommend an action that keeps it from going to the floor, the bill is then placed on second reading. Many bills are not reported out and "die in committee." Special rules of the House apply when the committee does not desire to report out a bill for consideration by the entire House.

Second Reading

When a bill is reported out of committee, it is placed on the second reading calendar and is read again. The following legislative day, the bill is automatically on third reading unless other action has been taken.

Third Reading

The Clerk is required to read the entire bill section by section when it is on the Order of Business, "Third Reading of Bills." It is normal procedure, however, for the members to dispense with this reading at length. At the third reading members of the House or Senate debate, then take a final vote on passage of the bill. Each bill is sponsored by a member who is known as the "floor sponsor," who opens and closes debate in favor of passage of the bill. After debate has closed, House members vote on the electronic voting machine. Each member present can cast either an "aye" or "nay" vote. A bill is passed by a majority of those present.

The Chief Clerk files any bills that fail to pass. If a bill passes, it moves on to the Senate where it goes through a similar process.

Senate Action on House Bills

After the final action by the Senate on a House bill, it returns to the House with a message explaining the Senate's action. The message is read to the House. If the bill passed the Senate without amendment, it is enrolled by the House Judiciary, Rules and Administration Committee, signed by the Speaker of the House of Representatives and the President of the Senate and transmitted to the Governor for his action.

Committee of the Whole

When a printed bill is to be amended, it is referred to the Committee of the Whole for amendment. At the proper Order of Business, the House resolves itself into the Committee of the Whole House and the entire membership sits as one committee to consider changes to both House and Senate bills.

When a House bill has been amended by the Committee of the Whole, and the amendment(s) accepted by the House, it is referred to the engrossing committee. Amendments are inserted into the bill and the engrossed bill is then placed back on the calendar to be considered as a new bill.

Governor's Action

After receiving a bill passed by both the House and Senate, the Governor may:

- 1. Approve the bill by signing it within five days after its receipt (except Sundays), or within ten days after the Legislature adjourns at the end of the session ("sine die").
- 2. Allow the bill to become law without his approval by not signing it within the five days allowed.
- 3. Disapprove (veto) the bill within five days and return it to the house of origin giving his reason for disapproval, or within ten days after the Legislature adjourns "sine die."

A bill may become law over the Governor's veto if both houses vote to override the veto by a two-thirds majority vote of the members present in each house.

When the Governor approves a bill, or the bill becomes a law without his signature, or after his veto is overturned, the bill is sent to the Secretary of State, who assigns the bill a chapter number in the Idaho Session Laws. Most bills become law on July 1, except in the case of a bill containing an emergency clause or other specific date of enactment. The final step is the addition of new laws to the Idaho Code, which contains all Idaho law.

Source: www.legislature.idaho.gov

History of Reapportionment

On June 05, 2001, Idaho's first Commission on Reapportionment convened to establish legislative and congressional district boundaries to be in effect for the next decade beginning with the 2002 election.

Once every ten years after each census, as required by law, or when directed by the Idaho Supreme Court, Idaho's legislative and congressional districts are redrawn. For the first time, Idaho used a citizens' commission to redraw legislative and congressional district boundaries. Before Idaho voters amended the state Constitution in 1994 to create a Reapportionment Commission, redistricting was done by a committee of the Idaho Legislature. The original and still primary reason for conducting a national census every ten years is to determine how the 435 seats in the United States House of Representatives are to be apportioned among the 50 states. Each state receives its share of the 435 seats in the U.S. House based on the proportion of its population to that of the total U.S. population. For example, the population shifts during the 1990's resulted in the Northeastern states losing population and therefore seats in Congress to the Southern and the Western states.

Apportionment determines each state's power, as expressed by the size of their congressional delegation, in Congress and, through the electoral college, directly affects the selection of the president (each state's number of votes in the electoral college equals the number of its representatives and senators in Congress). Like all states, Idaho has two U.S. senators. Based on our 1990 population of 1,006,000 people and our 2000 population of 1,293,953, and relative to the populations of the other 49 states, Idaho will have two seats in the U.S. House of Representatives. Even with the state's 28.5% population increase from 1990 to 2000, Idaho will not be getting a third seat in the U.S. House of Representatives. Assuming Idaho keeps growing at the same rate it did through the decade of the 1990's, it will likely be 30 or 40 years (after 3 or 4 more censuses) before Idaho gets a third congressional seat.

Redistricting is the process of redrawing the boundaries of legislative and congressional districts within each state to achieve population equality among all congressional districts and among all legislative districts. The U.S. Constitution requires this be done for all congressional districts after each decennial census. The Idaho Constitution also requires that this be done for all legislative districts after

2001 Redistricting Commission

Kristi Sellers, Chubbuck (Co-chair) Dean Haagenson, Coeur d'Alene Karl Shurtliff, Boise John Hepworth, Twin Falls (resigned 12/04/2001) each census. The democratic principle behind redistricting is "one person, one vote." Requiring that districts be of equal population ensures that every elected state legislator or U.S. congressman represents very close to the same number of people in that state, therefore, each citizen's vote will carry the same weight.

The census records population changes and is the legally recognized basis for redrawing electoral districts of equal population. In a democracy, it is important for all citizens to have equal representation.

Based on the 1990 census, each Idaho congressman represented close to 503,400 people after the last redistricting ten years ago. As the decade progressed and Idaho experienced rapid growth, particularly in its urban areas, the population of the two congressional districts have grown unevenly and beyond that ideal size. Based on the 2000 census figures, our two congressmen will each represent about 647,000 people. Unlike in the U.S. House of Representatives, representation in the U.S. Senate is not based on a state's population. Each state gets two Senate seats regardless of how large or small-population wise-they are. Therefore, each state's two U.S. senators represent all of that state's citizens.

Idaho had 35 legislative districts during the 1990's-the Idaho Constitution says that there can be no less than 30 nor more than 35 legislative districts. Each legislative district is represented by one senator and two representatives. The legislative districts are not further divided, however. Like the senator, each representative serves the entire district. Based on the 1990 census, each state legislator represented about 28,800 people after the last redistricting ten years ago. Based on the 2000 census figures, each of the 105 state legislators will represent about 37,000 people to start off the first decade of the third millennium.

Tom Stuart, Boise (Co-chair) Ray Givens, Coeur d'Alene

Derlin Taylor, Burley (appointed 12/05/2001)

Chronology of 2001 Commission

March 23, 2001

The U.S. Census Bureau delivered the Census 2000 population, race and ethnicity data for Idaho. Idaho's 2000 population: 1,293,953, a 28.5% growth rate from 1990. The growth was concentrated primarily in Kootenai, Canyon and Ada counties with the rest of the state experiencing little change in population.

June 5, 2001

Idaho Secretary of State Pete T. Cenarrusa issued order officially forming the Commission.

August 22, 2001

Plan C15, a two district congressional redistricting plan is approved by the commission. Plan L66, a thirty-five district legislative redistricting plan is approved by the commission.

November 29, 2001

In Smith et al v. Idaho Commission on

Chronology of 2011 Commission

First Commissioners

Allen Andersen, Co-Chair Julie Kane George Moses

Second Commissioners

Ron Beitelspacher, Co-Chair Shauneen Grange Elmer Martinez

April 11, 2011

The U.S. Census Bureau released the 2010 detailed population data for Idaho.

May 5, 2011

The Idaho Legislative Services Office announces the release of Maptitude Online for Redistricting. The public is invited to begin using the Maptitude program to draw redistricting maps to submit to the Commission.

September 15, 2011

The First Commissioners were unable to agree on a legislative or a congressional redistricting plan and failed to submit any plans to the Secretary of State as required *Redistricting et al*, a unanimous Idaho Supreme Court ruled Plan L66 unconstitutional. Court directed the Commission to adopt a new legislative redistricting plan.

January 8, 2002

PlanL91,a35-district legislative redistricting plan is adopted by the Commission.

March 1, 2002

In *Bingham County et alv. Idaho Commission on Redistricting et al*, the Idaho Supreme Court ruled Plan L91 violated the U.S. Constitution and ordered the Commission to adopt a new legislative redistricting plan. **March 9, 2002**

PlanL97,a35-district legislative redistricting plan is adopted by the Commission.

April 19, 2002

Idaho Supreme Court denied the final two petitions challenging Plan L97.

Evan Frasure, Co-Chair Lou Esposito Lorna Finman

Dolores Crow, Co-Chair Randy Hansen Sheila Olsen

by law. After their 90-day deadline passed, the Secretary of State filed a lawsuit with the Idaho Supreme Court, as did the GOP commissioners. The Supreme Court held that it lacked jurisdiction because no plan had been filed, and therefore dismissed the GOP commissioners' suit, and denied some of the Secretary of State's requested relief, but held that the Secretary of State could convene a new commission. The Secretary of State issued an order on September 13, 2011, convening a second 2011 Redistricting Commission, and starting the clock on another 90-day period.

Legislative

October 14, 2011

The Second Redistricting Commission unanimously adopted L87 as the plan for Idaho's new legislative districts.

October 17, 2011

The Second Redistricting Commission adopted C52 on a 4-2 vote as the plan for Idaho's new congressional districts.

November 16, 2011

A challenge was filed with the Idaho Supreme Court by Twin Falls County to Plan L87, the legislative redistricting plan adopted by the Redistricting Commission on October 14, 2011.

December 8, 2011

The Idaho Supreme Court schedules arguments to be heard in the Twin Falls challenge to Plan L87 for January 5, 2012. A second lawsuit against L87 was filed with the Idaho Supreme Court on December 7, 2011.

December 21, 2011

The Attorney General's office files a brief in response to the Twin Falls challenge.

December 27, 2011

The Petitioners in the Twin Falls case filed a brief in support of their challenge. The Idaho Supreme Court schedules oral arguments to

be heard in the Benewah County challenge for January 19, 2012.

December 21, 2011

Ada and Canyon Counties file a brief of Amicus Curiae with the Supreme Court.

January 18, 2012

The Idaho Supreme Court rules that the legislative redistricting plan adopted by the Redistricting Commission (L87) violated the Idaho Constitution and was therefore invalid.

January 26, 2012

Pursuant to the order of the Idaho Supreme Court, under Idaho Code 72-1501(2), the Second Commission reconvenes in order to revise Plan L87.

January 27, 2012

The Second Redistricting Commission votes unanimously to adopt Plan L93 as the new legislative redistricting plan.

January 30, 2012

The Redistricting Commission held its final meeting and delivers Plan L93 to the Secretary of State's office. The Plan goes into immediate effect for future elections.



Senate



Jeff Agenbroad (R) District 13 (Canyon County) Term: 2 (2016–2020)

3615 Portland Avenue, Nampa, 83636 Phone: (208) 466-9315 Email: jagenbroad@senate.idaho.gov Occupation: Banker

Boise-born 5th-generation Nampa resident; Nampa High School; Univ. of Idaho (bus. fin.); NW Ag Credit School, Washington State Univ.; Pacific Coast Banking School, Univ. of Washington. Commercial banker, small business owner/

entrepreneur. Vice president - Zions Bank; Past chairman, St. Alphonsus Medical Center in Nampa; past vice chairman, Nampa Chamber; past president, Snake River Stampede; treasurer, board member, YourHealth Idaho; spouse: Patricia; two children.



Kelly Anthon (R) District 27 (Cassia & Minidoka Counties) Term: 3 (2014–2020)

725 E. 300 S. Burley 83318 Phone: (208) 654-4099 Email: kanthon@senate.idaho.gov Occupation: Attorney/City Administrator

Born in Burley, Idaho; Graduate of Declo High School; B.A. from Brigham Young University; J.D. from University of Idaho; former City Attorney, civil litigator, and Prosecuting Attorney; Certified Public Risk Manager; Spouse: Joelle Anthon; five children.



Steve Bair (R) District 31 (Bingham County) Term: 7 (2006–2020)

947 W. 200 South, Blackfoot, 83221 Phone: (208) 684-5209 Email: sbair@senate.idaho.gov Occupation: Retired Farmer, working for Agri-service

Born and raised in Blackfoot; Graduated from Snake River HS; Graduated with Exemplary Leadership Award from Ricks College, Farm Crops Program; 38 year Boy Scout of America Leader; Spouse: Lori Kae; five children. **Regina M. Bayer** (R) District 21 (Ada County) Term: 1 (2019-2020) (Appointed in January 2019 to fill a Senate vacancy in District 21.)

265 E. Calderwood Drive Meridian 83642 Phone: (208) 888-0080 Email: rbayer@senate.idaho.gov **Occupation:** Real Estate Broker (Retired)

Possesses over 30 years of experience in a successful real estate career; previous co-owner of several small businesses involving imports, manufacturing, and wholesale with experience in

retail sales, bookkeeping, and accounting; spouse: Dieter (former member Idaho House of Representatives); three children.

Bert Brackett (R) District 23 (Elmore, Owyhee & Twin Falls Counties) Term: 7 (2008–2020) (Served 2 terms, House 2005-2008)

48331 Three Creek Highway, Rogerson, 83302 Phone: (208) 857-2217 Email: bbrackett@senate.idaho.gov Birthdate: 10/17/1944 Occupation: Rancher

Born October 17, 1944, in Twin Falls, Idaho; 1962 graduate of Hagerman High School; B.S. in agriculture, University of Idaho; 116th Armored Cavalry, Idaho National Guard;

rancher; President Idaho Cattle Association; Chairman Idaho Rangeland Resource Commission; 1996 Cattleman of the Year; spouse: Paula; children: Lori Blatner, Ira Brackett, Jani Revier, Gus Brackett, and Jake Brackett.

Cherie Buckner-Webb (D)

District 19 (Ada County) Term: 4 (2012–2020) (Served 1 term, House 2010-2012)

2304 W. Bella St., Boise, 83702 Phone: (208) 343-2650 Email: cbucknerwebb@senate.idaho.gov **Occupation:** Business Owner/Executive Coach

Born in Boise, Idaho. BS in Management and Organizational Leadership, George Fox University; MSW in Management/ Community Planning/Social Work Administration, Northwest Nazarene University. Spouse: Henry Webb; two children and one granddaughter.









Grant Burgoyne (D) District 16 (Ada County) Term: 3 (2014–2020) (Served 3 terms, House 2008-2014)

2203 Mountain View Dr., Boise , 83706 Phone: (208) 377-5729 Email: gburgoyne@senate.idaho.gov Occupation: Attorney, mediator, and arbitrator

Born in Ketchikan, Alaska; B.A. in history from the University of Idaho; J.D. from the University of Kansas School of Law; Managing Partner of the Boise law firm of Mauk & Burgoyne, 1997-2012; adjunct professor of employment law at Boise State

University, 2002-2007; co-author of Idaho Employment Policies Handbook; spouse: Christy (39 years); two childrren.



Van T. Burtenshaw (R)

District 35 (Butte, Clark, Fremont & Jefferson Counties) **Term:** 1 (2018-2020) (Served 2 terms, House (2014-2018)

1329 E. 1500 N., Terreton, 83450 Phone: (208) 663-4607 Email: vburtenshaw@senate.idaho.gov Occupation: Farmer/Rancher

Graduate of West Jefferson High School and Ricks College; in the agriculture and livestock business for 33 years; livestock dealer for B&B Cattle, Burtenshaw Cattle, and Superior

Livestock Auction, partnership in North Dakota trucking business; spouse: Joan"Joni" Marie.



Don Cheatham (R) District 3 (Kootenai County) Term: 1 (2018–2020) (Served 2 terms, House 2014-2018)

P.O. Box 2011, Post Falls, 83877 **Phone:** (208) 457-1711 **Email:** dcheatham@senate.idaho.gov **Occupation:** Retired Reg. Dir., US Dept. of Homeland Security/Banking VP/Police Supervisor

B.S. in criminal justice; U.S. Air Force veteran; Vice President/ Regional Manager for Protective Services with the Bank of America for southern California, southern Nevada and Arizona;

retired as detective supervisor after 24-1/2 years in law enforcement; spouse: Lynn.

CHAPTER 4: Legislative Branch

Carl Crabtree (R)

District 7 (Bonner, Clearwater, Idaho, & Shoshone Counties) Term: 2 (2016–2020)

36 White Tail Acres Ln, Grangeville, 83530 Phone: (208) 983-2176 Email: ccrabtree@senate.idaho.gov Occupation: Rancher

Rancher/owner with wife in registered beef cattle business and small livestock trucking business; former University of Idaho extension agent; former Idaho County weed supervisor; managed the Idaho County 4-H program for 27 years; past

president, Idaho Cattle Association; past president, Idaho Beef Council; served National Cattlemen's Beef Association board, chairing two national committees; awarded Beef Magazine's "Trailblazer of the Year for 2007," an award that recognizes leadership accomplishments in the beef industry; spouse: Carolyn.

Lori Den Hartog (R) District 22 (Ada County) Term: 3 (2014–2020)

P.O. Box 267, Meridian, 83680 Phone: (208) 779-2022 Email: ldenhartog@senate.idaho.gov **Occupation:** Homemaker

Born in Escondido, CA; graduate of Nampa Christian High School; B.A. in business administration/public administration from Dordt College; spouse: Scott.

C. Scott Grow (R) District 14 (Ada County) Term: 2 (2018-2020) (Appointed in December 2018 to fill House vacancy in District 14)

4699 W. Temple Drive, Eagle, 83646 Phone: (208) 807-0316 Email: sgrow@senate.idaho.gov Occupation: Business Owner

Idaho native raised in Boise; small business owner, business consultant, retired CPA; spouse: Rhonda; eight children.

Legislative











Jim Guthrie (R) District 28 (Bannock & Power Counties) Term: 4 (2012–2020 (Served 1 term, House, 2010-2012)

320 S. Marsh Creek Roar, Inkom, 83245 Phone: (208) 251-9303 Email: jguthrie@senate.idaho.gov Occupation: Rancher/Business Owner

Born in Pocatello, Idaho; graduate, Marsh Valley High School; member, Marsh Valley School District Board of Trustees, 1995-2001; Bannock County Commissioner, 2001-2007; three children;.



Mark Harris (R)

District 32 (Bear Lake, Bonneville, Caribou, Franklin, Oneida & Teton Counties) Term: 3 (2015–2020)

1619 Eight Mile Creek Road, Soda Springs, 83276 Phone: (208) 547-3360 Email: mharris@senate.idaho.gov Occupation: Rancher

Born in Montpelier Idaho; Graduate of Soda Springs High School; B.A. Political Science from Utah State University; Rancher in Bear Lake and Caribou Counties; Board Member of

Bear Lake Memorial Hospital; Former Board Member of Idaho Cattle Association and Former State Board Member of Idaho Farm Bureau; Spouse: Cheryl; four children.



Lee Heider (R) District 24 (Twin Falls County) Term: 5 (2010–2020

1631 Richmond Dr., Twin Falls, 83301 Phone: (208) 731-1631 Email: lheider@senate.idaho.gov Occupation: Retired, Contractor/Broker

Born in Twin Falls; bachelor's degree, Brigham Young University; master's of public administration, Ball State University; Vice Mayor, Twin Falls; Eagle Scout and Silver Beaver awards, Boy Scouts of America; member, Pacific

Fisheries Commission; spouse: Jan; six children..

Brent Hill (R) District 34 (Bonneville & Madison Counties) Term: 10 (2000–2020) 1010 S. 2nd E., Rexburg, 83440 Phone: (208) 356-7495 Email: bhill@senate.idaho.gov Occupation: Certified Public Accountant/Certified Financial Planner (Retired)

Born in Rigby; graduated Madison High School in 1967; B.S. in accounting from Utah State University; spouse: Julie; four children.

Dan G. Johnson (R) District 6 (Lewis & Nez Perce Counties) Term: 5 (2011–2020)

P.O. Box 2117, Lewiston, 83501 Phone: (208) 816-1164 Email: djohnson@senate.idaho.gov Occupation: Consultant

Appointed December 2011, to fill a Senate vacancy in District 7; born in Salina, Kansas; bachelor's degree in forest management, University of Idaho, 1989; master's degree in forest economics, Virginia Tech, 1991; Leadership Idaho

Agriculture graduate; Idaho Certified Public Managers graduate; spouse: Jean; six children.

Maryanne Jordan (D) District 17 (Ada County) Term: 3 (2015–2020)

312 N. Atlantic St., Boise, 83706 **Phone:** (208) 859-1931 **Email:** mjordan@senate.idaho.gov **Occupation:** Retired small business owner

Appointed March 2015 to fill a Senate vacancy in District 17; bachelor's degree in political science, San Jose State University; former president of the Boise City Council; spouse: Rocky; two children.







Legislative





Todd M. Lakey (R) District 12 (Canyon County) Term: 4 (2012–2020)

12905 Venezia Court, Nampa, 83651 Phone: (208) 908-4415 Email: tlakey@senate.idaho.gov Occupation: Attorney

Born in Portland, Oregon; Bachelor of Science, Brigham Young University; Juris Doctorate, Lewis and Clark Northwestern School of Law; Canyon County Deputy Prosecutor and County Commissioner; Officer U.S. Army Reserve; spouse: Jan; five children.



Abby Lee (R)

District 9 (Adams, Canyon, Payette & Washington Counties) **Term:** 3 (2014–2020)

5370 Elmore Road, Fruitland, 83619 Phone: (208) 250-6744 Email: alee@senate.idaho.gov Occupation: Public Relations

B.A. in communications from Brigham Young University; M.S. from Boise State University; spouse: Brian; two children.



Dave Lent (R) District 33 (Bonneville County) Term: 1 (2018-2020)

1186 Caysie Circle, Idaho Falls, 83402 Phone: (208) 521-0716 Email: dlent@senate.idaho.gov Occupation: Nuclear Facility Training Manager

Graduate of Eastern Idaho Technical College and Idaho State University; training manager for Fluor Idaho at the Idaho National Laboratory (INL) overseeing both regulatory and facility specific training programs; spouse: Terri. Patti Anne Lodge (R) District 11 (Canyon County) Term: 10 (2000–2020)

P.O. Box 96, Huston, 83630 Phone: (208) 459-7158 Email: palodge@senate.idaho.gov Occupation: Agri-Business Owner/ Retired Educator

Born in Pittsburgh, PA; Idahoan since age 4; B.A. in history/ secondary education, Marylhurst University; graduate studies at BSU, University of Idaho, Idaho State University and Albertson College of Idaho; NNU; Catholic; Chairman

Senate Judiciary and Rules Committee 2012 to present; spouse: Edward J. Lodge; three. children.

Fred S. Martin (R) District 15 (Ada County) Term: 4 (2012–2020)

3672 Tumbleweed Pl., Boise, 83713 Phone: (208) 447-9000 Email: fmartin@senate.idaho.gov Occupation: Retired; Teacher, Businessman and CEO

Born Tyhee, ID; graduated from: BYU-ID; Institute of Religion at USU; Medical Training Ctr, Ft. Sam Houston, TX; NCO School; attended ISU; State Boards: ID Council Suicide Prevention, ID Immunization Assessment, ID Child Welfare

Steering Committee; ID National guard; Boy Scouts of America: Scout Master; Eagle Scout; Duty to God Award; District Commissioner; Bureau Chief, US Congressman; Sergeant at Arms; ID State Senate; spouse Darla; six children.

Dean M. Mortimer (R)

District 30 (Bonneville County) Term: 6 (2008–2020) (Served 1 term, House 2007-2008)

7403 S. 1st East, Idaho Falls, 83404 Phone: (208)-709-2810 Email: dmortimer@senate.idaho.gov Occupation: Builder/Developer

Business owner; Associates Degree from Ricks College; Bachelor's Degree in Communications and Master's Degree in Business Administration from Utah State University; Retired Mortgage Banker of 31 years; Spouse: Judy Woodbury Mortimer; four children.



Legislative









David Nelson (D) District 5 (Benewah & Latah Counties) Term: 1 (2018-2020)

804 East E Street, Moscow, 83843 Phone: (208) 301-2266 Email: dnelson@senate.idaho.gov Occupation: Engineer

Fourth-generation Idahoan who grew up on a Genesee wheat ranch; graduate of the University of Idaho; career outside of Idaho in the oil and gas industry; after both left Chevron he and his boss started a company which grew to more than 50

employees working in Idaho, Texas and Argentina; spouse: Nancy; two children.



Mark Nye (D) District 29 (Bannock County) Term: 2 (2016–2020) (Served 1 term, House, 2014-2016)

P.O. Box N, Pocatello, 83205 Phone: (208) 221-6109 Email: mnye@senate.idaho.gov Occupation: Country lawyer

Graduate of Pocatello High School, Harvard University, and University of Idaho College of Law; past president, Idaho State Bar; former Commissioner, Idaho Centennial Commission; spouse: Eva; four children.



Jim Patrick (R) District 25 (Jerome & Twin Falls Counties) Term: 4 (2012–2020) (Served 3 terms, House 2006-2012)

2231 E. 3200 N., Twin Falls, 83301 Phone: (208) 733-6897 Email: jpatrick@senate.idaho.gov Occupation: Farmer

Born in Twin Falls, Idaho; B.S. in agricultural economics and business management, University of Idaho; 116th National Guard; Director, Salmon River Canal Company; President-IBC; Director-IMCB; Secretary/Treasurer-NDBC; Eagle Scout; spouse: Afton; two children. Jim Rice (R) District 10 (Canyon County) Term: 5 (2010–2020)

1011 Teton Ave., Caldwell, 83605 Phone: (208) 891-4178 Email: jrice@senate.idaho.gov Occupation: Attorney

Appointed March 1, 2012, to fill a Senate vacancy in District 10; graduated from Melba High School and attended Brigham Young University; law degree from William Howard Taft University in California; served as a precinct committeeman; eight children.



Mary Souza (R) District 4 (Kootenai County) Term: 3 (2014–2020)

P.O. Box 2223, Coeur d'Alene, 83816 Phone: (208) 818-2356 Email: msouza@senate.idaho.gov Occupation: Small Business Co-owner

Born in Spokane, WA; graduated from Holy Names Academy; B.S. in nursing from Pacific Lutheran University; M.S. in health education from Whitworth University; former critical care R.N. and nursing instructor; has co-owned a small business for 30 years; spouse: Rick; four children.

Michelle Stennett (D) District 26, (Blaine, Camas, Gooding & Lincoln Counties) Term: 5 (2010–2020)

P.O. Box 475, Ketchum, 83340 Phone: (208) 726-8106 Email: mstennett@senate.idaho.gov Occupation: Self-employed

Graduate Newman High, Wausau, WI; B.A. University of Oregon, International Relations/Environmental Studies; B.A. Romance (Latin) Languages; Certificate of Degrees, University of Poitiers, France; Certificate for the Legislative Energy Horizon Institute through the University of Idaho.





Steven P. Thayn (R) District 8 (Boise, Custer, Gem, Lemhi & Valley Counties) Term: 4 (2012–2020) (Served 3 terms, House 2007-2012)

5655 Hillview Rd., Emmett, 83617 Phone: (208)365-8656 Email: sthayn@senate.idaho.gov Occupation: Teacher/Farmer

Born in Richland, Washington; 1972 graduate of Emmett High School; Treasure Valley Community College and Boise State University, B.S. Political Science; LDS; author of three books: "The Thayn Doctrine," "Improving the Rx" and "A Parent's Guide to Idaho Education"; spouse: Sheryll; eight children.



Steve Vick (R) District 2 (Kootenai County) Term: 5 (2010–2020)

2140 E. Hanley Ave., Dalton Gardens, 83815 Phone: (208)332-1345 Email: sjvick@senate.idaho.gov Occupation: Business owner

Born in Great Falls, Montana; bachelor's degree in engineering, Montana State University; Montana House of Representatives, 1994-2001; Basketball coach, 1992-2009; spouse: Cheryl Ann; three sons, one child.



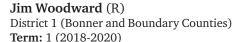
Janie Ward-Engelking (D) District 18 (Ada County) Term: 4 (2013–2020) (Served 1 term, House 2012-2013)

3578 S. Crosspoint Ave., Boise, 83706 Phone: (208) 385-9564 Email: jwardengelking@senate.idaho.gov Occupation: Retired teacher

Born in Caldwell, Idaho; attended Whittier College; B.S. from Idaho State University; master's degree from Boise State University; classroom teacher for 33 years; active community member, trainer and facilitator for College of Western Idaho; spouse: Kay Frank Engelking. Chuck Winder (R) District 20 (Ada County) Term: 6 (2008–2020)

5528 N. Ebbetts Ave., Boise, 83713 Phone: (208) 853-9090 Email: cwinder@senate.idaho.gov Occupation: Businessman

Bachelor's degree in political science, College of Idaho; businessman; former chairman, Idaho Transportation Board; former naval aviator; Credit Rating Enhancement Commmittee; Governor's Housing Committee; Endowment Fund Investment Board; spouse: Dianne; two children.



P.O. Box 151, Sagle, 83860 Phone: (208) 946-7963 Email: jwoodward@senate.idaho.gov Occupation: Small Business Owner

Raised in Bonners Ferry and Sandpoint; graduate of the University of Idaho with B.S. in mechanical engineering; U.S. Navy submarine officer with 21 years of active and reserve service; owner/operator of a heavy construction company; spouse: Brenda; two children.

American Women's League Chapter House

Photo Courtesy of Idaho State Historical Society





House of Representatives



Chris Abernathy (D) District 29 (Bannock Coumnty) Term: 1 (2018-2020)

1768 S. Grant, Pocatello, 83204 Phone: (208) 317-3770 Email: cabernathy@house.idaho.gov Occupation: IBEW Journeyman Wireman

Raised in Pocatello; graduate of Highland High School; International Brotherhood of Electrical Works (IBEW) apprenticeship program; member for 24 years; served on the executive board for Local 449; one child.



James "Jim" Addis (R) District 4 (Kootenai County) Term: 1 (2018-2020)

P.O. Box 645, Coeur d'Alene, 83816 Phone: (208) 209-7175 Email: jaddis@house.idaho.gov Occupation: Small Business Owner

Resident of Coeur d'Alene; graduate of Washington State University with bachelor's degree in economics and business management; operated Tom Addis Dodge and Lake City Ford-Lincoln for 18 years; two-time past president of Idaho Auto Dealers Assoc.; spouse: Terri; one child.



Paul Amador (R) District 4 (Kootenai County) Term: 2 (2016–2020)

333 W. Vista Drive, Coeur d'Alene, 83815 Phone: (208) 497-2470 Email: pamador@house.idaho.gov Occupation: University administrator

Graduate of University of Nevada, Reno, M.A. educational leadership, Ph.D. educational leadership; California State University, Fresno, B.S. agricultural economics; current director of program development, University of Idaho, Coeur d'Alene; affiliate faculty, College of Letters, Arts, and Social Sciences, University of Idaho; owner, Amador Education Consulting and Development; owner,

University of Idaho; owner, Amador Education Consulting and Development; owner, Trinity Farms; board of directors, Couer d'Alene Arts and Culture Alliance; member, CDA 2030 Education and Learning Committee; member, Educate Idaho Network Team; chair, North Idaho Tourism Summit; spouse: Julie. Neil A. Anderson (R) District 31 (Bingham County) Term: 4 (2012–2020)

71 S. 700 West, Blackfoot, 83221 Phone: (208) 684-3723 Email: nanderson@house.idaho.gov Occupation: Retired Financial Advisor, Rancher

Born in Rexburg, Idaho; graduate of Ricks College and Idaho State University; employed by U.S. West in various management roles and by Edward Jones Investments; spouse: Sue; four children.



Robert Anderst (R) District 12 (Canyon County) Term: 4 (2012–2020)

7401 E. Grey Lag Dr., Nampa, 83687 **Phone:** (208) 440-6565 **Email:** randerst@house.idaho.gov **Occupation:** Team Leader Title One Canyon County

Born in Pocatello, Idaho; graduated from Highland High School and Idaho State University (Business Management and Marketing); Realtor since 1992; spouse: LaDawn; two children.

Kevin Andrus (R) District 28 (Bannock & Power Counties) Term: 1(2018-2020)

6948 E. Old Oregon Trail, Lava Hot Springs, ID, 83246 Phone: (208) 332-1045 Email: kandrus@house.idaho.gov Occupation: Rancher/Horse Trainer

Born in Pocatello and raised on a ranch outside of Lave Hot springs; graduate of Marsh Valley High School; graduate of BYU-Idaho with bachelor's degree in agriculture business; Idaho State University for M.B.A.; employed on family ranch in Lava Hot Springs.





Randy Armstrong (R) District 28 (Bannock & Power Counties) Term: 2 (2016–2020)

P.O. Box 8, Inkom, 83245 Phone: (208) 251-8157 Email: armstrong@house.idaho.gov Occupation: Retired

Born and raised in Bannock County; B.S. in business from Idaho State University; senior vice president of an international investment company for 40 years; school board member; profoundly proud and loyal citizen of Idaho; spouse: Paige; children: many.



Vito Barbieri (R) District 2 (Kootenai County) Term: 5 (2010–2020)

564 E. Prairie Ave., Dalton Gardens, 83815 Phone: (208)-620-0873 Email: vbar@house.idaho.gov Occupation: Retired Attorney

Born in Bexar County, Texas; law degree, Western State University College of Law, Fullerton, CA; spouse: Joy; three children.



Scott C. Bedke (R) District 27 (Cassia & Minidoka Counties) Term: 10 (2000–2020)

P.O. Box 89, Oakley, 83346 Phone: (208) 862-3619 Email: sbedke@house.idaho.gov Occupation: Rancher

Born in Twin Falls; graduated Oakley High School; bachelor's degree in finance from Brigham Young University; Chair Economic Outlook & Revenue Assessment Committee; Credit Rating Enhancement Committee; Speaker of the House; LDS; spouse: Sarah; four children. Steve Berch (D) District 15 (Ada County) Term: 1 (2018-2020)

P.O. Box 4903, Boise, 83711 Phone: (208) 890-9339 Email: sberch@house.idaho.gov Occupation: Businessman

Graduate of State University of New York at Albany with Bachelor's degree in marketing; graduate of the University of Minnesota with M.B.A. in management information systems; worked for Hewlett Packard for over 35 years; owner of Steve Berch Consulting LLC providing business planning and process consulting for local companies; spouse: Leslie; one child.



Megan Blanksma (R) District 23 (Elmore, Owyhee & Twin Falls Counties) Term: 2 (2016–2020)

595 S. Thacker Road, Hammett, 83627 Phone: (208) 366-7976 Email: mblanksma@house.idaho.gov Occupation: Agribusiness Owner/Operator

Graduate of Nampa High School; B.S. in economics from University of Idaho; spouse: Jeffery; children: Adrie and Tucker.

Judy Boyle (R) District 9 (Adams, Canyon, Payette & Washington Counties) Term: 6 (2008–2020)

P.O. Box 57 Midvale, 83645 Phone: (208) 355-3225 Email: jboyle@house.idaho.gov Occupation: Rancher/Freelance Writer

Attended Lassen Community College, Boise State University, and University of Idaho; natural resources director for former Congresswoman Helen Chenoweth; named one of the 100 most influential people in Idaho; two children.







Greg Chaney (R) District 10 (Canyon County) Term: 3 (2014–2020)

P.O. Box 489, Caldwell, 83606 Phone: (208)-322-1055 Email: gchaney@house.idaho.gov Occupation: Attorney

Graduate of Kuna High School; B.A. in communications and political science from Boise State University; pursuing J.D. at Concordia University School of Law; spouse: Sarah.



Sue Chew (D) District 17 (Ada County) **Term:** 7 (2006–2020)

1304 Lincoln Ave., Boise, 83706 Phone: (208)-332-1049 Email: schew@house.idaho.gov Occupation: Adjunct Professor/Licensed Pharmacist

Born in Oakland, CA; bachelor's degree in biology and natural resources, UC Berkeley; Pharm.D., UC San Francisco; professor; member United Vision for Idaho and Women in Government; 2014 Idaho Democratic Party Legislator of the Year.



Chad Christensen (D) District 32 (Bear Lake, Bonneville, Caribou, Franklin, Oneida & Teton Counties) Term: 1 (2018-2020)

3890 E. 65th South, Ammon, ID, 83406 Phone: (208) 419-3020 Email: cchristensen@house.idaho.gov Occupation: Small Business Owner

Born in Idaho Falls, Idaho; graduate of Ricks College with an associate degree in criminal justice; graduate of Idaho State University with a degree in political science; served 12 years in law enforcement; U.S. Army veteran; hockey and baseball

coach; high school and American Legion umpire; spouse: Stephenie; eight children.

Lance Clow (R) District 24 (Jerome & Twin Falls Counties) Term: 4 (2012–2020)

2170 Bitterroot Dr., Twin Falls, 83301 **Phone:** (208) 733-5767 **Email:** lclow@house.idaho.gov **Occupation:** Personal Financial Advisor (retired)

Born in Los Angeles, California; B.A. in economics, California Lutheran University, 1969; elected to the Twin Falls City Council, 1993; served six years as mayor; served on the Idaho Public Transportation Advisory Board, District V Magistrate Commission and the Eastern Snake Plain Aquifer

Comprehensive Aquifer Management Planning Committee; spouse: DeeDee.

Gary E. Collins (R) District 13 (Canyon County) Term:10 (2000–2020)

2019 E. Massachusetts, Nampa, 83686 Phone: (208) 466-5460 Email: gcollins@house.idaho.gov Occupation: Insurance Broker

Born in Boise; Kuna High School; LDS; insurance broker; spouse: Ann; six children.

Brent J. Crane (R) District 13 (Canyon County) Term: 7 (2006–2020)

P.O. Box 86, Nampa, 83653 **Phone:** (208) 466-0613 **Email:** bcrane@house.idaho.gov **Occupation:** Vice President, Crane Alarm Service

Rep. Crane is the Assistant Majority Leader. As a young leader in the Idaho House, he is known as an advocate for a strong economy and a business friendly environment. A lifelong resident of Canyon County, Rep. Crane graduated from

Nampa Christian High School and received a B.A. in political science with an emphasis in public administration from Boise State University; spouse: Rochenda; two children.











Muffy Davis (R) District 26 (Blaine, Camas, Gooding & Lincoln Counties) Term: 1 (2018-2020)

P.O. Box 1477, Ketchum, 83340 Phone: (208) 806-1895 Email: mdavis@house.idaho.gov Occupation: Professional Speaker

Graduate of Wood River High School and Stanford University; Graduate of Wood River High School and Stanford University; seven-time Paralympic Games medalist in alpine skiing and cycling; member of International Paralympic Committee Governing Board, International Olympic Committee's Legacy & Sustainability Commission, IOC's 2026 Evaluation Committee, U.S. Olympic

Legacy & Sustainability Commission, IOC's 2026 Evaluation Committee, U.S. Olympic Committee's Paralympic Advisory Committee, Los Angeles 2028 Executive Board; spouse: Jeff Burley; one child.



Gayann DeMordaunt (R)

District 14 (Ada County) **Term:** 2 (2016–2020)

1017 S. Arbor Island Way, Eagle, 83616 Phone: (208) 938-4845 Email: gdemordaunt@house.idaho.gov Occupation: Small business owner/homemaker

Raised in Spokane, WA; B.A. in English, Brigham Young University, Provo, UT; taught ESL; founder, North Star Public Charter School; served on Idaho Public Charter School Commission; board member, Red Cross of Idaho; board member, Cambodia International Children Friends

Organization orphanage; district chairman (14), Ada County Republicans; committee member, GOP National Platform (2012); co-chairman, BYU College Republicans; spouse: Reed; six children.



Sage G. Dixon (R) District 1 (Bonner & Boundary Counties) Term: 3 (2014–2020)

P.O. Box 206, Ponderay, 83852 Phone: (208) 610-4800 Email: sdixon@house.idaho.gov Occupation: Self-employed

Born Wright-Patterson Air Force Base, Ohio; graduate of Westmont High School; attended San Jose State University, majoring in finance; owner of electrical contracting business; spouse: Veronica; seven children. Barbara Ehardt (R) District 33 (Bonneville County) Term: 2 (2017-2020)

961 J Street, Idaho Falls, 83402 Phone: (208) 332-1189 Email: behardt@house.idaho.gov Occupation: Manager – Athletic Club

Born and raised in Idaho Falls; attended North Idaho College and Idaho State University; owns and operates Coach E's Camps and Clinics; spent 15 years as a NCAA Division I women's basketball coach; served as president of Bonneville County Republic Women; elected to Idaho Falls City Council 2013.



Jake Ellis (D) District 15 (Ada County) Term:1 (2018-2020)

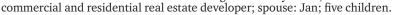
3383 N. Five Mile Road #298, Boise, 8371 Phone: (208)- 941-9330 Email: jellis@house.idaho.gov Occupation: Firefighter

Born in Pocatello; graduate of Skyline High School; graduate of Boise State University with communications degree; fought wildland fires with Bureau of Land Management; joined Boise Fire Department 1988; 1992 Firefighter of the Year; retired as Battalion Chief 2014; spouse: Amy; two children.

Rod Furniss (R) District 35 (Butte, Clark, Fermont & Jefferson Counties) Term: 1 (2018-2020)

346 N. 4456 East, Rigby, ID, 83442 Phone: (208) 589-1100 Email: rfurniss@house.idaho.gov Occupation: Insurance Sales

Graduate of Rigby High School; graduate of BYU-Idaho with associate degree in business; graduate of Idaho State University with bachelor's degree in business administration and finance; chartered life insurance underwriter and chartered financial consultant from American College in Pennsylvania;









John Gannon (D) District 17 (Ada County) Term: 4 (2012–2020) (Served 1 term, House 1991-1992)

1104 S. Johnson Street, Boise, 83705 Phone: (208)-343-1608 Email: jgannon@house.idaho.gov Occupation: Attorney

Born in Ross, California; graduate UC Davis, Hastings College of Law and USAR JAG School; Director, New York Irrigation District 1989-1990 and Boise Project Board of Control 1990; member Boise School District Facilities Steering Committee

2006 and various community organizations; spouse: Bev; two children.



Terry Gestrin (R) District 8 (Boise, Custer, Gem, Lemhi & Valley Counties) Term: 5 (2012–2020)

P.O. Box 399, Donnelly, 83615 Phone: (208)-634-6450 Email: tgestrin@house.idaho.gov Occupation: Self-employed

Appointed August 2012, to fill a House vacancy in District 8; born in Cascade, Idaho; B.B.A. in finance from Idaho State University; former Volunteer Fire Chief; former Donnelly Valley County Commissioner; board member, Idaho Foundation for

Parks and Lands; State Insurance Fund; spouse: Sheri.



Marc Gibbs (R)

District 32 (Bear Lake, Bonneville, Caribou, Franklin, Oneida & Teton Counties) Term: 6 (2008–2020)

632 Highway 34, Grace, 83241 Phone: (208) 425-3385 Email: mgibbs@house.idaho.gov Occupation: Farmer

Bachelor's degree, Utah State University; commissioner, Idaho Fish and Game Commission, 1999-2006; spouse: Bonne; two children.

Priscilla Giddings (R)

District 7 (Bonner, Clearwater, Idaho & Shoshone Counties) **Term:** 2 (2016–2020)

P.O. Box 43, White Bird, 83554 Phone: (208)-570-8616 Email: pgiddings@house.idaho.gov Occupation: Pilot

Raised on a ranch in White Bird; graduated Salmon River High in Riggins; B.S. in biology from USAF Academy; M.S. in physiology from California University of Pennsylvania; currently serving as a major in the Air Force Reserves as Idaho

state director of admissions for the Air Force Academy and ROTC; civilian commercial/ corporate/contract pilot; served nine years active duty; awarded "Top Gun" as A-10 fighter pilot; World Powerlifting Congress national referee; triathlete.

Bill Goesling (R)

District 5 (Benewah & Latah Counties) **Term:** 1 (2018-2020)

1141 Paradise Ridge Road, Moscow, 83843 **Phone:** (208) 596-2001 **Email:** pgiddings@house.idaho.gov **Occupation:** Naval Officer (Retired)/Financial Consultant (Retired)/Rancher

Born and raised in Cincinnati, Ohio; graduate of the University of Montana with B.S. in chemistry; 24-year career as naval officer and aviator; completed combat tours in Vietnam;

graduate of the Naval Postgraduate School with two master's degrees; graduate of the University of Idaho with PhD in Education; 13-year career as a financial consultant; member of various veterans organizations; spouse: Jo; six children.

Brooke Green (D) District 18 (Ada County) Term: 1 (2-18-2020)

285 W. Carter Street, Boise, 83706 Phone: (208) 332-1080 Email: bgreen@house.idaho.gov Occupation: Senior Transportation Planner

Raised in Los Alamos, NM; graduate of Northwest Nazarene University with a master's degree in business administration; graduate of Boise State University with degrees in communication and marketing technology; certified Professional Community Economic Developer; recognized by

Idaho Business Review in 2010 and 2014; recipient of 2018 Woman of the Year by Idaho Chapter of Women in Transportation; spouse: Jeremy Byington.









John Green (R) District 2 (Kootenai County) Term: 1 (2018-2020)

P.O. Box 817, Post Falls, ID, 83854 Phone: (208) 620-1506 Email: jgreen@house.idaho.gov Occupation: Attorney/ Law Enforcement Advisor

Graduate of South Texas College of Law with Doctor of Jurisprudence; graduate of University of Houston with B.S. in criminal justice-cum laude; currently serving as General Counsel & Chief Law Enforcement Advisor U.S. Bill of Rights

Foundation (USBOR); extensive civil and criminal trial experience and currently concentrating on constitutional issues; spouse: Elizabeth.



Steven Harris (R) District 21 (Ada County) Term: 4 (2012–2020)

3432 E. Plympton Drive, Meridian, 83642 Phone: (208) 861-8638 Email: sharris@house.idaho.gov Occupation: Business Owner

Born in Salt Lake City, Utah; M.S. in technology management from Brigham Young University; systems consultant and small business owner; spouse: Wendy; five children.



Linda Wright Hartgen (R) District 24 (Owyhee & Twin Falls Counties) Term: 1 (2018-2020)

1681 Wildflower Lane, Twin Falls, 83301 Phone: (208) 733-5790 Email: Lhartgen@house.idaho.gov Occupation: Trial Court Administrator (Retired)

Graduate of Lewis-Clark State College with B.S. in business management; Fellow of the Institute of Court Management; employed with the Idaho Supreme Court for 23 years; formerly co-owned and operated a farming and livestock business; Twin Falls County Clerk; multiple state-wide court

committees; spouse: Stephen; three children and two step-children.

James Holtzclaw (R) District 20 (Ada County) Term: 4 (2012–2020)

3720 N. Heritage View Ave., Meridian, 83646 Phone: (208) 284-9542 Email: jholtzclaw@house.idaho.gov Occupation: Real Estate Broker

Managment degree from George Fox University; 10 years in the U.S. Air Force; veteran of a foreign war, with four overseas tours; lifetime member VFW and the American Legion; spouse: Michelle; one son.



Wendy Horman (R) District 30 (Bonneville County) Term: 4 (2012–2020)

1860 Heather Circle, Idaho Falls, 83406 Phone: (208) 522-4387 Email: WendyHorman@house.idaho.gov Occupation: Small Business Owner

Graduate of Roy High School; A.S. Dixie State College; B.A. Political Science BYU-Idaho; Bonneville School Board Trustee; President, Idaho School Boards Association; Commissioner, Western Interstate Commission for Higher Education and Education Commission of the States; spouse: Briggs; five children.

Clark Kauffman (R) District 25 (Jerome & Twin Falls Counties) Term: 4 (2012–2020)

3791 N. 2100 East, Filer, 83328 Phone: (208) 326-4131 Email: ckauffman@house.idaho.gov Occupation: Farmer

Born in Twin Falls, Idaho; graduated from Filer High School; U.S. Air Force, Vietnam veteran; graduate of Leadership Idaho Agriculture; spouse: Debbie; two children.





Ryan Kerby (R) District 9 (Adams, Canyon, Payette & Washington Counties) **Term:** 3 (2014–2020)

5470 Highway 52, New Plymouth, 83655 Phone: (208) 739-0190 Email: rkerby@house.idaho.gov Occupation: Retired Educator

Native Idahoan; grew up on a dairy on the Clearwater River; attended Lapwai schools 1-12; B.S. in math from Biola College; master's degree from College of Idaho; education specialist from University of Idaho; taught for 21 years; New Plymouth School Superintendent for 21 years; spouse: Kathy.



Mike Kingsley (R) District 6 (Lewis & Nez Perce Counties) Term: 2 (2016–2020)

3413 Bluebird Circle, Lewiston, 83501 Phone: (208)-791-4205 Email: mkingsley@house.idaho.gov Occupation: Semi-retired

Graduate of Lewiston Senior High (1978), electronic training; received first class radio telephone operator license (1979); worked in various radio stations throughout Idaho; owned and operated several businesses; property developer for past 30

years; served on Region II Behavioral Health Board; served on various volunteer boards, including Red Cross of Idaho, Lewis-Clark State College Business Administration, Tri-State Memorial Hospital, Lewiston Gun Club; vice president of the Nez Perce Recovery and Resource Center; three children.



Megan Kiska (R)

District 21 (Ada County) **Term:** 1 (2019-2020) (Appointed in April 2019 to fill a House vacancy in District 21)

P.O. Box 191207, Boise, ID, 83719 Phone: (208) 297-3306 Email: mkiska@house.idaho.gov Occupation: Idaho National Guard Officer

Raised in Lafayette, California; graduate of California State University-Hayward with bachelor's degree; UC Berkeley

(Reserve Officer Training Corps); Air Force Technical School (logistics); Air Force Technical School (inspections and complaint resolutions, Inspector General); assigned to international and national military operations; NATO medical operations, and Air Force logistics, real property, inspections, and protocol; past manager at Denver International Airport, Amazon, Inc., and Stryker Endoscopy; spouse: Robin; two children.

Laurie Lickley (R) District 25 (Jerome & Twin Falls Counties) Term: 1 (2018-2020)

445 E. 400 South, Jerome, 83338 Phone: (208) 420-7975 Email: LLickley@house.idaho.gov Occupation: Rancher

Graduate of Salmon High School; graduate of the University of Idaho with B.S. in agricultural economics; Century Ranching Family in Jerome; Lifetime Affiliate Member Leadership Idaho Agriculture; spouse: Bill; two children.

Gary Marshall (R) District 30 (Bonneville County) Term: 1 (2018-2020)

5714 N. 26th West, Idaho Falls, 83402 Phone: (208) 313-5712 Email: gmarshall@house.idaho.gov Occupation: College Professor (Retired)/Small Farmer

Raised on a farm in the Osgood area; graduate of Bonneville High School; graduate of BYU with B.A. in political science and history with secondary education certification and M.Ed. in educational administration; past teacher and administrator in Idaho Falls

public schools; served as department and division chair and as the second dean of the College of Education at BYU-Idaho; currently farming; spouse: Ramona; seven children.

Rob Mason (D) District 16 (Ada County) Term: 1 (2018-2020)

2902 W. Good Street, Boise, 83703 **Phone:** (208) 332-1075 **Email:** rmason@house.idaho.gov **Occupation:** Public Lands Conservation w/The Wilderness Society

Born in Elizabethtown, PA; graduate of Georgia Tech with B.S. in environmental biology; graduate of the University of Arizona with M.S. in renewable natural resources; worked with U.S. Forest Service; was executive director of the Selway-

Bitterroot Frank Church Foundation; currently with Wilderness Society; co-founded the Boise Bike Boulevard Coalition; spouse: Gwen.







John McCrostie (D) District 16 (Ada County) Term: 3 (2014–2020)

7820 W. Riverside Drive, Garden City, 83714 Phone: (208) 440-8317 Email: jmccrostie@house.idaho.gov Occupation: Teacher/attorney

1988 salutatorian from Mountain Home High School; B.M.E. in music education from Oral Roberts University in Tulsa, OK; M.S. in instructional and performance technology from Boise State University; current third-year law student at Concordia University School of Law; husband: Dave Navarro.



Ron Mendive (R) District 3 (Kootenai County) Term: 4 (2012–2020)

3732 S. Dusty Ln., Coeur d'Alene, 83814 **Phone:** (208) 667-9330 **Email:** rmendive@house.idaho.gov **Occupation:** Self-employed, Construction and Land Services (semi-retired)

Born in Elko, Nevada; graduate of Kellogg High School and North Idaho College; principle in corporation that developed first successful self-igniting pellet stove; spouse: Sherlene;

three children.



Jason A. Monks (R) District 22 (Ada County) Term: 4 (2012–2020)

3865 S. BlackCat Road, Nampa, 83687 Phone: (208) 884-8684 Email: jmonks@house.idaho.gov Occupation: Small Business Owner

Born in Ridgecrest, California; graduated from Chaparral High School in Las Vegas, Nevada; bachelor's degree from Brigham Young University in health with a dual emphasis in environmental health and industrial hygiene; construction,

corporate environmental, health and safety experience; spouse: Shelley; eight children.

Dorothy Moon (R)

District 8 (Boise, Custer, Gem, Lemhi & Valley Counties) **Term:** 2 (2016–2020)

H.C. 67 / Box 304, Stanley, 83278 **Phone:** (208)-838-3714 **Email:** dmoon@house.idaho.gov **Occupation:** President - Moon & Associates Inc. Engineering and Surveying

Born in Kansas City, MO; B.S. in secondary education, and M.S. in resource planning, both from Missouri State University, Springfield, MO; retired from Challis High School (2012) as

special education director, science teacher, and IEN geology instructor; president of Moon & Associates Inc. since 1994; owner in gold mining operation in central Idaho; Mini-Cassia Businesswoman of the Year; Legislative District 8 Republican chair (2014-2016); NRA lifetime member; Antarctic expedition with Lamont Doherty Geological Observatory (1992); spouse: Darr; two children.

Mike Moyle (R) District 14 (Ada County) **Term:** 11 (1998–2020)

480 N. Plummer Rd., Star, 83669 Email: mmoyle@house.idaho.gov Occupation: Agribusiness

1983 graduate of Meridian High School; attended BYU; LDS; farmer/rancher; served four years as House Assistant Majority Leader; serving sixth term as Majority Leader; spouse: Janet Trujillo; three children.

Tammy Nichols (R) District 11 (Canyon County) Term: 1 (2018-2020)

10 S. Hawthorne Drive #651, Middleton, 83644 Phone: (208) 917-2409 Email: tnichols@house.idaho.gov Occupation: Small Business Owner

Born and raised in Boise; graduate of BYU-Idaho with a degree in applied science; experience in banking and medical industries; Canyon County Republican Party Treasurer.









Lauren Necochea (D) District 19 (Ada County) Term: 1 (2019–2020) (Appointed in December 2019 to fill a House vacancy in District 19)

P.O. Box 1634, Boise, 83701 Phone: (208) 332-1203 Email: lnecochea@house.idaho.gov Occupation: Coming soon

Bio coming soon.



Joe Palmer (R) District 20 (Ada County) Term: 6 (2008–2020)

1524 N. Meridian Rd., Meridian, 83642 Phone: (208) 887-9488 Email: jpalmer@house.idaho.gov Occupation: Self-employed

Business owner; attended Boise State University; served in the Idaho Army National Guard; spouse: Leslie; four children.



Britt Raybould (R) District 34 (Bonneville & Madison Counties) Term: 1 (2018-2020)

P.O. Box 653, Rexburg, 83440 Phone: (208) 419-0768 Email: braybould@house.idaho.gov Occupation: Farmer/CFO/Business Strategist

Born and raised in eastern Idaho; graduate of Sugar-Salem High School, Boise State University, Westminster College; CFO of Raybould Brothers Farms and founder of Write Bold, a consulting firm focused on small business strategy and

marketing; vice president of Legislative Government Affairs for the National Potato Council. Jerald Raymond (R) District 35 (Butte, Clark, Fremont & Jefferson Counties) Term: 1 (2018-2020)

3352 E. 750 North, Menan, 83434 **Phone:** (208) 317-8777 **Email:** jraymond@house.idaho.gov **Occupation:** Rancher/Livestock Consultant

Born in Rigby and raised in Menan; graduate of Rigby High School; involved in all aspects of the livestock industry; past president of the Idaho Cattle Association; spouse: Cheri; six children.



Doug Ricks (R) District 34 (Bonneville & Madison Counties) **Term:** 1 (2018-2020)

140 S. 3rd East, Rexburg, 83440 **Phone:** (208) 557-9665 **Email:** dricks@house.idaho.gov **Occupation:** University Administrator/Businessman

Rexburg resident; graduate of Madison High School, Ricks College and BYU-Idaho; administer at BYU-Idaho; spouse: Melissa; five children.



Legislative

Ilana Rubel (D) District 18 (Ada County) Term: 4 (2014–2020)

2750 Migratory Dr., Boise, 83706 Phone: (208) 866-4776 Email: irubel@house.idaho.gov Occupation: Attorney

Born 1972; graduate of Harvard Law School (J.D. 1997) and Georgetown University (B.A. in American government and English 1994); partner in the Boise office of Fenwick & West; spouse: John; four children.





Heather Scott (R) District 1 (Bonner & Boundary Counties) Term: 3 (2014–2020)

P.O. Box 134, Blanchard, 83804 Phone: (208) 920-3120 Email: hscott@house.idaho.gov Occupation: Aquatic Biologist

B.S. in biology from University of Akron, Akron, Ohio; aquatic biologist; small business owner; spouse: Andrew.



Paul E. Shepherd (R) District 7 (Bonner, Clearwater, Idaho, & Shoshone Counties) Term: 8 (2004–2020)

P.O. Box 277, Riggins, 83549 **Phone:** (208) 628-3695 **Email:** pshepherd@house.idaho.gov **Occupation:** Partner/Manager, Shepherd Sawmill & Log Homes Inc

Born in Boise; 1961 graduate of Boise High; attended Boise Jr. College; owner/partner of Shepherds Sawmill and Log Homes; Protestant; married in 1960; spouse: Dawn; nine children.



Elaine Smith (D) District 29 (Bannock County) Term: 10 (2000–2020)

3759 Heron Ave., Pocatello, 83201 Phone: (208) 237-1462 Email: esmith@house.idaho.gov Occupation: Retired

Born in Gooding; graduated Meridian High School; B.A. in education-history, Idaho State University; Methodist; active with AAUW, Delta Kappa Gamma, Chamber of Commerce, Pocatello Chiefs, NAACP, AOPi, PEO, Rotary; spouse: Rich; three children. Thyra Stevenson (R) District 6 (Lewis & Nez Perce Counties) Term: 2 (2016–2020) (Served 1 term, House 2012-2014)

P.O. 369, 511 Walnet Street, Nezperce, 83543 Phone: (208) 305-2800 Email: tstevenson@house.idaho.gov Occupation: Pilot and Teacher

Born in Palo Alto, CA; B.A., Boston University; M.A., New York University in Madrid, Spain; Ph.D ABD University of Washington; member of Lewiston City Council; Chief Information Officer Coast Guard Auxiliary Association; aircraft commander; military contractor; GOP precinct chair;

aircraft commander; military contractor; GOP precinct chair; ordained elder, Spaulding Nez Perce Indian Presbyterian Church; spouse: Walt; five children.

Scott Syme (R) District 11 (Canyon County) Term: 2 (2016–2020)

206 S. 9th Ave., Ste. 105, Caldwell, 83605 Phone: (208) 573-9301 Email: ssyme@house.idaho.gov Occupation: Real Estate Association Broker

Raised on a farm near Weiser; graduate of The College of Idaho, B.A. in business administration; graduate, Combined Arms Services and Services Staff School and U.S. Army Command and General Staff College; co-own Syme Real Estate with wife Patti; U.S. Army and Army Reserve, 32 years,; served two

tours in Iraq, retiring as colonel; chairman of board, Caldwell Chamber of Commerce (2016); board member, Idaho Veterans Garden and Vets for Success; past president and treasurer, God & Country Festival; military awards: Legion of Merit, Bronze Star, and Joint Services Commendation Medal; spouse: Patti, 38 years; four children.

Sally Toone (D) District 26 (Blaine, Camas, Gooding & Lincoln Counties Term: 2 (2016–2020)

2096 E. 1500 S., Gooding, 83330 Phone: (208) 934-8114 Email: stoone@house.idaho.gov Occupation: Educator

Graduate of University of Idaho in education; own and operate family farms and cattle ranches in Gooding and Camas counties; 37-year career as math teacher in two local districts plus the College of Southern Idaho; State of Idaho Mentor/

Teacher of the Year (2012); consulted with Boise State University mentoring students in Idaho Leads Project; spouse: Mark; two children.









Caroline Nilsson Troy (R) District 5 (Benewah & Latah Counties) Term: 3 (2014–2020)

2794 Highway 95, Genesee, 83832 Phone: (208) 285-0182 Email: cntroy@house.idaho.gov Occupation: Nonprofit Consultant

Born in Lewiston, Idaho; attended St. Stanislaus Grade School, Maru a Pula Secondary School in Botswana; graduate of Orofino High School; B.S. in communications, University of Idaho; owner of non-profit consulting firm Nilsson Advisory Group; spouse: David.



John Vander Woude (R) District 22 (Ada County) Term: 5 (2010–2020) (Served 1 term, House 2006-2008)

5311 Ridgewood Rd., Nampa, 83687 Phone: (208) 888-4210 Email: jvanderwoude@house.idaho.gov Occupation: Farmer

Former board member of the United Dairymen of Idaho, Milk Producers of Idaho and the Idaho Dairy Herd Improvement Association; spouse: Judy; three children..



Jarom Wagoner (R) District 22 (Ada County) Term: 2(2017-2020)

11846 Linden Road, Caldwell, ID, 83605 **Phone:** (208) 761-2914 **Email:** jwagoner@house.idaho.gov **Occupation:** Senior Planner – City of Caldwell

Born in Rexburg; graduate of Caldwell High School; graduate of W.P. Carey School of Business at Arizona State University; member of the American Institute of Certified Planners (AICP); spouse: Lisa; three children. Melissa Wintrow (D) District 19 (Ada County) Term: 3 (2014–2020)

1711 Ridenbaugh, Boise, 83702 Phone: (208)-332-1076 Email: mwintrow@house.idaho.gov Occupation: Education

Born in Troy, Ohio; B.A. in English literature from Miami University; M.Ed. in higher education from University of Georgia; 25 years' higher education experience in curriculum design, instruction, program development, and leadership.



Tony Wisniewski (R) District 3 (Kootenai County) Term: 1 (2018-2020)

P.O. Box 2483, Post Falls, 83854 **Phone:** (208)-889-3437 **Email:** twisniewski@house.idaho.gov **Occupation:** Engineer (Retired)/Small Business Owner

Born in Los Angeles, CA; graduate of Utah State University with B.S. in mechanical engineering; four-term vice chairman of Kootenai County Republican Central Committee; spouse: Melody; five children.



Fred Wood (R) District 27 (Cassia & Minidoka Counties) Term: 7 (2006–2020)

P.O. Box 1207, Burley, 83318-0828 Phone: (208) 312-1056 Email: fwood@house.idaho.gov Occupation: Physician - Retired

Born in Washington, D.C.; 1964 graduate of Georgia Military Academy in College Park, GA; B.S. and M.D. from Tulane University in New Orleans, LA; United States Air Force; physician, medical director; spouse: Amy; four children.





Julianne Young (R) District 31 (Bingham County) Term: 1 ()

275 N. 400 West, Blackfoot, 83221 Phone: (208) 201-1898 Email: jyoung@house.idaho.gov Occupation: Homemaker/Mother

Raised in Moreland, ID; graduate of Snake River High School; graduate of Ricks College with A.A.S.; graduate of Idaho State University with B.S. in education; Master Gardener certification; spouse: Kevin; ten children.



Rick D. Youngblood (R) District 12 (Canyon County)

Term: 4 (2012–2020)

12612 Smith Ave., Nampa, 83651 Phone: (208) 412-5107 Email: ryoungblood@house.idaho.gov Occupation: Banker (community)

Born in Boise, Idaho; graduated from Weiser High School; attended North Idaho College and College of Idaho; graduate NW Ag Credit School-Washington State University; graduate Pacific Coast Banking School-University of Washington; diploma-General Banking, American Institute of Banking

(AIB); spouse: Arlene; two children.



Christy Zito (R) District 23 (Elmore, Owyhee, & Twin Falls Counties) Term: 2 (2016–2020)

8821 Old Highway 30, Hammett, 83627 Phone: (208) 590-4633 Email: czito@house.idaho.gov Occupation: Homemaker

Born in Utah; graduate, Bridgerland Vocational Center farm and ranch management; small business owner and farm owner/operator; PTA president, school board member, and vice chairman; precinct committee woman, state committee woman, and served on resolutions committee and rules

committee; National Farmers Union representative at Rural Electrification hearings in Washington, D.C.; former Friends of NRA committee chairman; five children.

Bryan Zollinger (R) District 33 (Bonneville County) Term: 2 (2016–2020)

2355 S. Bellin Road, Idaho Falls, 83402 Phone: (208) 206-3086 Email: bzollinger@house.idaho.gov Occupation: Attorney

Born in Rexburg, ID; graduate of Sugar Salem High School; B.S. in accounting from University of Utah; J.D. from Florida Coastal School of Law; attorney with Smith, Driscoll & Associates, PLLC; past trustee, Idaho Falls School Board; board member, USA Idaho Wrestling; spouse: Shara; five children.



Legislative

Wilson Theatre

Photo Courtesy of Idaho State Historical Society



Legislature Membership by District

District 1 - Bonner & Boundary Counties Sen. Jim Woodward (R) Rep. Heather Scott (R) Rep. Sage Dixon (R) District 2 - Kootenai County Sen. Steve Vick (R) Rep. Vito Barbieri (R) Rep. John Green (R) District 3 - Kootenai County Sen. Don Cheatham (R) Rep. Ron Mendive (R) Rep. Tony Wisniewski (R) District 4 - Kootenai County Sen. Mary Souza (R) Rep. Jim Addis (R) Rep. Paul Amador (R) District 5 - Benewah & Latah Counties Sen. David Nelson (D) Rep. Bill Goesling (R) Rep. Caroline Nilsson Troy (R) District 6 - Lewis & Nez Perce Counties Sen. Dan G. Johnson (R) Rep. Thyra Stevenson (R) Rep. Mike Kingsley (R) District 7 - Bonner, Clearwater, Idaho & Shoshone Counties Sen. Carl Crabtree (R) Rep. Priscilla Giddings (R) Rep. Paul E. Shepherd (R) District 8 - Boise, Custer, Gem, Lemhi & Vallev Counties Sen. Steven P. Thayn (R) Rep. Terry Gestrin (R) Rep. Dorothy Moon (R) District 9 - Adams, Canvon, Pavette & Washington Counties Sen. Abby Lee (R) Rep. Ryan Kerby (R) Rep. Judy Boyle (R) District 10 - Canyon County Sen. Jim Rice (R) Rep. Jarom Wagoner (R) Rep. Greg Chaney (R) District 11 - Canyon County Sen. Patti Anne Lodge (R) Rep. Scott Syme (R) Rep. Tammy Nchols (R)

District 12 - Canyon County Sen. Todd M. Lakey (R) Rep. Robert Anderst (R) Rep. Rick D. Youngblood (R) **District 13 - Canyon County** Sen. Jeff Agenbroad (R) Rep. Brent J. Crane (R) Rep. Gary E. Collins (R) **District 14 - Ada County** Sen. C. Scott Grow (R) Rep. Mike Moyle (R) Rep. Gayann DeMordaunt (R) District 15 - Ada County Sen. Fred S. Martin (R) Rep. Steve Berch (D) Rep. Jake Ellis (D) **District 16 - Ada County** Sen. Grant Burgovne (D) Rep. John McCrostie (D) Rep. Rob Mason (D) District 17 - Ada County Sen. Maryanne Jordan (D) Rep. John Gannon (D) Rep. Sue Chew (D) District 18 - Ada County Sen. Janie Ward-Engelking (D) Rep. Ilana Rubel (D) Rep. Brooke Green (D) **District 19 - Ada County** Sen. Cherie Buckner-Webb (D) Rep. Matthew W. Erpelding (D) Rep. Melissa Wintrow (D) District 20 - Ada County Sen. Chuck Winder (R) Rep. Joe Palmer (R) Rep. James Holtzclaw (R) District 21 - Ada County Sen. Regina M. Bayer (R) Rep. Steven Harris (R) Rep. Megan Kiska (R) District 22 - Ada County Sen. Lori Den Hartog (R) Rep. John Vander Woude (R) Rep. Jason A. Monks (R)

Legislature Membership by District (continued)

District 23 - Elmore, Owyhee & **Twin Falls Counties** Sen. Bert Brackett (R) Rep. Christy Zito (R) Rep. Megan Blanksma (R) District 24 - Twin Falls County Sen. Lee Heider (R) Rep. Lance Clow (R) Rep. Linda Hartgen (R) District 25 - Jerome & Twin Falls Counties Sen. Jim Patrick (R) Rep. Laurie Lickley (R) Rep. Clark Kauffman (R) District 26 - Blaine, Camas, Gooding & **Lincoln Counties** Sen. Michelle Stennett (D) Rep. Muffy Davis (D) Rep. Sally Toone (D) District 27 - Cassia & Minidoka Counties Sen. Kelly Anthon (R) Rep. Scott Bedke (R) Rep. Fred Wood (R) District 28 - Bannock & Power **Counties** Sen. Jim Guthrie (R) Rep. Randy Armstrong (R) Rep. Kevin Andrus (R) District 29 - Bannock County Sen. Mark Nye (D) Rep. Chris Abernathy (D) Rep. Elaine Smith (D)

District 30 - Bonneville County Sen. Dean M. Mortimer (R) Rep. Gary Marshall (R) Rep. Wendy Horman (R) **District 31 - Bingham County** Sen. Steve Bair (R) Rep. Neil A. Anderson (R) Rep. Julianne Young (R) District 32 - Bear Lake, Bonneville, Caribou, Franklin, Oneida & **Teton Counties** Sen. Mark Harris (R) Rep. Marc Gibbs (R) Rep. Chad Christensen (R) **District 33 - Bonneville County** Sen. Dave Lent (R) Rep. Barbara Erhardt (R) Rep. Bryan Zollinger (R)

District 34 - Bonneville & Madison Counties Sen. Brent Hill (R) Rep. Doug Ricks (R) Rep. Britt Raybould (R)

District 35 - Butte, Clark, Fremont, & Jefferson Counties Sen. Van Burtenshaw (R) Rep. Jerald Raymond (R) Rep. Rod Furniss (R)

Senate Committees

Agricultural Affairs

Chair: Jim Guthrie **Vice Chair:** Lori Den Hartog **Members: (R)** Jim L. Patrick, Mark Harris, Dean M. Mortimer, Dave Lent, Regina M. Bayer; (D) Maryanne Jordan, David Nelson

Commerce and Human Resources

Chair: Jim L. Patrick Vice Chair: Jeff AgenbroadMembers: (R) Fred S. Martin, Todd M. Lakey, Jim Guthrie, Steven P. Thayn, Mary Souza; (D) Janie Ward-Engelking, Grant Burgoyne

Education

Chair: Dean M. Mortimer Vice Chair: Steven P. ThaynMembers: (R) Chuck Winder, Lori Den Hartog, Carl Crabtree,Jim Woodward, Dave Lent; (D) Cherie Buckner-Webb, Janie Ward-Engelking

Finance

Chair: Steve Bair **Vice Chair:** Dan G. Johnson **Members: (R)** Abby Lee, Jeff Agenbroad, Carl Crabtree, C. Scott Grow Van T. Burtenshaw, Jim Woodward; **(D)** Janie Ward-Engelking, Mark Nye

Health and Welfare

Chair: Fred S. Martin **Vice Chair:** Mary Souza **Members: (R)** Lee Heider, Abby Lee, Mark Harris, Van T. Burtenshaw, Regina M. Bayer; **(D)** Maryanne Jordan, David Nelson

Judiciary and Rules

Chair: Todd M. Lakey **Vice Chair:** Abby Lee **Members: (R)** Patti Anne Lodge, Kelly Arthur Anthon, Steven P. Thayn, C. Scott Grow, Don Cheatham; **(D)** Grant Burgoyne, Mark Nye

Local Government and Taxation

Chair: Jim Rice **Vice Chair:** C. Scott Grow **Members: (R)** Brent Hill, Steve Vick, Kelly Arthur Anthon, Todd M. Lakey, Don Cheatham; **(D)** Grant Burgoyne, Mark Nye

Resources and Environment

Chair: Lee Heider Vice Chair: Bert Brackett Members: (R) Steve Bair, Dan G. Johnson, Dean M. Mortimer, Jim L. Patrick, Jim Guthrie; (D) Michelle Stennett, Maryanne Jordan

State Affairs

Chair: Patti Ann Lodge **Vice Chair:** Mark Harris **Members: (R)** Brent Hill, Chuck Winder, Steve Vick, Kelly Arthur Anthon, Mary Souza; **(D)** Michelle Stennett, Cherie Buckner-Webb

Transportation

Chair: Bert Brackett **Vice Chair:** Carl Crabtree **Members: (R)** Chuck Winder, Lori Den Hartog, Patti Anne Lodge, Jim Rice, Van T. Burtenshaw; (D) Cherie Buckner-Webb, David Nelson

House Committees

Agricultural Affairs

Chair: Judy Boyle Vice Chair: Caroline Nilsson Troy
Members: (R) Thomas Dayley, Ryan Kerby, Thyra Stevenson, Christy Zito, Kevin Andrus, Priscilla Giddings, Bill Goesling, Gary Marshall, Tammy Nichols, Jerald Raymond; (D) Matthew W. Erpelding, Sally Toone, Chris Abernathy

Appropriations

Chair: Rick D. Youngblood **Vice Chair:** Wendy Horman **Members:** (**R**) Neil A. Anderson, Paul Amador, Clark Kauffman, Britt Raybould, Scott A. Syme, Caroline Nilsson Troy; (D) Melissa Wintrow, Sally Toone

Business

Chair: Sage G. Dixon **Vice Chair:** Gayann DeMordaunt **Members: (R)** Gary E. Collins, Brent J. Crane, Joe Palmer, Vito Barbieri, Thyra Stevenson, Randy Armstrong, Lance W. Clow, Jason A. Monks, Kevin Andrus, Rod Furniss, Tammy Nichols, Jerald Raymond; **(D)** Elaine Smith, Steve Berch, Brooke Green

Commerce and Human Resources

Chair: James Holtzclaw **Vice Chair:** Neil A. Anderson **Members: (R)** Steven Harris, Mike Kingsley, Scott A Syme, Chad Christensen, Priscilla Giddings, John Green, Tony Wisniewski; (D) Sue Chew, Chris Abernathy, Jake Ellis

Education

Chair: Lance W. Clow **Vice Chair:** Ryan Kerby **Members:** (**R**) Paul E. Shepherd, Judy Boyle, Ron Mendive, Gayann DeMordaunt, Dorothy Moon, Barbara Ehardt, Bill Goesling, Gary Marshall, Jerald Raymond, Tony

Wisniewski; (D) John McCrostie, Chris Abernathy, Steve Berch

Environment, Energy, and Technology

Chair: John Vander Woude Vice Chair: Paul Amador
Members: (R) Neil A. Anderson, Robert Anderst, Wendy Horman, Dorothy Moon,
Heather Scott, Barbara Ehardt, Randy Armstrong, Rod Furniss, Linda Wright Hartgen,
Laurie Lickley, Britt Raybould, Julianne Young; (D) Elaine Smith, Sue Chew, Jake Ellis,
Rob Mason

Ethics

Chair: Sage G. Dixon Members: (R) Wendy Horman, Vito Barbieri; (D) John Gannon, Melissa Wintro

Health and Welfare

Chair: Fred Wood **Vice Chair:** Jarom Wagoner **Members: (R)** John Vander Woude, Marc Gibbs, Megan Blanksma, Mike Kingsley, Bryan Zollinger, Chad Christensen, John Green, Laurie Lickley; **(D)** Sue Chew; Ilana Rubel, Muffy Davis

House Committees (continued)

Judiciary, Rules, and Administration

Chair: Thomas Dayley Vice Chair: Greg Chaney

Members: (R) Ryan Kerby, Paul Amador, Christy Zito, Bryan Zollinger, Barbara Ehardt, Heather Scott, Bill Goesling, Linda Wright Hartgen, Gary Marshall, Doug Ricks, Caroline Nilsson Troy, Julianne Young; **(D)** John Gannon, John McCrostie, Melissa Wintrow, Muffy Davis

Local Government

Chair: Ron Mendive **Vice Chair:** Mike Kingsley **Members: (R)** Vito Barbieri, Lance W. Clow, Gary E. Collins, Bryan Zollinger, Chad Christensen, John Green, Jarom Wagoner, Tony Wisniewski; **(D)** John McCrostie, Steve Berch, Brooke Green

Resources and Conservation

Chair: Marc Gibbs Vice Chair: Terry Gestrin

Members: (R) Mike Moyle, Paul E. Shepherd, Fred Wood, Judy Boyle, John Vander Woude, Ron Mendive, Clark Kauffman, Megan Blanksma, James S. Addis, Laurie Lickley, Dorothy Moon, Britt Raybould; **(D)** Mathew W. Erpelding, Ilana Rubel, Sally Toone, Rob Mason

Revenue and Taxation

Chair: Gary E. Collins **Vice Chair:** Thyra Stevenson **Members: (R)** Mike Moyle, Robert Anderst, Thomas Dayley, Greg Chaney, Terry Gestrin, James S. Addis, Sage G. Dixon, Rod Furniss, Priscilla Giddings, Tammy Nichols, Doug Ricks; **(D)** Mathew W. Erpelding, Jake Ellis, Rob Mason

State Affairs

Chair: Steven Harris Vice Chair: Randy Armstrong

Members: (R) Brent J. Crane, Joe Palmer, Vito Barbieri, James Holtzclaw, Jason A. Monks, Christy Zito, Heather Scott, Kevin Andrus, Linda Wright Hartgen, Julianne Young; (D) Elaine Smith, John Gannon, Brooke Green

Transportation and Defense

Chair: Joe Palmer Vice Chair: Paul E. Shepherd

Members: (R) Terry Gestrin, Clark Kauffman, Rick D. Youngblood, Sage G. Dixon, Steven Harris, James Holtzclaw, Jason A. Monks, Gayann DeMordaunt, Scott Syme, Megan Blanksma, James S. Addis, Doug Ricks; **(D)** Melissa Wintrow, John Gannon, Muffy Davis, Ilana Rubel

Ways and Means

Chair: Robert AnderstMembers: (R) Mike Moyle, Jason A. Monks, Megan Blanksma;(D) Mathew W. Erpelding, Ilana Rubel, Elaine Smith

Legislature Leadership 1891 – 2019

Year	President Pro Tem	Speaker of the House
1891	John S. Gray*	Frank A. Fenn (R)
1893	Alexander E. Mayhew*	David T. Miller (R)
1895	Vincent Bierbower (R)	Robert V. Cozier (R)
1897	Joseph C. Rich (P)	Albert H. Alford (D)
1899	Frank R. Gooding (R)	David L. Evans (D)
1901	J.W. Ballantine (P)	Glenn P. McKinley(D)
1903	J.W. Brigham (R)	James F. Hunt (R)
1905	George E. Crum (R)	James F. Hunt (R)
1907	C.H. Nugent (R)	James F. Hunt (R)
1909	John W. Hart (R)	Paul Clagstone (R)
1911	Fred W. Gooding (R)	Charles D. Storey (R)
1913	John W. Hart (R)	C.S. French (R)
1915	John W. Hart (R)	A.H. Connor (R)
1917	Perry W. Mitchell (D)	B. Harvey Allred (D)
1919	E.W. Whitcomb (R)	M.A. Kiger (R)
1921	E.W. Whitcomb (R)	Peter Johnston (R)
1923	L.R. Thomas (R)	M.A. Kiger (R)
1925	John McMurray (R)	W.T. Gillis (R)
1927	John McMurray (R)	W.T. Gillis (R)
1929	John McMurray (R)	Donald S. Whitehead (R)
1931	G.W. Grebe (R)	C.A. Bottolfsen (R)
1933	E.G. Van Hoesen (D)	Robert Coulter (D)
1935	Perry W. Mitchell (D)	Troy D. Smith (D)
1937	James B. Newport (D)	Troy D. Smith (D)
1939	Thomas Heath (R)	M.L. Horsley (R)
1941	Perry W. Mitchell (D)	F.M. Bistline (D)
1943	C.A. Robins (R)	M.L. Horsley (R)
1945	J.E. Williams (R)	Willis C. Moffatt (R)
1947	J.E. Williams (R)	Barney Glavin (R)
1949	O.E. Cannon (D)	John Hohnhorst (R)
1951	E.J. Soelberg (R)	W.L. Mills (R)
1953	William C. Moore (R)	R.H. Young, Jr. (R)
1955	Carl Irwin (R)	R.H. Young, Jr. (R)
1957	O.J. Buxton (D)	Elvon Hampton (R)
1959	O.J. Buxton (D)	Robert Doolittle (D)
1961	A.W. Naegle (R)	W.D. Eberle (R)
1963	Jack M. Murphy (R)	Pete T. Cenarrusa (R)
1965	Jack M. Murphy (R)	Pete T. Cenarrusa (R)
1967	R.H. Young, Jr. (R)	Pete T. Cenarrusa (R)
1969	James Ellsworth (R)	William J. Lanting (R)
1971	James Ellsworth (R)	William J. Lanting (R)
1973	James Ellsworth (R)	William J. Lanting (R)
1975	James Ellsworth (R)	Allan F. Larsen (R)
1977	Philip E. Batt (R)	Allan F. Larsen (R)
1979	Reed Budge (R)	Ralph Olmstead (R)
1981	Reed Budge (R)	Ralph Olmstead (R)
1983	James Risch (R)	Tom W. Stivers (R)
1985	James Risch (R)	Tom W. Stivers (R)

Year	President Pro Tem	Speaker of the House
1987	James Risch (R)	Tom Boyd (R)
1989	Michael Crapo (R)	Tom Boyd (R)
1991	Michael Crapo (R)	Tom Boyd (R)
1993	Jerry Twiggs (R)	Michael K. Simpson (R)
1995	Jerry Twiggs (R)	Michael K. Simpson (R)
1997	Jerry Twiggs (R)	Michael K. Simpson (R)
1999	Jerry Twiggs (R)	Bruce Newcomb (R)
2000	Robert L. Geddes (R)	Bruce Newcomb (R)
2001	Robert L. Geddes (R)	Bruce Newcomb (R)
2003	Robert L. Geddes (R)	Bruce Newcomb (R)
2005	Robert L. Geddes (R)	Bruce Newcomb (R)
2007	Robert L. Geddes (R)	Lawerence Denney (R)
2009	Robert L. Geddes (R)	Lawerence Denney (R)
2011	Brent Hill (R)	Lawerence Denney (R)
2013	Brent Hill (R)	Scott Bedke (R)
2015	Brent Hill (R)	Scott Bedke (R)
2017	Brent Hill (R)	Scott Bedke (R)
2019	Brent Hill (R)	Scott Bedke (R)

Legislature Leadership (continued)

Party designation: (R) Republican; (D) Democrat; *party affiliation not available.

Year	Senate Total	Rep.	Dem.	Other	House Total	Rep.	Dem.	Other
1891	18**				36**			
1893	18**				36**			
1895	18	10	2	5(P)1(I)	35	25	1	8(P)1(I)
1897	21	7	7	7(P)	48	17	15	16(P)
1899	21	9	3	2(P), 7(F)	49	12	14	6(P), 17(F)
1901	21	7	10	3(P), 1(SR)	49	20	16	6(P), 7(SR)
1903	21	14	6	1(I)	47	35	11	
1905	21	19	2		50	48	2	
1907	21	15	6		51	38	12	1(I)
1909	23	13	10		53	44	9	
1911	23	14	8		59	35	24	
1913	24	21	3		60	56	4	
1915	33	19	11	2(Pr), 1(S)	61	32	28	1(Pr)
1917	37	16	21		65	29	36	
1919	41	29	12		64	46	18	
1921	44	39	5		54	51	3	
1923	44	25	14	5(Pr)	65	37	22	6(Pr)
1925	44	32	5	7(Pr)	62	45	5	12(Pr)
1927	44	29	11	4(Pr)	68	52	7	8(Pr), 1(I)
1929	44	31	12	1 (I)	50	9		
1931	44	23	21		70	43	27	
1933	44	9	35		63	4	59	

Political Party Statistics 1891 – 2019

Year	Senate Total	Rep.	Dem.	Other	House Total	Rep.	Dem.	Other
1935	44	8	36		59	6	53	
1937	44	11	33		59	9	50	
1939	44	27	17		59	39	20	
1941	44	21	23		64	36	28	
1943	44	31	13		59	32	27	
1945	44	24	20		59	30	29	
1947	44	31	13		59	42	17	
1949	44	20	24		59	35	24	
1951	44	29	15		59	36	23	
1953	44	33	11		59	45	14	
1955	44	24	20		59	36	23	
1957	44	19	25		59	32	27	
1959	44	17	27		59	24	35	
1961	44	23	21		59	31	28	
1963	44	23	21		63	34	29	
1965	44	25	19		79	42	37	
1967	35	22	13		70	38	32	
1969	35	20	15		70	38	32	
1971	35	19	16		70	41	29	
1973	35	23	12		70	51	19	
1975	35	21	14		70	43	27	
1977	35	20	15		70	48	22	
1979	35	19	16		70	50	20	
1981	35	23	12		70	56	14	
1983	35	21	14		70	51	19	
1985	42	28	14		84	67	17	
1987	42	26	16		84	64	20	
1989	42	23	19		84	64	20	
1991	42	21	21		84	56	28	
1993	35	23	12		70	50	20	
1995	35	27	8		70	57	13	
1997	35	30	5		70	59	11	
1999	35	31	4		70	58	12	
2001	35	32	3		70	61	9	
2003	35	28	7		70	54	16	
2005	35	28	7		70	57	13	
2007	35	28	7		70	51	19	
2009	35	28	7		70	52	18	
2011	35	28	7		70	57	13	
2013	35	28	7		70	57	13	
2015	35	28	7		70	56	14	
2017	35	29	6		70	59	11	
2019	35	28	7		70	56	14	

Political Party Statistics (continued)

*Other includes: (P) Populist; (F) Fusion; (SR)Silver Republican; (I) Independent; (S) Socialist; (Pr) Progressive. ** Party affiliation not available.

CHAPTER 4: Legislative Branch

Legislative Sessions 1890 – 2019

Year	S	ession	Convened	Adjourned	Day in Session
1890		1st	12/08/1890	03/14/1891	82*
1893		2nd	01/02/1893	03/06/1893	64
1895		3rd	01/07/1875	03/09/1895	62
1893		4th	01/04/1897	03/08/1897	64
1897		5th		03/07/1899	65
			01/02/1899		
1901 1903		6th 7th	01/07/1901	03/12/1901	65 62
		8th	01/05/1903	03/07/1903	
1905			01/02/1905	03/04/1905	62
1907 1909		9th 10th	01/07/1907	03/08/1907	61 62
1909 1911			01/04/1909	03/06/1909	
-	1 5 0	11th	01/02/1911 01/15/1912	03/04/1911	62
1912	1 E.S.	11th		01/31/1912	17
1913		12th	01/06/1913	03/08/1913	62
1915		13th	01/04/1915	03/08/1915	64
1917		14th	01/08/1917	03/10/1917	62
1919		15th	01/06/1919	03/08/1919	62
1921		16th	01/03/1921	03/05/1921	62
1923		17th	01/08/1923	03/09/1923	61
1925		18th	01/05/1925	03/05/1925	60
1927		19th	01/03/1927	03/03/1927	60
1929		20th	01/07/1929	03/07/1929	60
1930	1 E.S.	20th	02/24/1930	02/25/1930	2
1931		21st	01/05/1931	03/05/1931	60
1931	1 E.S.	21st	03/06/1931	03/13/1931	8
1933		22nd	01/02/1933	03/01/1933	59
1935		23rd	01/07/1935	03/08/1935	61
1935	1 E.S.	23rd	03/08/1935	03/20/1935	13
1935	2 E.S.	23rd	07/08/1935	07/10/1935	3
1936	3 E.S.	23rd	07/28/1936	07/31/1936	4
1937		24th	01/04/1937	03/06/1937	62
1937	1E.S.	24th	11/28/1937	11/30/1937	3
1939		25th	01/02/1939	03/02/1939	60
1941		26th	01/06/1941	03/08/1941	62
1943		27th	01/04/1943	02/28/1943	56
1944	1 E.S.	27th	02/28/1944	03/01/1944	2
1944	2 E.S.	27th	03/01/1944	03/04/1944	4
1945		28th	01/08/1945	03/09/1945	61
1946	1.E.S.	28th	02/25/1946	03/07/1946	11
1946	2 E.S.	28th	03/07/1946	03/07/1946	1
1947		29th	01/06/1947	03/07/1947	61
1949		30th	01/03/1949	03/04/1949	61
1950	1.E.S.	30th	02/06/1950	02/25/1950	20
1951		31st	01/08/1951	03/12/1951	64
1952	1 E.S.	31st	01/15/1952	01/16/1952	2
1953		32nd	01/05/1953	03/06/1953	61
1955		33rd	01/03/1955	03/05/1955	62
1957		34th	01/07/1957	03/16/1957	69
1959		35th	01/05/1959	03/09/1959	64
1961		36th	01/02/1961	03/02/1961	60
1961	1 E.S.	36th	08/03/1961	08/04/1961	2
1963		37th	01/07/1963	03/19/1963	72

Legislative Sessions (continued)

Year	S	ession	Convened	Adjourned	Day in Session
1964	1 E.S.	37th	07/29/1964	08/01/1964	4
1965		38th	01/04/1965	03/18/1965	74
1965	1 E.S.	38th	03/19/1965	03/25/1965	7
1966	2 E.S.	38th	02/14/1966	03/05/1966	20
1966	3 E.S.	38th	03/07/1966	03/17/1966	11
1967	0 1.0.	39th	01/02/1967	03/31/1967	89
1967	1 E.S.	39th	06/19/1967	06/23/1967	5
1968	2 E.S.	39th	01/29/1968	02/09/1968	12
1969	1 Ses.	40th	01/13/1969	03/27/1969	74
1970	2 Ses.	40th	01/12/1970	03/07/1970	55
1971	1 Ses.	41st	01/11/1971	03/20/1971	69
1971	1 E.S.	41st	03/22/1971	04/08/1971	18
1971	2 Ses.	41st	01/10/1972	03/25/1972	75
1972	1 Ses.	42nd	01/08/1973	03/13/1973	65
1973 1974	2 Ses.	4211d 42nd			76
			01/14/1974	03/30/1974	
1975	1 Ses.	43rd	01/13/1975	03/22/1975	68
1976	2 Ses.	43rd	01/05/1976	03/19/1976	75
1977	1 Ses.	44th	01/10/1977	03/21/1977	71
1978	2 Ses.	44th	01/09/1978	03/18/1978	69
1979	1 Ses.	45th	01/08/1979	03/26/1979	78
1980	2 Ses	45th	01/07/1980	03/31/1980	85
1980	1 E.S.	45th	05/12/1980	05/14/1980	3
1981	1 Ses.	46th	01/12/1981	03/27/1981	75
1981	1 E.S.	46th	07/07/1981	07/21/1981	15
1982	2 Ses.	46th	01/11/1982	03/24/1982	73
1983	1 Ses	47th	01/10/1983	04/14/1983	95
1983	1 E.S.	47th	05/09/1983	05/11/1983	3
1984	2 Ses.	47th	01/09/1984	03/31/1984	83
1985	1 Ses.	48th	01/07/1985	03/13/1985	66
1986	2 Ses.	48th	01/06/1986	03/28/1986	82
1987	1 Ses.	49th	01/12/1987	04/01/1987	80
1988	2 Ses.	49th	01/11/1988	03/31/1988	81
1989	1 Ses.	50th	01/09/1989	03/29/1989	80
1990	2 Ses.	50th	01/08/1990	03/30/1990	82
1991	1 Ses.	51st	01/07/1991	03/29/1991	82
1992	2 Ses.	51st	01/06/1992	04/03/1992	89
1992	1 E.S.	51st	07/27/1992	07/28/1992	2
1993	1 Ses.	52nd	01/11/1993	03/27/1993	76
1994	2 Ses.	52nd	01/10/1994	04/01/1994	82
1995	1 Ses.	53rd	01/09/1995	03/17/1995	68
1996	2 Ses.	53rd	01/08/1996	03/15/1996	68
1997	1 Ses.	54th	01/06/1997	03/19/1997	73
1998	2 Ses.	54th	01/12/1998	03/23/1998	71
1999	1 Ses.	55th	01/11/1999	03/19/1999	68
2000	2 Ses.	55th	01/10/2000	04/05/2000	87
2000	1 E.S.	55tth	12/08/2000	12/08/2000	1
2001	1 Ses.	56th	01/08/2001	03/30/2001	82
2002	2 Ses.	56th	01/07/2002	03/14/2002	68
2002	1 Ses.	57th	01/06/2003	05/03/2003	118
2003	2 Ses.	57th	01/12/2004	03/20/2004	69
2004	1 Ses.	58th	01/10/2005	04/06/2005	87
1000	1 000.	0000	01/10/2000	01/00/2000	07

ъ ·

Legislative Sessions (continued)

Year	S	ession	Convened	Adjourned	Day in Session
2006	2 Ses.	58th	01/09/2006	04/11/2006	93
2006	1 E.S.	58th	08/25/2006	08/25/2006	1
2007	1 Ses.	59th	01/08/2007	03/30/2007	82
2008	2 Ses.	59th	01/07/2008	04/02/2008	87
2009	1 Ses.	60th	01/12/2009	05/08/2009	117
2010	2 Ses.	60th	01/11/2010	03/29/2010	78
2011	1 Ses.	61st	01/10/2011	04/07/2011	88
2012	2 Ses.	61st	01/09/2012	03/29/2012	81
2013	1 Ses.	62nd	01/07/2013	04/04/2013	88
2014	2 Ses.	62nd	01/06/2014	03/20/2014	74
2015	1 Ses.	63rd	01/12/2015	04/11/2015	89
2015	1 E.S.	63rd	05/18/2015	05/18/2015	1
2016	2 Ses.	63rd	01/11/2016	03/25/2016	75
2017	1 Ses.	64th	01/09/2017	03/29/2017	80
2018	2 Ses.	64th	01/08/2018	03/28/2018	80
2019	1 Ses.	65th	01/07/2019	04/07/2019	95

* The first session adjourned for Christmas recess on December 21, 1890 and reconvened January 4, 1891, a period of 15 days. Even though the first session spanned a period of 97 days it was officially in session only 82 days.

Legislation Summary	1959 –	2019
---------------------	--------	------

			Int	roductions	Er	nactments	
Year	Ses	sion	Bills	Resolutions	Bills	Resolutions	Vetoes
1959		35th	638	68	303	42	13
1961		36th	651	77	331	47	4
1961	1 E.S.	36th	11	4	4	4	0
1963		37th	734	71	429	55	21*
1964	1 E.S.	37th	7	10	6	9	0
1965		38th	608	76	321	48	15
1965	1 E.S.	38th	27	8	5	3	0
1966	2 E.S.	38th	67	39	21	28	0
1966	3 E.S.	38th	27	12	6	7	0
1967		39th	799	77	437	54	39
1967	1 E.S.	39th	30	14	18	12	0
1968	2 E.S.	39th	52	20	29	12	0
1969	1 Ses.	40th	796	91	473	53	8
1970	2 Ses.	40th	511	55	264	36	3
1971	1 Ses.	41st	660	103	365	38	6
1971	1 E.S.	41st	43	4	10	0	2
1972	2 Ses.	41st	766	127	409	54	10
1973	1 Ses.	42nd	589	103	348	66	6
1974	2 Ses.	42nd	637	126	325	56	5
1975	1 Ses.	43rd	563	115	270	52	10
1976	2 Ses.	43rd	738	92	367	41	6
1977	1 Ses.	44th	645	77	326	49	15
1978	2 Ses.	44th	654	60	375	34	12
1979	1 Ses.	45th	599	71	325	39	13
1980	2 Ses.	45th	714	68	396	53	12

Legislative Summary (continued)

Year	Ses	sion		luctions esolutions		tments solutions	Vetoes
1980	1 E.S.	45th	15	8	1	5	0
1981	1 Ses.	46th	701	74	366	34	16*
1981	1 E.S.	46th	16	6	2	1	1
1982	2 Ses.	46th	617	66	370	35	11
1983	1 Ses.	47th	589	61	282	35	23
1983	1 E.S.	47th	8	0	5	0	1
1984	2 Ses.	47th	586	48	289	27	14
1985	1 Ses.	48th	466	63	274	28	3*
1986	2 Ses.	48th	691	68	348	26	8
1987	1 Ses.	49th	619	70	361	43	7
1988	2 Ses.	49th	732	80	376	36	9
1989	1 Ses.	50th	752	110	426	59	8
1990	2 Ses.	50th	804	63	439	27	3
1991	1 Ses.	51st	687	64	338	30	9
1992	2 Ses.	51st	726	76	342	18	8
1992	1 E. S.	51st	4	5	3	1	0
1993	1 Ses.	52nd	752	79	416	36	14
1994	2 Ses.	52nd	958	79	456	30	16*
1995	1 Ses.	53rd	679	66	369	27	5
1996	2 Ses.	53rd	772	67	433	40	8
1997	1 Ses.	54th	695	66	404	41	5
1998	2 Ses.	54th	708	73	428	36	10
1999	1 Ses.	55th	666	87	397	47	4
2000	2 Ses.	55th	737	82	487	48	3
2001	1 Ses.	56th	662	80	397	54	3
2002	2 Ses.	56th	605	72	371	40	2
2003	1 Ses.	57th	678	81	381	47	8
2004	2 Ses.	57th	617	75	389	44	5
2005	1 Ses.	58th	642	84	405	47	9
2006	2 Ses.	58th	735	100	459	71	0
2006	1 E.S.	58th	1	0	1	0	0
2007	1 Ses.	59th	581	69	369	49	6*
2008	2 Ses.	59th	633	58	410	32	3
2009	1 Ses.	60th	624	48	344	34	36
2010	2 Ses.	60th	549	69	359	40	0
2011	1 Ses.	61st	565	55	335	30	1
2012	2 Ses.	61st	552	71	342	38	0
2013	1 Ses.	62nd	545	76	357	53	2
2014	2 Ses.	62nd	542	66	357	43	0
2015	1 Ses.	63rd	523	72	346	48	4
2015	1 E.S.	63rd	1	0	1	0	0
2016	2 Ses.	63rd	557	75	377	52	2
2017	1 Ses.	64th	540	75	337	49	8
2018	1 Ses.	64th	561	78	355	53	2
2019	1 Ses.	65th	522	67	331	33	2

* Includes veto(es) overridden by both chambers to become law.

Legislative Roster Territorial Council 1863 – 1889

		- 1	
Ainslie, George	1865, 1866	Johnson, R.Z.	1880
Allen, R.G.	1868, 1870	Johnson, E.P.	1882
Anderson, V.S.	1868	Jordon, E.A.	1886
Anderson, W.F.	1880	Langford, W.G.	1876
Baker, W.T.	1876	Larimer, Robert	1886
Beatty, E.T.	1874, 1876	Lynch, W.	1870
Beatty, James H.	1886	Manning, Geo. A.	1879
Biggs, H.C.	1865	Martin, Henry	1874
Bingham, J.W	1888	Mattox, H.A.	1870, 1872
Bohannon, E.	1865	Mayhew, Alexander E.	1886
Boomer, A.J.	1868	Mayhew, R.E.	1888
Brearley, E.C.	1884	McNab, A.J.	1886
Brown, L.P.	1866, 1874	McNally, John	1870, 1872, 1874
Budge, William	1876, 1880	McPherson, Chas.	1888
Call, C.C.	1870	Miller, Joseph	1863, 1864
Callaway, A.E.	1865	Miller, R.T.	1866
Campbell, Fred	1888	Miller, R. Emmett	1872
Cannady, John M.	1874	Monroe, D.G.	1870
Capps, Stanford	1863, 1864, 1872	Moody, S.W.	1884
Carter, M.A.	1866	Morrison, L.C.	1880
Clough, J.P.	1888	Murray, James	1880
Cobb, Chas	1880	Negley, J.S.	1888
Coston, I.N.	1870, 1872, 1876	Nelson, T.F.	1888
Cowen, I.B.	1880, 1882	Nordyke, B.J.	1870, 1872, 1879
Crawford, Geo. N.	1884	Odle, James	1882
Cruther, James I.	1886	Parsons, Geo. M.	1879
Cummings, John	1864	Paul, G.W.	1868
Dilley, S.B.	1864, 1865, 1880	Peck, Henry	1880, 1882
Dudley, C.C.	1868	Perkins, W.Y.	1888
Dunwell, D.W.C.	1876	Pettingill, George	1879, 1884
Edwards, A.J.	1863	Pierce, J.B.	1879
Ensign, F.E.	1868	Poage, S.C.	1884
Fenn, S.S.	1864, 1865, 1866	Poe, J.W.	1880
Foote, R.E.	1874	Porter, F.C.	1876
Galloway, Thos. C.	1882, 1884	Prickett, H.E.	1874
Goulder, W.A.	1874	Regan, P.A.	1879, 1882
Hailey, John	1880	Rheem, Wm. C.	1863
Hart, Jas. H.		,	1865
Hawley, James H.	1879, 1884	Riggs, H.C.	
	1874	Robb, R.H.	1886
Hays, Gilmore	1870, 1872	Robie, A.H.	1874
Helfrich, E.C.	1886	Robinson, C.E.	1882
Higbee, L.P.	1872, 1876	Scaniker, S.P.	1865, 1866
High, J.N.	1879	Shoup, Geo. L.	1879
Himrod, Chas.	1886	Sidebotham, R.A.	1876
Howard, S.P.C.	1868 – 1876	Smith, Ephraim	1863, 1864
Hudson, W.H.	1866	Smith, H.W.	1884, 1886
Hughes, P.L.	1886	Sparks, Thos.	1888
Ireland, J.N.	1888	Stalker, Alexander	1874
Isaman, S.G.	1884	Stanford, Lyman	1863
Jenkins, M.R.	1879	Stevenson, E.A.	1866, 1876
Jewell, E.S.	1888	Street, H.C.	1865, 1866

Territorial Council (continued)

Stump, J.H.	1870, 1872	Webster, W.L.	1882
Taylor, J.M.	1868	Wiley, N.B.	1879
Taylor, J.S.	1868	Willmot, L.P.	1880
Taylor, William S.	1882	Wilson, Benj.	1872, 1884
Taylor, S.F.	1888	Witt, J.V.R.	1872, 1876, 1882
Travis, Joseph	1879, 1882	Wood, Chas. A.	1884
Tregaskis, R.	1876	Wood, R.L.	1884
Vance, W.M.	1868, 1870	Wright, J.B.	1872
Wall, E.A.	1882	Yantes, B.F.	1868, 1870
Waterbury, E.B.	1863, 1864		
Watson, Charles	1886		

Territorial House of Representatives 1863 – 1889

Abbott, J.A.	1866	Campbell, Fred	1865 - 1882
Adams, Peter	1800	Carr, James	1865
Adams, David	1872	Carter, J.W.	1865
Adams, Geo. W.	1884	Catlin, Seth	1868
Agnew, J.D.	1865	Caton, H.T.	1866
Allen, H.	1865	Cave, Josiah	1874,1886
Allison, William	1803	Chaney, A.S.	1886,1888
Anderson, A.B.	1879	Chapin, George	1879
Anderson, V.S.	1872	Clark, Perry	1879
Apperson, James J.	1874	Clark, Perry Clay, H.H.	1888
Bacon, L.	1872	Clay, n.n. Cleary, Philip	1870,1874,1876,1884
Baddock, J.H.	1803	Clemens, Wm.	1874
,		Clouch, J.P.	1874
Badley, D.L. Bailey, Hayden	1886, 1888 1868	,	1886
Baldwin, G.B.		Cobb, Charles	1880
/	1874, 1879, 1884	Cooper, William	1879
Barnes, D.P.	1865 1882	Coston, I.N.	1882
Bassett, C.J.		Cough, J.P.	
Beatty, E.T.	1865, 1868	Cox, J.C.	1886
Bell, F.W.	1866	Cozad, John	1866
Bell, G.W.	1868	Crafts, G.W.	1872
Bennett, Jas. A.	1872	Crawford, J.R.	1870
Biddy, Moses J.	1872	Crosson, B.	1865
Birdseye, J.W.	1879	Crow, W.H.B.	1888
Blakley, Alexander	1864,1865	Culp, Isaac	1874
Bodfish, C.P.	1863	Cummings, J.W.	1880
Bonner, J.J.	1879	Curtis, T.J.	1876
Brown, M.C.	1863	Davis, Nelson	1866
Brumback, J.	1880	Davis, Matt	1872
Bruner, J.A.	1888	Davis, C.K.	1876
Buckanan, A.	1882	Davis, R.H.	1888
Burke, John M.	1886	Day, C.M.	1888
Burkhart, H.Z.	1888	DeHaven, James	1886,1888
Burnett, E.G.	1886	Dean, A.	1872
Butler, W.H.	1879	Dempsey, Stephen	1876,1880
Cahalan, T.D.	1870	Dodge, O.A.	1882
Calloway, A.E.	1870,1872,1879,1880	Dudley, Joseph	1880
Calloway, Thomas H.	1868	Duval, John	1864
Campbell, R.P.	1863	Edwards, S.P.	1876
Campbell, Patrick	1868,1870	Elder, Thomas	1872

Territorial House of Representatives (continued)

Territorial House of Re	presentativ		
Elyea, W.A.	1886	Hull, C.M.	1884
Emery, Geo. W.	1888	Humphrey, C.B.	1879
Englis, A.	1866	Hunt, F.M.	1874
Evans, D.L.	1882	Hunter, Geo. W.	1886
Everett, P.	1870	Hussman, S.T.	1868
Fay, Thomas	1868	Jeffey, Thomas M.	1880
Fenn, S.S.	1872	Jeffreys, S.M.	1872
Fenn, F.A.	1886	Jenkins, M.R.	1865
Flournoy, A.W.	1866	Jones, David R.	1879,1880,1884
Fouch, D.W.	1882,1884	Jordon, E.A.	1888
Fox, J.C.	1884	Keithly, W.R.	1863
Froman, F.K.	1876	Kelley, Meridith	1868
Garrett, I.W.	1872,1880	Kelly, Milton	1863
Gee, R.W.	1886	Kilborn, Marion	1888
Gilmore, G.W.	1876	King, William	1879,1884
Gilson, J.J.	1880	Knight, J.W.	1866
Girton, J.W.	1880	Kurtz, M.A.	1888
Goodnough, S.	1868	Lamme, D.S.	1884
Goodrich, George	1886	Langdon, S.J.	1880
Goodwin, M.H.	1884,1886	Larimer, Robert	1882
Gorton, G.W.	1888	Larson, K.	1882
Goulder, W.A.	1864,1868	Latta, E.C.	1864
Gray, Thomas	1876,1879	Law, W.L.	1866
Gray, A.S.	1880	Leland, Alonzo	1863
Green, W.B.	1884	Lewis, John S.	1886
Griffin, J.F.	1876	Linbeck, Lewis	1868
Groat, Wm.	1874	Luney, M.G.	1865,1874,1876,1884
Grunell, M.L.	1882	Lyons, James	1888
Guheen, J.J.	1886	Marshall, R.W.	1870
Hall, E.B.	1870	Martin, J.M.	1888
Hall, Harvey B.	1872	Martindale, W.C.	1882,1884
Hammond, Ed	1876	Marx, V.	1868
Harbour, J.M.	1882	Maxon, H.J.G.	1879
Hardin, M.G.	1879	McCaleb, Jessie	1876
Harley, W.S.	1868	McCarty, J.H.	1874
Harris, J.C.	1866	McDonald, A.	1866
Hart, Thomas B.	1868	McGrew, D.M.	1868
Hart, James H.	1876,1880	McIntosh, J.	1864
Hartley, H.K.	1876,1882	McKern, W.F.	1884
Hartwell, T.A.	1886	McMahon, P.	1872
Harvey, R.S.	1886	McMillen, W.F.	1866
Hasbrouch, Solomon	1864	Meyer, A.L.	1879
Hatch, L.H.	1872	Mickey, F.M.	1882
Hawley, J.H.	1870	Miller, L.C.	1863
Hays, Gilman	1870	Mintzer, O.W.	1888
Haywood, James A.	1882	Mitcham, J.I.	1888
Hedrick, J.M.	1880	Mitchell, A.P.	1866
Hibbs, I.N.	1880	Monroe, D.G.	1866
High, J.N.	1876	Mooney, D.B.	1868,1870
Himrod, Chas.	1872	Moore, E.M.	1874
Howard, W.H.	1864	Moore, Ed H.	1876
Hoyt, M.L.	1886	Morgan, J.W.	1870
Huffaker, A.T.	1872	Morse, Leonard D.	1876
Hughes, J.G.	1870	Mulkey, E.	1868
- /			

Territorial House of Representatives (continued)

	-		
Myer, John H.	1876	Steward, C.W.	1874
Nelson, C.T.	1874	Taylor, J.S.	1866
Newsom, G.W.	1879	Thatcher, J.B.	1882
Nichols, William	1879,1880	Thayer, W.W.	1866
Norcross, W.T.	1876	Thews, William B.	1886
Nordyke, B.J.	1866	Tiner, I.L.	1865
Ohle, Henry	1866	Tomer, G.W.	1872,1882
Onderdonk, James L.	1880	Tompkins, J.J.	1870
Orr, James A.	1863	Trauger, J.H.	1872
Parkinson, W.H.	1864,1865,1866	True, E.B.	1880
Parsons, G.M.	1872	Tufts, James	1863
Paul, G.W.	1866	Tuthill, F.C.	1874
Pearson, Wm. C.	1879,1882	Tutt, P.A.	1876
Pefly, P.J.	1880	Usher, W.P.	1870
Pierce, John B.	1864,1865,1870,1874	Van Slyke, W.H.	1870
Points, F.	1876	Varney, D.B.	1879
Pool, L.	1874	Waldrip, I.S.	1874
Porter, W.T.	1870	Ward, John	1876
Quarles, J.P.	1884	Waring, Ira S.	1888
Quinn, P.S.	1868	Warriner, B.L.	1876
Reed, T.M.	1864	Watson, J.K.	1884
Rett, W.H.	1874	Weatherman, P.	1879
Rich, Joseph C.	1879,1880	Webster, W.B.	1880
Richards, Geo. W.	1876	Weiler, I.S.	1876
Riggs, H.C.	1864	West, John	1870
Ripson, J.A.	1865	Wheeler, H.H.	1870
Robb, R.H.	1879,1882	Wheeler, C.B.	1886
Robbins, Orlando	1874	Wheeler, Geo. P.	1888
Rohrer, John S.	1886	White, C.R.	1874
Sampson, Geo. W.	1888	White, J.W.	1874,1879
Sanburn, J. Rand	1888	Wickersham, J.H.	1870
Sargent, I.C.	1888	Willey, N.B.	1872
Sayrs, C.D.	1865	Williams, Jefferson	1870
Van Schaick, J.H.	1888	Williams, W.S.M.	1884
Shaw, T.B.	1886	Wilmot, L.P.	1884
Sheperd, W.N.B.	1884	Wilson, E.M.	1882
Shoemaker, F.M.	1868	Wilson, J.P.	1882
Short, J.M.	1872	Wood, John	1863
Shoup, Geo. L.	1874	Wood, R.L.	1876,1880
Shoup, J.C.	1882	Wooley, H.S.	1882
Sidebotham, R.A.	1874	Worky, E.J.	1865
Silverwood, J.P.	1870	Wright, S.B.	1868
Simmondi, A.L.	1872	Wright, Amos R.	1882,1884
Simpson, Chas. J.	1884	Yantis, B.J.	1870
Sissins, J.B.	1872	Yantis, W.B.	1870
Smith, Julian	1870	Yantis, R.T.	1879
Smythe, M.	1865	Yates, W.A. Zeigle, V.S.	1870
Spencer, Robt.	1879		1868
Stafford, George Stalker, Alexander	1866 1879,1880	Ziegle, George	1864
Stalker, A.R.	,		
Starker, A.K. Sterling, E.C.	1884 1864		
Sterning, E.C. Stevenson, E.A.	1804 1874		
SLEVEIISUII, E.A.	18/4		

Members of the Idaho Legislature 1890 – 2019 SENATE

Abrahams, W. Dean	1973-1982	Barron, Lloyd F.	1959-1968
Adams, W. Lloyd	1919-1920	Barton, Edward M.	1913-1914
Adamson, D.E.	1935-1938	Bassett, Thomas E.	1897-1898
Adamson, W.L.	1925-1926	Bastian, Stan	2007-2008
Agenbroad, Jeff	2016-2020	Batt, Philip E.	1967-1970,
Aikele, Andreas	1935-1936,	-	1973-1978,1985-1988
	1945-1946,1953-1958	Baumann, Dave	2004-2006
Ainslie, Wm.	1899-1901	Baumhoff, Fred	1947-1950
Albertini, John	1951-1954	Bayer, Clifford R.	2012-2018
Albrethsen, Holger	1955-1960	Bayer, Regina M.	2019-2020
Albrethsen, Martin	1923-1924	Beal, J. Burns	1963-1968
Alexander, Ray	1951-1952	Bean, Woodrow W.	1965-1968
Allen, Edward	1901-1904	Beck, Rod	1985-1990, 1995
Allen, Joe F.	1971-1972	Beers, Charles A.	1945-1946
Ambrose, George L.	1941-1946	Beitelspacher, Ronald J.	1980-1992
Amestoy, Art M.	1959-1960	Bell, John J. "Jock"	1977-1980
Amonson, A.C.	1923-1924	Benham, John	1909-1910
Anderson, E.H.	1937-1938	Bennett, Bash L.	1925-1926
Anderson, Larrey	1985-1990	Bennett, John T.	1897-1898
Andreason, John C.	1969-1970,	Benson, Betty	1991-1992
,	1995-2012	Bergeson, F.W. "Bill"	1957-1960
Andrus, Cecil D.	1961-1966,1969-1970	Beymer, A.F.	1931-1932
Andrus, S. Reed	1949-1950	Bierbower, Vincent	1895-1896
Anthon, Kelly Arthur	2016-2020	Bilyeu, C.E. "Chick"	1971-1994
Archibald, R.G.	1923-1924	Bilyeu, Diane	1969-1970, 2007-2012
Armstrong, E.P.	1919-1922	Bivens, David W.	1967-1974
Atherton, S.P.	1917-1918	Black, Michael S.	1977-1980
Atwood, J.P.	1937-1938	Blackbird, Gerald V.	1979
Auld, James M.	1981-1982	Blackbird, Mike	1986-1992
Ausich, Joseph L. "Joe"	1961-1966	Blackstock, Adam H.	1949-1958
Bagley, Frederick R.	1967-1970	Blair, Garrison G.	1931-1932
Bahr, John H.	1941-1954	Blake, J. Bruce	1935-1938
Bailey, Jeremiah W.	1899-1901	Blick, George L.	1959-1966
Bailey, Kent M.	2003-2004	Boatright, Clyde	1995-2002
Bailey, Robert G.	1941-1942	Bock, Les	2009-2014
Bair, R. Steven	2006-2020	Bolton, W.E.	1949-1952
Baird, E.D.	1939-1942	Booth, C.W.	1919-1920
	1903-1904,	Borden, C.F.	1913-1914
Baker, Charles F.	1917-1922,	Bottolfsen, C.A.	1959-1962
	1925-1932,1935-1936	Boughton, E.V.	1921-1924
Baldridge, H.C.	1913-1914	Bowen, Arthur M.	1909-1910
Ballentine, James M.	1897-1898	Bowman, Earl W.	1915-1916
Ballantine, James W.	1897-1898,1901-1904	Boyce, Edward	1895-1896
Bandelin, Glenn E.	1945-1950,	Brackett, Bert	2006-2020
	1953-1954,1959-1960	Bradbury, W.A.	1917-1918
Bane, S.P.	1917-1918	Bradshaw, Kenneth	1977-1982
Barker, John M.	1967-1984	Branch, Milton	1958
Barlow, Kimber C.	1933-1936,	Branch, W. Ric	1995-2002
	1939-1944,1953-1962	Brandt, R. Skipper	2001-2006
Barnum, Guy C.	1897-1898	"Skip"	2001-2000
Barrett, George G.	1925-1930	Brainard, Robert L.	1943-1944
Barron, Chas. C.	1931-1932	Branstetter, H.C.	1890-1893

	-)		
Brassey, Vernon K.	1969-1978,1981-1982	Cannon, O.E.	1939-1950
Bray, Gail Etheridge	1983-1989	Cardiff, Leonard	1939-1940,1953-1960
Breier, Jr., C.J.	1943-1944	Carey, Michael	1899-1901
Bremer, George A.	1915-1916	Carlson, Herb	1983-1993
Brenn, Harry A.	1939-1940	Carson, Wm.	1947-1948
-	1890-1893	Carter, D.L.	1915-1916
Brigham, John Warren	1899-1901,1903-1904	Carter, Ronald G.	1979-1980
Broadsword, Joyce M	2005-2012	Caseman, R.H.	1941-1942
Brocke, G.F.	1949-1950	Cathcart, E.O.	1945-1946
Brookman, E.A.	1935-1938	Caton, Elijah F.	1903-1904
Brooks, Karl B.	1987-1992	Chamberlain, Barbara	
-		-	1993-1994
Brooks, Mary T.	1965-1970	Chapman, Gary	1983-1986
Brown, Baldwin F.	1939-1940,1945-1948	Chase, Cyril C. "Cy"	1961-1966,1971-1980
Brown, Carl E.	1923-1924,1937-	Chase, George	1947-1948
	1940,1945-1948	Cheatham, Don	2019-2020
Brown, Geo. L.	1959-1960	Childers, Phil	1993-1994
Brown, John G.	1893-1894	Choules, Albert	1935-1936
Brown, Robert S.	1895-1896	Christenson, Andrew	1919-1922,1925-1926
Brown, Warren H.	1969-1974	Christiansen, H.J. "Jim"	1987-1990
1969-1974	1707-1774	Church, Daniel W.	1899-1901
Buckner-Webb, Cherie	2012-2020	Clapp, Frank	1923-1924,1927-1930
Budge, Reed W.	1969-1986	Clark, Chase A.	1933-1936
Budge, William	1899-1901	Clark, Edward M.	1923-1924
Buller, Reginald F.	1907-1908	Clark, Louis	1901-1902
Bunderson, Harold R.	1000 0000	Clark, S.K.	1921-1922,1927-1934
"Hal"	1993-2006	Clark, Solon B.	1923-1924
Bundy, Wm. H.	1915-1916	Clark, T.E.	1949-1950
Burgan, Fred L.	1893-1894	Clark, W.W.	1921-1922
Burge, Ray O.	1961-1964	Clark, Wilford W.	1921-1922
Burgher, Charles H.	1941-1946	Clark, Whord W. Clemm, Lester V.	
Burgoyne, Grant	2014-2020	· · · · · · · · · · · · · · · · · · ·	1979-1982
burgoyne, Grant	1989-1992,	Coates, George T.	1911-1912
Burkett, Michael		Cobbs, Lyle R.	1971-1978
Developer C D	2003-2008	Coe, John Knox	1937-1938
Burkey, C.R.	1921-1922	Coffin, J.C.	1923-1928
Burns, J.K.	1951-1952	Coiner, Charles H.	2005-2010
Burstedt, Seth	1949-1956	Collett, Harold	1965-1966
Burt, Carl R.	1959-1960	Collin, Charles	1947-1948,1951-1954
Burtenshaw, Claude	1959-1960	Compton, Richard	2003-2006
Burtenshaw, Don M.	1997-2006	"Dick"	2003-2000
Burtenshaw, L.L.	1935-1938	Conner, T. Dan	1933-1938
Burtenshaw, Van T.	2019-2020	Cook, Eldon W.	1949-1956,1961-1962
Buxton, O.J.	1947-1962	Cooke, Karen	1989
Bybee, Robert L.	1901-1902	Cooper, Fred M.	1953-1962
Cady, Dale	1947-1948	Corder, Tim Sr.	2005-2012
Calabretta, Martha	1985-1992,	Corey, I.N.	1925-1926
"Marti"	2003-2004	Coryell, George	1897-1898
Call, Bert	1949-1950,1957-1958	Costley, Wm. J.	1949-1954
Callahan, Donald A.	1923-1934	Coughanour, W.A.	1897-1898
Cameron, Dean L.	1990-2015	Cowles,, C.F.	1923-1924
Campbell, Arthur	1949-1950	Cox, Jr., J. Ray	1923-1924
Campbell,	1/1/1/00	Crabtree, Carl	
Marguerite A.	1947-1952		2016-2020
Campbell, Robert	1893-1894	Craig, Larry E.	1975-1980
Campbell, Rollie L.	1961-1962	Crapo, Michael D.	1984-1992
Sampben, Rome L.	1701-1702	Crawford, Harold J.	1965-1966

	-	- 11	
Crea, William J.	1941-1946	Donnelly, Simon P.	1897-1898,1901-1902
Crockett, Geo. E.	1925-1928	Dow, Robert E.	1935-1936
Crookham, William	1971-1972	Drevlow, W.E.	1955-1958
Crooks, E.A.	1923-1924	Driggs, Don C.	1917-1918
Crow, Gordon	1995-2000	Dunklin, Betsy	1997-2002
Crum, George E.	1903-1906	Dunn, Lloyd C.	1965-1966
Crutcher, William G.	1967-1972	Dunning, Dow	1913-1914
Crystal, Vearl C.	1977-1988	Durst, Branden J.	2013-2014
Cummings, B.A.	1917-1918	Duvall, O.P.	1925-1926
Cunningham, John W.		Eames, David G.	1917-1918,1923-1924
Cunningham, M.F.	1933-1934	Easton, Charles F.	1899-1901
Curtis, George H.	1917-1918	Eckersell, A.B.	1937-1940
Daniel, Vernon R.	1955-1960	Eckert, Jacob L.	1903-1904,1911-1912
Daniels, J.E.	1919-1920	Edgington, George	1913-1914
Daniels, Russell O.	1959-1966	Egbert, Richard A.	1963-1980
Danielson, Judi	1995-2001	Eimers, G.W.	1953-1954
Darrah, Joseph S.	1905-1906	Elliott, E.E.	1915-1916
Darrington, Denton	1983-2012	Elliott, Thos.	1917-1918
Davis, A.W.	1939-1940,1943-1946	Ellsworth, James	1965-1976
Davis, Bart M.	1998-2018	Ellsworth, W. Fisher	1969-1972
Davis, Carl A.	1909-1910	Erb, R.S.	1935-1940
Davis, David William	1913-1914	Eskelin, Dave	1973-1974
Davis, Dennis	1989-1994	Evans, Blaine F.	1957-1958
Davis, Elmer	1919-1920,1933-1934	Evans, David L.	1903-1904,1923-1924
Davis, Nora L.	1957-1960	Evans, F.B.	1933-1934
Davis, Ray J.	1951-1954	Evans, John V.	1953-1958,1967-1974
Davis, Samuel T.	1897-1898	Evans, Sr., L.L.	1917-1918,1931-1934
Davis, Thomas A.	1897-1898	Fairchild, Roger	1980-1990
Day, Cassius M.	1895-1896	Fairchild, Sherman D.	1913-1914
Day, George A.	1903-1908	Faraday, Charles B.	1919-1920,
Day, Jerome J.	1909-1912,1915-1916	Faladay, Charles D.	1927-1928,1931-1932
DeLamar, J.R.	1890-1893	Farthing, Glenn	1951-1952
DeVoe, Carl W.	1931-1934,1937-1940	Featherstone, A.H.	1921-1922
Deal, Edson H.	1941-1950	Field, J.R.	1939-1940
Dee, William J.	1961-1966	Fields, George	1913-1914
Defenbach, Bryon S.	1913-1914	Finch, John A.	1890-1893
Defenbach, Will S.	1967-1968	Fisher, George H.	1911-1912
Deide, Darrel	1997-2002	Fisher, J.T.	1921-1922
Dempsey, Stephen	1890-1893	Fitz, G.G.	1915-1916
Den Hartog, Lori	2014-2020	Floan, Leonard K.	1943-1948
Denman, Alvin	1937-1938	Floyd, William L.	1981-1983
Dawn Alfred M	1937,1939-1942,	Fogg, Frank E.	1899-1901
Derr, Alfred M.	1955-1958	Foreman, D.I.	1941-1944
Derr, Hattie	1937-1938	Foreman, Dan	2016-2018
Detweiler, W.H.	1951-1954	Forsgren, J. Clifford	1963-1966
Dewey, E.H.	1895-1896	Fox, Nelson D.	1901-1902
Disney, Frank T.	1921-1924	Frasure, Evan	1993-2002
Dissmore, W.A.	1929-1932	Frazier, Jas. H.	1915-1916
Dobler, Norma	1977-1986	Fredericksen, Don G.	1959-1966,1969-1972
Dolman, Peter R.	1903-1904	Freehafer, A.L.	1909-1912,1929-1934
Donahue, Dennie	1957-1960	Freeman, Frank	1953-1954
Donart, George	1933-1940,1943-1946	Friend, C.H.	1935-1938
Donart, James B.	1959-1962	Fulcher, Russell	2005-2014
Donesley, Brian N.	1989-1992	Fuller, Hiram G.	1915-1916
-			

	-		
Furness, Rex L.	1989-1992	Hansen, Rodney A.	1955-1966
Gannon, Tom	2003-2008	Hanson, Alma	1925-1932,1939-1940
Gaffney, Ernest F.	1953-1954,1957-1960	Hanson, H. Max	1955-1958
Gardner, David I.	1935-1936	Hanson, Ivan A.	1973-1974
Gardner, H.G.	1925-1928	Hanson, Jerry J.	1986-1988
Garry, Joseph R.	1967-1968	Hanson, Walter	1913-1914
Geaudreau, Guy L.	1951-1952	Harding, Ralph J.	1915-1918,1921-1922
Geddes, Robert L.	1995-2010	Hargrove, C.C.	1925-1926
Geddes, W. Stewart	1945-1948	Harn, Harry R.	1937-1944,1965-1966
Gibson, Wesley	1929-1936	Harris, Frank	1897-1898,1923-1924
Gilbert, Rachel S.	1985-1990	Harris, Frank W.	1939-1948
Gilchrist, Robert	1919-1922	Harris, Mark	2015-2020
Giles, Charles	1937-1938	Harris, Simon	1911-1912
Gillette, Francis C.	1937-1938,1941-1946	Harrison, Benjamin F.	1933-1934
Glauner, Wm.	1935-1938	Hart, Alfred A.	1919-1920,1933-1934
Glenn, Fred	1963-1966	Hart, Jr., John W.	1905-1910,1913-1916
Glennon, L.E.	1925-1926	Hartung, Mary	1990-1995
Goedde, John W	2001-2014	Hartvigsen, Lester A.	1975-1980
Goff, Abe	1941-1942	Hasbrouck, Herman J.	1909-1910
Golden, George D.	1895-1896	Hastings, Charles	1927-1928
Gooding, Frank R.	1899-1901	Hastings, Fred W.	1905-1906
Gooding, Fred W.	1901-1902,1911-1912	Haun, Terry A.	1991-1994
Goodnight, Jacob L.	1909-1910,1913-1914	Hawkins, Stan	1991-2002
Goodwin, Frank E.	1951-1956	Hayden, Norman	1937-1938
Gould, Gary H.	1931-1930	Hayes, E.K.	1915-1916
Graham, Guy	1923-1924	Hays, Charles M.	1899-1901
Graham, James E.	1923-1924	Heagle, Lawrence F.	1939-1948
Graham, W.E.	1941-1950	Heath, Albert	1903-1904
Grant, Ernest M.	1915-1910	neath, Aibert	1903-1904
Graves, Fred C.	1913-1918	Heath, Thomas	1953-1958,1961-1962
Gray, John S.	1890-1893	Hechtner, Howard D.	1953-1958,1961-1962
Grebe, George W.	1927-1932	Hedrick, Joseph G.	1933-1902
Greene, R.T.	1927-1932	Hegsted, Victor C.	1899-1902,1919-1922
Greenwood, Chas. O.	1947-1948	Heider, Lee	2010-2020
Grow, C. Scott	2019-2020	Heinrich, Leland G.	2010-2020
Gunn, James		"Lee"	2007-2010
Gustafsen, Fred	1890-1893	Heiss, W.A.	1917-1920
Gustaiseil, Fieu Guthrie, Jim	1947-1948	Heitfeld, Henry	1895-1898
Haddock, D.E.	2012-2020	Henderson, Ben W.	1933-1936,1943-1944
-	1947-1948	Henderson, J.W.	1935-1930,1945-1944
Hagan, Chris A.	1925-1930	Herndon, Steve	
Hagedorn, Marv	2012-2018	-	1987-1988
Haggerty, Geo.	1931-1932	Herrick, W.H.	1947-1948
Haight, Charles C.	1945-1948	Hersley, George	1945-1946
Haight, Hector C.	1909-1914	Hiatt, Walter F.	1905-1906
Hailey, O.E.	1919-1926	Hicks, Orla	1949-1950
Halferty, R.B.	1925-1932	High, Richard S.	1967-1980
Hall, W. Scott	1939-1942	Hill, Brent	2000-2020
Hamilton, Clark	1949-1954	Hill, Geo. E.	1917-1918
Hammond, Jim	2007-2012	Hinkleman, Adolph	1939-1940
Hanrahan, James	1895-1896	Hinton, Walter J.	1925-1926,1935-1936
Hansen, Dennis S.	1987-1995	Hitt, Houston T.	1937-1938
Hansen, John D.	1987-1998	Hoff, Jr., Theodore	1953-1958
Hansen, N.W.	1937-1942	Hoggan, J. Reid	1959-1960
Hansen, Orval	1967-1968	Holden, J. Wesley	1931-1932

Senate (continued	1)		
Holden, Wm. S.	1939-1940	Jones, D.P.	1947-1952
Hooper, James	1899-1901	Jones, Henry	1905-1906
Hoopes, George A.	1931-1934	Jones, Louis D.	1901-1902
Horfman, Frank F.	1943-1944	Jones, Seth D.	1921-1924
Hornibrook, Wm. H.	1911-1912	Jones, T.D.	1923-1924
Horsch, Dwight W.	1985-1986	Jorgenson, Michael	2005-2010
Horsman, W. Sam	1931-1934	"Mike"	2003-2010
Houlahan, Alexander	1901-1902	Jordan, Fred W.	1909-1910
Houtz, K.D.	1915-1916	Jordan, Maryanne	2015-2020
Howard, Mack	1931-1934	Judd, Claud R.	1975-1978
Howarth, Geo. W.	1921-1922	Judd, F.H.	1919-1920
Howe, C. Fred	1927-1928	Just, James	1935-1938
Howe, Don	1965-1966	Kaline, Axel	1915-1916
Howe, J. Morris	1893-1894	Katseanes, George	1973-1974
Howell, Glenn	1941-1942	Kaufman, Sam	1967-1968
Huffman, Claude	1923-1924	Keith, James R.	1921-1924
Hughes, J.H.	1917-1918	Keith, John E.	1927-1934
Hulbert, H.W.	1967-1968	Keithly, Tom J.	1955-1958
Hull, John J.	1905-1906	Keller, Luis S.	1897-1898
Humphreys, W.R.	1945-1946	Kelley, A.D.	1937-1940
Hunt, Frank W.	1893-1894	Kelly, Kate	2005-2010
Hunt, George W.	1931-1932	Kennedy, Fred	2003-2004
Hunt, James Frank	1909-1910,1913-1914	Keough, Shawn A.	1996-2018
Hunt, Ralph S.	1921-1922	Kerns, Abner G.	1909-1912
Hunter, C.S.	1921-1922	Kerrick, David E.	1991-1996
Hurlburt, H.M.	1925-1926	Kerrick, J.E.	1919-1922
Hutton, Angus P.	1915-1916	Kidwell, Wayne L.	1969-1972
Hyde, Norris J.	1987-1990	Kiebert, Kermit V.	1975-1987
Ingalls, James L.	1949-1952	Kiefer, Henry W.	1903-1904
Ingard, D.L.	1917-1918	King, O.W.	1921-1922
Ingram, Cecil D.	1993-2004	King-Barrutia, Robbi	1997-2002
Ipsen, Grant R.	1993-2002	Kinghorn, Robert C.	1973-1977
Irwin, Carl D.	1945-1958	Kinkaid, John	1901-1902
Isaacson, J.M.	1925-1926,1929-1932	Kinsolving, C.J.	1917-1918
Jackson, Roscoe N.	1917-1918	Kirkpatrick, Ed. H.	1923-1926,1933-1934
Jackson, William A.	1951-1952,1955-1958	Klein, Edith Miller	1969-1982
Jacobs, E.E.	1907-1908	Knox, Walter	1925-1928
James M., Ballentine	1897-1898	Korter, W.L.	1933-1934
Jenny, J.F.	1935-1936	Kress, Stan	1975-1976
Jensen, A.I.	1933-1934	LaValle, Victor	1925-1926
Jensen, Denmark	1907-1908	Lacy, Ralph E.	1983-1990
Jensen, J.Peter	1927-1928,1937-1938	Lacey, Roy	2012-2016
Jensen, Marion "Pete"	1949-1951	Lafrenz, Frank H.	1935-1936,1939-1940
Jensen, Parley P.	1945-1946	Lakey, Todd M.	2012-2020
Jeppson, Royal M.	1927-1928	Lamb, John	1905-1906
Jewell, Edward S.	1890-1893	Lamme, W.J.	1929-1930
Johnson, A.R.	1919-1922	Langhorst, David	2005-2008
Johnson, Adams G.	1913-1914	Langrish, J.S.	1890-1893
Johnson, Dan G.	2011-2020	Lannen, Vernon T.	1979-1986
Johnson, Hannibal F.	1893-1894	Larsen, Allan F.	1991-1992
Johnson, James	1915-1916	Larsen, C.W.	1937-1938
Johnson, P.W.	1913-1914	Lau, Daniel J.	1923-1934,1937-1938
Johnson, Peter	1929-1930	Lee, Abby	2014-2020
Johnston, W. Evert	1949-1952,1955-1960	Lee, Robert R.	1995-2002

Schare (continued	1)		
Lee, Wm. A.	1919-1920	McClure, James A.	1961-1966
Lee, Worth S.	1911-1914	McCutcheon, O.E.	1907-1908
Leese, James A.	1977-1980	McDermott, Patricia L.	1991-1992
LeFavour, Nicole	2009-2012	McDevitt, John A.	1909-1910
Leisy, Williard	1943-1944	McDonald, James J.	1899-1901
Lent, Dave	2019-2020	McGee, John T.	2005-2012
Lenz, J.G.	1915-1916	McIntosh, Ewen	1907-1908
Leslie, W.A.	1931-1932	McKague, Shirley	2007-2012
Leslie, W.A.		McKenzie, Curt	2007-2012
Lewis, Maris E.	1905-1906, 1917-1918,1923-1924	McKinney, John	1921-1922
Line Coo A		McKinney, John McKown, John	
Line, Geo. A.	1925-1926	,	1919-1920
Lippincott, J.A.	1899-1901	McLaughlin, Marguerite	
Little, Brad	2001-2008	McLeod, Donald	1959-1964
Little, David	1975-1986	McMillan, John	1907-1908
Litton, Ralph	1955-1958	McMurray, John	1919-1930
Lloyd, Mary Ellen	1991-1994	McMurrin, James L.	1899-1901
Lodge, Patti Anne	2000-2020	McPherson, James	1893-1894
Logue, Fred S.	1917-1918	McPherson, Murd	1943-1944
Loosli, Dimond	1935-1936	McPherson, W.M.	1890-1893
Lough, Harold	1957-1968	McRoberts, B. Joyce	1989-1996
Loveland, Don C.	1963-1968	McRoberts, Darrel S.	1985-1988
Lowe, J.F.	1917-1920	McWilliams, Ron	2003-2004
Lowe, S.T.	1917-1918	· · · · · · · · · ·	1947-1950,
Lowe, Sylvester T.	1915-1916	Meadows, Vard W.	1953-1960,1965-1966
Lowry, L. Cotty	1949-1952	Means, M.A.	1923-1924
Luck, Charles W.	1913-1914	Meek, Benjamin A.	1951-1952
Luekenga, R.E.	1953-1954	Meffan, Geo. A.	1931-1932
MacDonald, James A.	1963-1964	Melcher, Glee	1941-1942
Macbeth, Ravenel	1903-1904		1941-1942
,	,	Mendenhall, Wm. H. Merrill, Israel "Is"	
Mackin, Don	1987-1990	,	1977-1983
Madsen, Roger B.	1988-1990, 1993-	Metcalf, Frank	1933-1936
	1995	Middlemist, Edward S.	
Malapeai, Edgar J	2003-2012	Miller, Josiah E.	1893-1894
Manley, Art	1967-1972,1975-1980	Miller, Neil J.	1971-1972
Manning, Darrell V.	1971-1972	Miller, Tannis E.	1895-1896
Manwill, F.L.	1941-1948	Miller, W.A.	1951-1952
Manz, Henry O.	1907-1908	Miller, W.G.	1935-1936
Marley, Bert W.	1981-1990	Mills, Robert H.	1959-1960
Marley, Bert C.	2001-2006	Mitcham, J.I.	1893-1894
Martin, Fred S.	2012-2020	Mitchell, Mike P.	1971-1982
Mason, Ross	1919-1920	Mitch all Dames M	1911-1912,1917-1918,
Maaaa Taa ay D	1919-1920,	Mitchell, Perry W.	1933-1936,1939-1948
Mason, Tracy R.	1937-1938,1941-1942	Mitchell, W.B.	1929-1930
May, Joseph E.	1925-1926,1935-1936	Mix, John P.	1969-1972
May, R.C.	1939-1940	Mix, Ulysses S.	1921-1922
Mayhew, Alexander E.		Monroe, Finley	1929-1930
Mays, Robert G.	1931-1934	Monson, Ezra P.	1921-1922
McAteer, Thomas F.	1967-1970	Montgomery,	1/21 1/22
McBride, Jack	1955-1956	Alexander B.	1915-1916
McBride, Sack McBride, Robt. W.	1905-1906	Moody, Chas. S.	1901-1902
McCabe, A.R.			
,	1947-1948	Moody, George	1955-1956
McCann, Dorothy	1977-1978	Moore, Carl C.	1963-1966
McClear, J.L.	1907-1908	Moore, Frank L.	1901-1902
McCloud, A.F.	1915-1916	Moore, John L.	1933-1934

Moore, William C.	1947-1948,1951-1954	Page, Alfred	1905-1906
Moore, William E. "Bill"		Page, O.F.	1911-1912,1927-1928
Morgan, J.I.	1953-1954	Palmer, Lester C.	1955-1960
Morris, B.F.	1893-1894	Parkins, Arlie L.	1959-1964
Morris, Victor T.	1945-1946	Parkinson, George C.	1895-1896
Mortimer, Dean M.	2008-2020	Parry, Atwell J. "At"	1981-2000
Moss, Frank C.	1893-1894	Parsley, Merle D.	1967-1968
Moss, Hyrum T.	1953-1956	Patrick, Jim	2012-2020
Mulliner, Joseph S.	1899-1901	Patterson, Elmo	1955-1956
Murdock, Leo D.	1951-1956	Pearce, Monty J.	2001-2014
Murphy, Arthur P.	1957-1977	Pearson, B.A.	1919-1920
Murphy, Jack M.	1953-1954,1957-1966	Peavey, John T.	1971-1976,1981-1994
Murray, Dave	1931-1932	Pence, Arthur	1903-1904,1907-1908
Myer, Charles A.	1895-1896	Peters, Wm. A.	1935-1936
Myers, Maurice M.	1927-1928	Pettibone, Nathaniel B.	1917-1920,1931-1934
Naegle, A.W.	1953-1962	Philbrick, W.H.	1929-1930
Nally, Vincent A.	1961-1966	Phillips, Clarence H.	1949-1952
Nash, I.H.	1919-1920	Pierce, James M.	1897-1898
Neagle, A.W.	1957-1958	Pike, Walter F.	1923-1924,1927-1928
Neale, Floyd W.	1939-1944	Pincock, John E.	1917-1918
NT-11 TTT	1931-1932,	Platt, O.D.	1933-1934
Neil, James H.	1935-1938,1943-1944	Poage, Frank I.	1927-1928
Neill, Robert	1893-1894	Pollard, O.W.	1923-1924
Nelson, David	2019-2020	Poole, Charles W.	1911-1912
Nelson, Edwin	1925-1930	Poole, John T.	1943-1944,1961-1962
Nelson, Gus	1933-1934	Porter, E.W.	1919-1922
Nelson, Perry Albert	1941-1942	Potts, Anthony "Tony"	2019
Nelson, Ralph S.	1917-1920,1927-1932	Potts, C.H.	1911-1912
Nelson, Thomas F.	1897-1898	Prather, Watt E.	1961-1964
Newcomb, Russell W.	1991-1992	Preston, Joe	1969-1970
Newcomb, Walter	1925-1930	Preston, Thomas	1909-1912
Newell, E.L.	1939-1940	Price, J.D.	1943-1946
Newell, Warren	1903-1904	Price, Joseph R.	1899-1901
Newport, James B.	1933-1940	Proctor, George R.	1915-1918
Nichols, Walter C.	1943-1944,1947-1948	-	1901-1902,1909-
Noble, Jack	2003-2005	Pugmire, Edward M.	1912,1915-1916
Nock, Harry	1949-1952,1955-1964	Pugmire, George	1939-1942
Noggle, G.E.	1921-1922	Purcell, L.I.	1935-1938
Noh, Laird	1981-2004	Purtill, James A.	1901-1904
Nonini, Robert P. "Bob"	2012-2018	Rabdau, Joe	1933-1936
Nugent, Charles H.	1905-1908	Radford, George R.	1955-1956
Nuxoll, Sheryl L.		Rakozy, Bernie R.	1985-1986
"Sherry"	2010-2016	Randall, F.S.	1917-1918
Nye, Mark	2016-2020	Ransom, Richard	1951-1954
Nye, John A.	1929-1930	Rasmussen, John A.	1959-1964
O'Neil, Bernard F.	1903-1904	Rasor, John W.	1953-1956
O'Neill, Thomas B.	1917-1918	Rath, Wm. E.	1937-1940
Olsen, Martha E.	1939-1940	Ray, D.C.	1937-1938
Orme, E. Dean	1947-1950	Reed, Bert A.	1925-1926
Orme, S.W.	1919-1922	Reed, Don	1923-1920
Osborne, F. Edward	1919-1922	Reed, J. Loe	1913-1914
Owen, E.A.	1991-1992	Reed, Mary Lou	1921-1924
Owens, R.T.	1941-1942	Reed, T.B.	1985-1996
Paddock, E.A.	1919-1920	Reents, Sue	1925-1934 1989-1996
i autock, E.A.	1741-1744	iceniis, sue	1707-1790

Schare (continued	()		
Rees, John E.	1895-1898	Scanlin, Cynthia	1991-1992
Rehberg, F.H.	1921-1924	Schmidt, Dan J	2010-2016
Reid, J.W.	1925-1926	Schouweiler, Austin	1943-1946
Reilly, Terry	1983-1984	Schroeder, Gary J.	1994-2010
Reineke, H.	1925-1926		1951-1954,1963-1966
Reynolds, Fred O.	1927-1930,1933-1940	Schwiebert, Erwin	1951-1952
Rhodes, James M.	1941-1946	Schwieder, A.W.	1943-1944
Rice, Jim	2010-2020	Seaver, Joseph H.	1919-1922
Rich, Ed. C.	1935-1942	Seeley, J.R.	1961-1966
Rich, Joseph C.	1897-1898	Severson, Hyrum	1923-1924,1927-1928
Rich, Roscoe C.	1931-1932	Shafer, W. Porter	1929-1934
Rich, William L.	1905-1908	Shawhan, Benj. P.	1909-1912
Richards, A.A.	1907-1908	Shawver, Ellis	1955-1958
Richardson, Melvin M.	1993-2008	Shawver, Ralph E.	1945-1948
"Mel"		Shepherd, Joseph R.	1913-1914,1917-1918
Richmond, R.R.	1925-1926	Shields, Jas. W.	1917-1918
Ricks, Mark G.	1979-1994	Shimp, Harry C.	1935-1936
Ricks, Nathan	1915-1916	Shoup, James M.	1890-1893
Rigby, Lorenzo Y.	1927-1928,1935-1940	Shoup, Walter C.	1909-1910
Rigby, Ray W.	1965-1972	Shuldberg, Wm. A.	1931-1932
Riggs, Jack	1997-2001	Siddoway, J.C.	1939-1940
Riggs, Sam D.	1933-1934	Siddoway, Jeff C.	2006-2018
Rigney, J.D.	1923-1926	Sims, Henry	1919-1920
Ringert, William F.		Sims, Howard	1937-1942,1955-1964
"Bill"	1983-1988	Sims, Kathy	2001-2002
Ririe, James E.	1945-1948	Sims, Ray	1941-1942
Rune, James L.	1975-1988, 1995-	Sinclair, E.W.	
Risch, James E.	2002	,	1925-1930
Roberts, T.J.		Slusser, K.P.	1951-1952
	1949-1950	Smith, E.W. "Dick"	1961-1964,1973-1978
Robertson, Alexander S		Smith, Edward C.	1890-1893
Robertson, John D.	1919-1920,1927-1932	Smith, Garfield	1941-1942
Robins, C.A.	1939-1944	Smith, Gilbert F.	1895-1896,
Robinson, C.A.	1913-1914	onnen, onberer	1899-1901,1903-1904
Robison, Kenneth L.	1979-1980	Smith, John L.	1901-1902
Rockwell, Irvin E.	1915-1918,1929-1930	Smith, Leander W.	1905-1906
Roden, William C.	1961-1968	Smith, M.W.	1921-1922
Rogers, George B.	1890-1893	Smyser, C.A. "Skip"	1983-1990
Roholt, Chris	1947-1948	Smyser, Melinda	2009-2012
Rounds, Ruel	1895-1896	Snodgrass, Sally E.	1991-1992
Rowe, Burton C.	1931-1932	Snook, Frederick E.	1937-1938
Rowett, Robert M.	1967-1970	Snook, Melvin	1949-1952
Rowton, Joshua G.	1909-1910	Snow, Orval M.	1973-1976
Rudd, George	1941-1942	Soelberg, E.J.	1947-1952
Ruick, Norman M.	1893-1894	Solberg, Nels L.	1967-1972
Russell, William A.	1905-1906	-	
Ryan, Harold L.	1963-1966	Sonner, W.I.	1921-1924 1949-1952
Ryall, Halolu L.		Sorensen, Harry D.	
Ryan, Philip	1935-1936,	Sorensen, Sheila	1993-2004
	1939-1940,1945-1946	Souza, Mary	2014-2020
Rydalch, Ann	1983-1990	Spahn, Karl O.	1927-1930
Samuelson, Donald W.		Spaulding, J.A.	1909-1910
Sanborn, John C.	1939-1942	St. Clair, Clency	1911-1912
Sandberg, J. Cecil	1961-1970	St. Clair, John	1919-1920
Sandy, John	1995-2002	Stacey, Morris	1933-1934
Saxvik, Robert	1971-1976	Stacy, James N.	1899-1901

	<i>,</i>		
Staker, E. Lee	1985-1992	Trounson, Wes	1983-1984
Stanger, A.E.	1923-1924	Truitt, Warren	1907-1908
Starr, Clyde	1947-1954	Tucker, Tim	1989-1996
Steele, James E.	1905-1906,1915-1916	Turner, C.E.	1919-1920
Steen, John E.	1895-1896	Turner, Frederick H.	1897-1898
Steen, J. Wilson	1953-1954,1971-1982	Turner, John W.	1897-1898
Steenson, Nellie Cline	1945-1950,1955-1962	Turner, Theo	1901-1902
Stegner, Joe	1999-2012	Twiggs, Jerry T.	1985-2000
Stennett, Michelle	2010-2020	Twilegar, Ron J.	1977-1982
Stennett, W. Clinton	1995-2010	Tyler, J.W.	1919-1920
Stephens, Jos. C.	1901-1902	Underwood, John L.	1890-1894
Stevenson, Andrew B.	1903-1904	Urdohl, Alexander	1897-1898
Stevenson, Robert H.	1917-1918	Vaillancourt, L.J.	1923-1924
Stewart, George H.	1893-1894	Van Engelen, Dean	1977-1982
Stocks, John	1989-1989	Van Hoesen, D.W.	1921-1922
Stoicheff, James F.	1969-1974	Van Hoesen, E.G.	1925-1934
Storey, Ray F.	1955-1956	Van Irons, William	1907-1908
Stratton, Owen T.	1931-1936	Van Sicklin, Edward A.	1907-1908
Summers, H. Dean	1967-1976	VanWinkle, Roy	1931-1932
Sutcliffe, Ray L.	1921-1928	VanHoesen, D.W.	1923-1924
Sutphen, D.H.	1923-1924	Vance, George	1988-1992
Sverdsten, Terry	1981-1988	Verner, Reese E.	1979-1980
Swanstrum, W.P.	1929-1934	Vick, Steve	2010-2020
Sweeley, Marlin J.	1909-1910	Vincent, J.F.	1929-1930
Sweeney, Bruce L.	1983-1998	Von Harten, Rust	1909-1910
Sweet, Edward S.	1915-1916	Waldrip, Elmer	1907-1908
Sweet, Gerry	2003-2006	Walker, John W.	1905-1906
Sweet, Hiram	1913-1914	Walker, W.S.	1917-1920
Swenson, Leon H.	1969-1982	Wall, Harry	1945-1950
Swisher, Perry	1963-1966	Wallington, Hal L.	1961-1964
Tacke, E.H. "Jack"	1973-1976	Walters, L.R.	1907-1908
Talboy, W.E.	1941-1942	Ward-Engelking, Janie	2013-2020
Tallman, A.V.	1925-1926	Ward, Ray O.	1953-1954
Tanner, G.L.	1943-1944	Ward, Willis R.	1967-1968
Tapper, W.J.	1935-1940	Warren, George W.	1957-1960
Tate, David G.	1951-1952	Watkins, Dane	1971-1986
Taylor, Fred M.	1943-1950	Watt, William D.	1895-1896
Taylor, Herman H.	1945-1930	Watts, James G.	1893-1894,1899-1901
Thatcher, J. Kenneth	1951-1958	Watts, James G. Wayman, W.M.	1905-1906
Thayn, Steven P.	2012-2020	Webster, Bill	1965-1966,1969-1970
Thomas, L.R.	1915-1918,1921-1924	Webster, James W.	1903-1900,1909-1970
Thompson, John B.	1913-1918,1921-1924	Wedgewood, George W.	1929-1930
		Weiler, I.S.	1890-1893
Thompson, W.W.	1921-1922	Welker, Herman	
Thorne, J.L. "Jerry"	1985-2002	,	1949-1950
Thornton, W.C.	1949-1950	Wellard, Jerry	1983-1984
Thorpe, S.L.	1941-1944	Wells, J.M.	1890-1893
Thrailkill, Louis W.	1919-1920	Werk, Elliott	2003-2015
Tibbitts, Wayne E.	1963-1966	Wetherell, R. Claire	1983-1984, 1987-1996
Tippits, John H.	2011-2016	Wetherell, Robert M.	1951-1952,1955-1964
Tominaga, Lynn S.	1985-1991	"Bob"	
Toryanski, Mitch	2011-2012	Wheeler, Ralph "Moon"	
Transtrum, Ola	1923-1932	Wherry, J. Ben	1951-1954
Transtrum, Whitney J.		Whitaker, Will F.	1909-1910
Treiber, William	1927-1930	Whitcomb, Enoch W.	1911-1912,1915-1922

White, Alfred L.	1971-1974	Witty, Wm. H.	1919-1922
White, Gilbert J.	1929-1930	Wolfe, W.H.	1943-1944
White, Greene	1890-1894	Wood, Thomas E.	1923-1926
White, Raymond L.	1953-1956	Wood, Jr., Jack A.	1963-1966
White, W.W.	1943-1946	Woodward, Frank E.	1929-1930,1933-1936
Whitewell, William C.	1907-1908	Woodward, Jim	2019-2020
Whitlow, W.W.	1945-1946	Worthman, Harry S.	1901-1902
Whitman, E.D.	1921-1922	Wright, Earl S.	1945-1958
Whitten, R.E.	1921-1930,1935-1938	Wright, Frank S.	1899-1901
Whitwell, William C.	1901-1904	Wright, Lee A.	1937-1938
Whitworth, Herbert K.	1963-1968	Wunderlick, A.C.	1927-1928
Whitworth,Lin	1995-2001	Wurtz, C.J.	1923-1924
Wiley, H.K.	1929-1932	Yarbrough, Walter H.	1965-1986
Williams, D.I.	1949-1950	Yates, John E.	1911-1912
Williams, Frank M.	1943-1946	Yeaman, M.B	1919-1922,1925-1930
Williams, J. Marsden	1967-1984	Yensen, J.E.	1961-1966
Williams, Joseph E.	1939-1950	Yost, Harry L.	1933-1936
Williams, J. Stanley	2003-2006	Yost, James A.	1973-1976
Williams, W.R.	1911-1912	Yost, John F.	1903-1904
Williams, Walter W.	1933-1936,1941-1942	Young, Cy	1959-1962
Wilson, R.B.	1935-1938	Young, Grant L.	1959-1960
Wilson, Robert L.	1941-1942	Young, Jack	1943-1944
Wilson, W.J.	1943-1944	Young, James D.	1897-1898
Winder, Chuck	2008-2020	Young, James H.	1941-1948
Wing, Wm.	1890-1893	Young, R.H. "Bill"	1957-1968
Wisner, George	1939-1940	Zuck, O.G.	1915-1916

HOUSE OF REPRESENTATIVES

Abbott, Asa S.	1907-1908	Albrethsen, Martin	1915-1918
Abbott, James	1975-1976	Alexander, John A.	1991-1998
Abercrombie, K.L.	1923-1924	Alford, Albert H.	1897-1898
Abernathy, Chris	2019-2020	Allan, Sr., John F.	1897-1898
Adam, F.S.	1927-1928	Allan-Hodge, Elizabeth	¹ 1985-1990
Adams, Louis R.	1909-1910,1913-1914	"Liz"	1985-1990
Adams, Richard L.	1980-1992	Allard, William	1915-1916,1919-1920
Adams, W. Edward	1899-1902	Allen, Andrew A.	1901-1902
Adamson, William L.	1917-1920	Allen, Ernest	1955-1972
Addis, James S.	2019-2020	Allen, George B.	1919-1920
Adkison, J. Loyal	1905-1906	Allen, H.C.	1947-1950
Adkison, John R.	1909-1910	Allen, Howard E.	1923-1926
Agee, Harold	1965-1970	Allen, Kenneth	1939-1940
Agenbroad, James	1941-1942	Allen, Orien V.	1905-1906
Agidius, Lucinda L.	2013-2014	Alley, Wm.	1901-1902
"Cindy"	2013-2014	Allington, John F.	1893-1894
Ahrens, Pamela I.	1981-1995	Allison, William	1893-1894
Bengson	1901-1995	Allred, B. Harvey	1917-1918
Ainey, D.W.	1905-1906	Allred, Edgar M.	1911-1912
Aikele, Janet	2001-2002	Alltus, Jeff	1995-2000
Albrethsen, Adolph	1933-1938	Alvord, Adelbert A.	1909-1910

House of Representatives (continued)

mouse of hepre	bennaur eb (continues		
Amador, Paul	2016-2020	Bales, J.F.	1915-1916
Andersen, Allen	2003-2004	Ballantine, James W.	1893-1894
Andersen, James H.	1931-1932	Ballantyne, Sam'l	1907-1908
Andersen, Rudy A.	1967-1976	Ballentine, James M.	1890-1893
Anderson, Alfred	1921-1922	Bangs, Henry H.	1893-1894,1901-1902
Anderson, Alfred S.	1917-1926	Bangs, Henry M.	1909-1910
Anderson, Andrew S.	1901-1902	Barbee, J.H.	1923-1924
Anderson, Axel B.	1915-1918	Barber, Sidman I.	1931-1932
Anderson, Charles E.	1923-1924	Barbieri, Vito	2010-2020
Anderson, Christian	1907-1908,1923-1930	Barker, Norman	1917-1918
Anderson, Eric	2005-2014	Barlogi, James	1957-1958
Anderson, Ernest	1915-1918	Barlow, Rampton	1965-1966
Anderson, Eugene H.	1929-1930	Barlow, W. Rusty	1977-1982
	1943-1944,1947-1948	Barnes, Lee	1989-1992
Anderson, Jesse	1939-1940	Barraclough, Jack T.	1993-2006
Anderson, Joseph	1927-1932	Barrett, George G.	1949-1954
	1935-1936,1939-1942	Barrett, John S.	1893-1894
Anderson, Lyle	1947-1948	Barrett, Lenore Hardy	1993-2014
Anderson, Neil A.	2012-2020	Barron, Charles L.	1973-1974
Anderson, Ole A.	1903-1904,1907-1908	Barron, Lloyd F.	1939-1942,1945-1946
Anderson, Randall L.	1939-1946	Barry, Geo. W.	1907-1908,1917-1918
Anderson, Rufus J.	1905-1906,1909-1910	Barry, Harry W.	1933-1936
Anderson, Swan A.	1893-1894	Bastian, Stan	2005-2006
Anderst, Robert	2012-2020	Bateman, Linden B.	1977-1986,2010-2016
Andreason, Roy C.	1945-1948	Bates, Mark A.	1899-1901
Andrews, DeForest H.	1897-1898	Bates, Ross W.	1917-1918
Andrus, Cowles	1927-1930	Batt, Gayle L.	2011-2016
Andrus, Ken	2004-2016	Batt, Phil	1965-1966
Andrus, Kevin	2019-2020	Batt, Jr., John W.	1963-1964
Andrus, R. Howard	1949-1950,1963-1964	Bauer, Gary	2003-2004
Andrus, S. Reed	1935-1938,1941-1944	Bauer, Gus E.	1945-1946
Annest, James	1953-1956	Baumann, Dave	1995-1996
Antone, Steve	1969-1992	Baumgartner, John	1927-1928
Appel, W.H.	1925-1928	Baxter, J.L.	1925-1928
Arbuckle, Charles H.	1899-1901	Baxter, John L.	1895-1896
Armstrong, Henry	1890-1893	Bayer, Clifford R.	2002-2012
Armstrong, Randy	2016-2020	"Cliff"	1005 1000
Arnzen, Dennis F.	1969-1972	Bayer, Dieter W.	1985-1986
Arstein, Oscar	1967-1968	Beal, J. Burns	1955-1958
Arthur, Edw. B.	1911-1912	Beamer, D.L.	1923-1924
Ashley, Jr., William	1903-1906	Bean, Harry R.	1937-1940
Atkins, Frank L.	1937-1938	Bean, Woodrow	1959-1962
Atkins, Thomas J.	1925-1926	"Woody" Beardmore, Lucy	1000 1004
Aulbach, Adam	1905-1906		1923-1924
Averill, W.S.	1949-1950	Beary, William H.	1897-1898
Averitt, Philetus	1899-1901	Beasley, A.H.	1925-1926
Avery, Harry	1905-1906	Beaudette, Edward	1899-1901
Bagley, Fred	1965-1966	Beaudoin, Monica	1989-1993
Bailey, R.H.	1921-1922	Beck, Ward L.	1941-1942
Bailey, Robert G. Baillie, Daniel	1935-1940	Bedke, Scott C. Bedwell, J.B.	2000-2020
/	1917-1918	Beers, Charles A.	1923-1924
Baird, W.G.	1919-1920	Beitelspacher, Ronald J.	1943-1944
Baldridge, H.C.	1911-1912 1939-1940	Belcher, Norman	1979-1980 1905-1906
Baldridge, M. Claire Baldwin, L.W.		Belknap, H.P.	1905-1900
	1937-1938	Deiniap, H.F.	1939-1940

House of Representatives (continued)

)	
Bell, James K.	1911-1912	Bradford, Larry	2001-2008
Bell, Maxine T.	1988-2018	Bradley, Henry C.	1911-1914
Bell, Olney D.	1905-1906	Bradley, Lawson G.	1907-1908
Bell, Tom	1943-1952	Brainard, Robert L.	1923-1932
Bennett, John T.	1895-1896	Brandt, John W.	1923-1928
Bennett, T.E.	1917-1920	Branson, Dale R.	1972-1976
Bennion, Wilford	1905-1908	Brassey, Barton A.	1957-1960
Benson, Alvin B.	1959-1966	Brassey, Vernon K.	1961-1964
Benson, John D.	1893-1894	Brauer, Gus E.	1947-1948
Berain, Jesse S.	1993-1995	Braun, Carl P.	1975-1990
Berch, Steve	2019-2020	Brauner, William J.	1965-1966,1969-1970
Bergeson, Bonnie	1972	"Bill"	1903-1900,1909-1970
Bernard, Myrtle	1931-1932	Brennan, Don	1971-1972
Berry, Frank C.	1911-1912	Brennan, J. Tim	1957-1958
Beyeler, Merrill	2014-2016	Brennan, John R.	1901-1902
Bieter, J. Patrick	1997-1999	Brewer, Glen	1949-1952
Bieter, David	1999-2004	Briggs, J.B.	1890-1893
Bilbao, Carlos	2005-2012	Brimhall, Preston B.	1983-1988
Bishop, Russell	1973-1974	Brimm, Joseph A.	1897-1898
Bistline, Beverly B.	1975-1976	Brocke, Sr., George F.	1959-1972
Bistline, F.M.	1937-1942,1945-1946	Brocksome, Brent	1985-1990
Bixby, G.L.	1899-1901	Brooks, E.R.	1925-1926
Bivens, Dave	1993-1998	Brooks, John H.	1975-1984
Black, Max C.	1993-2012	Brooks, Seneber S.	1907-1908
Black, Pete	1983-1996	Broomhead, Howard H.	1909-1910,1929-1930
Black, Ronald L.	1987-1998	Brown, Charles G.	1929-1930
Black, Roy L.	1911-1912	Brown, Charles M.	1895-1896
Black, William A.	1897-1898,1903-1904	Brown, DeWitt E.	1903-1904
Blanksma, Megan	2016-2020	Brown, G.M.	1961-1968
Blaser, Ernest	1949-1950	Brown, H.E.	1941-1942
Blick, George L.	1951-1956	Brown, L. Ed	1985-1990
Block, Sharon	2001-2012	Brown, Lorenzo D.	1897-1898
Bock. Les	2007-2008	Brown, Wm. R.	1913-1914
Boe, Donna	1997-2010	Browning, Curtis	1919-1920
Boellwood, O.J.	1943-1944	Bruce, Walter S.	1923-1924
Bogard, William J.	1893-1894	Bruneel, Frank C.	1995-2002
Bohman, Ole	1915-1918	Brunt, A.W.	1941-1944
Bolz, Darrell	2001-2014	Brunzell, Sr., J.M.	1903-1904
Bonin, Anthony	1947-1948	Bryan, Daniel W.	1897-1898
Bonnell, A.L.	1919-1920	Buckner-Webb, Cherie	2010-2012
Boomer, H.R.	1921-1924	Budge, Hamer H.	1939-1942,1949-1950
Booth, C.E.	1913-1914	Budge, Keith	1947-1950
Bottolfsen, C.A.	1921-1924,1929-1932	Buehler, E.R.	1955-1956
Bourne, John T.	1919-1922	Buhler, Harold	1943-1946
Bower, Vernon V.	1911-1912	Bunting, Peggy	1973-1984
Bowers, Curtis	2007-2008	Burgoyne, Grant	2008-2014
Bowerman, Guy	1913-1914	Burke, William	1903-1904
Boyd, Tom	1977-1992	Burleigh, A.W.	1921-1922
Boyle, John P.	1923-1926	Burns, J. Keith	1943-1944
Boyle, Judy	2008-2020	Burns, Wm. H.	1933-1934
Boyle, Neil F.	1931-1936	Burrell, David	1911-1912
Brackett, Bert	2005-2008	,	1955-1958,1961-1962,
Brackett, Noy E.	1975-1986	Burt, Carl R.	1965-1966
Bradbury, Fred H.	1935-1938	Burt, Cyril O.	1985-1990
Bradford, B.P.	1911-1912	Burtenshaw, Claude J.	1953-1954
-			

House of Representatives (continued)

fiouse of hepro	continue		
Burtenshaw, Van	2014-2018	Christiansen, Jim	1993-1996
Bush, D.D.	1905-1906	Christensen, Moses	1941-1944
Bush, Eugene L.	1965-1968	Christenson, F.L.	1935-1936
Busmann, Charles L.	1939-1948	Church, H. Floyd	1913-1914
Butler, F.G.	1931-1932	Clagett, Thomas	1897-1898
Butler, Leo A.	1973-1974	Clagstone, Paul	1909-1910
Caldwell, Rufus A.	1890-1894	Claiborn, Sr., Jack D.	1961-1972
Call, C.J.	1923-1924	Clampbell, Clara L.	1899-1901
Callahan, Donald	1921-1922	Clark, A.J.	1923-1924
Callaway, Mary	1933-1936	Clark, Charles S.	1947-1948
Callen, Jerry	1985-1988	Clark, Chase A.	1913-1916
Callister, David	1997-2002	Clark, Columbus	1913-1914
Cameron, J.F.	1890-1893	Clark, James W.	1997-2010
Cammack, Wilbert	1965-1972	Clark, J.M.	1915-1916
Camp, Jas G.	1901-1902	Clark, Nathan H.	1907-1908
Campbell, John L.	1997-2004	Clark, S.K.	1915-1916
Campbell, O.H.	1921-1926	Clark, Sam	1987-1988
Campbell, Stewart	1913-1914	Clark, W.W.	1927-1928
Canfield, Homer	1919-1920	Clark, Wilford W.	1895-1896
Cannon, Joseph S.	2003-2006	Clawson, Calvin C.	1897-1898
Cannon, Oscar E.	1915-1918,1921-1922	Clay, Herbert H.	1893-1894
Capp, Luther M.	1897-1898	Clements, Maurice L.	1973-1976
Carey, Jack W.	1965-1966	Clemm, Lester V.	1974-1978
Carl, Fred	1939-1940	Clevenger, Walter	1893-1894
Carlson, Johnny	1959-1960,1963-1964	Clouchek, Emma	1931-1932
Carpenter, N.B.	1919-1922	Clow, Lance	2012-2020
Carr, Walter H.	1967-1972	Coats, George T.	1909-1910
Carratt, H.B.	1915-1916	Cobbley, George T.	1927-1930
Carter, William C.	1897-1898	Cobbs, Lyle R.	1965-1970
Cartmell, Palmer G.	1893-1894	Coiner, Charles W.	1945-1958
Case, Sherman	1913-1914	Coker, Tracy	1935-1938
Casey, H.M.	1890-1893	Coleman, Marion	1953-1954
Cassell, John U.	1907-1908	Collins, Charles S.	1917-1918
Cavanagh, Dan J.	1935-1938	Collins, Gary E.	2000-2020
Cavanah, Charles C.	1907-1908	Combs, A.T.	1933-1934
Ceaser, Charles G.	1911-1912	Commons, Elvin G.	1951-1952
Cellan, Merle	1978	"Sonny"	
Cenarrusa, Pete T.	1951-1967	Conant, Edward	1899-1901
Chadband, J.F. "Chad"		Condie, Angus	1969-1976
Chadderdon, Marge	2005-2012	Congdon, J.P.	1923-1924
Chalfant, Frank E.	1927-1928,1951-1952	Conlin, T.J.	1933-1934
Chamberlain, Barbara K.		Conner, Albert H.	1907-1908,1913-1916
Chandler, J.T.	1943-1944	Conover, J.B.	1919-1920
Chandler, Wm. M.	1913-1914,1931-1932	Cook, Charles F.	1953-1956
Chaney, Greg	2014-2020	Copple, E. Don	1969-1974
Chapman, A.B.	1925-1926	Cornforth, Leonard	1959-1960
Chase, Roger	1997-2002	Cosho, Maude L.	1931-1934,1937-1938
Chatburn, J. Vard	1957-1986	Cossitt, H.H.	1925-1926
Chavez. Liz	2007-2010	Coughlin, C.T.	1915-1916
Cheatham, Don	2014-2018	Coulter, Robert W.	1923-1934
Cheirrett, Clair	2000	Cowden, Ralph A.	1893-1896
Chew, Susan B.	2006-2020	Cowles, C.F.	1917-1920
Childers, Phil	1985-1992	Cox, A. Ira	1945-1946
Christensen, Alfred	1905-1906	Cox, Harrison Cozier, Robert V.	1941-1942
Christensen, Chad	2019-2020	Goziei, Robert V.	1895-1896

Crane, A.A.	1893-1896	Dewey, John C. Jr.,	1935-1938
Crane, Brent J.	2006-2020	Dickenson, A.S.	1913-1914
Crane, Ron	1983-1998	Dilatush, Chas.,	1899-1901,1903-1904
Cranston, J.C.	1947-1948	Dill, C.W. Jr	1939-1940
Crapo, Terry L.	1967-1972	Dils, N.S.	1915-1916
Crawford, Harold J.	1963-1964	Dinnison, Walter	1949-1954
Cronin, Brian	2009-2012	Dixon, Sage	2014-2020
Crookham, William	1969-1970	Doane, David	1951-1954
Crookham, Jr.,		Dobler, Norma	1973-1976
George L.	1955-1962	Donaldson, Chas. R.	1955-1956
Crow, Benj. S.	1911-1912	Donaldson, Samuel J.	1905-1906
Crow, Dolores J.	1983-2006	Donohue, Emmett	1939-1940
Crowley, C.E.	1929-1930	Doolittle, Robert L.	1949-1962
Crozier, Vivian	1985-1986	Dorr, Tom	1995-1996
Cruikshank, Fred	1915-1916	Douglas, Bonnie	2003-2004
Cuddy, Charles D.	1991-2004	Drake, Emma	1919-1920
Cummerford, Patrick	1909-1910	Dredge, Wilford J.	1959-1960
Cunningham, Arch	1907-1908	Drevlow, W.E.	1947-1948,1951-1954
e ,		Driscoll, Dean	
Curtis, George H.	1933-1938	-	1917-1918
Cushman, Thomas R. "Tom"	1983	Driskel, D.W.	1901-1902
	1007 1040	Dryden, John Q.	1890-1893
Cyr, Jr., Edward V.	1937-1940	Duffin, Mark	1985-1990
Daggett, George W.	1899-1901	Duncan, Freeman B.	1989-1992
Daly, Joseph D.	1895-1896	Duncan, Verne A.	1963-1964
Dance, D. Theron	1961-1964	Dunn, Lloyd	1971-1974
Danielson, George G.	1969-1982	Dunning, Dow	1909-1912
Danielson, Judi	1989-1994	Durahl, Harry	1947-1948
Darrow, T.H.	1923-1928	Durant, Thos. H.	1901-1902
Daughters, T.A.	1917-1918	Durfee, George A.	1927-1928
David, Earl	1931-1932	Durham, Beth	1957-1958
Davidson, Marion	1961-1982	Durst, Branden J.	2007-2010
Davis, Claude R.	1925-1928,1931-1932	Duval, Claud H.	1909-1910
Davis, E.G.	1911-1912	Dwyer, P.J.	1901-1902
Davis, Fred H.	1901-1902,1915-1916	Eames, John S.	1917-1918
Davis, J.H.	1921-1922	Eastman, Sam	1951-1952
Davis, Muffy	2019-2020	Eberle, Charles	2003-2004
Davis, Nora L.	1943-1956	Eberle, W.D. "Bill"	1955-1962
Davis, Owen T.	1937-1938	EchoHawk, Larry	1983-1986
Davis, P.M.	1933-1934	Eckles, William H.	1911-1912
Davis, R.L. "Dick"	1985-1992	Edelblute, Wm. H.	1913-1916
Davis, Thomas A.	1895-1896	Edgar, R.T.	1931-1932
Davis, Wm. A.	1901-1902	Edgington, Geo. W.	1911-1912
Day, Joe H.	1933-1938	Edmunson, Clete	2003-2008
Dayley, Thomas	2012-2019	Edwards, Gene	1981-1982
Deal, W.W. "Bill"	1991-2007	Edwards, John A.	1965-1966,1969-1972
·	1971-1984		
Dean, Carroll W.		Edwards, Lydia Justice	
Decelle, Paul A.	1991-1992	Edwards, Mary	1972
Deckard, Jerry	1983-1984,1987-1990	Edwards, Thomas H.	1909-1910
Demming, Jas. J.	1901-1902	Edwards, W.H.	1933-1934
DeMordaunt, Gayann	2016-2020	Egan, Horace F.	1899-1901
DeMordaunt, Reed	2010-2016	Egbert, J.H.	1921-1928
Denney, Lawerence	1991-1992,1997-2014	Egbert, Richard A.	1941-1948,1961-1962
Derr, A.R.	1921-1922	Ehardt, Barbara	2019-2020
Detweiler, William H.	1927-1928,1939-1942	Eichelberger, Albert V.	1903-1904
Dewey, Linda	1983-1985	Eimers, John P.	1911-1912

mouse of hepre	bennanveb (continue		
Eismann, Samuel	1967-1968	Fitzpatrick, John J.	1903-1904
Elam, Laurel E.	1929-1930	Fitzwater, Beth	1975-1976
Elder, John C.	1897-1898	Flandro, Millie	1991-1996
Elder, Thomas	1895-1896	Flannigan, Edward J.	1897-1898
Elgin, James H.	1971-1974	Fletcher, Francis	1895-1896
Elison, John A.	1923-1926	Fletcher, G.F.	1893-1894
Elkington, W.H.	1945-1946	Flint, Warren	1903-1904
Elliott, E.E.	1913-1914	Fogg, Bob H.	1963-1964
Ellis, Jake	2019-2020	Fogg, James E.	1907-1908
Ellis, Kris	2001-2002	Fogg, Russell	1953-1956,1969-1974
Ellsworth, Frank D.	1899-1901	Foley, P.J.	1919-1920
Ellsworth, Julie	1997-2006,2011-2012	Ford, Vic	1947-1948
Elrod, David J.	1915-1916	Foreman, D.I.	1931-1938
Emery, Dan D.	1951-1956,	Foresman, Charles A.	1909-1910
Linery, Dair D.	1975-1976,1979-1982	Forrey, Robert M. "Bob"	1983-1986
Emery, George E.	1890-1893	Foster, George	1905-1906
Erhart, Milt	1995-1996	France, Hugh	1905-1906
Ericson, Isaac	1899-1902	Frasure, Evan	1991-1992
Erpelding, Mathew W.	2012-2020	Frazier, Arthur	1933-1934
Eskridge, George E.	2001-2014	Fredricksen, Peter	1890-1893
Ethel, D.B.	1890-1893	Freehafer, Albert L.	1907-1908
Evans, David L.	1899-1901	French, Burton L.	1899-1902
Evans, E. Ralph	1913-1916	French, C.S.	1903-1904,1913-1914
Evans, Fred	1913-1914	Friend, Eugene	1913-1914
Evans, Isaac B.	1909-1910	Friend, Samuel	1911-1912
Evans, Sr., L.L.	1929-1930	Frome, William M.	1953-1960,1963-1966
Everett, Russell	1947-1948,1951-1952	Fry, Daniel P.	1935-1938
Eyre, John R.	1973-1974	Fry, Robert	1983-1988
Fails, Herman P.	1927-1928,1931-1932	Fuld, Joseph W.	1925-1928
Fairman, Percy	1925-1926	Fuld, Sidney C.	1905-1906
Fallon, Joseph P.	1907-1908	Fuller, Charles C.	1897-1898
Faris, John W.	1915-1916	Fullmer, E. Cameron	1981-1982
Faris, Robert Wesley	1953-1954	Fulton, Robert F.	1897-1898
Farmer, Mark M.	1959-1960	Funk, Peter F.	1937-1938
Farmin, Earl D.	1911-1914	Furniss, Rod	2019-2020
Farner, Virgil	1965-1966,1969-1972	Gaffney, Edward	1937-1940,1945-1946
Farraday, Charles B.	1909-1910	Gaffney, Ernest	1949-1952
Farrell, Garret H.	1903-1904	Gaffney, Frank	1893-1894
Featherstone, Albert H.	1909-1914,1919-1920	Gagner, Lee	1997-2004
Fenn, Frank A.	1890-1893,1897-1898	Galbreaith, W.S.	1921-1926
Fenn, Lloyd A.	1921-1930	Gallant, E.H.	1945-1946
Ferguson, H.V.A.	1913-1914	Galloway, James W.	1911-1912
Feuerstein, F.S.	1933-1934	Galloway, Thomas C.	1903-1904
Fiat, H.F.	1921-1922	Gamble, Daniel	1895-1896
Field, Debbie S.	1995-2006	Gannon, John	1991-1992,2012-2020
Field, Frances	1985-2006	Garbutt, James	1919-1920
Findlay, Frank	1983-1984	Gardner, C.M.	1919-1920
Findley, Alma	1915-1918	Gardner, Frank	1913-1914
Finke, George	1913-1914	Gardner, H. Grant	1945-1963
Finkel, Ben	1937-1946,1949-1950	Gardner, Jos. S.	1947-1950
Finney, William	1903-1904	Garn, Royal	1921-1924
Finstad, J.C.	1907-1908	Garner, Dale B.	1961-1966
Fisher, E.E.	1929-1930	Garrett, Kathie	2003-2006
Fisher, George H.	1899-1901	Garrett, Oscar W.	1939-1940
Fitz, Herbert G.	1973-1980	Garry, Joseph R.	1957-1960
		-	

mouse of hepre	Sentatives (continue)	u)	
Geddes, Robert C.	1977-2000	Greenawalt, Earl C.	1971-1974
George, John H.	1969-1970	Greenwood, C.O.	1919-1920
George, Mary	1923-1924	Greer, James R.	1903-1904
Gerner, Fred	1941-1946	Grice, Charles L.	1915-1918
Gestrin, Terry	2012-2020	Griffin, Frank	1933-1934
Gibbs, Marc	2008-2020	Griffith, Albert R.	1931-1932
Gibson, Wesley	1911-1912	Grimmett, John H.	1907-1908
Giddings, Priscilla	2016-2020	Grimmett, Orson H.	1955-1958
Gifford, M.P.	1921-1922	Gudmundsen, Irel	1919-1922
Gilbert, Rachel S.	1981-1984	Guernsey, Roger L.	1979-1980
Gilchrist, Robert	1913-1916	Gunnell, Earl	1949-1954
Giles, Charles	1917-1918	Gurnsey, Kathleen W.	
Gillis, W.D.	1923-1928	"Kitty"	1975-1996
Gines, Ralph J.	1973-1976,1995-1996	Gustafson, Fred	1925-1926
Giovanelli, Thomas		Guthrie, Jim	2010-2012
Joseph	1987-1988	Gwartney, J. Michael	1977-1982
Girton, Thomas W.	1893-1894	Gwartney, L.N.	1947-1952
Givens, Jeanne	1985-1988	Gwin, Fred F.	1921-1922
Givens, Raymond	1919-1920	Haagenson, D. Dean	1983-1990
Glahe, John D.	1899-1901	Haakenson, Robert M.	
Glavin, Barney	1945-1948	Hackney, Charles A.	1927-1930
Gleason, W.L.	1907-1908	Haddock, D.E.	1945-1946
Gleed, J. Guy	1939-1940	Haddock, Max T.	1967-1968
Glennon, John	1933-1934	Hadley, J. Steven	1997-2002
Glennon, Lawrence E.	1911-1912	Hadley, Julius C.	1897-1898
Goehry, Jacob L.	1917-1918	Hagan, Chris A.	1923-1924
Goesling, Bill	2019-2020	Hage, Theodore	1901-1902
Goldensmith, W.R.	1897-1898	Hagedorn, Marv	2007-2012
Golder, James Dean	1977-1984	Hale, Ernest A.	1971-1990
Gooch, J. Orlando	1949-1952	Hale, R.T.	1945-1946
Goodnight, Jacob L.	1890-1893,1905-1906	Haley, R. Graham	1933-1934
Goodwin, C.G.	1929-1931	Hall, Orvis W.	1899-1901
Goodwin, John	1021 1022	Hall, W. Scott	1919-1922,1925-1926
Howard	1931-1932	Hall, Wayne	1986-1992
Goodwin, Robt. J.	1921-1922	Halliwell, J. P.	1939-1940
Goodwin, Virgil C.	1933-1936	Hamer, Thomas R.	1897-1898
Gorby, Robert D.	1905-1906	Hamill, G.T.	1905-1906
Gossett, Charles C.	1933-1936	Hammond, F. Melvin	1969-1984
Gough, T. McParlin	1919-1920	Hammond, Todd	1999-2002
Gould, Celia	1987-2002	Hampton, Elvon	1945-1946,1949-1958
Gould, Gary	1978-1980	Hampton, Hyrum S.	1897-1898
Gowey, Allen	1949-1954,1957-1958	Hampton, Wayne	1947-1948
Graham, Guy	1931-1936	Hancey, Douglas A.	2013-2014
Gray, Chas. W.	1915-1916	Handy, J.A.	1935-1940
Gray, Clark	1931-1932	Handy, Leo J.	1957-1960
Gray, George R.	1897-1898	Hanks, Karey	2016-2018
Gray, Grove C.	1905-1906	Hanley, John	1890-1893
Grayot, Don C.	1951-1952	Hanlon, Redmond J.	1903-1904
Grayson, Carl M.	1921-1922	Hanlon, Thomas O.	1899-1901
Greaves, John C.	1893-1894	Hanmer, Edw. J.	1911-1912
Green, Andrew	1890-1893	Hansen, Charles W.	1931-1932
Jackson		Hansen, Jim	1989-1994
Green, Brooke	2019-2020	Hansen, Lawrence	1917-1918
Green, John	2019-2020	Hansen, M. Reed	1984-1992, 1995-2000
Green, Robert W.	1963-1964,1967-1968	Hansen, Orval	1957-1962,1965-1966

mouse of hepre	bennant eb (continued	d)	
Hansen, Randy	1999-2000	Hendricks, Milo A.	1911-1912
Hanson, E.N.	1927-1928	Hendricks, Orval E.	1931-1938,1943-1944
Hanson, H. Max	1949-1954	Hendrix, W.L. "Bill"	1955-1964
Harchelrode, Abe L.	1913-1916	Heney, Thomas	1901-1902
Harding, Ralph R.	1955-1956	Henry, Samuel E.	1895-1896
Harlow, Ronald V.	1975-1980	Herndon, Roy B.	1913-1914
Harn, Harry R.	1931-1932,1935-1936	Herndon, Steve	1985-1987
Harrington, Fred N.	1931-1938	Herrick, Coit E.	1935-1936
Harrington, J.A.	1921-1922	Hersley, George	1935-1938
Harris, Eli M.	1907-1910	Heseman, E.	1937-1938
Harris, Frank W.	1933-1934	Hess, Alma C.	1899-1901
Harris, Larry W.	1977-1986	Hiatt, Walter F.	1901-1902
Harris, Steven	2012-2020	Hibbard, A.E.	1929-1930
Harris, William McGee	1897-1898	Hicks, A.R.	1915-1916
Harrison, Frank	1919-1920	Hicks, Mellin S.	1895-1896
Harrison, L.S.	1919-1920	Higer, C.H.	1957-1962
Harrison, Ralph	1955-1958	Higgins, Elfreda	2009-2012
Harsh, J.A.	1927-1932	Higgins, Jim S.	1981-1982
Hart, John W.	1901-1902	Higgins, Kent A.	2001-2002
Hart, Mark	1963-1964,1969-1970	Hill, Boyd	1985-1990
Hart, Phil	2005-2012	Hill, George E.	1911-1912
Hartgen, Linda	2019-2020	Hill, Jay	1967-1968
Hartgen, Stephen	2008-2018	Hill, Theo.	1939-1940
Hartung, Mary	1987-1989	Hillier, George C.	1903-1904
Hartvigsen, Lester A.	1967-1974	Hintze, A.F.	1957-1958
Harwood, Pat K.	1965-1968	Hirschi, Frank W.	1961-1966
Harwood, R.J. "Dick"	2001-2012	Hitchcock, Beecher	1917-1920
Hasbrouck, Eltinge	1949-1950	Hixon, Brandon A.	2012-2018
Hatch, C.M.	1927-1928,1931-1932	Hixon, C.M.	1890-1893
Hatch, L.W.	1925-1932	Hoagland, Glenna L.	1985-1986
Hawkes, Ezra M.	1953-1954	Hodgin, J.L.	1929-1932
Hawkes, Raymond	1947-1948	Hoff, H.H.	1919-1920
Hawkins, Joseph	1890-1893	Hoffman, Jesse	1925-1932
Hawkins, Stan	1985-1990	Hofman, Elaine	1991-1996
Hawkley, Dan	1993-1994	Hogan, Nels	1923-1924
Hawley, Jack	1953-1954	Hohnhorst, John	1943-1950
Hawley, Jess B.	1947-1948	Holland, Joseph	1915-1916
Hawley, Jr., James H.	1931-1932	Hollifield, Gordon R.	1975-1984
Hay, Janet S.	1985-1990		1943-1944,1947-1948,
Hayes, James C.	1955-1956	Holm, Paul C.	1951-1954
Hayford, L.G.	1913-1914	Holmberg, Axel E.	1911-1912
Hays, John W.	1897-1898	Holt, Charles E.	1897-1898
Head, Kitchener E.	1965-1966	Holtzclaw, James	
Healy, Wm.	1913-1914	Holzheimer, Edward	2012-2020
Hechtner, Howard D.	1943-1950	Hooper, Andrew J.	1909-1910 1893-1894
Hedges, Ed	1969-1972		
Hedlund, Emery E.	1961-1982	Hooper, Christopher R.	
Heikkila, Norman S.	1953-1956	Hopkins, Marl C.	1969-1970
Heim, Charles	1893-1894	Horman, Wendy	2012-2020
Hellekson, Oscar	1911-1912	Hornbeck, Twila Horsch, Dwight W.	1995-2002
Henbest, Margaret	1997-2008		1979-1984
Henderlider, Robert	1953-1954	Horsley, Milton L.	1937-1944
Hendershot, E.C.	1933-1934	Horton, Anitalouise	1988
Henderson, Adelbert	1913-1914	Horvath, Jr., Louis J.	1977-1994
Henderson, Frank N.	2005-2014	Hosack, Robert E.	1975-1978
	2000 2011		

mouse of hepre	sentatives (continue)	u)	
Hove, Fred E.	1933-1936	Jensen, Lorenzo	1933-1936
Howe, Charles R.	1941-1944	Jensen, Parley P.	1941-1942
Howell, Emmett J.	1901-1902	Jensen, W.H. "Pete"	1967-1968
Howell, George W.	1959-1964	Jessup, Ed. L.	1931-1932
Hubbard, D.R.	1917-1918	Johness, Frank E.	1899-1901
Hubbard, Robert W.	1963-1966	Johnson, Adams G.	1911-1912
Hudelson, Archibald B.		Johnson, Albert M.	1983-1996
Hudelson, James A.	1933-1934,1937-1938	"Al"	
Hudelson, R.C.	1931-1932	Johnson, Alph W.	1961-1962
Huffaker, W.D.	1923-1924	Johnson, Charles A.	1919-1920,
Hughes, Harley L.	1895-1896	*	1923-1924,1927-1928
Hugo, C.J.	1919-1922	Johnson, Ellis	1965-1968
Hull, Clair B.	1963-1964	Johnson, Ervin W.	1895-1896,1905-1906
Hull, H.J.	1915-1916	Johnson, George F.	1981-1986
Hull, Harold B.	1921-1926	Johnson, James	1913-1914
Hulse, Joseph B.	1899-1901	Johnson, Kurt L.	1967-1984
Hunsinger, J.D.	1915-1916	Johnson, Michael T.	1993-1995
Hunt, J.C.	1915-1916	Johnson, Richard H.	1897-1898
Hunt, James F.	1895-1896,1901-1908	Johnson, S. Albert	1967-1976
Hunt, Ralph S.	1913-1914,1917-1920	Johnson, Sadie	1955-1956
Hunter, William	1901-1902,1915-1916	Johnston, Peter G.	1907-1918,1921-1922
Huntley, Robert C., Jr.	1965-1966	Joines, Hugh S.	1897-1898
Hussman, William B.	1917-1918,1935-1938	Jones, Benjamin J.	1907-1908
Hutchison, Thomas	1929-1930	Jones, Charles D.	1965-1966
Hutton, Angus P.	1911-1912	Jones, Donna	1987-1998
Hyde, Aden	1965-1972	Jones, Douglas R.	1985-2006
Hyde, John	1911-1912	Jones, Earl D.	1917-1918
Hyde, Wm. A.	1899-1901	Jones, Egbert W.	1890-1893,1899-1901
Hynes, W.J.	1933-1936	Jones, Frank A.	1931-1932
Infanger, Ray E.	1973-1992	Jones, George R.	1941-1946
Infelt, James S.	1975-1976	Jones, Harry F.	1941-1948
Ingard, D.L.	1915-1916	Jones, Hugh W.	1933-1936
Ingling, Wm. J.	1901-1902	Jones, J.E.	1925-1928
Ingram, Gary J. Irwin, Bertha V.	1973-1980	Jones, Jim Jones, Lewis D.	1997-1998 1907-1908
Irwin, Isaac	1921-1922	Jones, R.O.	1907-1908
Isaac, Arthur D.	1890-1893	Jones, Seth D.	
Isaacson, J.M.	1981-1982	Jones, Thomas R.	1919-1920 1907-1908
Jackson, Larry	1951-1954 1971-1978	Jones, Thos. J.	1907-1908
Jacobs, Judd D.	1971-1978	Jones, W.H.	1911-1912
Jaquet, Wendy	1911-1912	Jones, William R.	1909-1910
Jarnagin, M.L.	1993-2012	Jones, william re.	1977-1982,
Jarvis, Rich	2009-2010	Jones Jr., Myron	1985-1986,1989-1992
Jayme, J.M.	1911-1912	Jordan, L.B.	1903-1900,1909-1992
Jenifer, Joel	1911-1912	Jordan, Paulette	2014-2018
Jenkins, E.G.	1969-1972	Jorgensen, Geo. M.	1927-1930
Jenkins, Francis	1903-1904	Jorgensen, Kay L.	1959-1960
Jenkins, Griff L.	1903-1904	Joslyn, Alvin W.	1961-1970
Jenkins, Janet	1991-1996	Judd, Claud	1973-1974,1983-1992
Jenny, Jacob		Judd, June	1991-2000
Ferdinand	1927-1928,1931-1934	Kaline, Axel	1909-1910
Jensen, Christian	1911-1912	Kasberg, Alex	1927-1930
Jensen, Denmark	1901-1906	Kaschmitter, Joseph	1949-1954
Jensen, Grover	1949-1954	Katerndahl, R.W.	1923-1930
Jensen, Junius C.	1933-1934	Kauffman, Clark	2012-2020
	1,00 1,01	, o	2012 2020

mouse of hepre	benicutives (continue	a)	
Kauffman, Joseph	1943-1944	Kloc, Hy	2012-2018
Kaufman, Jr., Sam	1957-1960	Klonick, Ed	1943-1944
Kearnes, Elaine	1972-1982	Knigge, Lawrence	1977-1985
Keat, James A.	1897-1898	Knipe, George D.	1927-1930
Keating, James W.	1927-1932	Knox, Walter	1923-1924
Keetch, Elijah C.	1903-1904	Koch, H. Ferd	1963-1974
Keeton, Paul C.	1981-1986,1993-1994	Koch, Jr., Karl E	1984
Keeton, Wm. D.	1923-1924	Koch, Sr., Karl E	1965-1972,1975-1976
Keim, Wallace B.	1943-1948	Koelsch, Charles F.	1913-1916
Keith, John E.	1907-1908	Koenig, Harold	1941-1942
Keithly, Clyde R.	1967-1972	Koontz, Robert J.	1967-1968
Kelley, John	1901-1902	Kraus, Virgil L.	1971-1981
Kellogg, Hilde	1983-1990,1993-2004	Kren, Steve	2007-2010
Kelly, Dan	1977-1984	Kribs, Edwin P.	1915-1918
Kemp, Jana M.	2005-2006	Krumsick, Harry	1947-1948
Kempfer, W.H.	1949-1950	Kugler, John B.	1955-1956
Kempton, Jim D.	1991-2001	Kulczyk, Henry	2003-2004
Kendell, Max E.	1969-1972,1977-1978	Kunz, Kent S.	1997-2002
Kendell, Wayne	1997-2002	LaForest, T.J.	1915-1918
Kennevick, Jack C.	1971-1988	LaTurner, E.E.	1951-1958
Kent, A.J.	1917-1920	LaValle, Victor	1919-1920
Kent, Pernecy D.	1959-1960	Labrador, Raul	2007-2010
Kerby, F.M.	1903-1904	Lacy, Ralph E.	1981-1983
Kerby, Ryan	2014-2020	Lacey, Roy	2010-2012
Kerl, T.P.	1909-1910	Lafferty, A.B.	1947-1948
Kersey, Sr., William A.	1959-1960	Laird, Roy M.	1955-1964
Kershaw, Thomas D.	1984	Lake, Dennis M.	1997-2012
Kiger, M.A.	1915-1920,1923-1926	Lake, Lynn	1955-1956
Kilborn, Marvin	1901-1902	Lamson, G.W.	1931-1932
Killen, Bill	2007-2012	Lance, Alan G.	1991-1994
Killpack, Jr., John D.	1903-1904,1907-1908	Lane, B.G.	1933-1934
Kimpton, Clarence W.	1953-1956	Langford, Eulalie	2001 2004
King, Clarence	1931-1938	Teichert	2001-2004
King, James	1915-1916	Langhorst, David	2003-2004
King, Martin	1890-1893	Lansberry, W.A.	1939-1940
King, Phylis K.	2006-2018	Lanting, William J.	1959-1974
King, Robbi	1993-1996	Larsen, Allan F.	1967-1978,1993-1996
King, William	1893-1894	Larsen, C.W.	1931-1932
King, William J.	1915-1916	Larson, J. Berkley	1951-1952
Kingsford, Willard	1923-1924	Larson, John	1929-1932
Kingsley, Chas. S.	1899-1901	Larson, Mark A.	1983-1984
Kingsley, Mike	2016-2020	Lasuen, Leanna	1987-1992
Kinney, Wm. A.	1937-1938	Lattimer, Willard	1969-1970
Kirby, Daniel	1919-1920,1923-1924	Lau, Daniel J.	1913-1916,1921-1922
Kirby, Frank M.	1911-1912	Lau, Heber J.	1947-1948
Kirkland, Buford	1949-1950	Lauridsen, Melvin	1949-1950
Kirkpatrick, Orin E.	1905-1906	Lawson, H.A.	1913-1914
Kirtley, Jr., James L.	1907-1908	Lawson, Paul P.	1893-1894
Kiska, Megan	2019-2020	Lazechko, Molly	1991-1992
Kisling, Floyd O.	1955-1962	Leaf, Charles W.	1911-1912
Kistler, Ira W.	1959-1960	Leavitt, Charles C.	1931-1938
Kjellander, Paul	1995-1999	Lechelt, Ronald	1977-1978
Klein, Edith Miller	1965-1968	Lee, Eldred	1957-1958,1961-1962
Klepfer, S.J.	1933-1936	Leese, James A.	1977
Klingler, Karl C.	1959-1968	LeFavour, Nicole	2005-2008
-			

mouse of nepre	bennant eb (continued	1)	
Lehrbas, L.A.	1917-1918	Mahana, David F.	1893-1894
Leighton, R.E.	1939-1940	Mahoney, Con	1986-1994
Lenaghen, Robert	1959-1960	Malek, Luke	2012-2018
Leonardson, Elmer C.	1965-1966	Mandell, Frank C.	1901-1902
Leonardson, Ken K.	1943-1944	Manifold, J.B.	1927-1928
Lewis, B.E. "Bud"	1973-1982	Manley, Art	1965-1966
Lewis, Charles H.	1917-1918	Manning, Darrell V.	1961-1968
Lewis, Harry	1913-1914	Manwaring, Dustin	2016-2018
Lewis, Hyrum S.	1935-1940,1943-1946	Marineau, W.T.	1927-1930
Lewis, George J.	1893-1894	Markel, J.M.	1923-1924
Lickley, Laurie	2019-2020	Marley, Bert W.	1979-1980
Limbaugh, Thomas F.	1998-1999	Marley, Bert C.	1998-2001
Lincoln, Ray	1965-1974	Marlow, Gilbert	1933-1934
Lind, O.J.	1935-1936	Marriott, Jim	2007-2012
Lindburg, Leland	1965-1966	Marshall, Gary	2019-2020
Linder, J.I.	1915-1916	Martens, Waldo	1985-1988
Lindley, Roy	1941-1942	Martin, J.C.	1890-1893
Lindsay, D.K.	1931-1936	Martin, James G.	1961-1964,1969-1970
Line, Geo. A.	1923-1924	Martinez, Elmer T	2003-2006
Linford, Golden C.	1985-2000	Mason, Rob	2019-2020
Little, David	1973-1974	Mason, Wm. H.	1913-1914
Little, Walter E.	1965-1986	Mathewson, Chester G.	1903-1904
Litton, Ralph	1961-1962,1967-1972	Mathews, Russ	2005-2010
Lloyd, Mary Ellen	1987-1990	Maxwell, Don	1933-1934
Lloyd, T.J.	1923-1924	May, Andrew	1917-1918,1921-1922,
Loertscher, Thomas F.	1986-2002,2004-2018	May, Andrew	1939-1940,1943-1946
Logue, Fredrick S.	1905-1906	Mayes, Gil	1939-1940
Longeteig, I.J.	1929-1930	Maynard Don I	1941-1942,1963-1972,
Looney, Larry	1969-1972	Maynard, Don L.	1975-1978
Loosli, Dimond	1931-1932	McAffee, John	1933-1934
Loosli, S. Lynn	1991-1996	McAllister, Michael E.	1973-1974
Lott, Darrell	1953-1954	McArthur, P.D.	1945-1946
Loveland, Don C.	1983-1992	McBee, Edwin	1899-1901
Loveless, Wayne	1971-1974	McBirney, J.H.	1923-1932
Lovesy, W.H.	1907-1908	McBirney, William S.	1909-1910
Lowe, Mathias W.	1945-1950	McBratney, William	1905-1906,1909-1910
Lowell, J.H.	1903-1904	McBride, Howard R.	1903-1904
Lowry, L. Cotty	1947-1948	McBride, Robert W.	1903-1904
Lucas, A.B.	1917-1918	McCabe, A.R.	1941-1946
Lucas, James R. "Doc"	1981-1992	McCabe, Thos.	1911-1912
Luker, Lynn M.	2006-2018	McCann, Dorothy H.	1973-1977,1983-1990
Lundberg, Joe J.	1945-1946	McCarter, Claude C.	1929-1932
Lusk, James R.	1935-1938	McCarter, Hugh F.	1893-1894
Luttropp, Fred	1933-1934,1941-1942	McCarthy, John J.	1893-1898
Lynes, Charles S.	1899-1901	McClurg, C.W.	1923-1926
Lyons, James	1890-1893	McCollum, Joe	1974
Lytle, William F.	1979-1982	McCombs, George	1923-1928,1931-1932
Machen, Harry E.	1949-1950	McCracken, Robert M.	1907-1910
Mackintosh, Daniel T.	1909-1910	McCrostie, John	2014-2020
Madden, Roscoe S.	1899-1901	McCutcheon, O.E.	1909-1910
Mader, Dan	1993-2002	McDermott, Patricia L.	1969-1990
Magee, Lewis J.	1915-1916	McDermott, T.H.	1913-1914
Magill, Len	1905-1906	McDevitt, Charles F.	1963-1966
Magleby, Jacob	1925-1928	McDevitt, Herman J.	1951-1952,1959-1966
Magleby, Stering	1947-1948	McDonald, Allen C.	1931-1932

ine use of hepropres			
	1909-1910,1919-1922	Miller, David T.	1893-1894
McDonald, Charles F.	1925-1930	Miller, Edith I.	1949-1950
McDonald, Patrick	2012-2018	Miller, Helen J.	1937-1938,1943-1960
McDougal, Ralph	1945-1946	Miller, Janet J.	2003-2006
McEvoy, Mike	1991-1992	Miller, John W.	1901-1902
McFadden, Lettie J.	1909-1910	Miller, Maynard	1993-1998
McGeachin, Janice	2003-2012	Miller, Neil J.	1967-1970
McGillivray, Ally	1909-1910	Miller, Steven	2012-2018
McGinley, J.H.	1927-1928	Miller, W.J. "Bill"	1949-1950
McGowan, Fred C.	1915-1918	Miller, William A.	1899-1901
McGowan, Geo. L.	1917-1920	Milliken, W.T.	1925-1926
McHan, Ellis V.	1971-1976	Millo, W.L.	1951-1952
McIntosh, J.W.	1917-1918	Mills, F.J.	1893-1894
McKague, Shirley	1997-2007	Mills, George E.	1890-1893
McKeeth, Sylvia	1993-1996	Mills, J.C. Jr.	1925-1926
McKinlay, Alexander D.	1905-1906,1909-1910	Mills, Robert H.	1945-1956
McKinlay, Glenn P.	1901-1902	Mills, Ward A.	1963-1966
McKinney, Helen	1965-1972	Mills, William Larry	1941-1942,1947-1952,
McLaughlin,	1979-1982	Willis, Willialli Lally	1963-1966
Marguerite P.	1979-1982	Minden, Chester C.	1943-1948
McLeod, A.A. "Art"	1955-1956	Miner, Doyle C.	1973-1980
McLeod, Donald	1957-1958	Misenhimer, P.W.	1931-1932
McLeod, Geo. A.	1907-1908	Mitchell, John	1897-1898
McMahon, A.I.	1919-1920	Mitchell, Mike P.	1969-1970, 2003-2006
McMillan, John	1895-1896,1925-1926	Mitchell, Perry W.	1903-1904
McMillan, Shannon	2010-2016	Moffatt, Willis C.	1943-1946
McMullen, J.C.	1917-1918	Molyneaux, John A.	1957-1958,1961-1972
McMurray, John	1915-1918	Monks, Jason A.	2012-2020
McMurrin, James L.	1897-1898	Monlux, Charles W.	1941-1946
McNeal, James R.	1903-1904	Monroe, James W.	1051 1066
McNeil, A.W.	1937-1938,1941-1942	"Jim"	1951-1966
Meade, Owen	1931-1936	Monroe, Richard J.	1895-1896
Meeker, J.R.	1933-1948	Monson, Ezra P.	1917-1920
Mehlhoff, J.P.	1925-1928	Monson, Hiram	1915-1918
Meikle, Sr., Steve M.	1955-1958	Montgomery, Bev	1999-2002
Meline, Carolyn	2013-2014	Montgomery, E.C.	1921-1922,1929-1930
Mendenhall, Vernon H.	1949-1952	Montgomery, Gary L.	1981-1992
Mendenhall, Wm. H.	1913-1914,1927-1930		1899-1901,1917-1920,
Mendive, Ron	2012-2020	Moody, Charles Stuart	1925-1926
Merrill, E.S.	1890-1892	Moon, Dorothy	2016-2020
Merrill, F.M.	1890-1893	Moore, Andrew W.	1901-1902
Merrill, Jay M.	1949-1956	Moore, Avery C.	1903-1904
Merrill, John	1893-1894	Moore, Carl C.	1959-1962
Merrill, R. Dee	1967-1970	Moore, Charles C.	1903-1906
Merrill, Rodney	1913-1914	Moore, Don C.D.	1941-1946
Merrill, W. Israel	1971-1976	Moore, L.L.	1921-1922
Metcalf, Frank	1927-1928	Morebeck, George C.	1909-1910
Metcalf, Wm. D.	1901-1902	Morgan, A.H.	1919-1920
Meyer, Henry	1915-1916	Morgan, George L.	1905-1906
Meyer, Wayne	1995-2004	Morgan, Vern E.	1941-1944
Mickels, Arnold	1913-1914	Morgan, William M.	1897-1898,1911-1912
Miles, Charles C.	1907-1910,1915-1918	Morris, R.W.	1937-1938
Millar, Arvil	1955-1958,1961-1966	Morris, Victor T.	1939-1944
Miller, C. Wendell	1973-1980	Morrison, Thomas L.	
Miller, Carl J.	1919-1922	"Tom"	1989-1990
-			

fibuse of hepre	Sentences (continue	u)	
Morse, Ed	2013-2014	O'Dwyer, George	1919-1922
Mortensen, H. Grant	1991-1992	O'Leary, Henry C.	1941-1942,1947-1950
Mortensen, Max C.	1993-2002	O'Meara, J.J.	1931-1932
Mortimer, Dean M.	2007-2008	Oakes, Ralph W.	1911-1914
Moss, J. Henry	1933-1934,1937-1938	Olberding, Darwin	1990
Moss, Thomas	2001	Olmstead, Ralph E.	1973-1982
Mounce, Eben	1901-1902	Olsen, O.A.M.	1929-1930
Moyle, Mike	1998-2020	Olsen, Wallace	1941-1942
Mulkey, Wm. L.	1899-1901	Onweiler, William C.	1969-1976
Mullaley, James J.	1905-1908	Oppenheim, Benj. W.	1927-1930
Mulliner, Joseph S.	1897-1898	Orme, Rich E.	1980-1984
Munger, Morgan	1975-1982	Osborn, Ralph W.	1899-1901
Munk, Lewis	1951-1952	Osborne, F. Edward	1989-1990
Munro, D.R.	1890-1893	Osmond, Alfred	1899-1901
Munsey, C.M.	1939-1942	Otter, C.L. "Butch"	1973-1976
Munson, Charles J.	1899-1902	Oversmith, August H.	
Murdock, Leo D.	1939-1940,1943-1950	Owen, William F.	1903-1904
Murphy, Arthur P.	1937-1938,1941-1944,	Oxley, Edmond R.	1901-1902
	1951-1952	Packer, Kelley	2012-2018
Murphy, Ira G.	1939-1940	Page, Alfred	1903-1904
Murphy, William J.	1959-1972	Paine, John D.	1939-1940
Murray, Joseph H.	1899-1901	Paisley, Oscar C.	1925-1928
Naccarato, Mike	2003-2004	Palmer, Jenkin L.	1957-1972
Nafziger, Pattie	1991-1994	Palmer Joe	2008-2020
Nate, Ronald	2014-2018	Palmer, W. Dean	1953-1962
Neibaur, Mack Wm.	1977-1990	Paris, Ralph	1953-1958
Neider, C.W.	1965-1966,1973-1976	Parish, Fred T.	1927-1932
Neill, Robert	1895-1896	Parker, Ernest L.	1911-1912,1923-1924
Nelsen, Fred	1965-1968	Parks, John S.	1913-1914
Nelson, Adrian	1899-1901	Parks, Raymond G.	1979-1992
Nelson, Bert G.	1911-1912	Parrish, Jay M.	1921-1922
Nelson, Enoch	1943-1944	Parsley, Merle D.	1965-1966
Nelson, Fred	1933-1938	Parsons, Charles A.	1909-1910
Nelson, James S.	1903-1906	Pasley-Stuart, Anne	2003-2010
Nesset, Jeff	2011-2012	Patch, L.V.	1909-1910
Newcomb, Bruce	1987-2006	Patrick, Jim	2006-2012
Newcomb, Russell W.	1987-1988	Patterson, Geo.	1919-1920
Newman, Allen D.	1937-1942	Patterson, Homer G.	1899-1901
Newport, James B.	1917-1918	Patterson, Horace J.	1965-1968
Nichalson, James A.	1899-1901	Patterson, Mark	2013-2014
Nichols, DeWitt L.	1915-1916	Paulson, C.O.	1951-1954
Nichols, Tammy	2019-2020	Paxman, Gary L.	1979-1983
Nielsen, Cantril	1951-1952	Payton, W.O.	1951-1952
"Flash"		Pearce, Monty J.	1999-2002
Nielsen, Pete	2002-2016	Pearson, Art C.	1927-1928
Nielsen, Thos. C.	1911-1912	Pearson, Harry P.	1939-1940
Nielson, James	1913-1914	Peck, Arthur B.	1937-1942
Nielson, L.J.	1919-1920	Peck, W.H.	1921-1924
Nihart, Fred	1911-1914	Peckham, Cecil R.	1917-1920
Noble, Hattie F.	1899-1901	Peede, Frank	1903-1904
Nonini, Bob	2005-2012	Pence, Arthur	1901-1902
Northrup, William N.	1915-1916	Pence, Donna	2004-2016
Norton, Charles	1913-1914	Pence, Peter	1901-1902
Nye, Mark	2014-2016	Penfold, B.	1939-1940
O'Connell, John L.	1937-1938	Penford, V.	1937-1938


mouse of nepre	benneuer es (continuer		
Pennington, J.H.	1927-1928	Ray, D.C.	1933-1936
Perkins, William Y.	1897-1898	Raybould, Britt	2019-2020
Permann, Ernest L.	1961-1968	Raybould, Dell	2000-2018
Perry, Christy	2010-2018	Raymond, Jerald	2019-2020
Peters, Ralph B.	1987-1992	Raymond, W.L.	1923-1924
Petersen, Clyde C.	1961-1962	Reardon, John F.	1969-1980
Peterson, Ephraim	1899-1901	Redman, Eric	2014-2018
Pettibone, N.B.	1945-1946	Redman, James	1907-1908
Pettygrove, E.N.	1927-1932	Redwine, Hyram G.	1899-1901
Philbrick, W.H.	1909-1910	Reed, Wm. T.	1931-1932
Phillips, M.E.	1929-1930	Reich, Fred	1961-1962
Pieper, Don	1955-1966	Reid, Harold W.	1959-1962,1965-1992
Pietsch, Carol	1995-1996	Reid, James	1903-1904
Pincock, George A.	1911-1912	Reinke, H.C.	1939-1942
Pino, John Hardy	1967-1970	Remsberg, Jr., John	1941
Pischner, Don	1995-2002	Reynolds, Boyd L.	1921-1924
Plye, William	1949-1950	Reynolds, Dorothy L.	1975-1980,1983-2000
Pomeroy, Horace B.	1989-2002	Reynolds, Samuel M.C.	
"Hod"	1707-2002	Rhodes, James L.	1955-1956
Pond, L. Sumner	1921-1922	Riblett, Frank	1903-1904,1909-1910
Pond, M.A.	1925-1926	Rice, Edward W. "Ed"	1971-1976
Porter, Arthur	1943-1946	Rice, John C.	1897-1898
Porter, C.D.	1890-1893	Rich, A.M. "Kay"	1959-1960
Porter, L.J.	1905-1906	Rich, Edward C.	1909-1910
Posnick, John Vernon	1963-1966	Rich, R.C.	1929-1930
Potter, Grant	1953-1954	Richards, A.A.	1905-1906
Potvin, Gregg	1957-1960	Richards, James H.	1905-1906
Powell, B.H.	1935-1936	Richards, Jesse H.	1917-1918
Powell, Henry F.	1901-1902	Richards, Wilford W.	1905-1906
Powell, S.C.	1933-1934	Richards, Wm.	1901-1902
Powers, Charles	1961-1964	Richardson, Melvin M.	1989-1992
Powers, H.E.	1935-1938	"Mel"	1707-1772
Powers, Harvey B.	1905-1906	Richman, Diana	1995-1998
Preston, Elford Chilcote	1923-1926, 1941-1942	Siddoway	1//5-1//0
Preston, Joe	1965-1968	Ricks, Doug	2019-2020
Preston, Thomas	1903-1904,1921-1924	Ricks, Nathan	1909-1910
Price, Lyttleton	1890-1893	Ricks, Peter J.	1951-1952
Price, Richard	1903-1904	Ridinger, Tim	1995-2004
Pugh, H.A.	1919-1920	Rieman, Elmer W.	1931-1932
Pugmire, Edward M.	1897-1898	Ries, K. Jim	1977-1979
Pyeatt, Thomas	1890-1893	Rigby, William F.	1897-1898
Pyke, Francis A.	1901-1904	Ring, Robert "Bob"	2003-2007
Pyle, Wm.	1951-1956	Ringo, Shirley G.	1999-2000,2003-2014
Quinlan, John T.	1917-1918	Ritchie, S.W.	1939-1944
Quinn, John J.	1965-1966	Robbins, Gary	1985-1990
Rambeau, Edward C.	1955-1956	Robbins, Lewis	1919-1920
Rambeau, Ione E.	1957-1960	Robbins, Ray	1953-1956
Ramey, Louis F.	1933-1938	Roberts, Ken A.	2001-2012
Rammell, Max H.	1963-1964	Roberts, William	1965-1976
Ramsey, F.C.	1890-1893	Robertson, Alexander	1893-1894
Randall, Fred S.	1915-1916	S.	1075-1094
Randleman, C.W.	1941-1942	Robertson, J.D.	1933-1934
Randolph, John S.	1895-1898	Robertson, James	1919-1920
Rasmussen, John A.	1937-1942	Robison, Kenneth L.	1987-2004
Ravenscroft, Vernon F.	1963-1974	Roche, O.G.	1951-1952

<u>1</u>	(
Rockwood, A.J.	1913-1914	Sharp, J.M.	1935-1936
Rogers, James J.	1897-1898	Sharp, Michael T.	1981-1983
Rogers, Max D.	1963-1966	Shattuck, Warren	1913-1916
Romrell, Paul	2012-2016	Shaw, D.D.	1907-1910
Rosenkranz, Joe	1949-1950	Shearer, Wm. S.	1917-1920
Rosevear, Joseph	1913-1914	Sheean, Charles	1909-1910
Ross, Hugh P.	1917-1918	Shepard, Allan G.	1959-1962
Rossi, Herman J.	1907-1908	Shepherd, F.T.	1937-1938
Rowton, Joshua G.	1895-1896	Shepherd, Mary Lou	1999-2010
Rubel, Ilana	2014-2020	Shepherd, Paul E.	2004-2020
Rudd, George F.	1929-1934	Shinnick, J.D.	1939-1944
Rudolph, Dan	2014-2016	Shirley, Mack G.	2003-2012
Ruchti, James D.	2007-2010	Shively, Jerry	2007-2008
Rusche, John	2004-2016	Shurtliff, M. Karl	1963-1964
Ryan, Frank	1913-1914	Shutt, John	1905-1906
Ryan, Wm. J.	1949-1950	Siddoway, J.C.	1935-1936
Rydalch, Ann	2003-2006	Siddoway, James	1915-1916
Sage, A.A.	1905-1906	Simpson, Erik	2009-2012
Sali, William T. "Bill"	1991-2006	Simpson, Michael K.	1985-1998
Sallaz, Daryl S.	1977-1978	Sims, H.M.	1917-1918
Sanborn, H.M.	1909-1912	Sims, Kathleen	2010-2016
Sanborn, John C.	1921-1930	Sinclair, M.J.	1913-1914
Sanders, John J.	1895-1896	Sisson, Nathan G.	1897-1898
Sanderson, L. Devon	1963-1964	Skattaboe, K.O.	1890-1893
Sanderson, T.A.	1927-1928	Skippen, Kathy	2003-2006
Sargent, Wm.	1913-1914	Slater, Ron	1985-1988
Satterfield, A.Y.	1933-1936	Slavin, Ted	1955-1958
Sauer, Wm.	1927-1930	Small, L.E.	1929-1930
Sayler, George C	2003-2010	Smith, B.H.	1890-1893
Scanlin, Steven F.	1977-1980	Smith, Elaine	2000-2020
Scates, Robert M. "Bob"	1981-1988	Smith, Frank E.	1925-1926
Schaefer, Robert E.	1985-2012	Smith, Fred J.	1967-1968
Schmitt, Julius	1945-1948	Smith, John L.	1895-1896
Schroeder, August	1919-1920	Smith, Leander W.	1903-1904
Schroeder, Bert	1945-1948	Smith, Leon E	1999-2012
Schultz, David	1945-1946	Smith, Lester P.	1905-1906
Schutt, John	1909-1910	Smith, Lindol	1899-1901
Schwendiman, Sam	1941-1944	Smith, Louis	1901-1902
Schwiebert, Erwin H.	1943-1950	Smith, M.W.	1911-1912
Scofield, A.L.	1890-1893	Smith, Samuel N.	1905-1906
Scoresby, Clifford N.	1967-1976	Smith, Sherman H.	1917-1918
Scott, Donna	1983-1986	Smith, Troy D.	1931-1938
Scott, Heather	2014-2020	Smith, Victor	1933-1934
Scott, J.T.	1901-1902	Smith, Virginia D.	1976-1983
Scott, Ted	1959-1960	Smith, W.T.	1970-1983
Scrivner, W.D.	1931-1932	Smith, Walter H.	1890-1891
Sears, C.L.	1941-1942	Smith, William A.	1933-1934,1937-1938
Seat, William J.	1897-1898	Smith, William C.	1945-1946,1949-1952
Seawell, J.L.	1907-1908	Smith, Wyckliffe R.	1945-1940,1949-1952
Self, Kenneth	1957-1958	Smock, Emerson	1985-1990
Selix, C.M. Sellman, Sher	1925-1926	Smylie, Steve Smyser, C.A. "Skip"	1999-2006
	1999-2002		1981-1982
Sessions, John O.	1967-1992	Sneddon, T.N.	1943-1944
Severson, Hyrum	1919-1922	Snodgrass, Mark A.	2003-2008
Sewell, W.J.	1949-1960	Snook, Jr., John W.	1909-1910,1921-1922

	1001 1000 1005 1006		
Snow, Arthur	1931-1932,1935-1936,	Storey, Charles D.	1909-1914,1917-1922
	1939-1946	Storey, Jas. J.	1893-1894
Snow, Edwin A.	1947-1950	Storey, Ray F.	1951-1954
Snow, George M.	1901-1902	Strasser, Mike	1981-1987
Snow, Harold	1953-1974	Streitz, E.E.	1917-1918
Snow, Wm.	1919-1920	Strode, Amos M.	1911-1912
Snyder, Theodore	1967-1968	Stroschein, Roy	1965-1966
Snyder, Thomas M.	1973-1978	Struthers, Charles E.	1917-1918
Sonner, Milo G.	1923-1924	Stubbs, Mark	1991-1998
Sorensen, Dean E.	1985-1987	Stucki, Eugene B.	1979-1988
Sorensen, J.C.	1929-1930	Stucki, Willard W.	1979
Sorensen, Sheila	1987-1992	Sullivan, J.E.	1937-1938
Sorenson, James P.	1911-1912	Sullivan, W.E.	1939-1942
Space, C.W.	1923-1924	Summers, H. Dean	1963-1966
Spaulding, J.H.	1905-1906	Summers, Harry L.	1925-1928
Speck, Robert W.	1985-1986	Suplee, F.B.	1925-1928
Sperry, I.S.	1890-1893	Surridge, James	1907-1908,1923-1924
Spoor, Charles E.	1927-1930	Sutcliffe, R.L.	1919-1920
Spurgeon, L.C. "Jack"	1977-1980	Sutton, A.O.	1929-1930
Stainton, Wallace B.	1899-1901	Sutton, W. Clay	1955-1968
Staley, W.A.	1907-1908	Sutton, Wayne	1983-1991
Stamm, L.E.	1929-1930	Sutton, Gertrude	1991-1996
Stanford, Thomas C.	1907-1908	Suydam, Eli S.	1890-1894
Stanger, A.E.	1919-1922	Swan, George	2001
Stanger, Marilyn	1985-1986	Swanger, S.A.	1890-1893
Stark, John F.	1899-1901	Swank, Gladys	1965-1968
Starr, Clyde	1941-1942	Sweeney, Bruce L.	1971-1974
Stebbins, Naomi E.	1957-1962	Sweet, W.N.	1915-1916
Steele, James E.	1903-1904	Sweetser, Lewis	1901-1902,1905-1906
Steele, Ralph J.	1987-1996	Swenson, Leon H.	1965-1968
Steenson, Nellie C.	1943-1944	Swenson, Royal	1945-1946
Steger, Herm	1987-1992	Swift, Owen	1923-1924
Steinkopf, Harold	1927-1928	Swisher, Perry	1953-1958,1975-1976
Stennett, W. Clinton	1991-1994	Syme, Scott	2016-2020
Stephan, Frank L.	1925-1926	Symour, Walter R.	1917-1918
Stephens, David C.	1893-1894	Takasugi, Pat	2009-2012
Stephens, George W.	1911-1912	Talboy, Walter E.	1923-1932,1935-1936
Stephens, George W.	1933-1934	Tapper, W.J.	1925-1930
Stephens, Joseph C.	1899-1901	Tarnagin, M.L.	1923-1930
Stephens, William N.	1905-1901	Tate, David G.	1921-1922
			1939-1942,1947-1930 1925-1926
Stephenson, Kenneth Stephenson, Wm. D.	1977-1982	Taylor, A.E. Taylor, Bryon F	
	1901-1902	Taylor, Bryan E.	1941-1946
Steunenberg, Frank	1890-1893	Taylor, C.G.	1941-1942
Stevens, Dean	1993-1994	Taylor, David A.	1911-1914
Stevenson, John A.	1997-2012	Taylor, E.T.	1923-1932
"Bert"	0010 0014 0016 0000	Taylor, Edith	1947-1948
Stevenson, Thyra	2013-2014, 2016-2020	Taylor, Ira J.	1931-1934,1939-1940
Stewart, Donald	1931-1932	Taylor, LaVaughn	1945-1946,1959-1960
Stinson, C.C.	1921-1922	Taylor, S.D.	1907-1908
Stivers, T.W.	1975-1986	Taylor, Sam F.	1909-1910
Stodghill, Howard C.	1949-1950	Taylor, W. Wm.	1915-1916
Stoicheff, James F.	1979-2000	Taylor, W.H.	1909-1910
Stoker, Jeff	1985-1986	Taylor, W.O. "Bill"	1987-2000
Stone, Harry A.	1985-1986	Taylor, Wilford J.	1935-1938,1941-1942
Stone, Ruby R.	1986-2002	Terrel, T.F. "Tommy"	1955-1966

mouse of hepre	bennantes (continue	a)	
Terrell, Robert M.	1911-1912	VanOrden, Julie	2012-2018
Thatcher, Henry K.	1917-1918	Vaughn, George	1939-1944
Thatcher, John B.	1899-1901	Verbeck, Lyell E.	1895-1896
Thayn, Steven	2007-2012	Vernon, Paul	1947-1954
Thomas, Charles D.	1903-1906	Vetter, Jesse	1943-1954
Thomas, D. Cornell	1982-1984	Vickers, Deanna	1987-1992
Thomas, John R.	1897-1898	Vieselmeyer, Ron	1989-1990
Thomas, Lorenzo R.	1895-1896	Vincent, Larry R.	1987-1992
Thomas, R.E.	1919-1924	Vincent, Wilbur D.	1943-1948,1951-1952
Thomason, Lewis M.	1925-1928	Waddoups, T.C.	1935-1936,1939-1950
Thompson, Clarence E.	. 1976	Wagner, Joe N.	1967-1980
Thompson, Frank M.	1931-1932	Wagoner, Jarom	2019-2020
Thompson, James M.	1909-1910	Waite, John C.	1897-1898
Thompson, Jeff	2008-2018	Walker, Charles H.	1937-1938
Thompson, L.A.	1919-1920	Walker, Chas. H.	1911-1912
Thompson, Robert C.	1911-1912	Walker, J.P.	1921-1922
Thompson, William L.	1895-1896	Walker, Joseph W.	1979-1981
Thoreson, Edward	1925-1926	Walker, Kent S.	1977-1978
Thornburg, L.H.	1935-1936	Walker, William A.	1895-1896
Thorne, Oliver J.	1917-1918	Wallace, F.H.	1947-1948
Thornton, W.C.	1933-1938	Wallentine, Christian	1897-1900
Thrailkill, L.W.	1915-1916	Walters, Edward A.	1901-1902
Tibbitts, Wayne E.	1969-1982	Walton, Fred	1955-1966
Tilman, Fred	1991-2004	Wanick, Chas. L.	1911-1912
Timm, William D.	1905-1906	Ward, LaVell G.	1953-1954
Tippets, John H.	1988-2000	Ward-Engelking, Janie	2012-2013
Toone, Sally	2016-2020	Waring, Ira S.	1895-1896
Toomer, Harold R.	1931-1932	Warner, Floyd	1947-1948
Trail, Tom	1997-2012	Warnick, Charles	1913-1914
Transtrum, Ola	1917-1918	Waters, J.A.	1915-1916,1921-1922
Tregoning, Margot	1967-1972	Waters, Julius S.	1897-1898
Triesch, Peter	1901-1902	Watson, Larry C.	1997-1999
Trillhaase, Martin B.	1981-1984	Wearne, Roger	1913-1914
Trotter, Frank E.	1915-1916	Weaver, I.A.	1939-1946
Troy, Caroline Nilsson	2014-2020	Weaver, Lawrence J.	1907-1908
Trujillo, Janet	2012-2018	Webb, Jay L.	1967-1970
Tucker, Ed	1939-1940	Webb, M.N.	1915-1916
Tucker, Tim	1983-1989	Webster, Bill	1957-1962
Tueller, Ed	1939-1940	Webster, James O.	1905-1906,1909-1910
Tufts, Leland	1947-1948	Webster, James W.	1907-1910
Turk, Joe R.	1935-1938	Weeks, Cecil	1919-1922
Turner, Ed J.	1893-1894	Welsh, Thomas	1917-1918
Turner, Frank D.	1929-1932	Werner, Albert E.	1903-1904
Turner, Fred J.	1905-1906	Wesche, Percival A.	1973-1980
Turner, Harry B.	1957-1964	Wessels, Martin J.	1907-1908
Turner, W.H.	1933-1934	Wessels, Tony	1955-1968
Twilegar, Ron J.	1975-1976	West, Harry T.	1907-1908
Tyer, W.H.	1919-1920	Westcott, W. Rex	1947-1948
Tyler, Ed	1939-1940	Westerberg, Russell A.	1975-1978
Tyler, J.W.	1915-1918	Westerlund, B.A.	1949-1950
Ungricht, Wendy A.	1977-1981	Westfall, Frank L.	1951-1958
Van de Steeg, Geo.	1921-1922	Wheeler, Cameron	1997-2002
Vance, Charles C.	1895-1896	Wheeler, Earl L.	1957-1958
Vandenberg, Marvin	1951-1960,1989-1996	Wheeler, Jr., Ralph	1973-1976
Vander Woude, John	2006-2008,2010-2020	Wherry, Benjamin	1963-1964

Whiffin, C.W.	1907-1908	Wintrow, Melissa	2014-2020
White, Alfred L.	1963-1966,1971	Wisniewski, Tony	2019-2020
White, Carrie H.	1919-1920	Wodward, James	1909-1910
White, Fred	1903-1904	Wolfe, Guy W.	1925-1926
White, Eugene "Gino"	1987-1994	Wolters, Albert	1895-1896
White, J.C.	1901-1902	Wood, Fred	2006-2020
White, Rush J.	1925-1932	Wood, JoAn E.	1983-2014
White, Willard	1907-1908	Wood, John J.	1911-1912
White, Sr., Albert	1937-1938	Wood, Thomas B.	1939-1946
2	1923-1924,1927-1930	Woodings, Hollli	2013-2014
Whitlow, W.W.	1939-1944	Woodward, Frank E.	1915-1916
Whitman, E.D.	1919-1920	Workman, Louis E.	1893-1894,1897-1898
Whitney, J.F.	1925-1928	Worthen, Paul W.	1969-1974,1977-1978
Whittier, R.M.	1953-1954	Wright, Chas.	1913-1914
Whittle, Cyril M.	1937-1938	Wright, Gustavus J.	1905-1906
Whittle, Perry D.	1935-1936	Wright, Junius B.	1897-1898
Whitworth, Herbert K.	1961-1962	Wright, Mary A.	1899-1901
Wickberg, Ralph H.	1953-1956	Wright, S.B.	1939-1940
Wickham, R.E.	1917-1918	Wright, Silas L.	1933-1936,1939-1942
Widdison, J.H.	1933-1934	Wright, Wally	1991-1994
Wilde, Gayle Ann	1987-1996	Wyatt, D.J.	1925-1926
Willes, R.S.	1949-1954	Wyman, Frank T.	1895-1896,1907-1908
Williams, Arnold	1937-1942	Yates, John E.	1901-1902
Williams, Edward V.	1963-1972	Yearian, Emma R.	1931-1932
Williams, Luke	1923-1926	Yearian, Gilbert F.	1893-1894,1901-1902
Williams, Stanley J.	1999-2000	Yorgensen, Soren	1919-1920
Williams, W.J.	1923-1924	York, George W.	1915-1916
Williams, William S.M.	. 1907-1908	Yost, C. Robert	1957-1960
Willis, Henry	1903-1904	Young, D.L.	1917-1922
Wills, Richard "Rich"	2002-2016	Young, Darwin L.	1977-1981
Willoughby, James M.	1909-1910	Young, Gary F.	2001-2002
Wilson, Arthur	1939-1940,1943-1953	Young, James D.	1895-1896
Wilson, Ben F.	1933-1936	Young, Julianna	2019-2020
Wilson, C.B.	1923-1932,1935-1936	Young, Merlin S.	1953-1954
Wilson, Henry G.	1911-1912	Young, Norman H.	1895-1896
Wilson, Reil E.	1897-1898	Young, Jr., R.H. "Bill"	1949-1956
Winchester, Lyman	1070 1000	Youngblood, Rick D.	2012-2020
Gene	1973-1986	Youngkin, Walter	1931-1932
Winder, Don	1967-1968	Ziemann, Dan	1941-1942
Windship, F.M.	1909-1910	Zimmermann, Christian	
Winkler, Charles	1951-1964	Zito, Christy	2016-2020
- ,		Zollinger, Bryan	2016-2020



Twin Falls Canal Company

Photo Courtesy of Laura Weston



St. James Church


Photo Courtesy of Idaho State Historical Society



Arco Baptist Community Church

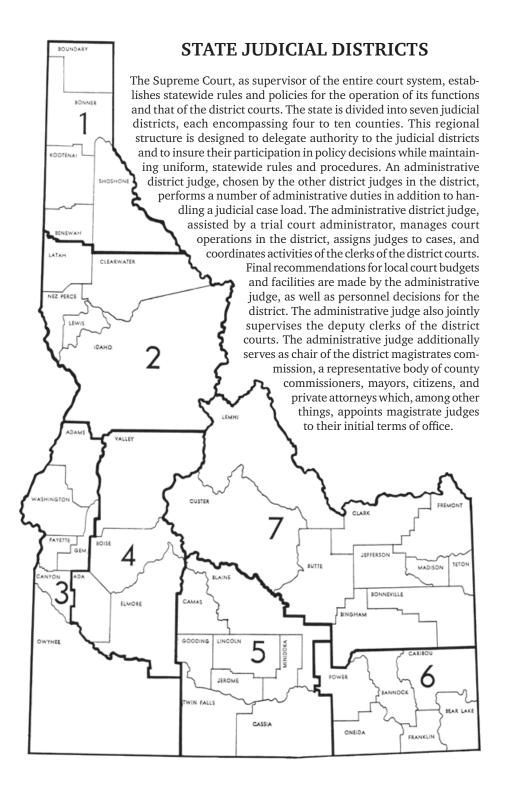
Photo Courtesy of Idaho State Historical Society

Judicial Branch



Idaho Supreme Court

Photo courtesy of Bill Farnsworth



IDAHO COURTS

Idaho's court system today is recognized as a model for other states. Constitutional amendments in the early 1960's gave the Idaho Supreme Court management authority over the trial courts, firmly establishing the Supreme Court's rule making powers and providing a method of supervising trial operations. The judicial

Supreme Court

The history of the Supreme Court of Idaho begins with the history of the Idaho Territory. Idaho was made a territory in 1863 and the first Justices of the Territorial Supreme Court were appointed by President Abraham Lincoln. When Idaho became a state in 1890, the Constitution provided for three Justices. By an amendment in 1919, the number of Justices was fixed at five, composed of a Chief Justice and four Justices. That is the present size of the Court.

The Supreme Court of Idaho is the State's court of last resort. The Court hears appeals from final decisions of the district courts, as well as from orders of the Public Utilities Commission and the Industrial Accident Commission. It has original jurisdiction to hear claims against the state and to issue writs of review, mandamus, prohibition, and habeas corpus, and all writs necessary for complete exercise of its appellate jurisdiction. The Court may also review decisions of the Court of Appeals upon petition of the parties or its own motion. For the convenience of litigants, the Idaho Supreme Court is one of the few "circuit riding" supreme courts in the country, and holds terms of court in Boise, Coeur d'Alene, Moscow, Lewiston, Pocatello, Rexburg, Idaho Falls, Caldwell and Twin Falls.

The Supreme Court is also responsible for the administration and supervision of the trial courts and Court of Appeals, as well as the operations of the Administrative Office of the Courts, the combined Supreme Court and Court of Appeals Clerk's Office and the State Law Library. The latter operations are located, along with the reform efforts which culminated on January 11, 1971, streamlined Idaho's trial courts by consolidating the various probate, justice and municipal courts into a general jurisdiction District Court, with a division for special types of actions. Thus unified, Idaho's court system is one of the nation's most modern in design.

Justices' offices and courtroom, in the Supreme Court Building in Boise.

The Justices of the Supreme Court are elected at large, on a non-partisan ballot, for a term of six years with their terms being staggered so continuity on the Court will be maintained. A candidate for Justice must be a qualified elector and a duly qualified attorney-at-law. The Chief Justice is selected by a majority of the members of the court to serve a four year term, with the responsibility of presiding over the Court activities during this term.

Since the primary judicial work of the Idaho Supreme Court consists of hearing appeals and motions, procedures in the Supreme Court are much different from those in the trial courts. The appellant, usually the losing party in the trial court, attempts to convince the Supreme Court that error was committed in the lower court, and that judgment against him or her is erroneous. The respondent, usually the winning party in the lower court, argues that the judgment below was correct. No witnesses are heard at a regular session of the Court and there is no jury.

A case on appeal is presented to the Court upon the record of a lower court or administrative agency and upon the briefs and arguments of attorneys for the parties. The briefs are the written explanations of the appellants' and respondents' versions of the case prepared by their attorneys. During the sessions, attorneys for the parties present their arguments and the Justices of the Court may ask questions on their own if they feel that a particular point of law needs clarifying. Judicial

Court of Appeals

The Idaho Court of Appeals hears appeals from the district courts which are assigned by the Supreme Court. While review of decisions of the Court of Appeals may be sought from the Supreme Court, the Supreme Court is not required to grant

The district court is the trial court of general jurisdiction. A magistrate division exercises limited jurisdiction. The magistrate division, in turn, has a small claims department. While individual judges may serve either in district court cases or magistrate division cases, it is one integrated court.

The district court judges have original jurisdiction in all cases and proceedings. They may issue extraordinary writs, and may also hear appeals from the magistrate division, and certain agencies and boards. There are 42 district court judges, who sit in each of the 44 counties. They are Idaho attorneys, elected by nonpartisan ballot within the judicial district in which they serve. Each district court judge is served by a court reporter who makes a record of all proceedings and testimony in a case.

Judges of the magistrate division may hear civil cases where the amount of damages requested does not exceed \$10,000; proceedings in a forcible entry, forcible detainer and unlawful detainer; for the limited enforcement and foreclosure of common law and statutory liens on real or personal property; proceedings in the

The Administrative Director of the Courts, acting under the supervision and direction of the Chief Justice of the Supreme Court, has a number of statutory duties which are specified in Idaho Code Section 1-612, including collecting statistical information about court operations, reporting the need for assistance in the handling of pending cases in the trial courts, preparing an annual report for the Supreme Court and Governor, examining the administrative and business methods and systems employed in the offices of the judges, clerks and other offices of the courts, and making recommendations to the Supreme Court for the improvement the appeal. In most cases, decisions by the Court of Appeals are final.

The Court of Appeals has four judges who review cases as a panel. While chambered in Boise, the judges may hear appeals arguments anywhere in the state.

Trial Courts

probate of wills and the administration of estates of decedents and incapacitated persons; juvenile proceedings; criminal misdemeanor offenses; proceedings to prevent the commission of crimes; may issue warrants for the arrest or for searches and seizures; and may conduct preliminary hearings to determine probable cause on felony complaints.

There are 87 magistrate judges, with at least one magistrate judge resident within each county. Magistrate judges also hear small claims cases. These are minor civil cases where \$4,000 or less is involved. The small claims department is designed to provide a quick, inexpensive solution to such claims, including cases to recover possession of personal property up to a value of \$4,000. No attorneys are allowed in small claims cases, nor are there jury trials. Appeals from small claims decisions are taken to a lawyer magistrate judge. Additionally, seven district trial court administrators assist the Administrative District Judge and the Administrative Director of the Courts with the administration of the district court.

Administrative Director of the Courts

of the judicial system. The Supreme Court prescribes the following additional duties to be performed under the supervision and direction of the Chief Justice, which include:

- 1. Compile and prepare the annual judicial appropriations request for consideration and approval by the Court;
- 2. Develop and administer judicial training seminars and educational programs for the judges and court clerks of Idaho.
- Review and recommend to the Court calendar management policies.

 Advise the news media and the public of official functions of the Court and matters of general interest concerning the courts in

The constitutional office of the Clerk of the Supreme Court performs a variety of important tasks for the judiciary. The clerk's office administers the processing of appeals, special writs, petitions, and provides other clerical functions of the Supreme Court and the Court of Appeals. The Supreme Court Clerk manages the calendars of both appellate courts, maintains an automated register of actions, which assures proper flow of cases and distribution of final opinions. The Supreme Court Clerk's Office

The Idaho State Law Library was established in 1869 under an Idaho territorial statute. It is operated by the State Law Librarian and is open to the public. The Law Library is a research library not a lending library, that is widely used by the judiciary, public officials, lawyers, students, researchers and the general public. The state law library contains more than 130,000 bound volumes and thousands of pamphlets and unbound publications. In addition, the library is a depository for U.S.

The Idaho Judicial Council is empowered by statute to nominate to the Governor persons for appointments to vacancies in the Supreme Court, Court of Appeals, and district courts. It may make recommendations to the Supreme Court for the removal, discipline and retirement of judicial officers. It is comprised of seven members: the Chief Justice of the Supreme Court, who is chairman, a district court judge and two lawyers appointed by the governing board of the Idaho bar with the consent of the state senate and three non-attorney members appointed by the Governor with the consent of the senate. Sitting in its disciplinary capacity, the Council may investigate complaints against justices, court of appeals judges or judges of the district courts or magistrate divisions, and in appropriate cases it

Idaho.

5. Liaison for the court system as a whole with the legislature.

Supreme Court Clerk

is a valuable resource to district court clerks in providing assistance and advice regarding the preparation of the clerk's record and other relevant documents associated with an appeal of a trial court decision. The publication of the *Idaho Reports* is coordinated by the Supreme Court Clerk's office. Opinions of both the Supreme Court and the Court of Appeals are posted on the internet within 24 hours of their release, these opinions can be found at: www.isc.idaho.gov/judicial.html

State Law Library

government publications.

The bound volume collection includes the reported cases of all federal and state courts of last resort, the statutes and session laws for each of the 50 states, together with some statutes and case reports of other English-speaking peoples. The State Law Library offers access to automated legal research tools such as WESTLAW and LEXIS. The internet address for the State Law Library is www.isll.idaho.gov/

Judicial Council

may recommend to the Supreme Court the removal, discipline or retirement of a justice, judge, or magistrate judge. For additional information contact: Robert G. Hamlin, Executive Director; Website: www2.state.id.us/ijc

Administrative Director and Court Staff

Supreme Court Building, 451 W. State, Boise 83720-0101

Administrative Director—Sara Thomas Director of Court Management,Christina Iverson, Staff Attorney—Cathy Derden

A complete directory can be found at: http:// isc.idaho.gov/files/judicial_directory.pdf



Chief Justice of the Idaho Supreme Court Roger S. Burdick

Justice Burdick received his Bachelor's of Science degree in Finance from the University of Colorado in 1970 and graduated from the University of Idaho School of Law with a Juris Doctorate in 1974. From 1970 to 1971, he worked as a bank examiner with the Department of Finance. From 1974 to 1980, he worked with the law firm of Webb, Pike, Burton & Carlson in Twin Falls, Idaho, then as Deputy Prosecuting Attorney in Ada County, and finally as a partner with the law firm of Hart and Burdick, in Jerome, Idaho.

While with Hart and Burdick from 1976 to 1980, he served as a Public Defender in Camas, Lincoln, Jerome

and Gooding Counties, as well as a general law practice. In November 1980, he was elected as Prosecuting Attorney for Jerome County. From September 1981 to September 1993, he served as Magistrate Judge in Jerome County. During that time, he was appointed the first Magistrate Member of the Idaho Judicial Council, President of Idaho Magistrate Association and Chairman of Juvenile Rules Committee, and served on numerous other committees.

In September 1993, he was appointed District Judge in Twin Falls County and has served on various Idaho Supreme Court advisory committees, including Chairman of I.A.R. 32 Rules Committee. He again served on the Idaho Judicial Council from 1995 to 2001 as the District Court member. He served as President of the District Judges Association from 2001 to 2003. In 2001, he was assigned to preside over the Snake River Basin Adjudication.

In January 2001, he was appointed the Administrative Judge for the Fifth Judicial District. Finally, in August, 2003 he was appointed to be the fifty-third Justice of the Idaho Supreme Court by Governor Dirk Kempthorne. He was reelected to that position in 2004, 2010 and 2016. Judge Burdick was elected Chief Justice in 2011. Jim Jones became Chief Justice for 2016, but when he announced his 2017 retirement Judge Burdick was re-elected as Chief Justice for another four-year term.

Salary: \$158,200

Idaho Supreme Court Justice Robyn M. Brody

Justice Robyn Brody practiced law for nearly 20 years in the Magic Valley until her election to the Idaho Supreme Court in November of 2016. She graduated from the University of Denver, earning a law degree and a master's degree in international business. Justice Brody moved to Twin Falls with her husband after law school and joined the prominent law firm of Hepworth, Lezamiz & Hohnhorst, where she practiced for 13 years. Justice Brody and her family moved to Rupert in 2010 where she started her own law firm.

Justice Brody was named as Mountain States Super Lawyer and Rising Star; recipient of the Idaho State Bar's Professionalism Award – 2014; received



the highest ranking from peers for understanding the law and commitment to the rule of law in a survey conducted by the Idaho State Bar; served as the President of the Fifth District Bar Association, the Theron W. Ward American Inn of Court, and the Idaho Trial Lawyers Association; and spent time volunteering to strengthen Idaho's legal community. She served as a mentor and presenter at the Idaho Trial Skills Academy, a new lawyer training program.

Justice Brody and her husband have been married for 20 years, and the couple have two active boys, ages 9 and 11. She enjoys spending time with her boys in numerous sports and activities, including football, tae kwon do and piano. She is an active member of the Catholic Church and is a past president of the School Board of St. Nicholas Catholic School.

Salary: \$155,200



Idaho Supreme Court Justice G. Richard Bevan

Justice G. Richard Bevan was born and raised in Twin Falls, graduating from Twin Falls High School in 1977. He received his undergraduate and law degrees from BYU, graduating in 1987 from BYU's J. Reuben Clark Law School and was admitted to the Idaho State Bar that same year.

Justice Bevan was a practicing attorney in Twin Falls for over sixteen years before his appointment to the bench by Governor Dirk Kempthorne in November 2003. He also served as Twin Falls County Prosecutor from 1993 to 1997 and was certified as a family and civil mediator in 1999, successfully mediating over 200 cases before becoming a judge.

While a practicing attorney, Justice Bevan was elected President of the Fifth District Bar Association

and served on a number of statewide law-related committees. He was the presiding judge of both the Fifth Judicial District Mental Health Court and the Veteran's Treatment Court and for eight years was the Administrative District Judge for Idaho's Fifth Judicial District. Justice Bevan is presently the chair of the Idaho Supreme Court's Drug and Mental Health Court Coordinating Committee and the Security Committee.

Justice Bevan is a 2014 graduate of the National Center for State Courts Toll Fellowship Program, a national leadership training program located in Lexington, Kentucky.

He was involved in youth programs in Twin Falls for many years and is a past president and board member of the Magic Valley YFCA and the CARES advisory boards.

Justice Bevan has been married to his wife, Pam for 37 years. They are the parents of five children engaged in various stages of adult life and the proud grandparents of eight.

Salary: \$155,200

Idaho Supreme Court Justice Gregory W. Moeller

Justice Moeller graduated from South Fremont High School (St. Anthony, Idaho) in 1981. After spending two years in Japan, he graduated magna cum laude from B.Y.U. in 1987 with a bachelor's degree in Political Science. He then attended the J. Reuben Clark Law School at B.Y.U. where he received his juris doctor degree in 1990. He was admitted to the Idaho State Bar that same year.

Immediately following law school, Justice Moeller began working for the Rexburg law firm of Rigby, Andrus & Moeller, Chtd., where he became a partner in 1994. During his years as an attorney, he focused on civil litigation, water law, and criminal defense, trying large and small cases across Idaho in both state and federal courts. From 2007 to 2009, he taught upper



division classes in Media Law & Ethics as an adjunct professor at BYU-Idaho.


In April 2009, after 19 years in private practice, Justice Moeller was appointed by Idaho Governor C. L. "Butch" Otter to be a district judge. His resident chambers were in Madison County, but he presided throughout the ten counties comprising the Seventh Judicial District (an area roughly the size of West Virginia). He also presided over both the Upper Valley Drug and Mental Health Courts, and served on five Idaho Supreme Court committees, including the faculty for training new judges.

On November 30, 2018, Justice Moeller was appointed by Governor Otter to serve on the Idaho Supreme Court. He was sworn-in on January 3, 2019, becoming the 58th justice of the Supreme Court. Justice Moeller had been previously named twice as a finalist for Supreme Court vacancies by the Idaho Judicial Council.

Justice Moeller is a frequent speaker on various legal topics across the state and has spoken at national conferences. Prior to joining the Supreme Court, he served as a judicial representative on the Idaho Criminal Justice Commission and the Region 7 Behavioral Health Board. In 2015, he received the Professionalism Award from the Eagle Rock Inns of Court, and in 2016 was named Public Servant of the Year by the Rexburg Area Chamber of Commerce.

Justice Moeller and his wife, Kathy, have been married for over 33 years. They have five children and currently six grandchildren.

Salary: \$155,200



Idaho Supreme Court Justice John R. Stegner

Justice John R. Stegner was appointed to the Idaho Supreme Court on May 22, 2018, by Governor C.L. "Butch" Otter to fill the vacancy created by the retirement of Justice Warren E. Jones. Justice Stegner was sworn in on June 5, 2018, as the 57th Justice of the Idaho Supreme Court.

Justice Stegner is a native Idahoan, having been born and educated in Grangeville. He is a 1977 graduate of Whitman College in Walla Walla, Washington. He began law school at the University of Idaho College of Law in Moscow in the fall of 1979. During his second year he was a staff member, and during his third year he was Managing Editor of the IDAHO LAW REVIEW. He graduated from the University of Idaho in the spring of 1982 and was

admitted to practice by the Idaho State Bar that same year.

Following law school, Justice Stegner clerked for U.S. District Judge Harold L. Ryan for two years in Boise. He then joined the Lewiston firm of Clements, Brown & McNichols and practiced law there for more than twelve years. His practice involved a broad range of civil litigation. He left the practice in January 1997, after Governor Phil Batt appointed him to be a district court judge in Latah County. While a district judge, he established Latah County's Drug Court (2002) and Mental Health Court (2012). He continuously presided over both from their inception until his appointment to the Supreme Court.

Justice Stegner is a recipient of the George G. Granata Jr. Award given by the Idaho Judiciary and the Distinguished Jurist Award presented by the Idaho State Bar Association. He was the first judge to receive both of these awards and to be so recognized by the Bench and Bar.

John and Laurie Stegner (née Elgee) were married on August 8, 1981, at Seattle's First Baptist Church. The couple have three daughters, Sarah, Elizabeth, and Katherine, of whom they are fiercely proud. In 2017 their daughter Sarah and her husband, Matthew Purdy, graced them with grandson George Purdy.

Salary: \$155,200

Supreme Court Justices 1891 – 2019

First Position

Name / Party	Term of Office	Remarks
Sullivan, Isaac N. (R)	01/05/1891 to 01/01/1917	Elected 1890, 1892, 1898, 1904, 1910
Rice, John C. (NP)	01/01/1917 to 01/01/1923	Elected 1916
Lee, William E.	01/01/1923 to 01/17/1930	Elected 1922, 1928; resigned 01/17/1930
McNaughton, W.F.(R)	01/20/1930 to 12/31/1931	Appointed; resigned 12/31/1931
Leeper, Robert D. (D)	01/02/1932 to 12/19/1932	Appointed; died in office
Wernette, N.D. (D)	02/10/1933 to 01/07/1935	Appointed
Ailshie, James F.	01/01/1935 to 05/27/1947	Elected 1934, 1940, 1946; died in office
Hyatt, Paul W.	08/30/1947 to 03/01/1949	Appointed; resigned 03/01/1949
Keeton, William D.	03/30/1949 to 01/04/1959	Appointed; elected 1952
Knudson, E.T.	01/05/1959 to 12/31/1965	Elected 1958, 1964; resigned 12/31/1965
Spear, Clay V.	01/01/1966 to 10/21/1971	Appointed; elected 1970; resigned 10/21/1971
Bakes, Robert E.	12/30/1971 to 02/01/1993	Appointed; elected 1976, 1982, 1988; resigned 02/01/1993
Silak, Cathy R.	02/25/1993 to 12/31/2000	Appointed; elected 1994
Eismeann, David T.	01/01/2001 to 08/31/2017	Elected 2000, 2006, 2012, resigned 08/31/2017
Bevan, Richard	08/29/2017 to present	Appointed 2017; elected 2018

Second Position

01/05/1891 to 01/07/1901	Elected 1890, 1894
01/07/1901 to 01/07/1907	Elected 1900
01/07/1907 to 09/25/1914	Elected 1906, 1912;
01/07/1/07/10/07/20/1711	died in office
11/28/1914 to 01/03/1949	Appointed; elected 1918, 1924, 1930, 1936, 1942
01/03/1949 to 12/09/1959	Elected 1948, 1954; died in office
	Appointed; elected 1960, 1966,
12/18/1959 to 09/30/1982	1972, 1978;
, _ , _ , _ , _ , _ , _ , _ , _ , _ ,	resigned 09/30/1982
10/01/1082 = 08/07/1080	Appointed; elected 1984;
10/01/1982 10 08/07/1989	resigned 08/07/1989
08/22/1989 to 03/31/1992	Appointed; elected 1990;
00, 11 , 1, 0, 10 00, 01, 1, 1	resigned 03/31/1992
09/01/1992 to 08/31/2007	Appointed; elected 1996, 2002; resigned 08/31/2007
00/19/2007 = 12/21/2019	Appointed; elected 2008, 2014;
09/10/200/10/12/31/2018	resigned 12/30/2018
01/03/2019	Appointed 2018
	01/07/1901 to 01/07/1907 01/07/1907 to 09/25/1914 11/28/1914 to 01/03/1949 01/03/1949 to 12/09/1959 12/18/1959 to 09/30/1982 10/01/1982 to 08/07/1989 08/22/1989 to 03/31/1992 09/01/1992 to 08/31/2007

Supreme Court Justices (cont.)

Third Position

Name / Party	Term of Office	Remarks
Morgan, John T. (R)	01/05/1891 to 01/04/1897	Elected 1890
Quarles, Ralph P. (P-D)	01/04/1897 to 01/05/1903	Elected 1896
Ailshie, James F. (R)	01/05/1903 to 07/20/1914	Elected 1902, 1908; resigned 07/20/1914
Truitt, Warren (R)	09/14/1914 to 01/04/1915	Appointed 07/20/1914
Morgan, William M. (NP)	01/04/1915 to 01/03/1921	Elected 1914
Dunn, Robert N. (R)	01/03/1921 to 01/17/1925	Elected 1920; died in office
Taylor, Herman H. (R)	01/03/1925 to 02/22/1929	Appointed; elected 1926;
Varian, Bertram S. (R)	03/04/1929 to 01/02/1933	died in office Appointed
Morgan, William M. (D)	01/02/1933 to 10/16/1942	Elected 1932, 1938; died in office
Dunlap, S. Ben	12/31/1942 to 01/01/1945	Appointed
Miller, Bert H.	01/01/1945 to 12/21/1948	Elected 1944;
Taylor, C.J.	03/30/1949 to 01/06/1969	resigned 12/21/1948 Appointed;
•		elected 1950, 1956, 1962 Elected 1968, 1974, 1980,
Donaldson, Charles R.	01/06/1969 to 10/09/1987	1986; died in office
Johnson, Byron	02/01/1988 to 01/03/1999	Appointed; elected 1992
Kidwell, Wayne	01/04/1999 to 12/31/2004	Elected 1998
Jones, Jim	01/03/2005 to 01/05/2017	Elected 2004, 2010, resigned 06/28/2008
Brody, Robyn M.	01/05/2017 to present	Elected 2016
Fourth Position*		
McCarthy, Charles P. (R)	01/03/1921 to 01/05/1925	Elected 1920
Givens, Raymond L. (R)	01/05/1925 to 01/03/1955	Elected 1924, 1930, 1936, 1942, 1948
Anderson, Donald B.	01/03/1955 to 12/16/1956	Elected 1954; died in office
McQuade, Henry F.	12/22/1956 to 03/17/1976	Appointed; elected 1960, 1966, 1972; resigned 03/17/1976
		Appointed; elected 1978,
Bistline, Stephen	05/20/1976 to 12/01/1994	1984, 1990;
		resigned 12/01/1994
Schroeder, Gerald F.	01/20/1995 to 07/31/2007	Appointed; elected 1996, 2002
Jones, Warren	06/26/2007 to 06/28/2017	Appointed; elected 2008, 2014
Stegner, John R	06/29/2018 to present	Appointed 2018
Fifth Position*		
Lee, William A. (R)	01/03/1921 to 09/07/1926	Elected 1920; died in office
Lee, T. Bailey (R)	10/04/1926 to 01/02/1933	Appointed; elected 1926
Holdon, Edwin M.	01/02/1933 to 07/17/1950	Elected 1932, 1938, 1944
Thomas, Darwin W. Smith, E.B.	01/01/1951 to 11/22/1954 12/10/1954 to 01/06/1969	Elected 1950; died in office
<i>'</i>		Appointed; elected 1956, 1962 Elected 1968, 1974, 1980, 1986;
Shepard, Allan G.	01/06/1969 to 05/27/1989	died in office
McDevitt, Chas. F.	08/31/1989 to 08/31/1997	Appointed; elected 1992; resigned 08/31/1997
Walters, Jesse R.	09/02/1997 to 07/31/2003	Appointed; elected 1998; resigned 07/31/2003
Burdick, Roger S.	08/01/2003 to present	Appointed; elected 2004, 2010, 2016

* Fourth and fifth positions were added to the Supreme Court by constitutional amendment in 1920. Note: Judges were elected on nonpartisan ballots from 1913 to 1918, and from 1934 to date.

Idaho Court of Appeals

Chief Judge David W. Gratton

Judge Gratton was born and raised in Emmett, Idaho. He attended Boise State University, graduating in 1982 with a B.A. in political science. Judge Gratton received a Juris Doctor from the University of Idaho, College of Law in 1985. He served as an intern law clerk for Ninth Circuit Judge J. Blaine Anderson in 1984 and law clerk to United States District Court Judge Harold L. Ryan from 1985 to 1987. Judge Gratton joined the law firm of Evans Keane LLP in 1987, becoming a partner in 1993, until his appointment to the Idaho Court of Appeals in 2009. He and his wife, Robin, have three children, John (deceased), Kevin and Breanne.



Salary: \$148,200

Term Expires: January 2025

Judge Amanda K. Brailsford

Hon. Judge Judge Amanda K. Brailsford is an Idaho native who grew up in Hagerman, Idaho. She attended the University of Idaho, where she received an undergraduate degree in English, cum laude, in 1989 and her Juris Doctorate, summa cum laude, in 1993. After graduation, she worked as a civil litigation attorney in the regional law firm of Holland & Hart LLP for eighteen years before founding a civil litigation boutique in Boise, Idaho. While in private practice, she represented hundreds of Idaho-based clients in complex litigation matters with a primary focus on agriculture issues.

Before entering private practice, Judge Brailsford was a law clerk for the Honorable Thomas G. Nelson of the Ninth Circuit Court of Appeals. Governor C.L.



"Butch" Otter appointed Judge Brailsford to the Idaho Court of Appeals in 2019.

Judge Brailsford and her husband have been married for more than twenty years, and they have three children.

Salary: \$145,200



Judge Molly J. Huskey

Judge Molly J. Huskey received her undergraduate degree and her Juris Doctor degree from the University of Idaho. She was admitted to the Idaho State Bar in 1993. She served as a public defender and as a prosecutor in Bonneville County before joining the newly-created Office of the State Appellate Public Defender in 1998. She was appointed as the State Appellate Public Defender in 2002 by Governor Dirk Kempthorne. She remained in that position until her appointment to the Canyon County District Court bench in 2011 by Gov. Otter who subsequently appointed her to the Idaho Court of Appeals in July 2015.

Salary: \$145,200

Term Expires: January 2023



Judge Jessica M. Lorello

Judge Jessica M. Lorello is an Idaho native who graduated from Boise High School in 1989. She received a Master's Degree in Health Care Administration and her Juris Doctor degree from the University of North Carolina at Chapel Hill. After law school, she worked in private practice at Givens Pursley LLP until 2004 when she joined the Criminal Law Division of the Idaho Attorney General's Office where she worked in the Appellate Unit and the Capital Litigation Unit. Governor C.L. "Butch" Otter appointed Judge Lorello to the Idaho Court of Appeals in 2017.

Salary: \$145,200

Court of Appeals Judges 1982 – 2019

Created in 1980, funded in 1981, and began operation on January 4, 1982

First Position Name / Party Term of Office Remarks Appointed 1982; elected 1984, Walters, Jesse R. 01/04/1982 to 09/02/1997 1990, 1996; appointed to Idaho Supreme Court 09/02/1997 Appointed; Schwartzman, Alan 10/02/1997 to 01/15/2002 resigned 01/15/2002 Appointed; elected 2002, Gutierrez, Sergio A. 01/16/2002 to 01/02/2019 2008, 2014; resigned 01/02/2019 Brailsford, Amanda K. 01/02/2019 to present Appointed 2018

Second Position

Burnett, Donald	01/04/1982 to 01/16/1990	Appointed 1982; elected 1986; resigned 01/16/1990
Silak, Cathy R.	09/01/1990 to 02/25/1993	Appointed; elected 1992; appointed to Idaho Supreme Court 02/25/1993
Lansing, Karen	06/07/1993 to 06/30/2015	Appointed; elected 1998, 2004, 2010
Huskey, Molly J.	07/02/2015 to present	Appointed 2015, elected 2016

Third Position

Swanstrom, Roger	01/04/1982 to 01/31/1993	Appointed 1982; elected 1988; resigned 01/31/1993
Perry, Darrel R.	08/06/1993 to 09/29/2009	Appointed; elected 1994, 2000, 2006; resigned 09/30/2009
Melanson, John M.	09/30/2009 to present	Appointed; elected 2012; resigned 06/30/2017
Lorello, Jessica M	11/01/2017 to present;	Appointed 2017; elected 2018

Fourth Position

Gratton, David W. 01/05/2009 to present	Appointed to newly added seat 2009; elected 2012, 2018
---	--

Administrative District Judges

First Judicial District

Richard Christensen PO Box 9000 Coeur d'Alene, ID 83816-9000

Second Judicial District

Jay Gaskill Nez Perce County Courthouse PO Box 896 Lewiston, ID 83501

Third Judicial District

Susan Wiebe 1130-3rd Ave. N. Payette, ID 83661

Fourth Judicial District Melissa Moody

Ada County Courthouse 200 W. Front Street Boise, ID 83702-7300

Fifth Judicial District

Eric Widman PO Box 2707 Twin Falls, ID 83303-2707

Sixth Judicial District

Mitchell Brown P.O. Box 775 Soda Springs, ID 83276

Seventh Judicial District

Joel Tingey 501 N. Maple #310 Blackfoot, ID 83221-1700

Trial Court Administrators

First Judicial District

Karlene Behringer PO Box 9000 Coeur d'Alene, ID 83816-9000

Second Judicial District

Roland Gammill Nez Perce County Courthouse PO Box 896 Lewiston, ID 83501

Third Judicial District

Doug Tyler Canyon County Courthouse 1115 Albany Street Caldwell, ID 83605

Fourth Judicial District

Vacant Ada County Courthouse 200 W. Front Street Boise, ID 83702-7300

Fifth Judicial District

Shelli Tubbs Twin Falls County Courthouse PO Box 126 Twin Falls, ID 83303-0126

Sixth Judicial District

Kerry Hong Bannock County Courthouse 624 E. Center, Room 220 Pocatello, ID 83201

Seventh Judicial District

Tammie Whyte Bonneville County Courthouse 605 N. Capital Avenue Idaho Falls, ID 83402

District Court Judges

First Judicial District

Richard Christensen - Administrative Judge	PO Box 9000, Coeur d'Alene, ID 83816
Barbara Buchanan	215 South 1st Ave., Sandpoint, ID 83864
Lansing Haynes	PO Box 9000, Coeur d'Âlene, ID 83816
Cynthia Meyer	PO Box 9000, Coeur d'Alene, ID 83816
John T. Mitchell	PO Box 9000, Coeur d'Alene, ID 83816
Scott Wayman	PO Box 527, Wallace, ID 83873

Second Judicial District

Jay Gaskill- Administrative Judge	PO Box 896, Lewiston, ID 83501
Jeff Brudie	PO Box 896, Lewiston, ID 83501
Gregory FitzMaurice	320 W. Main St., Grangeville, ID 83530
John Judge	PO Box 8068, Moscow, ID 83843

Third Judicial District

Susan Wiebe- Administrative Judge	1115 3rd Ave. N., Payette, ID 83661
Andrea Courtney	1115 Albany St., Caldwell, ID 83605
Gene Petty	1115 Albany St., Caldwell, ID 83605
George W. Southworth	1115 Albany St., Caldwell, ID 83605
Davis VanderVelde	1115 Albany St., Caldwell, ID 83605
Thomas Whitney	1115 Albany St., Caldwell, ID 83605
Christopher Nye	1115 Albany St., Caldwell, ID 83605

Fourth Judicial District

Melissa Moody - Administrative Judge	200 W. Front St., Boise, ID 83702
Deborah A. Bail	200 W. Front St., Boise, ID 83702
Peter Barton	200 W. Front St., Boise, ID 83702
Nancy Baskin	200 W. Front St., Boise, ID 83702
Patrick Miller	200 W. Front St., Boise, ID 83702
Steven Hippler	200 W. Front St., Boise, ID 83702
Samuel Hoagland	200 W. Front St., Boise, ID 83702
Jonathan Medema	200 W. Front St., Boise, ID 83702
Lynn Norton	200 W. Front St., Boise, ID 83702
Michael Reardon	200 W. Front St., Boise, ID 83702
Jason Scott	200 W. Front St., Boise, ID 83702

Fifth Judicial District

Eric Widman - Administrative Judge	PO Box 2707, Twin Falls, ID 83303
Jonathan Brody	PO Box 368, Rupert, ID 83350
Ben Cluff	PO Box 126, Twin Falls, ID 83303
Rosemarry Emory	233 W. Maiin St., Jerome, ID 83338
Roger Harris	PO Box 126, Twin Falls, ID 83303
Michael Tribe	1559 Overland Ave., Burley, ID 83318
Ned Williamson	201-2nd Ave. S., Ste. 110, Hailey, ID 83333

Sixth Judicial District

Mitchell Brown - Administrative Judge	PO box 775, Soda Springs, ID 83276
Stephen Dunn	624 E. Center, Rm. 220, Pocatello, ID 83201
Robert C. Naftz	624 E. Center, Rm. 220, Pocatello, ID 83201
Rick Carnaroli	624 E. Center, Rm. 220, Pocatello, ID 83201

Seventh Judicial District

Joel Tingey - Administrative Judge	605 N. Capital Ave., Idaho Falls, ID 83402
Steven Boyce	PO Box 389, Rexburg, ID 83440
Bruce Pickett	605 N. Capital Ave., Idaho Falls, ID 83402
Darren Simpson	501 N. Maple, #310, Blackfoot, ID 83221
Stevan H. Thompson	210 Courthouse Ŵay, Ste. 120, Rigby, ID 83442
Dane Watkins, Jr.	605 N. Capital Ave., Idaho Falls, ID 83402

Judicial

Magistrate Judges

First Judicial District

County	Name	Address
Benewah	Douglas Payne	701 College Ave., St. Maries, ID 83861
Bonner	Tera Harden	215 S. 1st Ave., Sandpoint, ID 83864
Bonner	Lori Meulenberg	215 S. 1st Ave., Sandpoint, ID 83864
Boundary	Justin W. Julian	PO Box 419, Bonners Ferry, ID 83805
Kootenai	Robert Caldwell	PO Box 9000, Coeur d'Alene, ID 83816
Kootenai	James Combo	PO Box 9000, Coeur d'Alene, ID 83816
Kootenai	Anna Eckhart	PO Box 9000, Coeur d'Alene, ID 83816
Kootenai	Clark Peterson	PO Box 9000, Coeur d'Alene, ID 83816
Kootenai	James Stow	PO Box 9000, Coeur d'Alene, ID 83816
Kootenai	Timothy Van Valin	PO Box 9000, Coeur d'Alene, ID 83816
Kootenai	Mayli Walsh	PO Box 9000, Coeur d'Alene, ID 83816
Shoshone	Barbara Duggan	700 Bank St., Wallace, ID 83873

Second Judicial District

Clearwater	David Judd	PO Box 586, Orofino, ID 83544
Idaho	Jeff P. Payne	320 W. Main, Grangeville, ID 83530
Latah	Megan Marshall	PO Box 8068, Moscow, ID 83843
Lewis	Victoria Olds	510 Oak St., Rm. 1, Nezperce, ID 83543
Nez Perce	Michelle M. Evans	PO Box 896, Lewiston, ID 83501
Nez Perce	Karin Seubert	PO Box 896, Lewiston, ID 83501
Nez Perce	Kent J. Merica	PO Box 896, Lewiston, ID 83501

Third Judicial District

Adams	John Meienhofer	PO Box 48, Council, ID 83612
Canyon	Thomas Sullivan	1115 Albany St., Caldwell, ID 83605
Canyon	Courtney Tucker	1115 Albany St., Caldwell, ID 83605
Canyon	Matthew Bever	1115 Albany St., Caldwell, ID 83605
Canyon	Dartanyon Burrows	1115 Albany St., Caldwell, ID 83605
Canyon	Jerold W. Lee	1115 Albany St., Caldwell, ID 83605
Canyon	Dayo O. Onanubosi	1115 Albany St., Caldwell, ID 83605
Canyon	Debra A. Orr	120 9th Ave. S., Nampa, ID 83651
Canyon	James A. (J.R.) Schiller	1115 Albany St., Caldwell, ID 83605
Gem	Tyler D. Smith	414 E. Main, Rm. 300, Emmett, ID 83617
Owyhee	T. Shane Darrington	PO Box 128, Murphy, ID 83650
Payette	Robert Jackson	1130 3rd Ave. N., Rm 106, Payette, ID 83661
Payette	Brian Lee	1130 3rd Ave. N., Rm 106, Payette, ID 83661
Washington	David Eames	485 E. 3rd St., Weiser, ID 83672

Fourth Judicial District

Ada	Christopher M. Bieter	200 W. Front St., Boise, ID 83702
Ada	James Cawthon	200 W. Front St., Boise, ID 83702
Ada	Andrew Ellis	200 W. Front St., Boise, ID 83702
Ada	Laurie Fortier	200 W. Front St., Boise, ID 83702
Ada	Theresa Gardunia	200 W. Front St., Boise, ID 83702
Ada	Kira Dale	6300 W. Denton, Boise, ID 83704
Ada	John Hawley	200 W. Front St., Boise, ID 83702
Ada	Jill Jurries	200 W. Front St., Boise, ID 83702
Ada	Joanne Kibodeaux	200 W. Front St., Boise, ID 83702
Ada	Michael Lojek	200 W. Front St., Boise, ID 83702
Ada	Cathleen MacGregor Irby	200 W. Front St., Boise, ID 83702

Magistrate Judges (cont.)

County	Name	Address
Ada	David D. Manweiler	6300 W. Denton, Boise, ID 83704
Ada	Lynette McHenry	6300 W. Denton, Boise, ID 83704
Ada	Ransom Bailey	200 W. Front St., Boise, ID 83702
Ada	Michael Oths	200 W. Front St., Boise, ID 83702
Ada	Daniel Steckel	200 W. Front St., Boise, ID 83702
Ada	Annie McDevitt	200 W. Front St., Boise, ID 83702
Ada	Diane Walker	200 W. Front St., Boise, ID 83702
Ada	Thomas P. Watkins	200 W. Front St., Boise, ID 83702
Boise	Roger Cockerille	PO Box 126, Idaho City, ID 83631
Elmore	David C. Epis	150 S. 4th E., Mountain Home, ID 83647
Elmore	Theodore Fleming	150 S. 4th E., Mountain Home, ID 83647
Valley	Monty Berecz	PO Box 1350, Cascade, ID 83611

Fifth Judicial District

D1	T	001.0 J. A C
Blaine	Jennifer Haemmerle	201 2nd Ave. S., Ste. 106, Hailey, ID 83333
Camas	Daniel Dolan	PO Box 430, Fairfield, ID 83327
Cassia	Mick Hodges	1459 Overland Ave., Burley, ID 83318
Cassia	Blaine Cannon	1459 Overland Ave., Burley, ID 83318
Gooding	Casey U. Robinson	PO Box 477, Gooding, ID 83330
Jerome	Stacy Depew	233 W. Main St., Jerome, ID 83338
Jerome	John Lothspeich	233 W. Main St., Jerome, ID 83338
Lincoln	Mark A. Ingram	PO Drawer A, Shoshone, ID 83352
Minidoka	Rick Bollar	PO Box 368, Rupert, ID 83350
Twin Falls	Ben Harmer	PO Box 126, Twin Falls, ID 83303
Twin Falls	Calvin Campbell	PO Box 126, Twin Falls, ID 83303
Twin Falls	Thomas Kershaw	PO Box 126, Twin Falls, ID 83303

Sixth Judicial District

Bannock	Scott Axline	624 E. Center, Ste. 220, Pocatello, ID 83201
Bannock	Aaron Thompson	624 E. Center, Ste. 220, Pocatello, ID 83201
Bannock	Thomas W. Clark	624 E. Center, Ste. 220, Pocatello, ID 83201
Bannock	Bryan K. Murray	624 E. Center, Ste. 220, Pocatello, ID 83201
Bannock	Steven Thomsen	624 E. Center, Ste. 220, Pocatello, ID 83201
Bear Lake	R. Todd Garbett	PO Box 190, Paris, ID 83261
Caribou	David R. Kress	PO Box 775, Soda Springs, ID 83276
Franklin	Eric Hunn	39 W. Oneida, Preston, ID 83263
Oneida	David Hooste	10 Court St., Malad, ID 83252
Power	Paul Laggis	543 Bannock, American Falls, ID 83211

Seventh Judicial District

Bingham	Cleve B. Colson	501 N. Maple, #402, Blackfoot, ID 83221
Bingham	Scott H. Hansen	501 N. Maple, #402, Blackfoot, ID 83221
Bonneville	Steven A. Gardner	605 N. Capital Ave., Idaho Falls, ID 83402
Bonneville	Michelle Mallard	605 N. Capital Ave., Idaho Falls, ID 83402
Bonneville	L. Mark Riddoch	605 N. Capital Ave., Idaho Falls, ID 83402
Butte	Ralph Savage	PO Box 171, Arco, ID 83213
Clark	Kent Gauchay	605 N. Capital Ave., Idaho Falls, ID 83402
Custer	James Barrett, Jr.	PO Box 385, Challis, ID 83226

Magistrate Judges (cont.)

Fremont	Faren Eddins	151 W. 1st N., Rm. 15, St. Anthony, ID 83445
Jefferson	Robert Crowley	210 Courthouse Way, Ste. 120, Rigby, ID 83442
Lemhi	Andrew Woolf	206 Courthouse Dr., Salmon, ID 83467
Madison	Mark S. Rammell	PO Box 389, Rexburg, ID 83440
Teton	Jason Walker	89 N. Main St., Ste. 5, Driggs, ID 83422

Weiser Star Theater

Photo Courtesy of Idaho State Historical Society



County Government



Madison County Courthouse

Photo courtesy of Idaho State Historical Society

COUNTIES

The primary unit of local government in Idaho is the county. Counties are political subdivisions of the state and serve as an administrative arm of state government in providing services required by state law, such as law enforcement, welfare, and road maintenance. In addition, counties have, in recent years, tended to take on functions of a quasi-municipal character providing urban services such as planning and zoning, water supply and sewage disposal — functions that have traditionally been provided by incorporated cities.

The organization of county government is uniform throughout the state's fortyfour counties; however, this uniformity may change due to a 1994 constitutional amendment that allows for optional forms of county government. The legislature has developed enabling legislation that provides for the optional forms that are available to Idaho's counties. Citizens in the counties have the opportunity to decide whether they want to continue with the current form of government or change to another form.

For further information on Idaho counties, contact:

Idaho Association of Counties, 700 W. Washington PO Box 1623 Boise, ID 83701 Phone: (208)345-9126 Website: www.idcounties.org

COUNTY OFFICIALS

The County Clerk, Assessor, Prosecuting Attorney, Treasurer, Coroner and Sheriff are elected for four year terms. County Commissioners are elected for terms of two and four years with their terms being staggered.

CITIES

Cities are voluntarily organized and may be incorporated under the general laws of the state by the people living within their boundaries. Cities are not primarily an administrative arm of state government but are local units which, for the most part, perform functions that are exclusively local.

Since 1967, all incorporated places in the state are designated simply as "cities" with no further classification. The constitution authorizes the legislature to enact general laws that apply to all cities in the state. There are 200 incorporated cities in Idaho ranging in population from 185,787 in Boise to 10 at Warm River in Fremont County.

Three Idaho cities, Boise, Lewiston, and Bellevue were granted charters from the territorial legislature rather than incorporate under the general laws of the state which govern all other cities. Boise, in 1961, and Lewiston, in 1969, abandoned their charters and joined Idaho's other cities under the general law governing municipal corporations. Bellevue, located in Blaine County, remains the only city in the state with a territorial charter. The town does not operate under the State Municipal Code, and the state legislature must approve any changes to the charter including annexations.

Most Idaho cities operate under a mayor-council form of government, but all cities have the option to adopt a councilmanager plan (where a professionally trained city manager administers the dayto-day needs) if they so desire. Only three cities, Lewiston, Twin Falls and McCall, utilize the council-manager form. On June 26, 1985, residents of the city of Pocatello voted to change to a mayor-council form after nearly thirty-five years under a councilmanager system.

An extensive list of city officials may be obtained from: Association of Idaho Cities 3100 S. Vista Ave, Ste 310 Boise ID 83705 Phone: (208) 344-8594 Website: http://www.idahocities.org/


TAXING DISTRICTS

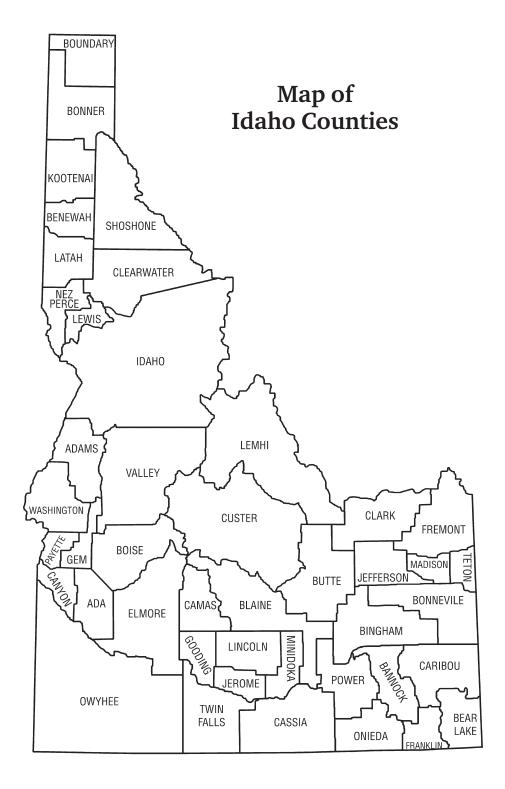
Other local units of government in Idaho include school districts, numerous road districts, cemetery districts, fire protection districts, irrigation districts, junior college districts and other singlepurpose taxing units. All of these units have

limited taxing powers but are required to certify their requirements to the county commissioners who must include these needs in the collections made by county tax collectors.

Bayhorse Ore Mill

Photo Courtesy of Idaho State Historical Society







ADA COUNTY

https://adacounty.id.gov

Established December 22, 1864 with its county seat at Boise. Named for Ada Riggs, the first white child born in the area and the daughter of H.C. Riggs, one of the founders of Boise and a member of the Idaho Territorial Legislature. Boise became the capital of Idaho in 1865.

County Seat: Boise Population: 456,859Address: 200 W. Front St. Area: 1,060 square miles Business Hours: 8:00 am to 5:00 pm

> Robert McQuade (R) Phil McGrane (R) Diana Lachiondo (D) Rick Visser (R) Kendra Kenyon (D) Dotti Owens (D) Jan M. Bennetts (R) Stephen Bartlett (R) Elizabeth "Beth" Mahn (R)

(208) 287-7200 (208) 287-6880 (208) 287-7000 (208) 287-7000 (208) 287-7000 (208) 287-5556 (208) 287-7700 (208) 577-3303 (208) 287-6800



Assessor Clerk Commissioner District 1 Commissioner District 2 Commissioner District 3 Coroner Prosecuting Attorney Sheriff Treasurer

ADAMS COUNTY

http://co.adams.id.us

Established March 3, 1911 with its county seat at Council. Named for John Adams, the second President of the United States. The Council valley was a meeting place for the Nez Perce and Shoshoni Indian tribes.

County Seat: Council Population: 4,147 Address: 201 Industrial Ave Area: 1,370 square miles Business Hours: 8:00 am to 5:00 pm

Stacey Swift Dreyer (R)	(208) 253-4110
Sherry Ward (R)	(208) 253-4561
Joe Iveson (R)	(208) 741-1273
Michael Paradis (R)	(208) 741-9214
Viki Purdy (R)	(208) 573-1134
Susan Warner (R)	(208) 253-3461
Christopher D. Boyd (R)	(208) 253-4141
Susan Warner (R)	(208) 253-3461
Christopher D. Boyd (R)	(208) 253-4141
Ryan Zollman (R)	(208) 253-4228
Christy Roach (R)	(208) 253-4123



BANNOCK COUNTY

https:///www.bannockcounty.us

Established March 6, 1893 from part of Bingham County, with its county seat at Pocatello. Named for the Bannack Indians, the first inhabitants of the area, whose name was spelled Bannock by early settlers.

County Seat: Pocatello Population: 85,269 Address: 624 E Center Area: 1,148 square miles Business Hours: 8:00 am to 5:00 pm

Assessor Clerk Commissioner District 1 Commissioner District 2 Commissioner District 3 Coroner Prosecuting Attorney Sheriff Treasurer

Sheri Davies (R) Jason C. Dixon (R) Ernie Moser (R) Steven Brown (R) Terrel N. Tovey (R) Ely Taysom (D) Stephen Herzog (D) Lorin Nielsen (D) Jennifer L. Clark (D)

(208) 236-7264 (208) 236-7358 (208) 236-7210 (208) 236-7210 (208) 236-7210 (208) 243-1328 (208) 236-7280 (208) 236-7116 (208) 236-7222



BEAR LAKE COUNTY www.bearlakecountv.info

Established January 5, 1875 with its county seat at Paris. Named for Bear Lake, which lies half in Idaho and half in Utah. In 1863 the first permanent settlement was at Paris, established by forty Mormon families who came in wagons, in ox carts and on foot over very difficult terrain from Cache Valley, Utah.

County Seat: Paris Population: 6,028 Address: 7 East Center Street Area: 1,050 square miles Business Hours: 8:30 am to 5:00 pm

Assessor	Heber Dunford (R)	(208) 945-2155
Clerk	Cindy Garner (R)	(208) 945-2212
Commissioner District 1	Bradley Jensen (R)	(208) 945-2678
Commissioner District 2	Rex Payne (R)	(208) 847-2050
Commissioner District 3	Vaughn Rasmussen (R)	(208) 847-3053
Coroner	Chad Walker (R)	(208) 885-9035
Prosecuting Attorney	Adam McKenzie (R)	(208) 945-2212
Sheriff	Bart Heslington (R)	(208) 945-2121
Treasurer	Tricia Poulsen (R)	(208) 945-2130



BENEWAH COUNTY

www.idaho.gov/counties/benewah

Established January 23, 1915, with its county seat at St. Maries, by an act of the state legislature from the southern part of Kootenai County. Named for a Coeur d'Alene Indian chief. Some settlement began after the completion of the Mullan Road in 1860, but most settlers came to the area after the discovery of gold near St. Maries in 1880.

County Seat: St. Maries Population: 9,184 Address: 701 W College Ave. Area: 776 square miles Business Hours: 9:00 am to 5:00 pm

Assessor Clerk Commissioner District 1 Commissioner District 2 Commissioner District 3 Coroner Prosecuting Attorney Sheriff Treasurer

Donna Spier (R) Deanna Bramblett (D) Jack Buell (D) Philip Lampert (R) Robert Short (R) Ronald Hodge (D) Brian Thie (R) David Resser (R) Sara Sexton (D) (208) 245-2821 (208) 245-3212 (208) 245-2234 (208) 245-2234 (208) 245-2234 (208) 245-2234 (208) 245-2611 (208) 245-2554 (208) 245-2555 (208) 245-2421



BINGHAM COUNTY

www.co.bingham.id.us

Established January 13, 1885, with its county seat at Blackfoot, from the east and north parts of Oneida County. Named by Territorial Governor William M. Bunn for his friend Henry Harrison Bingham, a Pennsylvania Congressman. Fremont County was carved out of Bingham in 1893, Bonneville in 1911, Power in 1913, and Butte in 1917.

County Seat: Blackfoot Population: 45,927 Address: 501 N. Maple Street Area: 2,183 square miles Business Hours: 8:00 am to 5:00 pm

Assessor Clerk Commissioner District 1 Commissioner District 2 Commissioner District 3 Coroner Prosecuting Attorney Sheriff Treasurer

Ronald Simmons (R)	(208) 782-3016
Pamela W. Eckhardt (R)	(208) 782-3160
Mark Bair (R)	(208) 782-3010
Whitney Manwaring (R)	(208) 782-3011
Jessica Lewis (R)	(208) 782-3013
Michael Gardner (R)	(208) 680-3698
Cleve Colson (R)	(208) 782-3101
Craig Rowland (R)	(208) 782-3047
Tanna Beal (R)	(208) 782-3092



BLAINE COUNTY www.co.blaine.id.us

Established March 5, 1895 with Hailey as the county seat. Named for James G. Blaine, U.S. Secretary of State (1889-1892) under President Benjamin Harrison. The area was first explored in 1818 by Donald MacKenzie.

County Seat: Hailey Population: 22,024 Address: 206 1st Avenue S. Area: 2,655 square miles Business Hours: 9:00 am to 5:00 pm

> Jim Williams D) JoLynn Drage (D) Dick Fosbury (D) Jacob Greenberg (D) Angenie McCleary (D) Russ Mikel (R) Jim Thomas (D) Steve Harkins (D) John David Davidson (D)

(208) 788-5535 (208) 788-5531 (208) 788-5500 (208) 788-5500 (208) 788-5500 (208) 578-1000 (208) 788-5545 (208) 788-5551 (208) 788-5530



BOISE COUNTY

www.boisecounty.us

Established February 4, 1864 with its county seat at Idaho City. Named for the Boise River, which was named by French-Canadian explorers and trappers for the great variety of trees growing along its banks. The Boise Basin, in which Idaho City lies, was one of the richest gold mining districts in the nation after the discovery of gold in 1862. At its peak in the 1860s and 1870s Idaho City was for a time the largest city in the Northwest. It was this great influx of people that led to the establishment of the Idaho Territory.

County Seat: Idaho City	Population:7,290
Address: 419 Main Street	Area: 1,908 square miles
Business Hours: 8:	00 am to 5:00 pm

Assessor Clerk Commissioner District 1 Commissioner District 2 Commissioner District 3 Coroner Prosecuting Attorney Sheriff Treasurer

Chris Juszczak (R) Mary Prisco (R) Roger Jackson (R) Alan Ward (R) Laura Baker (R) Pamela Garlock (R) Adam Strong (R) Jim Kaczmarek (R) Gina Turner (R) (208) 392-4415 (208) 392-4431 (208) 365-8228 (208) 965-7860 (208) 392-4411 (208) 392-4411 (208) 392-4411 (208) 392-4441



BONNER COUNTY

http://bonnercounty.us

Established February 21, 1907 with its county seat at Sandpoint. It was named for Edwin L. Bonner, who in 1864 established a ferry on the Kootenai River where the town of Bonners Ferry is located. The ferry became an important site in emigrant travel between Walla Walla to the placer and quartz mines in British Columbia.

County Seat: Sandpoint Population: 43,560 Address: 215 South First Ave. Area: 1,737 square miles Business Hours: 9:00 am to 5:00 pm

Assessor Clerk Commissioner District 1 Commissioner District 2 Commissioner District 3 Coroner Prosecuting Attorney Sheriff Treasurer Donna Gow (R) Michael Rosedale (R) Steven Bradshaw (R) Jeff Connolly (R) Dan McDonald (R) Robert Beers (R) Louis Marshall (R) Daryl Wheeler (R) Cheryl Piehl (R) (208) 255-3630 (208) 265-1437 (208) 265-1438 (208) 265-1438 (208) 265-1438 (208) 263-6714 (208) 263-6714 (208) 263-8417 (208) 265-1433



Assessor Clerk Commissioner District 1 Commissioner District 2 Commissioner District 3 Coroner Prosecuting Attorney Sheriff Treasurer

BONNEVILLE COUNTY www.co.bonneville.id.us

Established February 7, 1911 by the state legislature from the north and east parts of Bingham County. Named for Capt. B.L.E. Bonneville, of the U.S. Army, who explored throughout the Snake River area in the 1830s. A settlement developed at the site of the Eagle Rock ferry on the Snake River in 1864, this settlement was to be known as Idaho Falls after 1891.

County Seat: Idaho Falls Population: 114,595 Address: 605 N. Capital Ave. Area: 1,897 square miles Business Hours: 8:00 am to 5:00 pm

Blake Mueller (R)
Penny Manning (R)
Roger Christensen (R)
Dave Radford (R)
Bryon Reed (R)
Rick Taylor (R)
Daniel Clark (R)
Paul Wilde (R)
Mark Hansen (R)

(208) 529-1350 (208) 529-1350 (208) 529-1360 (208) 529-1360 (208) 529-1360 (208) 533-6999 (208) 529-1348 (208) 529-1375 (208) 529-1350



BOUNDARY COUNTY www.boundarycountyid.org

Established January 23, 1915 with its county seat at Bonners Ferry. It was so named because it borders Canada on the north, Washington on the west, and Montana on the east as well as Bonner County on the south.

County Seat: Bonners Ferry Population: 11,922 Address: 6452 Kootenai Street Area: 1,277 square miles Business Hours: 9:00 am to 5:00 pm

David Ryals (R)(208Glenda Poston (R)(208Wally Cossairt (R)(208Walt Kirby (R)(208Dan Dinning (R)(208Mick Mellett (D)(208John "Jack" Douglas (R)(208Dave Kramer (R)(208Sue Larson (R)(208

(208) 267-3301 (208) 267-0962 (208) 267-7723 (208) 267-7723 (208) 267-7723 (208) 267-2146 (208) 267-7545 (208) 267-3151 (208) 267-3291



Assessor Clerk Commissioner District 1 Commissioner District 2 Commissioner District 3 Coroner Prosecuting Attorney Sheriff Treasurer

BUTTE COUNTY www.buttecountvid.us

Established February 6, 1917 with its county seat at Arco. It was named for the buttes that rise from the Snake River plain and served as landmarks to trappers and pioneers who traveled through the area. The first white men in the region were thought to be Donald MacKenzie and his Northwest Fur Company trappers in 1818.

County Seat: Arco Population: 2,602 Address: 248 W. Grand Ave. Area: 2,237 square miles Business Hours: 9:00 am to 5:00 pm

> Laurie Gamett (R) (208) 527-8288 Shelly Blackner (R) (208) 527-3021 Wes Collins (R) (208) 527-3137 Rose Beverly (R) (208) 899-1747 Brian Harrell (R) (208) 767-3511 Tara Beard Parsons (208) 530-2005 Steve Stephens (R) (208) 527-3458 Dave Hansen (R) (208) 527-8553 Lori Beck (R) (208) 527-3047



CAMAS COUNTY http://camascounty.id.gov

Established February 6, 1917 with its county seat at Fairfield. Named for the lily-like plant found in this area with an edible bulb used as a staple food by Indians and as hog fodder by settlers.

County Seat: Fairfield Population: 1,102 Address: 501 Soldier Road Area: 1,077 square miles Business Hours: 8:30 am to 5:00 pm

Assessor Clerk Commissioner District 1 Commissioner District 2 Commissioner District 3 Coroner Prosecuting Attorney Sheriff Treasurer Lynn McGuire (R) Korri Blodgett (R) Galen Colter (R) Marshall Ralph (R) Travis Kramer (R) Wesley Walker (R) Matthew Pember (R) David Sanders (R) Gayle Bachtell (R) (208) 764-2370 (208) 764-2242 (208) 539-0011 (208) 721-0488 (208) 764-2242 (208) 764-2261 (208) 764-5054 (208) 764-2261 (208) 764-2126



CANYON COUNTY

www.canyoncounty.org

Established on March 7, 1891 with its county seat at Caldwell. Current sources attribute the name to the canyon of the Boise River near Caldwell. However, both John Rees and Vardis Fisher believed it named for the Snake River Canyon, which forms a natural boundary for the county. The Hudson's Bay Company established Fort Boise in 1834, near what is now Parma, but abandoned it in 1855. Emigrants traveled through Canyon County on the Oregon Trail.

County Seat: Caldwell	Population: 216,699
Address: 1115 Albany St.	Area: 603 square miles
Business Hours: 8:	00 am to 5:00 pm

Assessor Clerk Commissioner District 1 Commissioner District 2 Commissioner District 3 Coroner Prosecuting Attorney Sheriff Treasurer

Brian R. Stender (R) Chris Yamamoto (R) Leslie Van Beek (R) Tom Dale (R) Pam White (R) Jennifer Crawford (R) Bryan Taylor (R) Kieran Donahue (R) Tracie Lloyd (R) (208) 454-7431 (208) 454-7337 (208) 454-7507 (208) 454-7507 (208) 454-7503 (208) 454-7350 (208) 454-7391 (208) 454-7510 (208) 454-7358





CARIBOU COUNTY www.cariboucountv.us

Established February 11, 1919 with its county seat at Soda Springs, the last county in Idaho to be created. Named for the Caribou Mountains, which in turn are named for Cariboo Fairchild, who had taken part in the gold rush in the Cariboo region of British Columbia in 1860. He discovered gold in this region two years later. This area was on the routes of the earliest explorers, fur trappers and Oregon Trail emigrants. Thousands of emigrants passed through the present site of Soda Springs, so named for the many effervescent natural springs in the area.

County Seat: Soda Springs Population:7,034 Address: 159 S. Main Area: 1,799 square miles Business Hours: 9:00 am to 5:00 pm

> Aaron Cook (R) Denise Horslev (R) Phil Christensen (R) Bryce Somsen (R) Mark Mathews (R) F. Darrin Sims (R) S. Douglas Wood (R) Kelly Wells (R) Angie Mendehall (R)

(208) 547 - 4749(208) 547-4324 (208) 547-4324 (208) 547-2789 (208) 547-4324 (208) 547-3742 (208) 547-1930 (208) 547-2561 (208) 547-3726

CASSIA COUNTY

www.cassiacounty.org

Established February 20, 1879 with its county seat at Albion. The county boundaries were later reduced in 1913 by the creation of Twin Falls and Power counties. The county seat was changed to Burley on November 5, 1918. Named for Cassia Creek, which was named for one of two words: cajeaux, peasant French for raft; or James John Cazier, member of the LDS Church and of the Mormon Battalion, later a colorful captain of an emigrant train, whose name was corrupted to Cassia. Locally it is also believed that the name is derived from the name of a plant.

County Seat: Burley Address: 1459 Overland Rd. Business Hours: 8:30 am to 5:00 pm

Population: 23,664 Area: 2,577 square miles

Assessor Clerk Commissioner District 1 Commissioner District 2 Commissioner District 3 Coroner Prosecuting Attorney Sheriff Treasurer

Dwight Davis (R) Joseph Larsen (R) Leonard Beck (R) Bob Kunau (R) Kent Searle (R) Craig Rinehart (R) Doug Abenroth (R) Jay Heward (R) Laura Greener (R)

(208) 878-3540 (208) 878-4460 (208) 878-7302 (208) 878-7302 (208) 878-7302 (208) 431-0119 (208) 878-0419 (208) 878-9323 (208) 878-7202



CLARK COUNTY

www.clark-co.id.gov

Established February 1, 1919 with its county seat at Dubois. Named for Sam K. Clark, early settler on Medicine Lodge Creek who became the first state senator from Clark County. The city of Dubois was named for U.S. Senator Fred Dubois, a prominent Idaho political figure in early history.

County Seat: Dubois Population: 873 Address: 224 W Main Street Area: 1,764 square miles Business Hours: 9:00 am to 5:00 pm

Assessor Clerk Commissioner District 1 Commissioner District 2 Commissioner District 3 Coroner Prosecuting Attorney Sheriff Treasurer Carrie May (R) Judith Malonado (R) Nick Hillman (R) Gregory Shenton (R) Macoy Ward (R) Brenda Laird (R) Craig Simpson Bart May (R) Annete Zweifel (R) (208) 374-5404 (208) 374-5304 (208) 761-5165 (208) 374-5304 (208) 589-0969 (208) 351-8852 (208) 520-5622 (208) 374-5403 (208) 374-5455



CLEARWATER COUNTY www.clearwatercounty.org

Established in February 27, 1911 with its county seat at Orofino. Named for the Clearwater River whose name was translated from the Nez Perce term Koos-Koos-Kai-Kai, describing clear water. In 1805, Lewis and Clark followed an old Indian trail between the north and middle forks of the Clearwater River and met the Nez Perce near the present site of Weippe. Gold was first discovered by E.D. Pierce in 1860 and Pierce City, the oldest mining town in Idaho, came into existence.

County Seat: Orofino	Population: 8,546
Address: 150 Michigan Ave.	Area: 2,488 square miles
Business Hours: 8:0	0 am to 5:00 pm

Assessor Clerk Commissioner District 1 Commissioner District 2 Commissioner District 3 Coroner Prosecuting Attorney Sheriff Treasurer

Susan Spencer (R) Carrie Bird (D) Mike Ryan (R) John Smith (R) Rick Winkel (R) Rick Miller(R) E. Clayne Tyler (R) Chris Goetz (R) Dawn Erlewine (D) (208) 476-7042 (208) 476-5615 (208) 476-3615 (208) 476-3615 (208) 476-3615 (208) 476-3615 (208) 827-0119 (208) 476-5611 (208) 476-5213



CUSTER COUNTY www.co.custer.id.us

Established January 8, 1881 with its county seat at Challis. Named for the General Custer Mine, which was named in honor of General George Custer who died at the Battle of Little Bighorn. Its history begins with fur traders and pathfinders as early as 1824; later in the 1860s and 1870s prospectors and miners came. It contains portions of the Sawtooth, Salmon River, White Cloud, Pioneer, Lost River, and White Knob mountains and contains the highest peaks in the state.

County Seat: Challis Population: 4,172 Address: 801 E Main Ave Area: 4,938 square miles Business Hours: 8:00 am to 5:00 pm

Assessor Clerk Commissioner District 1 Commissioner District 2 Commissioner District 3 Coroner Prosecuting Attorney Sheriff Treasurer Jacquel Bruno (R)(200Lura Baker (R)(200Wayne Butts (R)(200Randy Corgatelli(R)(200Steve Smith (R)(200Chad Workman (R)(200Justin Oleson (R)(200Stuart "Stu" Lumpkin (R)(200Allicyn Latimer (R)(200

(208) 879-3302 (208) 879-2360 (208) 879-2432 (208) 879-2432 (208) 879-2360 (208) 390-2282 (208) 879-4383 (208) 879-2330



ELMORE COUNTY

https://elmorecounty.org

Established February 7, 1889 with its county seat at Rocky Bar. Named for the Ida Elmore Mines, the area's greatest silver and gold producer of the 1860s. The Oregon Trail crossed the Snake River at Three Island Crossing near Glenns Ferry. A station on the Overland Stage route, orginally named Rattlesnake, was moved to the railroad line and became Mountain Home. On February 4, 1891 the county seat was moved to Mountain Home.

County Seat: Mountain Home Population: 26,823 Address: 150 South 4th East, Ste. 5 Area: 3,103 sq. miles Business Hours: 9:00 am to 5:00 pm

Assessor Clerk Commissioner District 1 Commissioner District 2 Commissioner District 3 Coroner Prosecuting Attorney Sheriff Treasurer

Josh Dison (R)	(208) 587-2126
Shelley Essl (R)	(208) 587-2130
Franklin "Bud" Corbus (R)	
Wesley Wootan (R)	(208) 599-3131
Albert Hofer (R)	(208) 599-1620
Jerry Rost (R)	(208) 587-0612
Daniel Page (R)	(208) 587-2144
Mike Hollinshead (R)	(208) 587-3370
Amber Sloan (R)	(208) 587-2138



FRANKLIN COUNTY www.franklincountyidaho.org

Established January 30, 1913 with its county seat at Preston. Named for the first settlement in Idaho, Franklin, which in turn was named for Franklin Richards, an apostle of the Mormon church. The settlement began in Franklin county in 1860 with thirteen families.

County Seat: PrestonPopulation: 13,564Address: 39 W. OneidaArea: 667 square milesBusiness Hours: 9:00 am to 5:00 pm

Doug Wallis (R) Camille Larsen (R) Boyd Burbank (R) Robert Swainston (R) Dirk Bowles (R) Ron Smellie (R) Vic Pearson (R) David Fryar(R) Janet Kimpton (R) (208) 852-1091 (208) 852-1092 (208) 244-0639 (208) 339-0900 (208) 852-3724 (208) 852-0533 (208) 852-9119 (208) 221-1410 (208) 852-1095



Assessor Clerk Commissioner District 1 Commissioner District 2 Commissioner District 3 Coroner Prosecuting Attorney Sheriff Treasurer

FREMONT COUNTY

www.co.fremont.id.us

Established March 4, 1893 with its county seat at St. Anthony. Named for John C. Fremont, an explorer known as the "Pathfinder" who passed through the area in 1843. The first settlement in the county was Egin Bench in 1879.

County Seat: St. Anthony Population: 13,094 Address: 151 West 1st North Area: 1,894 square miles Business Hours: 9:00 am to 5:00 pm

	Barbara Hirschi (R)	(208) 624-7984
	Abbie Mace (R)	(208) 624-7332
	Bill Baxter (R)	(208) 624-4271
1	LeRoy "Lee" Miller (R)	(208) 624-4271
	Jordon Stoddard (R)	(208) 624-4271
	Brenda Dye (R)	(208) 390-5041
	Marcia Murdoch (R)	(208) 624-4418
	Len Humphries (R)	(208) 624-4482
	J'lene Cherry (R)	(208) 624-3361



GEM COUNTY www.gemcounty.org

Established March 19, 1915 with its county seat at Emmett. Named for the state nickname, "Gem State." Fur trappers were in the area as early as 1818 and Alexander Ross explored Squaw Creek in 1824. Prospectors and miners moved through the county in 1862 in route to the gold rush in the Boise Basin, and by the next year irrigation began along the Payette River.

County Seat: Emmett Address: 415 E. Main Stree Business Hours: 8:00 am to 5:00 pm

Population: 13,379 Area: 564 square miles

Assessor Clerk Commissioner District 1 Commissioner District 2 Commissioner District 3 Coroner Prosecuting Attorney Sheriff Treasurer

Hollie Ann Strong(R) Shelly Tilton (R) Bryan Elliott (R) Bill Butticci (R) Mark Rekow (R) John Buck (R) Erick Thomson (R) Charles "Chuck" Rolland (R) Megan Keene (R)

(208) 477-2010 (208) 365-4561 (208) 365-4561 (208) 447-2018 (208) 477-2017 (208) 369-1785 (208) 365-2106 (208) 365-3521 (208) 365-3272



GOODING COUNTY

www.goodingcounty.org

Established January 28, 1913 with its county seat at Gooding. Named for Frank R. Gooding, pioneer sheep rancher, early mayor of the city of Gooding, later Idaho governor and U.S. Senator. Mountain men and fur traders trapped the Malad River extensively in the early 1800s. Settlers came to the rich agricultural lands of the Hagerman Valley in the 1860s.

County Seat: Gooding Population: 15,124 Address: 624 Main Street Area: 733 square miles Business Hours: M-TH 7:30 am to 5:30 pm

Assessor Clerk Commissioner District 1 Commissioner District 2 Commissioner District 3 Coroner Prosecuting Attorney Sheriff Treasurer



IDAHO COUNTY www.idahocounty.org

Established February 4, 1864 by the First Idaho Territorial Legislature with its county seat at Florence. In 1861 it had been established as the third county of the Washington Territory. Named for the steamer *Idaho* that was launched June 9, 1860 on the Columbia River and served miners during the gold rush in north Idaho. In 1875 Mount Idaho was named the county seat, in 1902 the county seat was moved to Grangeville following a 10-year struggle between Grangeville and Mount Idaho.

County Seat: Grangeville Population: 16,369 Address: 320 W. Main, Ste. #23 Area: 8,503 square miles Business Hours: 9:00 am to 5:00 pm

Assessor
Clerk
Commissioner District 1
Commissioner District 2
Commissioner District 3
Coroner
Prosecuting Attorney
Sheriff
Treasurer

James Zehner (R)
Kathy Ackerman (R)
Skip Brandt (R)
Mark Frei (R)
Denis Duman (R)
Cody Funke (R)
Kirk MacGregor (R)
Doug Giddings (R)
Abbie Hudson (R)

(208) 983-2742 (208) 983-2751 (208) 983-2751 (208) 983-2751 (208) 983-2751 (208) 983-6066 (208) 983-0166 (208) 983-1100 (208) 983-2801



Assessor Clerk Commissioner District 1 Commissioner District 2 Commissioner District 3 Coroner Prosecuting Attorney Sheriff Treasurer

JEFFERSON COUNTY www.co.jefferson.id.us

Established February 18, 1913 with its county seat at Rigby. Named for Thomas Jefferson, third president of the United States. The first settlers were Mormons who constructed irrigation systems.

County Seat: Rigby Population: 28,446 Address: 210 Courthouse Way Area: 1,106 square miles Business Hours: 9:00 am to 5:00 pm

Jessica Roach (R)	(208) 745-9215
Colleen Casper Poole (R)	(208) 745-7756
Shayne Young (R)	(208) 745-9222
Scott Hancock (R)	(208) 745-9222
Roger Clark (R)	(208) 745-9222
LaVar Summers (R)	(208) 243-2044
Paul Butikofer (R)	(208) 745-5888
Steve Anderson (R)	(208) 745-9210
Kristine Lund (R)	(208) 745-9219



JEROME COUNTY www.jeromecountyid.us

Established February 8, 1919 with its county seat at Jerome. Three sources for the name are commonly given: Jerome Hill, one of the developers of North Side Irrigation Project; his grandson, Jerome Kuhn, Jr.; or his son-in-law, Jerome Kuhn. All were important to the growth of the county.

County Seat: Jerome Population: 23,627 Address: 300 N. Lincoln Area: 605 square miles Business Hours: 8:30 am to 5:00 pm

Assessor Clerk Commissioner District 1 Commissioner District 2 Commissioner District 3 Coroner Prosecuting Attorney Sheriff Treasurer Rick Haberman (R) Michelle Emerson (R) Ben Crouch (R) Charles Howell (R) John Crozier (R) Gerald Brant (R) Michael Seib (R) George Oppedyk R) Tevian Kober (R) (208) 644-2745 (208) 644-2704 (208) 644-2702 (208) 644-2701 (208) 644-2703 (208) 539-0341 (208) 644-2630 (208) 595-3300 (208) 644-2720



KOOTENAI COUNTY

www.kcgov.us

Established December 22, 1864 by the Second Territorial Legislature with Seneaquoteen, a trading post below Lake Pend Oreille, as the county seat. Rathdrum replaced Seneaquoteen as county seat in 1881 and Coeur d'Alene replaced Rathdrum in 1908. Named for the Kutenai Indians who inhabited the area when the white man arrived. The word is derived from the Kutenai word meaning "water people."

County Seat: Coeur d'Alene Population: 157,637 Address: 324 W. Garden Ave. Area: 1,310 square miles Business Hours: 9:00 am to 5:00 pm

Assessor Clerk Commissioner District 1 Commissioner District 2 Commissioner District 3 Coroner Prosecuting Attorney Sheriff Treasurer

Richard Houser (R)	(208) 446-1500
Jim Brannon (R)	(208) 446-1651
Bill Brooks (R)	(208) 446-1605
Chris Fillios (R)	(208) 446-1606
Leslie Duncan (R)	(208) 446-1604
Warren Keene (R)	(208) 446-2199
Barry McHugh (R)	(208) 446-1800
Ben Wolfinger (R)	(208) 446-1310
Steven Matheson (R)	(208) 446-1005



LATAH COUNTY

www.latah.id.us

This area was first formed as Lah-Toh County in 1864 with Coeur d'Alene as the county seat. In 1867 the name Lah-Toh was dropped when the area was placed in Nez Perce County. On May 14, 1888 the U.S. Congress created the county as we know it, the 16th Idaho county and the only Idaho county to be created by Congress. Named for Latah Creek, which drains the northwest corner. The name is NezPerce and means "the place of pine trees and pestle," because the Indians found stones here suitable for pulverizing camas roots, and also found shade under the pine trees in which to work.

County Seat: Moscow Population: 39,333 Address: 522 South Adams Area: 1,077 square miles Business Hours: 8:00 am to 5:00 pm

Assessor Clerk Commissioner District 1 Commissioner District 2 Commissioner District 3 Coroner Prosecuting Attorney Sheriff Treasurer



Assessor Clerk Commissioner District 1 **Commissioner District 2** Commissioner District 3 Coroner Prosecuting Attorney Sheriff Treasurer

Rod Wakefield (D) Henrianne K. Westberg (D) Kathie LaFortune (D) Tom Lamar (D) Dave McGraw (R) Catherine Mabbutt (D) Bill Thompson (D) Richard Skiles (R) BJ Swanson (R)

(208) 892-4571 (208) 883-2263 (208) 883-2272 (208) 883-7208 (208) 883-7208 (208) 883-4744 (208) 883-2246 (208) 882-2216 (208) 883-2253

LEMHI COUNTY

www.lemhicountyidaho.org

Established January 9, 1869 with its county seat at Salmon. Named for Fort Lemhi, the L.D.S. Salmon River Mission, which was named for King Lemhi in the Book of Mormon. Lewis and Clark were the first white men in this area.

County Seat: Salmon Population: 7,875 Address: 206 Courthouse Dr. Area: 4,571square miles Business Hours: 8:00 am to 5:00 pm

Jenny Rosin (R) Brenda Armstrong (R) Ken Miner (R) Richard "Rick" Snyder (R) Bret Barsalou (R) Mike Ernest (R) Paul Withers (R) Steve Penner (R)	(208) 742-1723 (208) 742-1667 (208) 756-2815 (208) 768-2714 (208) 742-1665 (208) 940-0760 (208) 756-2009 (208) 756-8980
Kammy Maughan (R)	(208) 756-2815



LEWIS COUNTY www.lewiscountyid.us

Established March 3, 1911 with its county seat at Nezperce. Named for Meriwether Lewis of the Lewis and Clark Expedition. The Nez Perce Indians made this area their home and knew no whites until the Lewis and Clark expedition, the expedition spent a month in the Clearwater River Valley near the town of Kamiah on its return from the Pacific Coast in May 1806.

County Seat: Nezperce Population: 3,853 Address: 510 Oak Street Area: 480 square miles Business Hours: 9:00 am to 5:00 pm

Assessor Clerk Commissioner District 1 Commissioner District 2 Commissioner District 3 Coroner Prosecuting Attorney Sheriff Treasurer Shelley Brian (D) Alesia "Lisa" Winner (D) Greg Johnson (R) Justin McLeod (R) Mike Ponozzo (R) Perry Larson (R) Zachary Pall (I) Jason Davis (R) Shelley Ponozzo (R)

(208) 937-2320 (208) 937-2661 (208) 937-2661 (208) 937-2661 (208) 937-2661 (208) 937-2447 (208) 937-2271 (208) 937-2447 (208) 937-2341



LINCOLN COUNTY

www.lincolncountyid.us

Established March 18, 1895 with its county seat at Shoshone. Lincoln was much larger originally, in 1913 Gooding and Minidoka took about half the original Lincoln County, after the creation of Jerome in 1919, Lincoln was left with only 1,206 square miles. Named for President Abraham Lincoln, the sixteenth president of the United States, under whose administration the Idaho Territory was established.

County Seat: Shoshone Population: 5,318 Address: 111 West B Street Area: 1,206 square miles Business Hours: 8:30 am to 5:00 pm

Assessor Clerk Commissioner District 1 Commissioner District 2 Commissioner District 3 Coroner Prosecuting Attorney Sheriff Treasurer

(208) 886-2161 (208) 886-7641 (208) 420-8857 (208) 886-7641 (208) 886-7641 (208) 886-7641 (208) 886-2454 (208) 886-2250 (208) 886-7681



MADISON COUNTY

www.co.madison.id.us

Established February 18, 1913 with its county seat at Rexburg. Named for President James Madison, the fourth president of the United States. First settlers in the county were Mormon families from Utah, who built the first irrigation system.

County Seat: Rexburg Population: 39,141 Address: 134 E Main Area: 473 square miles Business Hours: 9:00 am to 5:00 pm

> Shawn Boice (R) Kim Muir (R) Brent Mendenhall (R) Jon Weber (R) Todd Smith (R) Sam Butikofer (R) Sid Brown (R) Rick Henry (R) Sherry Arnold (R)

(208) 359-6200 (208) 359-6244 (208) 359-6200 (208) 390-6128 (208) 313-5035 (208) 496-4572 (208) 356-7768 (208) 372-5000 (208) 359-6264



MINIDOKA COUNTY www.minidoka.id.us

Established January 28, 1913 with its county seat at Rupert. Named directly for the first settlement, Minidoka, a railroad siding. The name is Indian, but the exact meaning is in dispute. Some believe that Minidoka means "well, spring" but there was not a source of water such as a well or spring until 1946. Others say the word is Shoshoni and means "broad expanse," because the broadest portion of the Snake River Plain lies here.

County Seat: Rupert Population: 20,616 Address: 715 East G Street Area: 762 square miles Business Hours: 8:30 am to 5:00 pm

Assessor Clerk Commissioner District 1 Commissioner District 2 Commissioner District 3 Coroner Prosecuting Attorney Sheriff Treasurer

Janice West (R)
Tonya Page (R)
Wayne Schenk (R)
Kent McClellan (R)
Sheryl Koyle (R)
Lucky Bourn (R)
Lance Stevenson (R)
Eric S. Snarr (R)
LaVonna Staker (R)

(208) 436-7181 (208) 436-7180 (208) 436-7180 (208) 878-9013 (208) 436-7180 (208) 300-0342 (208) 436-7187 (208) 434-2320

(208) 436-7188





Assessor Clerk Commissio Commissio Commissio Coroner Prosecutin Sheriff Treasurer

NEZ PERCE COUNTY www.co.nezperce.id.us

Established February 4, 1864 by the Idaho Territorial Legislature with its county seat at Lewiston. Named for the Nez Perce Indians who occupied the area before the white man. Previously established by the Territorial Legislature of Washington in 1861. This was one of the four original Idaho counties in 1863 from which all 44 have been carved. The present boundaries of Nez Perce County were set in 1911. Lewis and Clark were the first white men in the area in 1805. Lewiston served as the territorial capital for twenty-two months before the capital was moved to Boise.

County Seat: Lewiston Population: 40,385 Address: 1230 Main Street Area: 855 square miles Business Hours: 8:00 am to 5:00 pm

> Dan Anderson (D) Patty Weeks (D) Don Beck (R) Douglas Havens (R) Douglas Zenner (R) Joshua Hall (D) Justin Coleman (D) Joe Rodriguez (R) Barbara Fry (D)

(208) 799-3010 (208) 799-3020 (208) 799-3090 (208) 799-3090 (208) 799-3090 (208) 799-3074 (208) 799-3073 (208) 799-3131 (208) 799-3030

ONEIDA COUNTY

http://oneidacountvid.com/

Established January 22, 1864 with its county seat at Soda Springs. In 1866 it was moved to Malad City, because of its growth and its location on the stage coach line and freight road between Corinne, Utah, and the mines in Butte, Montana. Named for Lake Oneida, New York, the area from which most of the early settlers had emigrated.

County Seat: Malad Population: 4,427 Address: 10 Court Street Area: 1,202 square miles Business Hours: 9:00 to 5:00 pm

	Kathleen Atkinson (R)	(208) 766-4116
	Lon Colton (R)	(208) 766-4116
oner District 1	Bill Lewis (D)	(208) 970-1379
oner District 2	Bob Stokes (R)	(208) 766-4116
oner District 3	Bob Christophersen (R)	(208) 851-2503
	Brad Horsley (R)	(208) 317-5251
ng Attorney	Cody Brower (R)	(208) 766-2201
	Arne Jones (R)	(208) 766-2252
	Jan Edwards (R)	(208) 766-2962



OWYHEE COUNTY

www.owyheecounty.net

Established December 31, 1863 with its county seat at Ruby City. This was the first county to be established by the first Territorial Legislature. In 1867 the county seat was moved to Silver City and in 1934 to Murphy. Named for the river, mountains and mining area explored by Hawaiian fur trappers in 1819-1820. Hawaii and Owyhee are different spellings of the same word. Gold was discovered on Jordan Creek in 1863, and millions of dollars of gold and silver were taken from the Silver City region until the industry declined in the early 1900s.

County Seat: Murphy Population: 11,628 Address: 20381 State Hwy 78 Area: 7,666 square miles Business Hours: 8:30 am to 5:00 pm

Assessor Clerk Commissioner District 1 Commissioner District 2 Commissioner District 3 Coroner Prosecuting Attorney Sheriff Treasurer



Toni Gruenwald R) Angela Barkell (R) Jerry Hoagland (R) Kelly Aberasturi (R) Joe Merrick (R) Aaron Tines (R) Douglas Emery (R) Perry Grant (R) Annete Dygert (R) (208) 495-2817 (208) 495-2421 (208) 495-2421 (208) 495-2421 (208) 495-2421 (208) 495-2421 (208) 896-4266 (208) 495-1153 (208) 495-1154 (208) 495-1158

PAYETTE COUNTY

www.payettecounty.org

Established February 28, 1917 with its county seat at Payette. Named for the Payette River which was named for Francois Payette, a Canadian fur trapper and explorer with the North West Company, who came to this county in 1818. He was the first white man in the area and brought the first cattle. Boomerang, which was named for the log boom on the Payette river, was constructed as a railroad camp in 1883 and later changed its name to Payette.

County Seat: Payette	Population: 23,215			
Address: 1130 3rd Avenue N.	Area: 403 square miles			
Business Hours: 9:00 am to 5:00 pm				

Assessor Clerk Commissioner District 1 Commissioner District 2 Commissioner District 3 Coroner Prosecuting Attorney Sheriff Treasurer

Mark Harvey (R) Betty Dressen (R) Georgia Hanigan (R) Marc Shigeta (R) Reece Hrizuk (R) Keith Schuller (R) Ross Pittman (R) Charles "Chad" Huff (R) Donna Peterson (R) (208) 642-6012 (208) 642-6000 (208) 642-6000 (208) 642-6000 (208) 642-6000 (208) 642-6096 (208) 642-6006 (208) 642-6004



POWER COUNTY

www.co.power.id.us

Established on January 30, 1913 with its county seat at American Falls. Named for the American Falls Power Plant. American Falls was the first settlement in the county and was a frequent camping place on the Oregon Trail. It became a railroad station when the Oregon Short Line was built across southern Idaho.

County Seat: American Falls Address: 543 Bannock Ave. Business Hours: 9:00 am to 5:00 pm

Population:7,600 Area: 1,442 square miles

Assessor Clerk Commissioner District 1 Commissioner District 2 Commissioner District 3 Coroner Prosecuting Attorney Sheriff Treasurer

Mary Annen (D) Sharee Sprague (R) Ronald Funk (D) William "Bill" Lasley (R) Delane Anderson (R) Mark Rose (R) Anson Call (R) Jim "J.J." Jeffries (D) Deanna Curry (R)

(208) 226-7616 (208) 226-7611 (208) 339-2129 (208) 226-7610 (208) 317-6825(208) 226-2147 (208) 226-1230 (208) 226-2311 (208) 226-7614



SHOSHONE COUNTY

https://shoshonecounty.id.gov

Established February 4, 1864 with its county seat at Pierce. In 1885 the county seat was moved to Murray, in 1890 to Osburn, and finally to Wallace in 1893. The first organized unit of government within Idaho boundaries, created and named for the Shoshoni Indians in 1858 by the Washington Territorial Legislature as part of Washington, effective in 1861.

County Seat: Wallace Population: 12,542 Address: 700 Bank Street Area: 2,640 square miles Business Hours: 9:00 am to 5:00 pm

Assessor Clerk Commissioner District 1 Commissioner District 2 Commissioner District 3 Coroner Prosecuting Attorney Sheriff Treasurer

Jerry White (D) Tamie J. Eberhard (D)	(208) 752-1202 (208) 752-1264
Patrick "Mike" Fitzgerald (D)	(208) 752-3331
Jay Huber (D)	(208) 752-3331
John Hansen (D)	(208) 752-3331
Richard "Rick" Smith (D)	(208) 786-5121
Keisha L. Oxendine (D)	(208) 752-1106
Darrell "Mike" Gunderson (D)	(208) 556-1114
Ellen Masterson (D)	(208) 752-1261



TETON COUNTY www.tetoncountyidaho.gov

Established January 26, 1915, with its county seat at Driggs. It was named for the adjacent Teton mountains and valley. The valley was formerly known as Pierre's Hole where Indians held their councils and trappers met for their rendezvous.

County Seat: Driggs Population: 11,381 Address: 150 Courthouse Drive Area: 450 square miles Business Hours: 9:00 am to 5:00 pm

> Bonnie Beard (D) Kim Kelley (D) Cindy Riegel (D) Harley Wilcox (R) Bob Heneage (R) Timothy "Tim" Melcher (R) Billie Jean Siddoway Tony Liford (R) Beverly Palm (D)

(208) 354-3507 (208) 354-8771 (208) 354-8775 (208) 354-8771 (208) 354-8771 (208) 354-8770 (208) 354-2990 (208) 354-2323 (208) 354-2254



TWIN FALLS COUNTY www.twinfallscounty.org

Established February 21, 1907 with its county seat at Twin Falls. Named for the nearby waterfalls on the Snake River. A station line was established at Rock Creek in 1864 for the Ben Holladay Stage Line. The Twin Falls South Side project brought water to thousands of acres of arid land in 1904 and became one of the most successful of the Carey Act irrigation projects.

County Seat: Twin Falls Population: 83,124 Address: 425 Shoshone St. N Area: 1,957 square miles Business Hours: 8:00 am to 5:00 PM

Assessor Clerk Commissioner District 1 Commissioner District 2 Commissioner District 3 Coroner Prosecuting Attorney Sheriff Treasurer

Bradford Wills (R)	(208) 736-4009
Kristina Glascock (R)	(208) 736-4004
Brent Reinke (R)	(208) 736-4068
Don Hall (R)	(208) 736-4068
Jack Johnson (R)	(208) 736-4068
Gene Turley (R)	(208) 733-7610
Grant Loebs (R)	(208) 736-4020
Tom Carter (R)	(208) 736-4177
Becky Petersen (R)	(208) 736-4092



VALLEY COUNTY www.co.valley.id.us

Established February 26, 1917 with its county seat at Cascade. Named for the outstanding topographical feature of the area, Long Valley. Fur trappers were the first white men in the area but permanent settlement did not take place until the 1880s when livestock ranchers moved into Long Valley.

County Seat: Cascade Population: 10,687 Address: 219 N. Main Street Area: 3,733 square miles Business Hours: M-TH 7:30 am to 5:30 pm

Assessor Clerk Commissioner District 1 Commissioner District 2 Commissioner District 3 Coroner Prosecuting Attorney Sheriff Treasurer June Fullmer (R) Douglas Miller (R) Elting Hasbrouck (R) Gordon Cruickshank (R) Dave Bingaman (D) Scott Carver (R) Carol Brockmann (R) Patti Bolen (R) Gabe Stayton (R) (208) 382-7126 (208) 382-7102 (208) 382-7100 (208) 382-7100 (208) 382-7100 (208) 634-2220 (208) 382-7120 (208) 382-7150 (208) 382-7110



Assessor Clerk Commissioner District 1 Commissioner District 2 Commissioner District 3 Coroner Prosecuting Attorney Sheriff Treasurer

WASHINGTON COUNTY www.co.washington.id.us

Established February 20, 1879 with its county seat at Weiser. Named for George Washington, the first president of the United States. Donald MacKenzie was one of the first white men in the area in 1811. Settlers came in the 1860s after gold was discovered in the area.

County Seat: Weiser Population: 10,121 Address: 256 E. Court Street Area: 1,474 square miles Business Hours: 8:30 am to 5:00 pm

	Debbie Moxley-Potter (R) Donna Atwood (R)	(208) 414-2000 (208) 414-2019
:1	Lisa Collini (R)	(208) 414-2789
2	Nathan Marvin (R)	(208) 414-2789
: 3	Kirk Chandler (R)	(208) 414-2092
	Bowe Von Brethorst (R)	(208) 405-1347
	Delton Walker (R)	(208) 414-0390
	Matt Thomas (R)	(208) 414-2121
	Sabrina Young (R)	(208) 414-0324

Population numbers are a 2017 Census Bureau estimate.

Elections



Idaho Capitol Building

Photo courtesy of Idaho Tourism

Voter Qualifications and Registration

The requirements for voting in Idaho are as follows. An elector must be:

- 1. a citizen of the United States,
- 2. at least 18 years old,
- 3. must have resided in this state and in the county at least thirty (30) days next preceding the election at which he desires to vote and who is registered as required by law.

Where and When to Register:

- 1. With your County Clerk or precinct registrar except during a 24 day period immediately preceding an election.
- 2. Mail registration forms are available in various public offices and must be postmarked by the 25th day before an election.

- 3. Online Registration is available at IdahoVoters.gov. You must have a valid Idaho drivers Licens or Sate issued Identification card to register online.
- 4. Election day registration with proof of residency, accompanied by a photo I.D.
- 5. A person must re-register if one of the following occurs:a. A residence or name change.b. A registration is canceled by the County Clerk as provided by law.

Permanency of Registration:

Registration is on a semi-permanent basis. If a voter fails to vote at least once at an election during the four years following registration, that person's name is removed from the voter list, and reregistration is necessary.

General Election Registration and Turnout 1980 – 2018

Year	Voting Age Population	Registered Voters	Ballots Cast	% of Registration	% of Voting Age Population
1982	668,000	541,164	332,237	61.39%	49.74%
1984	686,000	582,196	421,935	72.47%	61.51%
1986	693,000	549,934	392,909	71.45%	56.70%
1988	701,000	572,430	421,213	73.58%	60.09%
1990	698,344	540,247	328,351	60.78%	47.02%
1992	740,000	611,121	491,725	80.46%	66.45%
1994	803,000	625,803	419,330	67.01%	52.22%
1996	858,000	700,430	508,030	72.53%	59.21%
1998	888,000	661,433	386,720	58.47%	43.55%
2000	921,000	728,085	516,647	70.96%	56.10%
2002	945,000	679,535	416,533	61.30%	44.08%
2004	996,000	798,015	612,786	76.79%	61.52%
2006	1,055,000	764,880	458,927	60.00%	43.50%
2008	1,092,000	863,538	667,499	77.30%	61.13%
2010	1,138,510	790,676	457,748	57.89%	40.21%
2012	1,156,869	896,234	666,290	74.34%	57.59%
2014	1,184,355	793,709	445,307	56.10%	37.59%
2016	1,203,384	936,529	710,877	75.91%	59.07%
2018	1,273,151	917,612	612,536	56.75%	48.11%

Source: Idaho Secretary of State, Elections Division.

Year	Candidate	Party	Electroral Vote	Percent of Idaho's Popular Vote
1892	James B. Weaver	Populist	3	54.20*
1896	William J. Bryan	Democrat	3	78.10*
1900	William J. Bryan	Democrat	3	51.00*
1904	Theodore Roosevelt	Republican	3	65.84
1908	William H. Taft	Republican	3	53.98
1912	Woodrow Wilson	Democrat	4	32.08**
1916	Woodrow Wilson	Democrat	4	52.04
1920	Warren G. Harding	Republican	4	65.6
1924	Calvin Coolidge	Republican	4	47.28**
1928	Herbert Hoover	Republican	4	64.22
1932	Franklin D. Roosevelt	Democrat	4	58.71
1936	Franklin D. Roosevelt	Democrat	4	62.95
1940	Franklin D. Roosevelt	Democrat	4	54.36
1944	Franklin D. Roosevelt	Democrat	4	51.55
1948	Harry S. Truman	Democrat	4	49.98**
1952	Dwight D. Eisenhower	Republican	4	65.42
1956	Dwight D. Eisenhower	Republican	4	61.2
1960	Richard M. Nixon	Republican	4	53.78*
1964	Lyndon B. Johnson	Democrat	4	50.92
1968	Richard M. Nixon	Republican	4	56.79
1972	Richard M. Nixon	Republican	4	64.24
1976	Gerald Ford	Republican	4	59.88*
1980	Ronald Reagan	Republican	4	66.45
1984	Ronald Reagan	Republican	4	72.36
1988	George Bush	Republican	4	62.08
1992	George Bush	Republican	4	42.03**
1996	Bob Dole	Republican	4	52.18
2000	George W. Bush	Republican	4	67.17
2004	George W. Bush	Republican	4	68.39
2008	John McCain	Republican	4	61.53*
2012	Mitt Romney	Republican	4	64.5 %*
2016	Donald J. Trump	Republican	4	59.2 %

Idaho Electoral Vote for President 1892 - 2016

* Received highest vote in Idaho but lost election nationwide.

** Percentages less than 50 are a result of three or more candidates on the ballot. Source: Idaho Secretary of State, Elections Division.

Sunshine Law

The Sunshine Law for Political Funds and Lobbyist Activity Disclosure, (Title 67, Chapter 66, *Idaho Code*), was enacted into law by an initiative in the 1974 general election by 78% voter approval. The law was effective upon the Governor's proclamation on November 27, 1974. Political candidates and committees are required to file periodic reports of their activities which disclose contributions and expenditures. The following tables are from records on file in the Secretary of State's office.

Contributions Received and Expenditures Made by Political Committees

Period Covered	Total No. Committees	*Receipts	Expenditures	Balance
Through 12/22/76	118	\$548,024.92	\$504,672.28	\$43,352.64
12/23/76-12/31/78	159	\$1,173,369.87	\$1,098,509.83	\$74,860.04
01/01/79-12/31/80	141	\$1,381,235.38	\$1,270,689.67	\$110,545.71
01/01/81-12/31/82	160	\$1,796,602.21	\$1,678,146.19	\$118,456.42
01/01/83-12/31/84	157	\$1,167,217.59	\$1,032,720.41	\$134,497.18
01/01/85-12/31/86	163	\$6,495,435.34	\$6,274,894.98	\$220,540.36
01/01/87-12/31/88	154	\$3,059,688.19	\$2,816,382.61	\$243,305.58
01/01/89-12/31/90	151	\$3,011,828.18	\$2,726,331.49	\$285,496.69
01/01/91-12/31/92	146	\$4,066,651.94	\$3,735,465.66	\$331,186.28
01/01/93-12/31/94	157	\$4,880,130.94	\$4,442,013.71	\$438,117.23
01/01/95-12/31/96	167	\$7,906,796.27	\$6,921,063.91	\$985,732.36
01/01/97-12/31/98	182	\$6,527,697.19	\$5,907,356.60	\$620,340.59
01/01/99-12/31/00	148	\$4,254,259.17	\$3,369,479.68	\$884,779.49
01/01/01-12/31/02	146	\$9,780,197.31	\$9,043,993.90	\$736,203.41
01/01/03-12/31/04	168	\$4,772,012.81	\$3,827,367.49	\$944,745.32
01/01/05-12/31/06	189	\$9,159,999.66	\$9,156,474.34	\$961,996.61
01/01/07-12/31/08	184	\$6,499,846.30	\$5,444,857.05	\$1,054,989.25
01/01/09-12/31/10	191	\$6,672,281.17	\$6,874,749.45	\$870,844.56
01/01/11-12/31/12	219	\$12,233,192.52	\$11,638,454.59	\$1,465,585.40
01/01/13-12/31/14	233	\$8,261,782.49	\$8,160,345.81	\$1,525,392.29
01/01/15-12/31/16	224	\$7,446,732.18	\$6,981,725.70	\$1,849,750.45
01/01/17-12/31/18	223	\$25,015,538.37	\$24,277,308.64	\$2,511,960.98

Aggregate totals of candidates and committees should not be combined since frequently an expenditure of one is a contribution to the other.

*Receipts include beginning balance for some committees.

Source: Idaho Secretary of State, Elections Division.

Contributions Received and Expenditures Made by Candidates

Period Covered	Total No. Committees	*Receipts	Expenditures	Balance
Through 12/22/76 245 state legislative candid	246 lates for primary a	\$393,424.24 nd general - 1 supreme	\$389,198.43 court judge candidate f	\$4,224.81 for primary
12/23/76-12/31/78	249	\$2,042,887.25	\$2,037,584.67	\$5,302.58
228 state legislative cand judge candidates for prir		ewide candidates for	primary and general -	- 2 supreme court
01/01/79-12/31/80	257	\$839,146.79	\$795,694.09	\$43,452.70
247 state legislative cand 8 statewide candidate	lidates for primary s not involved in a	v and general 2 sup n election.	reme court judge candi	dates for primary
01/01/81-12/31/82	252	\$2,680,273.36	\$2,635,715.63	\$44,557.73
233 state legislative cand intentions of being a stat	idates and 17 state ewide candidate b	ewide candidates for p ut did not file 1 sup	primary and general preme court judge cand	1 individual with idate for primary
01/01/83-12/31/84	280	\$1,250,992.46	\$1,144,343.30	\$106,649.16
267 state legislative can election 2 supreme cou	didates for primar ırt judges and 1 cc	y and general 10 ourt of appeals judge	statewide candidates 1 involved in the primar	iot involved in an y election.
01/01/85-12/31/86	315	\$4,081,178.00	\$3,954,376.87	\$126,801.13
256 state legislative cand judge candidates, 1 cour primary - 4 district judge	t of appeals judge	e candidate and 37 a	listrict judge candidat	- 2 supreme court es involved in the
01/01/87-12/31/88	254	\$1,860,575.41	\$1,626,400.67	\$234,174.74
233 state legislative can election - 1 supreme cou candidates not involved i	ırt judge and 1 co	n primary and gene ourt of appeals judge	ral elections and 12 n e involved in the prim	ot involved in an ary - 7 statewide
01/01/89-12/31/90	365	\$4,600,854.71	\$4,329,728.73	\$271,125.98
271 state legislative can election - 2 supreme cou involved in the primary - 2	didates involved i rt judges, 1 court 16 statewide candi	n primary and gene of appeals judge can dates for primary and	ral elections and 36 n didate and 37 district lgeneral and 2 not invol	ot involved in an judge candidates lved in an election.
01/01/91-12/31/92	280	\$2,533,055.81	\$2,251,302.33	\$281,753.48
227 state legislative can election. 2 supreme cou statewide candidates not	rt judges and 1 co	ourt of appeals judge	ral elections and 39 n e involved in the prime	ot involved in an ary election 11
01/01/93-12/31/94	304	\$7,267,866.44	\$6,918,809.85	\$349,056.59
201 state legislative can election - 1 supreme cou involved in the primary statewide candidates for	rt judge, 1 court (; 2 district judge	of appeals judge can candidates involved	didate and 36 district in primary and gene	judge candidates
01/01/95-12/31/96	304	\$2,849,902.56	\$2,449,188.99	\$400,713.57
238 state legislative can election - 2 supreme cour and judicial candidates r	t judges, 1 court of	f appeals judge involv	ral elections and 40 n ed in the primary elect	ot involved in an ion - 23 statewide

Contributions/Expenditures by Candidates (continued)

Period Covered	Total No. Committees	*Receipts	Expenditures	Balance			
01/01/97-12/31/98	3 319	\$4,890,723.89	\$4,447,551.62	\$443,172.27			
208 State legislative ca election - 2 supreme co candidates involved in t primary and general elec involved in primary and	ırt judge candidate he primary, 2 sup ctions, 1 supreme co	es, 1 court of appeals reme court judge and ourt judge not involve	s judge candidates an l 2 district court can d in an election - 30 sto	d 41 district judge didates involved in			
01/01/99-12/31/00	287	\$3,007,531.08	\$2,468,172.83	\$539,358.25			
231 state legislative can election - 2 supreme cour 2 supreme court and 2 d not involved in an electi	•t judge candidates, listrict judge candio	1 court of appeals cai	ndidate involved in th	e primary election,			
01/01/01-12/31/02	2 472	\$8,461,366.54	\$7,955,259.35	\$506,107.19			
325 state legislative can election - 3 supreme cour 1 court of appeals judge candidates involved in pr 7 statewide candidates s	rt judge candidates, candidate, 42 dist rimary and general	, 2 supreme court judg rict judge candidates ', 39 statewide candid	ge candidates not invo involved in the prima	olved in an election, ary, 4 district judge			
01/01/03-12/31/04	4 325	\$4,427,486.71	\$3,690,118.04	\$737,368.67			
236 state legislative can election - 2 supreme cou election, 1 supreme coun not involved in an electi	rt judge candidate. rt candidate, 1 cou	s, 1 court of appeals j rt of appeals judge co	iudge candidate invol Indidate and 5 distric	ved in the primary			
01/01/05-12/31/06	5 368	\$9,352,401.67	\$9,032,789.52	\$1,012,569.12			
226 state legislative can election - 1 supreme cou election and 1 court of c involved in the primary candidates involved in t	rt judge candidate ppeals judge candi 2 district judge ca	e, Î court of appeals j idate not involved in c indidates involved in	udge candidate invol an election - 40 distric the primary and gen	ved in the primary ct judge candidates eral - 31 statewide			
01/01/07-12/31/08	3 300	\$6,179,326.38	\$5,055,747.35	\$1,123,579.03			
223 state legislative can election; 4 supreme coun not involved in an electi	rt candidates, 1 cou	irt of appeals judge co	andidate and 2 distrie				
01/01/09-12/31/10) 378	\$7,392,576.25	\$7,355,132.85	\$1,161,694.92			
239 state legislative can. 3 supreme court candid in the primary; 1 supre not involved in an election	lates, 1 court of ap me court candidat	peals judge candidat te, 1 appeals court co	e; 39 district judge o Indidate and 1 distri	andidates involved ct judge candidate			
01/01/11-12/31/12	2 445	\$5,690,187.00	\$5,479,380.06	\$1,370,361.01			
318 state legislative can court of appeals judge co not involved in an elect reporting requirements	andidates, 8 statew tion, 115 previous	vide officeholders not candidates or office	involved in an electio	on, 2 district judges			
01/01/13-12/31/14	457	\$14,962,056.32	\$14,588,771.12	\$1,736,701.45			
232 State legislative car 1 court of appeals judge candidates; 133 previous by reaching a zero balar	e candidate; 51 dis scandidates or offic	trict judge candidate eholders who have not	s involved in the prin tterminated their repo	nary; 37 statewide			

Contributions/Expenditures by Candidates (continued)

	Total No.						
Period Covered	Committees	*Receipts	Expenditures	Balance			
01/01/15-12/31/16	412	\$6,045,234.23	\$5,617,487.59	\$2,149,820.96			
237 State legislative candidates involved in primary and general elections; 7 supreme court candidates, 1 court of appeals judge candidate; 51 district judge candidates involved in the primary; 11 statewide candidates; 156 previous candidates or officeholders who have not terminated their reporting requirements by reaching a zero balance and were not involved in an election.							
01/01/17-12/31/18	419	\$21,423,327.02	\$21,322,642.98	\$2,159,583.35			
243 State legislative candidates involved in primary and general elections; 1 supreme court candidates, 2 court of appeals judge candidate; 42 district judge candidates involved in the primary; 2 district judge candidates involved in the general; 33 statewide candidates; 131 previous candidates or officeholders who have not terminated their reporting requirements by reaching a zero balance and were not involved in an election.							

* Receipts include beginning balance for some candidates. Source: Idaho Secretary of State, Elections Division.

Fremont County Courthouse

Photo Courtesy of Idaho State Historical Society



Political Party Officials

Republican

Mailing Address: PO Box 2267, Boise 83701 Phone: (208) 343-6405 Web site: www.idgop.org Email: info@idgop.org

- Party Chair 1st Vice Chair 2nd Vice Chair Executive Director National Committeeman National Committeewoman Secretary Treasurer
- Raúl Labrador Jennifer Locke Bryan Smith Frank Terraferma Damond Watkins Cindy Siddoway Marla Lawson Tom Kealy

Democratic

Mailing Address: PO Box 445, Boise 83701 Phone: (208) 336-1815 Web site: www.idahodems.org Email: info@idahodems.org

- Chairman Vice Chair 1 Vice Chair 2 Executive Director (Acting) National Committeeman National Committeewoman
- Van Beechler Jesse Maldonado Deborah Silver Shelby Scott Jerry Shriner Susan Eastlake

Libertarian

Mailing Address: 1421 Dearborn Street, Caldwell 83605 Phone: (208) 459-1032 Web site: lpid.org Email: chair@lpid.org

> Chairman Vice Chair Treasurer Secretary

Rob Oates W. Scott Howard Cathy Smith Dwight Zitek

Constitution

Mailing Address: PO Box 186, Coeur d'Alene, ID 83816 Phone: (208) 906.8299 Web site: www.cpidaho.org Email: actingchairman@cpidaho.org

Chairman	F.W. Whitley
Vice Chair	Anthony Tomkins
Treasurer	Raymond J. Writz
Secretary	Jasmine Barrett

Source: Idaho Secretary of State, Elections Division.



Primary Election ~ Abstract of Votes May 15, 2018

UNITED STATES REPRESENTATIVE—DISTRICT 1

	DEM	DEM	DEM	REP	REP	REP	REP	REP	REP	REP	
	Cristina McNeil	Michael Smith	James Vandermaas	Russ Fulcher	Alex Gallegos	Nick Henderson	David H. Leroy	Luk Malek	Christy Perry	Michael Snyder	
Counties Ada Adams Bannock	5,841 120	945 36	1,400 24	12,947 297	1,096 12	319 11	5,652 171	3,172 80	2,783 107	1,973 84	
Bear Lake Benewah Bingham Blaine	267	102	62	514	32	49	88	92	79	154	
Boise Bonner Bonneville	172 1,117	24 252	30 393	521 2,980	50 220	33 306	293 345	126 1,510	139 571	144 1,572	
Boundary Butte	193	42	32	589	50	72	99	254	112	719	
Camas Canyon Caribou Cassia Clark	3,228	689	718	8,644	918	239	3,810	1,946	3,682	1,209	
Clearwater Custer Elmore Franklin	205	54	32	477	32	47	116	82	117	102	
Fremont Gem Gooding	299	50	78	1,303	100	59	675	287	304	326	
Idaho Jefferson Jerome	240	74	62	1,217	72	67	385	158	323	487	
Kootenai Latah Lemhi	3,257 1,681	745 327	656 334	7,191 1,213	440 103	431 103	817 381	4,631 291	934 338	1,652 500	
Lewis Lincoln Madison Minidoka	68	20	14	225	13	16	90	49	63	131	
Nez Perce Oneida	960	260	197	1,133	96	79	633	278	351	420	
Owyhee Payette Power	116 298	27 69	36 44	690 1,187	35 89	12 50	302 691	123 460	293 365	133 216	
Shoshone Teton Twin Falls	425	161	89	354	28	49	66	112	106	124	
Valley	454	62	90	456	48	33	437	255	269	156	
Washington	132	25	46	852	44	28	363	246	172	186	
TOTAL Plurality	19,073	3,964 14,736	4,337	42,790	3,478 27,376	2,003	15,414	14,152	11,108	10,288	
Percentage	69.7%	14.5%	15.8%	43.1%	3.5%	2.0%	15.5%	14.3%	11.2%	10.4%	

Primary Election ~ Abstract of Votes (cont.)

May 15, 2018

UNITED STATES REPRESENTATIVE—DISTRICT 2

	DEM	DEM	REP
Gunning	Peter Rickards	Aaron Swisher	Mike Simpson
Counties Ada Adams	4,988	11,078	14,334
Bannock Bear Lake Benewah	922 26	2,239 44	5,389 1,239
Bingham Blaine Boise	185 619	374 1,239	5,258 913
Bonner Bonneville Boundary	491	1,134	9,587
Butte Camas	16 6	18 9	583 169
Canyon Caribou Cassia Clark	15 69 4	33 63 8	1,052 2,986 172
Clearwater Custer Elmore Franklin	26 167 24	64 298 30	895 2,163 1,185
Fremont Gem	51	84	2,501
Gooding Idaho Jefferson	132 68	132 102	1,696 3,856
Jerome Kootenai Latah	132	129	1,896
Lemhi Lewis	45	106	1,078
Lincoln	28 54	42	594
Madison Minidoka Nez Perce	54 88	95 93	3,865 1,801
Oneida Owyhee	12	15	880
Payette Power Shochono	58	97	694
Shoshone Teton Twin Falls Valley	179 582	461 722	707 6,750
Washington TOTAL Plurality	8,987	18,709 9,722	72,243
Percentage	32.4%		100.0%

Primary Election ~ Abstract of Votes (cont.) May 15, 2018

SUPREME COURT JUSTICE

APPELIATE COURT JUDGE

To Succeed:	G. Richard Bevan	David W. Gratton	Jessica M. Lorello
	G. Richard	David W.	Jessica M.
Counties	Bevan	Gratton	Lorello
Ada	49,241	48,624	49,235
Adams	780	726	691
Bannock	8,611	8,522	8,569
Bear Lake	1,303	1,236	1,135
Benewah	1,150	912	851
Bingham	6,041	5,969	5,986
Blaine	2,612	2,578	2,618
Boise	1,221	1,097	1,054
Bonner	6,821	6,734	6,777
Bonneville	9,314	9,093	9,088
Boundary	1,605	1,591	1,609
Butte	627	560	526
Camas	207	184	172
Canyon	20,178	20,109	20,150
Caribou	1,063	1,034	964
Cassia	3,262	3,203	3,197
Clark	168	154	135
Clearwater	1,095	1,064	1,058
Custer	1,017	924	877
Elmore	2,532	2,462	2,457
Franklin	1,167	1,134	1,103
Fremont	2,757	2,719	2,714
Gem	2,774	2,771	2,724
Gooding	2,113	2,058	2,043
Idaho	2,546	2,345	2,120
Jefferson	3,931	3,850	3,791
Jerome	2,258	2,201	2,203
Kootenai	16,597	16,720	16,800
Latah	4,340	4,282	4,270
Lemhi	1,139	1,114	1,092
Lewis	639	564	537
Lincoln	667	641	625
Madison Minidoka	3,951 2,011	3,966 1,969	3,949 1,985
Nez Perce	3,764	3,692	3,684
Oneida	5,704 917	895	902
Owyhee	1,531	1,406	1,279
Payette	2,917	2,891	2,912
Power	822	801	818
Shoshone	1,277	1,264	1,263
Teton	1,239	1,212	1,203
Twin Falls	8,560	7,976	7,924
Valley	1,765	1,750	1,763
Washington	1,786	1,662	1,535
TOTAL	190,316	186,659	186,406
Plurality	1,0,010	100,007	100,100
Percentage	100.0%	100.0%	100.0%
Ũ			


Primary Election ~ Abstract of Votes (cont.) May 15, 2018 VOTING STATISTICS

Counties	Total Number of Registered Voters at Cutoff	Number Election Day Registrants	Total Number of Registered Voters	Ballots Cast	% of Registered Voters That Voted
Ada	232,395	6,673	239,068	78,796	33.0%
Adams	2,448	56	2,504	1,078	43.1%
Bannock	39,856	481	40,337	10,672	26.46%
Bear Lake	3,289	57	3,346	1,530	45.7%
Benewah	4,999	51	5,050	1,726	34.2%
Bingham	18,893	451	19,344	7,619	39.4%
Blaine	12,553	218	12,771	3,922	30.7%
Boise	4,514	108	4,622	1,765	38.19%
Bonner	24,543	393	24,936	11,100	44.5%
Bonneville	50,896	808	51,704	14,730	28.49%
Boundary	6,023	80	6,103	2,432	39.85%
Butte	1,553	50	1,603	766	47.8%
Camas	662	19	681	250 27,268	36.71% 31.29%
Canyon Caribou	84,827 3,596	2,313 60	87,140 3,656	1,308	35.8%
Cassia	9,190	212	9,402	3,820	40.63%
Clark	362	39	401	218	54.36%
Clearwater	4,323	30	4,353	1,511	34.71%
Custer	2,740	85	2,825	1,430	50.6%
Elmore	9,947	148	10,095	3,270	32.39%
Franklin	6,089	50	6,139	1,409	22.95%
Fremont	6,540	210	6,750	3,136	46.46%
Gem	9,285	234	9,519	3,743	39.32%
Gooding	6,022	135	6,157	2,610	42.39%
Idaho	9,507	107	9,614	3,532	36.74%
Jefferson	12,966	256	13,222	5,124	38.75%
Jerome	7,796	200	7,996	2,707	33.9%
Kootenai	76,980	1,324	78,304	22,705	29.0%
Latah Lemhi	21,524	379 35	21,903	6,286	28.70% 32.17%
Lewis	4,724 1,999	45	4,759 2,044	1,531 1,112	54.4%
Lincoln	2,087	97	2,184	844	38.6%
Madison	18,067	472	18,539	5,009	27.02%
Minidoka	7,655	99	7,754	2,420	31.21%
Nez Perce	20,845	169	21,014	4,920	23.41%
Oneida	2,472	57	2,529	1,152	45.55%
Owyhee	4,778	172	4,950	2,107	42.57%
Payette	10,533	222	10,755	3,752	34.89%
Power	3,249	44	3,293	1,012	30.7%
Shoshone	6,300	69	6,369	1,893	29.72%
Teton	5,956	79	6,035	1,874	31.1%
Twin Falls	34,332	867	35,199	10,572	30.03%
Valley	6,164	182	6,346	2,574	40.56%
Washington TOTAL	5,062	109	5,171	2,232	43.16% 32.60%
IUIAL	808,541	17,945	826,486	269,467	52.00%



Union Pacific Mainline Depot

Photo Courtesy of Jeff Harvey



Guffey Bridge

Photo Courtesy of Laura Weston



General Election ~ Abstract of Votes

November 6, 2018

UNITED STATES REPRESENTATIVE—DISTRICT 1

	IND Gordon Counsil	IND Paul Farmer	IND Natalie M		LIB W. Scott Howard	DEM Cristina McNeil	CON Pro- Life	IND Michael J
Counties	Counsii	Farmer	Fleming	Fuicher	Howard	wicheli	Life	Rath (W/I)
Ada	286	1,210	1,882	56,449	1,831	30,372	854	38
Adams	7	46	40	1,291	33	427	12	0
Bannock	,			_,_,_		,		-
Bear Lake								
Benewah	18	58	71	2,471	61	894	41	1
Bingham				,				
Blaine								
Boise	19	93	65	2,346	68	800	36	0
Bonner	42	191	303	11,067	365	6,061	188	4
Bonneville								
Boundary	5	58	75	3,005	62	929	60	0
Butte								
Camas								
Canyon	210	1,178	1,249	40,512	1,115	17,690	713	25
Caribou								
Cassia								
Clark								
Clearwater	10	46	67	2,188	43	710	24	0
Custer								
Elmore								
Franklin								
Fremont		100	150	- 1 - 0	0.5	1.015		
Gem	30	133	158	5,173	85	1,315	90	3
Gooding	23	101	05	F 101	101	1.076	70	
Idaho	23	131	95	5,191	101	1,276	72	0
Jefferson Jerome								
Kootenai	148	385	993	36,669	810	16,665	504	6
Latah	71	197	316	6,307	317	8,177	151	2
Lemhi	/1	197	510	0,307	517	0,177	151	2
Lewis	5	31	24	1,006	21	266	11	0
Lincoln	5	51	21	1,000		200		Ū
Madison								
Minidoka								
Nez Perce	52	224	370	8,225	206	4,930	160	0
Oneida				-, -		.,		
Owyhee	22	66	62	2,586	37	599	30	0
Payette	49	143	134	5,464	102	1,471	95	3
Power								
Shoshone	23	111	119	2,328	50	1,427	72	0
Teton								
Twin Falls								
Valley	19	112	103	2,608	70	2,123	46	9
Washington	15	66	62	2,833	58	790	22	0
TOTAL	1,054	4,479		197,719	5,435	96,922	3,181	91
Plurality				100,797				
Percentage	0.33%	1.42%	1.96%	62.75%	1.73%	30.76%	1.01%	0.03%
I								I I



General Election ~ Abstract of Votes (cont.) November 6, 2018

	PROI	PONE	PROP TWO		
	Historical Horse		Medicaid Expansion		
	Ra	cing			
Counties	YES	NO	YES	NO	
Ada	97,835	91,405	131,918	57,475	
Adams	1,074	804	1,126	739	
Bannock	13,632	15,412	19,239	9,884	
Bear Lake	863	1,291	1,104	1,042	
Benewah	1,834	1,934	1,783	1,935	
Bingham	5,411	7,853	6,905	6,290	
Blaine	4,228	6,050	8,348	2,098	
Boise	1,985	1,553	1,937	1,526	
Bonner	6,555	11,877	9,867	8,717	
Bonneville	14,495	20,714	20,243	15,030	
Boundary	1,524	2,715	1,935	2,313	
Butte	571	465	549	490	
Camas	301	238	311	226	
Canyon	32,560	30,838	35,973	27,321	
Caribou	1,007	1,242	1,240	1,009	
Cassia	2,442	3,736	3,037	3,145	
Clark	127	124	137	113	
Clearwater	1,360	1,787	1,686	1,480	
Custer	1,266	884	1,070	1,068	
Elmore	3,884	3,093	4,081	2,894	
Franklin	1,465	2,344	1,603	2,199	
Fremont	1,896	2,899	2,299	2,490	
Gem	4,188	2,931	3,743	3,356	
Gooding	2,276	2,154	2,445	1,969	
Idaho	2,933	4,080	2,933	4,101	
Jefferson	3,263	5,520	3,589	5,176	
Jerome	2,639	2,748	3,073	2,321	
Kootenai	19,823	36,281	28,374	27,875	
Latah	5,156	10,573	11,269	4,661	
Lemhi	1,849	1,599	1,960	1,496	
Lewis	550	841	718	669	
Lincoln	738	716	919	534	
Madison	2,005	6,848	4,086	4,761	
Minidoka	2,378	2,762	2,688	2,453	
Nez Perce	6,184	8,215	9,138	5,315	
Oneida	685	855	735	804	
Owyhee	2,148	1,291	1,751	1,654	
Payette	4,329	3,232	4,262	3,272	
Power	1,259	1,024	1,306	878	
Shoshone	2,115	2,138	2,473	1,772	
Teton	1,859	2,841	3,396	1,368	
Twin Falls	10,731	13,721	14,205	10,225	
Valley	2,563	2,594	3,488	1,694	
Washington	2,226	1,702	2,165	1,729	
TOTAL	278,212	323,924	365,107	237,567	
Plurality		45,712	127,540		
Percentage	46.20%	53.80%	60.58%	39.42%	

General Election ~ Abstract of Votes (cont.) November 6, 2018


VOTING STATISTICS

Counties	Total Number of Registered Voters at Cutoff	Number Election Day Registrants	Total Number of Registered Voters	Number of Ballots Cast % of Registered	Voters That Voted
Ada	245,903	28,363	274,266	192,303	70.12%
Adams	2,594	178	2,772	1,917	69.16%
Bannock	41,509	3,995	45,504	29,444	64.71%
Bear Lake	3,331	145	3,476	2,193	63.09%
Benewah	5,153	225	5,378	3,943	73.32%
Bingham	19,503	1,511	21,014	13,443	63.97%
Blaine	13,011	849	13,860	10,586	76.38%
Boise	4,662	359	5,021	3,514	69.99%
Bonner	25,471	1,410	26,881	18,853	70.14%
Bonneville	51,682	4,548	56,230	35,718	63.52%
Boundary	6,160	275	6,435	4,334	67.35%
Butte	1,484	75	1,559	1,048	67.22%
Camas	689	51	740	544	73.51%
Canyon	89,114	9,907	99,021	64,247	64.88%
Caribou	3,630	179	3,809	2,290	60.12%
Cassia	9,349	663	10,012	6,244	62.37%
Clark	386	24	410	259	63.17%
Clearwater	4,441	213	4,654	3,232	69.45%
Custer	2,826	153	2,979	2,183	73.28%
Elmore	10,362	790	11,152	7,098	63.65%
Franklin	6,158	368	6,526	3,903	59.81%
Fremont	6,663	526	7,189	4,832	67.21%
Gem	9,504	860	10,364	7,216	69.63%
Gooding	6,183	370	6,553	4,469	68.20%
Idaho	9,727	416	10,143	7,130	70.29%
Jefferson	13,472	684	14,156	8,877	62.71%
Jerome	8,002	690	8,692	5,498	63.25%
Kootenai	77,986	6,117	84,103	57,232	68.05%
Latah	22,699	2,743	25,442	16,174	63.57%
Lemhi	4,811	151	4,962	3,505	70.64%
Lewis	2,032	137	2,166	1,409	65.05%
Lincoln	2,112	95	2,207	1,496	67.78%
Madison	18,343	1,693	20,036	8,923	44.53%
Minidoka	7,726	647	8,373	5,220	62.34%
Nez Perce	21,533	1,604	23,137	14,681	63.45%
Oneida	2,461	125	2,586	1,554	60.09%
Owyhee	4,926	396	5,247	3,478	66.29%
Pavette	10,991	898	11,889	7,678	64.58%
Power	3,304	216	3,520	2,224	63.18%
Shoshone	6,496	364	6,860	4,344	63.32%
Teton	6,174	572	6,746	5,111	75.76%
Twin Falls	35,071	3,829	38,900	24,888	63.98%
Valley	6,567	452	7,019	5,265	75.01%
Washington	5,205	418	5,623	4,036	71.78%
TOTAL	839,406	78,284	917,612	612,536	66.75%
		-		-	



Ririe Pegram Truss Railroad Bridge

Photo Courtesy of Idaho State Historical Society



Shoshone Union Pacific Depot

Photo Courtesy of Idaho State Historical Society

Education



Idaho State University

Photo courtesy of Idaho State University

Education in Idaho

Idaho's State Department of Education was organized in 1891, the first year of Idaho's statehood. The first State Superintendent of Public Instruction, Joseph Harroun, was assisted by one staff member and a part-time secretary as he met his statutory responsibilities for summarizing reports from county school superintendents, awarding certificates to qualified teachers, preparing lists of acceptable textbooks, preparing courses of study for the schools, and presiding over meetings of the State Board of Education.

In 1911, Governor James H. Hawley proposed a reorganization of the state's educational system into a form similar to today's structure - that is, a single State Board of Education responsible for the general supervision of Idaho's educational institutions and public school system. The board was comprised originally of six members, five appointed by the governor to a 5-year term, and the elected Superintendent of Public Instruction (membership was later increased to seven appointed members). The enabling legislation, passed in 1913, also established a Commissioner of Education to serve as an advisor to the board and to work with both public school administrators and the state's higher education institutions.

In time, however, it became evident that there was duplication between the Commissioner of Education, appointed by the State Board of Education, and the elected Superintendent of Public Instruction, who served as a member of the board. Thus, in 1933, the Idaho Legislature eliminated the Commissioner of Education and named the State Superintendent of Public Instruction as the executive secretary of the State Board of Education, with the superintendent's staff located in the State Department of Education. The 1947 Idaho Legislature set the framework for today's system of educational governance in Idaho. Among the 30 educational measures enacted during the session was the official establishment of a State Department of Education with responsibility in a variety of areas: the school lunch program, school transportation, teacher certification, curriculum development, and other public school concerns. The department's eight staff members handled the work.

Today the Idaho State Department of Education is organized into programs. The programs within the State Department of Education work closely together to ensure the needs of all Idaho students are being met. Here is an example of some of the programs:

Child Nutrition monitors the National School Lunch Program, Breakfast, USDA Foods, Summer Food, Child and Adult Food, After School and At Risk Programs.

Content and Curriculum includes the Content Areas and Instructional Services.

Elementary and Secondary Education includes all Elementary and Secondary Education Act program funding and assistance to schools.

School Support and Advanced Opportunities includes Safe and Drug Free Schools Program, School Health, Advanced Opportunities, GEAR UP, Suicide Prevention, 21st Century Community Learning Centers, Driver Education and Indian Education.

Public School Finance distributes the public school state appropriation.

School Choice includes Charter School, AlternativeSchool and HomeSchool support..

Source: State Department of Education

Idaho's Endowment Trusts

When Idaho became a state in 1890, the Admission's Act granted the new state about 3 million acres of federal lands for public school support (sections 16 and 36 of every township) and another 650 thousand acres for support of eight other endowment beneficiaries. The State Constitution placed the management of these lands into the hands of the fivemember State Board of Land Commissioners composed of the Governor, Secretary of State, Attorney General, State Controller and Superintendent of Public Instruction. The Constitution gave the State Treasurer the responsibility for management of the financial assets generated by the endowment lands

In 1905, the Legislature created the Department of Lands to support the Land Board. Over the years the board sold and exchanged properties so that about 2.1 million acres of public school endowment lands remain and about 350,000 acres of the other eight beneficiaries land remain. In addition to land sales and mineral revenue, the Land Board chose to deposit timber sale revenue into the permanent endowment. It chose to place lease revenues into the income funds for annual distribution along with the earnings from the permanent funds.

In 1969, the Legislature created an Endowment Fund Investment Board (EFIB) to manage the financial assets.

Institution	Idaho Land Grants	Remaining Acres 6/13	Percent Remain	Percent of Total		
Public Schools	2,982,683	2,076,829	69.5%	84.9%		
Agricultural College	90,000	33,526	37.3%	1.4%		
Charitable Institutions	150,000	77,241	51.5%	3.2%		
Normal School	100,000	59,639	59.6%	2.4%		
Penitentiary	50,000	28,915	57.8%	1.2%		
School of Science	100,000	75,497	75.5%	3.1%		
Mental Hospital	50,000	31,376	62.8%	1.3%		
University of Idaho*	96,080	55,094	57.3%	2.3%		
Capitol Endowment	32,000	7,283	22.8%	0.3%		
Total	3,650,763	2,445,400	67.0%	100.0%		
* Includes 46,080 acres granted Feb. 18, 1881 to University of Idaho						

• Public school endowment lands comprise 85% of the total endowment lands.

• Sixty-seven percent of original or exchanged endowment lands remain.

Source: Idaho Fiscal Facts 2018: A Legislator's Handbook of Facts, Figures, & Trends

Universities

Boise State University

President: Dr. Marlene Tromp Boise, ID 83725 (208) 426-1000 www.boisestate.edu Degrees: 11 doctorate, 66 master's, 91 undergraduate, 29 graduate certificate



Boise State University

Boise State University is a public, metropolitan research university of distinction offering an array of undergraduate and graduate degrees and experiences that foster student success, lifelong learning, community engagement, innovation and creativity. Research and creative activity advance new knowledge and benefit students, the community, state and nation. With its exceptional faculty, staff and student body, and its location in the heart of a thriving metropolitan area, the university is an engine that drives the Idaho economy, providing significant return on public investment.

Boise State's 25,540 students represent Idaho, the nation and the world. Students can choose from academic programs in eight colleges—Arts and Sciences, Business and Economics, Education, Engineering, Health Sciences, School of Public Service, Innovation and Design, and Graduate

Photo courtesy of Boise State University

Studies. In addition, classroom learning can be enhanced by interning with the State Legislature, government agencies, or one of the many private businesses or industries in the area. Students also have the opportunity to study abroad in more than 50 countries.

Faculty members are dedicated to excellence in teaching, research and creative activity. Undergraduate and graduate students have the opportunity to work alongside and study under some of the West's most respected scientists, artists, researchers and educators across disciplines. This hands-on experience both enhances and expands students' education and prepares them for future careers in arts, humanities, health care, science, technology and more.

Boise State scientists are engaged in world-class studies both on campus and around the globe in areas such as NASA astronaut teaching, geosciences; sensors; materials science; energy, health and public policy; and creative writing. Emerging research strengths include resource economics; ecological biology; computerscience; STEMeducation (science, technology, engineering and math); and biomolecular sciences studies aimed at identifying, preventing, eradicating and treating diseases such as Cancer, Alzheimer's and Parkinson's.

The campus boasts several state-of-theart facilities, including the Micron Business and Economics Building, the Environmental Research Building, the Interactive Learning Center and the Norco Building that houses the School of Nursing and University Health Services. Campus life offers adventure and activity as more than 200 student organizations and a beautiful Student Recreation Center provide opportunities for both individual development and fun.

The university's main entertainment venues include the Special Events Center, Albertsons Stadium, Taco Bell Arena and the Morrison Center for the Performing Arts. More than one million visitors come to campus annually for Nobel and Pulitzer Prize-winning speakers, Bronco football, cultural festivals, the Martin Luther King Jr. Human Rights Celebration and other signature events.

Idaho State University

President: Kevin Satterlee Pocatello, ID 83202 (208) 282-3440 www.isu.edu Degrees: Career and Technical, Associate, Baccalaureate, Master's and Doctoral

<image>

Idaho State University

Idaho State University has served the citizens of Idaho since 1901, when the institution was first established as the Academy of Idaho. Renamed the Idaho Technical Institute in 1915 and reorganized as the Southern Branch of the University of

Photo courtesy of Idaho State University

Idaho in 1927, it was established as Idaho State College in 1947. By action of the 37th Idaho Legislature, the institution became Idaho State University on July 1, 1963.

On January 18, 2011 the prestigious Carnegie Foundation has designated Idaho State University as a research university, a classification enjoyed by less than 1080f the nation's more than 4,663 universities.

Today, ISU enrolls nearly 12,000 students each semester in more than 250 top-flight certificate and degree programs in the colleges of Arts & Letters, Business, Education, Science & Engineering, Technology, the Division of Health Sciences and the Graduate School. Credits awarded by ISU are accepted at all recognized colleges and universities in the United States.

Idaho State University is the state's designated leader for education in the health professions and trains healthcare professionals in fields ranging from dental hygiene and dietetics to nursing, pharmacy, physical therapy, physician assistants and radiology, as well as offering residencies in dentistry, pharmacy, and physicians specializing in family practice. The Pocatello Family Medicine clinic operates in conjunction with Health West, and offers resident physicians and other health care students professional opportunities for clinical experience.

ISU enrolls more than 2,000 students each semester in 46 master's and 13 doctoral programs, including doctor of pharmacy, doctor of physical therapy, doctor of audiology, doctor of philosophy, doctor of education and doctor of arts degrees. ISU pioneered the doctor of arts degree, which emphasizes excellence in college teaching in interdisciplinary programs in English, biology, mathematics and political science. In addition, a doctoral degree in nuclear science and engineering and an interdisciplinary master's degree in hazardous waste management are offered in conjunction with the University of Idaho and the Idaho National Laboratory.

ISU offers educational programs through a variety of innovative delivery methods and options. The ISU-Idaho Falls campus offers associate, baccalaureate and graduate degree programs. Both daytime and evening courses are offered on that campus. The University also offers academic programs in Twin Falls and Meridian.

Idaho State University's presence

in the Treasure Valley began in the early 1970s with clinical pharmacy rotations at the Veteran Affairs Medical Center in Boise and the Nampa State School. Since then, the ISU-Meridian Health Science Center has grown to offer more than two dozen fields of study in the health professions.

As programs have grown, so too has ISU's physical space—moving from leased facilities in Boise to the ISU Meridian Health Science Center in August 2009. The ISU-Meridian Health Science Center, which spans four acres, houses nine distancelearning classrooms, the L.S. Skaggs Pharmacy Complex; counseling and speech and language clinics; and human patient simulation and clinical/medical science laboratories. The Delta Dental of Idaho Dental Residency Clinic opened in 2011, provides advanced training for dentists and treatment for underserved patients. ISU Meridian provides clinics in counseling, dentistry and speech and language.

UniquetoISU-Meridianisitspartnership with Joint School District No. 2 whose administrative offices and Renaissance Magnet High School are adjacent to the University. Renaissance students interested in careers in medical sciences and research have the opportunity to use ISU laboratories and resources.

ISU-Meridian serves as the higher education anchor of THE CORE an 1,800acre business enterprise corridor with public and private partners committed to building the economy through innovations in health, research and technology. In 2016, ISU entered a partnership with the Idaho College of Osteopathic Medicine to build a private medical school in the Treasure Valley. ICOM opened in August, 2018.

In addition to its outstanding academic and applied technology classroom and laboratory facilities, ISU is also home to the Holt Arena, the first indoor stadium on a U.S. college campus; the Oboler Library, which houses over three-quarters of a million books and other items; and the Idaho Museum of Natural History. The ISU Research and Business Park is home to the Business & Technology Center; the Idaho Veterans Home, operated in conjunction with the State of Idaho; the Southeastern District Health Department; and the Idaho Accelerator Center, operated by ISU in cooperation with the Department of Energy and the INL housing particle accelerators for nuclear research and applications in medicine, agriculture and industry.

The L.E. and Thelma E. Stephens Performing Arts Center, a \$34 million structure built primarily with private funding is one of the most acoustically perfect concert halls in the United States. This unique, state-of-the art facility has three theatrical venues for presenting a variety of musical, dramatic and dance performances, and also includes instructional space and the offices of ISU's School of the Performing Arts.

Currently, Idaho State has more than 80,000 living alumni. Additionally, ISU's alumni contribute more than \$800 million to the state's economy.

University of Idaho

President: C. Scott Green Moscow, ID 83844-3151 (208) 885-6365 www.uidaho.edu Degrees: Bachelor's, master's, doctoral, law and specialist



University of Idaho

The University of Idaho was created in 1889 by Idaho's territorial legislature as the soon-to-be state's premier land-grant research university. In its 128-year history, the University has awarded more than 125,000 degrees to more than 117,000 graduates.

UI's 1,585-acremain residential campus is located where the rolling hills of the

Photo courtesy of University of Idaho

Palouse meet the mountains in the bucolic college town of Moscow, Idaho. UI has centers in Boise, Coeur d'Alene and Idaho Falls, serving more than 1,000 students, as well as online course offerings and a growing dual-credit program for Idaho's high school students. The UI system also includes Extension offices in 42 counties and on three American Indian reservations, in addition to 11 regional research and extension centers.

Statewide, nearly 12,000 students are drawn to the university's reputation for academic excellence, value, an exceptional student living and learning environment, and outstanding research and creative opportunities. UI is committed to a transformative educational experience that leads to great careers and rewarding lives; innovative scholarship that makes an impact on Idaho and the world; and outreach and engagement, including through statewide outreach and Extension programs, that addresses societal needs and advances economic development and culture. UI has a \$1.1 billion annual impact on the state of Idaho and returns \$9 for every \$1 the state invests.

University of Idaho students have access to more than 130 areas of undergraduate study in nine colleges: Agricultural and Life Sciences; Business and Economics; Education; Engineering: Letters, Arts and Social Sciences; Natural Resources; Science; Law: and Graduate Studies. The university offers nearly 100 masters and doctoral majors, as well as specialist and certificate programs. The university's nationally recognized law program offers full-three year programs at locations in Moscow and in downtown Boise. The Washington, Wyoming, Alaska, Montana and Idaho (WWAMI) Regional Medical Education Program provides access for Idaho residents to a top-ranked medical education, training the state's physicians and medical education professionals. The university's more than \$25 million in annual scholarship makes those high-quality educational options affordable.

With research excellence in everything from agriculture to cybersecurity to energy and natural resources, the University of Idaho is the state's only Carnegie R2 "higher research activity" institution. The university's \$102 million in annual research expenditures makes it the research leader among Idaho higher education institutions. Undergraduate and graduate students participate in research projects alongside the university's world-class staff and faculty researchers. Facilitated by an Office for Undergraduate Research, most undergraduates participate in hands-on research and scholarship during their time at UI.

In 2017 the university opened the Integrated Research and Innovation Center, a cutting-edge research facility that offers laboratory, office and meeting space for faculty, staff and student researchers from across university disciplines. Located in the heart of campus, it is home to projects that transcend traditional academic boundaries, allowing researchers to take on key questions in new ways. Other new facilities on the historic Moscow campus include a completely renovated College of Education building and revamped living spaces.

The Moscow campus is home to the Vandal athletic teams, who compete in NCAA Division I, and the Kibbie-ASUI Activity Center. The campus also houses two arboreta and a botanical garden, with a combined 80 acres of gardens, ponds, trees and plants from across the globe. The Student Recreation Center includes the tallest freestanding climbing wall of any U.S. college (55 feet), and a wellmaintained fitness area with a wide offering of classes. The long-running Lionel Hampton Jazz Festival, which celebrated its 50th anniversary in 2017, brings thousands of visitors to campus each year and provides an engaging musical and educational experience.

The University of Idaho Library is the largest in the state of Idaho and has served for more than 100 years as an official regional depository of U.S. federal government publications. It includes Special Collections that are invaluable for researchers, including databases of historic photographs, state documents, university historical documents, rare books, digital collections and the digitized International Jazz Collections, the premiere jazz archives in the Pacific Northwest. The first floor of the library was remodeled in 2016 to include informal learning spaces that serve as a hub for student life and studies.

The University of Idaho is a member of the Association of Public Land-Grant Universities and is accredited by the Northwest Commission on Colleges and Universities. Additional approval or accreditation for specific programs has been granted by a wide range of national organizations.

Colleges College of Southern Idaho

President: Dr. Jeff Fox Twin Falls, ID 83303-1238 (208) 733-9554 www.csi.edu Degrees: Associate and Certificate



College of Southern Idaho

The College of Southern Idaho in Twin Falls was established in 1965 by voters in Twin Falls and Jerome Counties. Over the years, the campus has grown to more than 20 buildings on a beautifully landscaped 315-acre campus. In 2010, CSI added a new 72,000 square foot Health Science and Human Services building on its 120-acre expansion just north of the main campus. This building houses 15 high-demand health science programs, including Nursing, Radiologic Technology, and a four-year Dental Hygiene program. It became Idaho's first LEED-certified college building. CSI's latest LEED construction project, the 41,000 square foot Applied Technology and Innovation Center (ATIC), houses Wind Energy, Manufacturing Technology, Environmental Technology, Drafting, and Heating and Air Conditioning programs. It

Photo courtesy of College of Southern Idaho

was completed in the spring of 2014.

More than 10,000 students now enroll in CSI's spring and fall semesters. Approximately 1,000 students enroll in the flexible four- to six-week summer semester programs. CSI offers 138 academic and technical degree and certificate programs for first- and second-year students as well as for those who need shorter-term training for new careers or career enhancement.

CSI has dual credit agreements with 70 high schools from all over the state of Idaho which allow high school juniors and seniors to earn college and high school credits concurrently. Each year, approximately 4,000 high school students earn more than 18,000 CSI credits before they graduate from high school, which not only saves them and their families money, but also gives them a beneficial head start in college. Two hundred-fifty students live in dorms on campus. Another 100 live in the nearby, campus-owned North View Apartments. The new 40-unit, CSI-owned Eagle View Student Apartments, house 80 more students within walking distance of the campus. The privately owned Campus Park apartment complex across the street from CSI accommodates another 500 students within easy walking distance to classes.

Tuition and fees remain among the lowest in Idaho. Students pay \$130/credit.

The student-elected Senate plays an active role in all decisions affecting student life and activities each year. A Program Board of students, faculty, and staff provides many entertainment and enrichment events throughout the year, including music, magic, and comedy.

The CSI Honors and Phi Theta Kappa program are attractive to students who want to enhance their college resumes with high-achievement classes and leadership opportunities.

Southern Idaho students outside of Twin Falls are able to take classes at one of CSI's four off-campus centers in Idaho Falls, Burley, Hailey, and Gooding. Many of these classes have instructors right in their classrooms while others are delivered in real time via interactive, microwave transmission from the Twin Falls campus. More than 140 classes and 18 degree programs are offered online and that number is growing. CSI also offers its students the ability to earn bachelor's and master's degrees on campus without leaving Twin Falls, thanks to its partnerships with the University of Idaho, Idaho State University, Lewis Clark State College, and Boise State University. More than 70 such programs are currently available with more under consideration.

College of Western Idaho

President: Dr. Berton Glandon Nampa ID 83687 (208) 562-3000 www.cwidaho.cc Degrees: Associate and Certificate



College of Western Idaho

Photo courtesy of College of Western Idaho

As a forward-thinking community college, the College of Western Idaho (CWI) partners with public and private entities throughout the community to adequately prepare a skilled workforce to achieve a higher level of degree and skills necessary to position Idaho as a leader in quality of life and strong economic stability. CWI's mission is to expand learning and life opportunities, encourage individual advancement, contribute to Idaho's economic growth, strengthen community prosperity, and develop leaders. The college offers a full range of academic and career-technical courses leading to Associate of Arts, Science, or Applied Science degrees, career-technical degrees, continuing education credits, and specialty skill certificates.

Created by a super-majority of voters in Ada and Canyon counties on May 22, 2007, CWI is the not only the newest Idaho community college, but has quickly become the largest with dedication focused on serving Idaho's largest population hub in western Idaho. Since its first offering of classes in January 2009, the enrollment at CWI has increased over 250 percent. Today, CWI serves nearly 14,000 credit students and over 10,000 non-credit training participants. Students can choose from classes offered in Boise or Nampa, or online: which are offered through day, evening, and weekend hours to accommodate those with more challenging schedules. CWI has articulation agreements with both public and private colleges and universities, allowing students to transfer associate degree credits when ready to pursue a bachelor's degree. CWI also offers basic academic classes to help prepare for a GED, dual credit for high school students,

and fast-track career training for working professionals.

The CWI student body has embraced the entrepreneurial spirit of the new college through implementation of an active student government and a variety of social and academic clubs that provide additional enrichment opportunities and experiences. These student organizations are already contributing thousands of community service hours and earning national recognition for their exceptional skills. Three student clubs. SkillsUSA. Business Professional of America, and Speech and Debate, are competing and winning national honors - including securing recognition as the No. 1 community college in the nation for Speech and Debate an amazing five out of seven years.

CWI consists of over 1,000 employees, most of whom possess a master's degree or several years' experience within the applicable discipline of their role. The success of CWI students and programs is supported by the phenomenal faculty and staff who share the passion and dedication of the College's mission and take great lengths to ensure each student has the opportunity for success and is prepared for the next phase in their lives. This exceptional group also works closely with members of the business community to ensure Idaho's workforce needs are met with highly-educated and productive graduates. With hundreds of programs to choose from and credit classes at just \$139 per credit, CWI truly is a valuable higher education resource for Idaho.

Eastern Idaho Technical College

President: Rick Aman Idaho Falls, ID 83404 (208) 524-3000 www.eitc.edu



East Idaho Technical College

Eastern Idaho Technical College (EITC) in Idaho Falls offers educational programs in professional-technical fields, short-term customized training, continuing education and community services to meet the needs of students, business and industry, and the communities in its service delivery area (Lemhi, Custer, Butte, Fremont, Madison, Teton, Jefferson, Clark, and Bonneville counties). The College awards the following degrees and certificates: Associate of Arts (AA), Associate of Science (AS), Associate of Applied Science (AAS), Basic Technical Certificates (BTC),

Photo courtesy of EITC

Intermediate Technical Certificate (ITC), and Advanced Technical Certificate (ATC). The College establishes and maintains collaborative partnerships with area school districts, universities, business and industry, government agencies, and other regional entities, to promote economic development and coordinate delivery of services. Also offered are joint high school and EITC programs, through Region 6 Advanced Opportunities. EITC, created in 1969, is accredited by the Northwest Commission on Colleges and Universities.

Lewis-Clark State College

President: Dr. Cynthia L. Pemberton Lewiston, ID 83501 (208) 792-5272 www.lcsc.edu Degrees: Baccalaureate, Associate, Certificate of Completion



Lewis-Clark State College

Lewis-Clark State College, established in 1893, has a proud heritage and continuing tradition of service to the state and the nation through its unique, three-fold mission of academic programs, professionaltechnical programs, and community college/community support programs.

Lewis-Clark State College is a regional undergraduate institution offering baccalaureatedegreesineducation, nursing, business, social work, criminal justice, as well as in the liberal arts and sciences. The college has a wide variety of career and technical education programs leading to certificates, associate's degrees and bachelor's degrees in applied technology. The college also offers several programs for individuals with other educational goals, including a large GED program.

Lewis-Clark State College is accredited by the Northwest Commission on Colleges and Universities. LCSC has the following specialized accreditations:

- Nursing Commission on Collegiate Nursing Education and the Idaho State Board of Nursing
- Teacher Education Council for the

Photo courtesy of LCSC

Accreditation of Educator Preparation

- Radiographic Science Joint Review Committee on Education in Radiologic Technology
- Social Work National Council on Social Work Education
- Business International Assembly for Collegiate Business Education
- Medical Assisting Commission on Accreditation of Allied Health Education Programs
- Automotive Mechanics Technology

 National Automotive Technicians Education Foundation
- Collision Repair National Automotive Education Foundation
- AWS American Welding Society

The college is a member of the American Association of State Colleges and Universities, Council for the Advancement and Support of Education, University Continuing Education Association, and American Association of Colleges of Teacher Education.

North Idaho College

President: Rick MacLennan, Ed.D. Coeur d'Alene. ID 83814 (208) 769-3303 www.nic.edu Degrees: Associate's degrees; associate of applied science degrees, certificates



North Idaho College

Founded in 1933, North Idaho College is a comprehensive community college located on the beautiful shores of Lake Coeur d'Alene. NIC offers degrees and certificates in a wide spectrum of academic transfer, career-technical, and general education programs.

The college serves a five-county

Photo courtesy of North Idaho College

region with outreach centers in Bonners Ferry, Kellogg, and Sandpoint, and has an extensive array of Internet and interactive video conferencing courses. NIC also plays a key role in the region's economic development by preparing competent, trained employees for area businesses, industries, and governmental agencies.

Photo courtesy of Boise Bible College



Boise Bible College

Independent Colleges and Universities

Boise Bible College

President: Dr. Derek Voorhees Boise, ID 83714 (208) 376-7731 www.boisebible.edu Degrees: Bachelor of Arts, Bachelor of Science, Associate of Science



Boise Bible College

Boise Bible College began in 1945 as a ministry of the Boise First Church of Christ. The college is accredited by the Association for Biblical Higher Education (ABHE located in Orlando, Florida), is recognized by the Idaho State Department of Education and is a non-profit 501(c)3 organization. The college has consistently followed its primary mission and purpose: the intentional development of Christian leaders with a Biblical worldview who will serve the local and global church. Most of the student body comes from the Pacific Northwest and the Intermountain West, but the college increasingly draws students from all over the U.S. and abroad.

BBC is located on a 16-acre campus at the northwest edge of Boise, just south of the Boise River and only minutes from numerous opportunities for recreation, amusement, shopping and employment. The BBC campus is not only in a great location, it is continually being developed to accommodate a growing student body. In recent years several major additions to the facilities have been finished

Photo courtesy of Boise Bible College

including:

- New modern classrooms,
- Alarge meeting room for chapel, special events, and banquets,
- Aresidencehallwithmanyconveniences
- A student center including a coffee bar and gathering areas

BBC has consistently been a nondenominational college, predominately associated with independent congregations identifying themselves with the Christian Church and Churches of Christ. Boise Bible College values Christian character, servant leadership, and excellence in an academic atmosphere and a caring community. At BBC, we focus on learning, loving and living. Our students are pushed academically and find direction in God's Word. They are given many opportunities to practice the leadership skills they are taught in the classroom. Our desire is that they go into the world putting their faith into practice as they serve as leaders in all types of occupations.

Brigham Young University-Idaho

President: Dr. Henry J. Eyring Rexburg, ID 83460 (208) 496-1111 www.byui.edu Degrees: Associate of Arts, Associate of Science, Associate of Applied Science, Bachelor of Arts, Bachelor of Fine Arts, Bachelor of Science



Brigham Young University – Idaho

Brigham Young University-Idaho is a private, four-year university affiliated with The Church of Jesus Christ of Latterday Saints. Guided by that affiliation, BYU-Idaho seeks to create a wholesome learning environment in which students can strengthen their commitment to their faith and receive a quality education that prepares them for leadership in the home, the community, and the workplace.

BYU-Idaho is uniquely student focused by design, meaning everything the university does is for the benefit of its students. With a belief in every student, the university helps students realize their potential. Through quality academics and real-world experience, BYU-Idaho offers a high-value education at a low cost.

BYU-Idaho is a two-tiered institution, providing students with a choice of 21 associate degrees and 88 bachelor's degrees. Associate degrees offer students specialization in a major field of study along with a carefully selected curriculum Photo courtesy of BYU – Idaho of general education. Specialized bachelor's degrees focus on a specific discipline, while integrated bachelor's degrees allow students to incorporate other related fields of study into their chosen major.

BYU-Idaho operates year round on a three-track, three-semester system: winter, spring, and fall. Facilities are better utilized and many more students are served by their admission to a track composed of two of the three semesters. In 2017 BYU-Idaho served more than 34,000 students on its Rexburg campus and another 15,000+ online.

BYU-Idaho's academic offerings are spread acrossseven colleges: Agriculture and Life Sciences, Business and Communication, Education and Human Development, Language and Letters, Performing and Visual Arts, Physical Sciences and Engineering, and Foundations and Interdisciplinary Studies. Faculty members in these various departments are focused primarily on the teaching and development of students. Instructors also engage in a variety of scholarly and research activities to support their teaching.

BYU-Idaho extends its educational offerings beyond the traditional classroom by providing nearly 300 courses online, with new classes continually under development. The university offers seven associate degrees and 11 bachelor's degrees entirely online. Online courses and degrees provide the same academic rigor of the classroom, but with greater flexibility in scheduling that allows students to complete their degrees more quickly and graduate sooner.

Internships are a required component for most majors at BYU-Idaho because of the unparalleled leadership and experiential learning opportunities they provide. The university-wide internship program is one of the largest providers of interns in the nation, sending out some 3,500 students annually. Internships are integrated into degree programs, with interns receiving academic credit for their work. Because of the three-track system, interns from BYU-Idaho find semester-long placements year round.

Students complement their academic experience with leadership and mentoring opportunities available through the university's Student Activities Program. This student-run program offers an array of year-round activities in six core areas: outdoor, service, talent, fitness, sports, and social. Thousands of students are involved in the Activities Program each semester.

All BYU-Idaho students agree to live by an honor code that reflects Latter-day Saint beliefs and teachings. This honor code emphasizes being honest, living a chaste life, abstaining from alcohol and tobacco, using clean language, and following other values encompassed in the doctrines of the Church. The code includes additional guidelines on dress and grooming.

BYU-Idaho students come to its Rexburg campus from all 50 states and nearly 100 countries. Married students comprise approximately 25 percent of the campus student body. More than 50 percent of the campus students have served as Latter-day Saint missionaries, bringing a unique level of maturity, cultural diversity, and leadership ability to the campus.

BYU-Idaho is the oldest continuouslyoperating institution of higher education in Idaho. The university was founded in 1888 asBannockStakeAcademy with59 students. In 1902 it was named Ricks Academy in honor of Thomas E. Ricks, a Church leader who founded Rexburg and headed the academy's first Board of Education. In 1923 it became known as Ricks College, which grew to become the largest privately-owned junior college in the United States.

In June 2000 leaders of The Church of Jesus Christ of Latter-day Saints announced Ricks College would transition from a two-year college to a four-year university. Academic programs were evaluated and restructured, and the school officially became Brigham Young University-Idaho in August 2001. The university is accredited by the Northwest Commission on Colleges and Universities.




Brigham Young University – Idaho

Photo courtesy of BYU - Idaho

The College of Idaho

Co-Presidents: Jim Everett & Doug Brigham Caldwell, ID 83605 (208) 459-5011 www.collegeofidaho.edu Degrees: Bachelor of Arts, Bachelor of Science, Master of Education



The College of Idaho

The College of Idaho, a nationallyranked private liberal arts college, offers academic excellence and a close-knit, 1,000-student campus in Caldwell. The College offers 26 majors, 58 minors and 16 cooperative and pre-professional programs through its distinctive PEAK Curriculum, which empowers students to earn a major and three minors in four years. Through PEAK (Professional, Ethical, Articulate and Knowledgeable), students gain competencies across the four knowledge peaks-fine arts and humanities, natural sciences, social sciences, and a professional field—providing breadth and depth of knowledge as well as the versatility to succeed in a constantly changing world.

Founded in 1891, The College of Idaho has a 125-year-old legacy of educating Idaho's most accomplished graduates. Our alumni include seven Rhodes Scholars, three Marshall Scholars, 11 Truman and Goldwater Scholars, three state governors, fourNFLplayers, Pulitzer Prize and Academy Award winners, and countless leaders and innovators in business, medicine, law, education, public service and other fields.

Small class sizes, outstanding professors and close student-faculty interaction are the

Photo courtesy of The College of Idaho

cornerstones of learning at the C of I. Our professors are dedicated to their students' success—one of the many reasons four faculty members have been honored as Carnegie Foundation Idaho Professors of the Year. Thanks to its commitment to affordable academic excellence, the C of I ranks No. 1 in Idaho for graduation rate, freshman retention rate, alumni giving percentage and academic quality of incoming students, according to U.S. News & World Report.

Located on a beautiful, residential campus, the C of I offers a wide range of activities to students and the community, including 19 varsity athletics teams, vibrant programs in music, theatre and art, opportunities for student leadership and research, and more than 50 student clubs and organizations. Since 2011, C of I student athletes have captured 28 national championships. The College also has a vibrant and diverse student body, with nearly 100 international students representing more than 40 countries and one-third of the enrollment identifying as first-generation college students.

New Saint Andrews College

President: Dr. Benjamin Merkle Moscow, ID 83843 (208) 882-1566 www.nsa.edu Degrees: Bachelor or Associate of Arts in Liberal Arts and Culture, Master of Fine Arts in Creative Writing, Master of Studies in Classical Christian Studies, Master of Arts in Theology and Letters



New Saint Andrews College

Founded in 1994, New Saint Andrews College delivers the genius of the liberal arts, grounded in the Christian faith. Its classical curriculum, originally modeled after seventeenth-century Harvard, is continually refined to reflect the best of the liberal arts tradition. New Saint Andrews seeks to graduate leaders who shape culture living faithfully under the Lordship of Jesus Christ.

The college has a unique approach to education. Student-faculty ratios are kept small, allowing most lectures to pair with recitations—small groups of students in dialogue with professors, engaging closely with class material. And unlike many similar schools, New Saint Andrews teaches a fully-fledged liberal arts curriculum for all four years. This robust education, along with nimble and dialogue-based classes, uniquely prepares the minds of students


Photo courtesy of New Saint Andrews College

for leadership in a broad spectrum of occupations. With the American economy's growing need for liberal arts skills, according to a comprehensive study by Strada Education Network, graduates from New Saint Andrews are well poised for professional success.

At the same time, students graduate with their hearts grounded in fundamental truths. Alumni approach their homes, communities, and jobs with intentional excellence and a commitment to serve. New Saint Andrews does not equip students for the workplace only; it equips students for all of life.

Located in the center of Moscow, Idaho, the college is housed in the historic Skattaboe building with its red brick walls overlooking Friendship Square, a hub of community activity. Most of the student body lives within walking distance of the campus—if someone strolling Main Street is smartly dressed and speaking in Latin, chances are they attend New Saint Andrews. Students are encouraged and expected to live and work as responsible members of the community. They enjoy and contribute to the food, arts, and business of downtown Moscow as patrons and employees.

The college offers a B.A. in Liberal Arts and Culture, with the option of an additional Certificate of Music; also offered are an A.A. and three master's degrees. Alumni work in a variety of fields—law, education, technology, and anything in between—and go on to top schools such as Princeton, Harvard, and Oxford. The school's tuition is among the lowest in the country for private colleges and universities. New Saint Andrews College is a member of the Transnational Association of Christian Colleges and Schools (TRACS), having been awarded Reaffirmation I of its accredited status in 2010. TRACS is an accrediting agency recognized by the United States Department of Education (USDE), the Council for Higher Education Accreditation (CHEA), and the International Network for Quality Assurance Agencies in Higher Education (INQAAHE). For more information about the college, visit www. nsa.edu or email info@nsa.edu.



Northwest Nazarene University

President: Dr. Joel K. Pearsall Nampa, ID 83686-5897 (208)467-8000 www.nnu.edu Degrees: Associate of Arts, Bachelor of Arts, Bachelor of Science, Education Specialist, Master's programs in business, counseling, education, nursing, religion and social work, and Doctoral programs in education



Northwest Nazarene University

Northwest Nazarene University affords educational access to all students serious about intellectual inquiry, offering a wide range of undergraduate and graduate degree programs through a breadth of delivery methods. NNU offers a number of strong academic programs, including engineering, business, education, nursing and graphic design. In fact, all programs at NNU embody the legacy of academic rigor and accomplishment that has made the University synonymous with high-caliber learning. What?s more NNU students have direct access to talented faculty members across all disciplines.

Through close academic relationships with faculty; experiential, service and leadership opportunities; and a supportive faith community, Northwest Nazarene University delivers a transformative education. The NNU community fosters close relationships between students, faculty and staff. Because NNU views every student as a child of God, people are valued, and individual talents and personalities are respected.

Photo courtesy of Northwest Nazarene University

Founded in 1913, the University now serves over 2,000 undergraduate and graduate students and more than 6,000 continuing education students and 2,300 high school students through the concurrent credit program. NNU is a Christian liberal arts university, offering over 60 areas of study and 18 master's degrees in seven different disciplines and two doctoral degrees. In addition to its 90-acre campus located in Nampa, Idaho, the University also offers programs online as well as in Boise, Idaho Falls, and in cooperation with programs in 35 countries. The University employs 107 full-time faculty to maintain a low student-to-faculty ratio of 15:1.

Along with its educational offerings, NNU offers seminars, concerts and lectures to the community, often free of charge. NNU's Brandt Center is a beautiful, 1500seat auditorium that regularly hosts the Boise Philharmonic and other concerts and events.

Community Conege Enronment, Tutton, and rees						
Fall Full-Time Enrollment					Avg	
Academic and	2014	2015	2016	2017	Annl	
Career-Technical					Chg	
North Idaho College	5,770	5,543	5,344	5,390	-2.2%	
College of Southern Idaho	8,357	7,570	7,021	7,063	-5.5%	
College of Western Idaho	10,217	8,435	9,120	10,321	0.3%	
College of Eastern idaho	686	687	676	809	5.7%	
Total	25,030	22,235	22,161	23,583	-2.0%	
Fall Enrollment Headcount					Avg	
(full- and part-time	2014	2015	2016	2017	Annl	
students), 2017-2018					Chg	
North Idaho College	3,779	3,510	3,345	3,252	-4.9%	
College of Southern Idaho	3,917	3,702	3,518	3,409	-4.5%	
College of Western Idaho	5,735	4,908	4,858	5,185	-3.3%	
College of Eastern idaho	436	462	470	546	7.8.%	
Total	13,867	12,582	12,191	12,392	-3.7.7%	
Annual Student Tuition & Fees*	2015-6	2016-7	2017-8	2018-9		
North Idaho College	3,214	3,288	3,360	3,360	1.5%	
College of Southern Idaho	2,880	3,120	3,120	3,360	5.3%	
College of Western Idaho	3,264	3,336	3,336	3,336	0.7%	
College of Eastern Idaho**	2,334	2,404	2,464	3,096	9.9%	
Average	\$2,923	\$3,037	\$3,070	\$3,288	4.3%	

Community College Enrollment, Tuition, and Fees

* Full-time enrollment is calculated at 12 credits for two semesters for all four institutions.

** Historical student counts for Eastern Idaho Technical College (now College of Eastern Idaho) have been included as a point of reference. However, note that student population for the College of Eastern Idaho prior to the Fall of 2017 consists of solely CTE students. Beginning in the fall of 2017, these populations include academic and CTE students.

Source: Idaho Fiscal Facts 2018: A Legislator's Handbook of Facts, Figures, & Trends

Media Directories



Nampa Depot

Photo courtesy of Jeff Harvey

Region 1: North Idaho

Coeur d'Alene, Sandpoint, Bonners Ferry

Daily Newspapers

Bonner County Daily Bee P.O. Box 159 310 Church Street Sandpoint, ID 83864 208-263-9534 www.bonnercountydailybee.com clobsinger@bonnercountydailybee.com

Coeur d'Alene Press P.O. Box 7000 215 N. Second Street Coeur d'Alene, ID 83814 208-664-8176 www.cdapress.com mdolan@cdapress.com Spokesman Review P.O. Box 2160 999 W. Riverside Ave. Spokane, WA 99210 509-459-5400/800-789-0029 www.spokesman.com news@spokesman.com

Non-Daily Newspapers

Bonners Ferry Herald P.O. Box 539 7183 Main Street Bonners Ferry, ID 83805 208-267-5521 www.bonnersferryherald.com ssilva@bonnersferryherald.com

Bonners Ferry News P.O. Box 1640 Bonners Ferry, ID 83805 208-295-1016 www.newsbf.com mikeweland@gmail.com

North Idaho Business Journal P.O. Box 7000 215 N. Second Street Coeur d'Alene. ID 83814 208-664-0219 www.bookshelf.cdapresshost.com/nibi/ index.html cblack@cdapress.com

Priest River Times P.O. Box 159 310 Church Street Priest River, ID 83864 208-448-2431 www.priestrivertimes.com prtimes@priesrivertimes.com Sandpoint Reader 111 Cedar Street, Ste. 9 Sandpoint, ID 83864 208-265-9724 www.sandpointreader.com cameron@sandpointreader.com

The Sentinel North Idaho College 1000 W. Garden Ave. Coeur d'Alene, ID 83814 208-769-3228 www.nisentinel.com sentinel@nic.edu

Shoshone News-Press P.O. Box 589 620 E. Mullan Ave. Osburn, ID 83849 208-752-1120 www.shoshonenewspress.com cwatson@shoshonenewspress.com

Spokane Journal of Business 429 E. 3rd Ave. Spokane, WA 99202 509-456-5257 www.spokanejournal.com editor@spokanejournal.com

St. Maries Gazette Record 610 Main Ave. St. Maries, ID 83861 208-245-5438 www.gazetterecord.com dan@gazette.com

IDAHO BLUE BOOK

Television Stations

KHQ TV – NBC Channel 6 1201 W. Sprague Ave. Spokane, WA 99201 509-448-4656 www.khq.com q6news@khq.com

KREM TV – CBS Channel 2 4103 S. Regal Street Spokane, WA 99223 509-448-2000 www.krem.com newsdesk@krem.com

Radio Stations

Blue Sky Broadcasting 327 Marion Ave. Sandpoint, ID 83864 mikebrown@blueskybroadcasting.com 208-267-5234 KBFI 1450 AM KIBR 102.5 FM KICR 102.3 FM KPND 95.3 FM KSPT 1400 AM KTPO 106.7 FM iHeart Media 808 E. Sprague Ave. Spokane, WA 99202 509-242-2400 angeldodson@iheartmedia.com KCDA 103.1 FM www.1031kcda.iheart.com KIIX 96.1 FM www.kix961.iheart.com KISC 98.1 FM www.kiss981.iheart.com KKZX 98.9 FM www.989kkzx.iheart.com KONT 590 AM www.590kqnt.iheart.com **KZFS 1280 AM KZFS 99.3 FM** www.up993spokane.iheart.com

<u>KOFE Radio</u> 201 N. Eighth, Ste. 7 St. Maries, ID 83861 208-245-1240 tparrish_kofe@yahoo.com KOFE 1240 AM KXLY TV – ABC Channel 4 500 W. Boone Spokane, WA 99201 509-324-4004 www.kxly.com news4@kxly.com

<u>Metals Broadcasting Co.</u> P.O. Box 828 120 First Street Osburn, ID 83849 208-752-1141 kwalradio@suddenlinkmail.com KWAL 620 AM

Morgan Murphy Media/Coeur d'Alene 504 E. Sherman Ave. Coeur d'Alene, ID 83814 news4@kxly.com 509-324-4000 KHTQ 94.5 FM www.rock945.com Kootenai 92.5 FM www.kootenaifm.com

Morgan Murphy Media/Spokane 500 W. Boone Ave. Spokane, WA 99201 509-342-4000 news4@kxlv.com KEZE 96.9 FM www.hot969.com KVNI 1080 AM KXLX 700 AM www.700espn.com KXLY 920 AM www.kxly920.com **KXLY 99.9 FM** www.thebig999coyotecountry.com KZZU 92.9 FM www.929zzu.com

Media

Region 1: North Idaho Cont.

Radio Spokane 1601 E. 57th Ave. Spokane, WA 99223 509-448-1000 fdesk@radiospokane.com KBBD 103.9 FM www.1039bobfm.com KDRK 93.7 FM www.937themountain.com KEYF 1050 AM/101.1 FM www.key101fm.com KGA 1510 AM www.key1510kga.com KJRB 790 AM www.790kjrb.com KZBD105.7 FM www.1057nowfm.com

Spokane Public Radio 1229 N. Monroe Spokane, WA 99201 509-328-5729/800-328-5729 www.spokanepublicradio.org kpbx@kpbx.org KPBX 91.1 FM/KSFC 91.9 FM

Payette City Hall

Photo Courtesy of Idaho State Historical Society



Media

REGION 2: North Central Idaho

Moscow, Lewiston, Orofino, Grangeville

Daily Newspapers

Lewiston Tribune P.O. Box 957 505 Capital St. Lewiston, ID 83501 208-743-9411/800-745-9411 www.lmtribune.com city@lmtribune.com Moscow-Pullman Daily News P.O. Box 8187 220 E. 5th St., Ste. 205 208-882-5561 www.dnews.com briefs@dnews.com

Non-Daily Newspapers

The Argonaut University of Idaho P.O. Box 444271 301 Student Union Moscow, ID 83844 208-885-7715 www.uiargonaut.com argonaut@uidaho.edu

Clearwater Progress P.O. Box 428 417 Main St. Kamiah, ID 83536 208-935-0838 www.clearwaterprogress.com progress@clearwaterprogress.com

Clearwater Tribune P.O. Box 71 161 Main St. Orofino, ID 83544 208-476-4571 www.clearwatertribune.com cleartrib@cebridge.net Cottonwood Chronicle P.O. Box 157 503 King St. Cottonwood, ID 83522 208-962-3851 www.cottonwoodchronicle.com cotchron@questoffice.net

Idaho County Free Press P.O. Box 690 900 W. Main St. Grangeville, ID 83530 208-983-1200/800-252-0233 www.idahocountypress.com freepressnews@idahocountyfreepress.com

Lewis County Herald P.O. Box 159 501 Oak St. Nezperce, ID 83543 208-937-2671 www.cityofnewperce.com/staticpages/ index.php?page=20100513162708624 cotchron@qwestoffice.net

Television Stations

KUID TV – PBS Channel 12 KCDT TV – PBS Channel 26 875 Perimeter Dr., MS3101 Moscow, ID 83844 208-885-1226/800-424-1226 www.idahoptv.org idptv@idahoptv.org KLEW TV – CBS Channel 3 2626 – 17th St. Lewiston, ID 83501 208-746-2636 www.klewtv.com news@klewtv.com

Region 2: North Central Idaho Cont.

Radio Stations

Center Idaho Broadcasting P.O. Box 32 981 Upper Fords Creek Rd. Orofino, ID 83544 208-476-5702 klerproduction@kler-radio.com KLER 1300 AM KLER 95.1 FM

Idaho Vend Group 805 Stewart Ave. Lewiston, ID 83501 208-743-1551 reception@idavend.com KMOK 106.9 FM KRLC 1350 AM KVTY 105.1 FM

Inland Northwest Broadcasting P.O. Box 8849 1114 N. Almon, Moscow, ID 83843 208-882-2551 newsroom@idavend.com KCLX 1450 AM KMAX 840 AM KRAQ 102.5 FM KRPL 1400 AM KZFN 106.1 FM KZZL 99.5 FM

McVey Entertainment Group 2575 Snake River Ave. Lewiston, ID 83501 208-743-2502 www.koze.com jasonford@koze.com KHTR 103.9 FM KOZ 950 AM KOZE 96.5 FM Nelly Broadcasting 2470 Appleside Blvd. Clarkston, WA 99403 509-751-0976 news@bigcountrynewsconnection.com B973 97.3 FM www.b973.com KBCC 92.1 FM K-HITS 98.5 FM www.985khitsfm.com KORT 92.7 FM/KXBG 97.7 FM www.kortradio.com

<u>Nezperce Tribe</u> P.O. Box 606 Kamiah, ID 83536 208-621-4715 www.kiye.org kiye@nezperce.org KIYE 88.7 FM/105.5 FM

Pacific Empire Radio Corp. 403 Capital St. Lewiston, ID 83501 208-743-6564 www.dailyfly.com wecare@catfm.com KATW 101.5 FM KCLK 1430 AM KCLK 94.1 FM KVAB 102.9 FM

<u>University of Idaho</u> 3rd Floor, Student Union Bldg. Campus Box 444272 Moscow, ID 83844 208-885-2218 www.kuoi.org arg-radio@uidaho.edu KUOI 89.3 FM

White Bird Battlefield

Photo Courtesy of Idaho State Historical Society



Media

REGION 3: SOUTHWEST IDAHO

Boise, Nampa, Payette, Idaho City

AP Wire Services

The Associated Press 877 W. Main St., Ste. 601 Boise, ID 83702 208-343-1894 www.ap.org apboise@ap.org

Daily Newspapers

Idaho Press Tribune P.O. Box 9399 1618 N. Midland Blvd. Nampa, ID 83652 208-467-9251 www.idahopress.com newsroom@idahopress.com Spokesman Review (Boise Office) 208-336-2854 www.spokesman.com/boise

Idaho Statesman P.O. Box 40 1200 N. Curtis Rd. Boise, ID 83707 208-377-6200 www.idahostatesman.com newsroom@idahostatesman.com

Non-Daily Newspapers

The Adams County Record P.O. Box R 108 Illinois Ave. Council, ID 83612 208-253-6961 www.theadamscounterecord.com record@ctcweb.net

The Arbiter Boise State University 1910 W. University Dr., MS-1340 Boise, ID 83725 208-426-6300 www.arbiteronline.com editor@stumedia.boisestate.edu Argus Observer 1160 S.W. Fourth St. Ontario, OR 97914 541-889-5387 www.argusobserver.com editor@argusobserver.com

Boise Weekly 523 Broad St. Boise, ID 83702 208-344-2055 www.boiseweekly.com news@boiseweekly.com

Region 3: Southwest Idaho Cont.

Idaho Business Review P.O. Box 8866 855 W. Broad St., Ste. 103 Boise, ID 83702 208-639-3510 www.idahobusinessreview.com news@idahobusinessreview.com

Independent Enterprise 124 S. Main Payette, ID 83661 208-642-3357 www.ind-ent.com robr@argusobserver.com

Kuna-Melba News P.O. Box 373 326 Avenue D Kuna, ID 83634 208-922-3008 www.kunamelba.com editor@kunamelba.com

Meridian Press 1618 N. Midland Blvd. Nampa, ID 83651 208-467-9251 www.mymeridianpress.com news@mymeridianpress.com

Messenger Index 120 N. Washington Ave. Emmett, ID 83617 208-365-6066 www.messenger-index.com newsroom@messenger-index.com

Television Stations

KAID TV – PBS Channel 4 1455 N. Orchard Boise, ID 83706 208-373-7220/800-543-6868 www.idahoptv.org idptv@idahoptv.org

KBOI TV – CBS Channel 2 140 N. 16h St. Boise, ID 83702 208-472-2207 www.kboi2.com news@kboi2.com Mountain Home News P.O. Box 1330 195 S. Third East St. Mountain Home, ID 83647 208-587-3331 www.mountainhomenews.com borban@mountainhomenews.com

Owyhee Avalanche P.O. Box 97 19 E. Idaho Ave. Homedale, ID 83628 208-337-4681 www.owyheeavalanche.com jon@owyheeavalanche.com

The Star-News 1000 First St. McCall, ID 83638 208-634-2123 www.mccallstarnews.com starnews@frontier.com

Upper Country News Reporter P.O. Box 9 155 N. Superior St. Cambridge, ID 83610 208-257-3515 reporter@ctcweb.net

Weiser Signal American P.O. Box 709 18 E. Idaho St. Weiser, ID 83672 208-549-1717 www.signalamerican.org scoop@signalamerican.org

KIVI TV – ABC Channel 6 KNIN TV – FOX Channel 9 1866 E. Chisholm Dr. Nampa, ID 83687 208-381-6660 www.kivitv.com news@kivitv.com

KTVB TV – NBC Channel 7 5407 W. Fairview Ave. Boise, ID 83706 208-375-7277/888-754-0777 www.ktvb.com ktvbnews@ktvb.com

Radio Stations

Boise State Public Radio 1910 University Dr. Boise, ID 83725 208-426-3663 www.boisestatepublicradio.org kbsxnewsroom@boisestate.edu KBSU 90.3 FM KBSX 91.5 FM Cumulus Media 1419 W. Bannock Boise, ID 83702 208-336-3670 news@670kboi.com KBOI 670 AM www.670kboi.com **KIZN 92.3 FM** www.kizn.com KKGL 96.9 FM www.kkgl.com KQFC 97.9 FM www.nashfm979.com KTIK 1350 AM/93.1 FM www.ktik.com Idaho Conference of Seventh Day Adventists 16115 S. Montana Ave. Caldwell, ID 83605 208-459-5879 www.895ktsy.org family@ktsy.org KTSY 89.5 FM Impact Radio Group 5660 E. Franklin Rd., Ste. 200 Nampa, ID 83687 208-465-9966 traffic@impactradiogroup.com KKOO 101.5 FM www.kkooradio.com **KOBL 96.5 FM** www.altboise.com KOBL 99.1 FM www.espnboise.com KOBL 101.9 FM www.boisebull.com KSRV 96.1 FM www.961bobfm.com KWYD 101.1 FM www.wild101fm.com KZMG 102.7 FM

www.my1027fm.com

Inspiration Family Radio 1440 S. Weidman Ave. Boise, ID 83709 208-377-3790 info@myfamilyradio.com KBXL 94.1 FM www.941thevoice.com KDZY 98.3 FM www.kdzy98.com KSPD 790 AM www.790kspd.com KBGN Radio 3303 E. Chicago Caldwell, ID 83605 208-459-3635 www.kbgnradio.com kbgn@kbgnradio.com KBGN 1060 AM Radio Boise 1020 W. Main St., Ste. 50 Boise, ID 83702 208-258-2072 www.radioboise.us info@radioboise.org KRBX 89.9 FM/93.5 FM Salt and Light Radio P.O. Box 714, 5601 W. Cassia St. Boise, ID 83701 208-629-4986 KCID 1490 AM www.salvluzradio.com info@salyluzradio.com **KGEM 1140 AM** www.saltandlightradio.com info@saltandlightradio.com Scripps Radio Group 5257 Fairview Ave., Ste. 240 Boise, ID 83706 208-344-3511 tresa.short@scripps.com KJOT 105.1 FM www.varietyrocks.com KOXR 100.3 FM www.xrock.com KRVB 94.9 FM www.riverinteractive.com KTHI 107.1 FM www.khits.com

Region 3: Southwest Idaho Cont.

Town Square Media 827 E. Park Blvd., Ste. 100 Boise, ID 83712 208-344-6363 kevin.godwin@townsquaremedia.com KAWO 104.3 FM www.wow1043.com KCIX 105.9 FM www.mix106radio.com KIDO 580 AM www.580kido.com KSAS 103.5 FM www.1035kissfmboise.com KXFD 630 AM www.630thefan.com KXLT 107.9 FM www.liteonline.com

<u>Treasure Valley Broadcasting</u> 1156 N. Orchard Boise, ID 83706 208-367-1859 sales@tvbradio.com KKOO 99.5 FM www.kkooradio.com

St. Gertrude's Convent and Chapel

Photo Courtesy of Idaho State Historical Society



Twin Falls, Burley, Shoshone, Hailey

Daily Newspapers

Times-News P.O. Box 548 132 Fairfield St. W. Twin Falls, ID 83303 208-735-3264 www.magicvalley.com frontdoor@magicvalley.com

Non-Daily Newspapers

Buhl Herald P.O. Box 312 124 Broadway Ave. S. Buhl, ID 83316 208-543-4335 buhlherald@cableone.net

The Courier News P.O. Box 339 113 Willow Ave. E. Fairfield, ID 83327 208-764-3322 www.couriernews.webs.com news@highway46.org

Television Stations

KMVT TV – CBS Channel 11 1100 Blue Lakes Blvd. N. Twin Falls, ID 83301 208-733-6407 www.kmvt.com newstips@kmvt.com Idaho Mountain Press P.O. Box 1013 591 First Ave. N. Ketchum, ID 83340 208-726-8060 www.mtexpress.com news@mtexpress.com

Weekly Mailer P.O. Box 327 221 W. Main St. Burley, ID 83318 208-678-6643 www.minicassia.com news@the-weeklymailer.com

KTFT TV – NBC Channel 7 834 Falls Ave., Ste. 1020K Twin Falls, ID 83301 208-375-7277/888-754-0777 www.ktvb.com ktvbnews@ktvb.com

Region 4: Central Idaho Cont.

Radio Stations

CSN Radio 4002 N. 3300 E. Twin Falls, ID 83303 208-734-4357 www.csnradio.com mikes@csnradio.com KAWZ 89.9 FM Lee Family Broadcasting Inc. 47 N. 100 W. Jerome, ID 83338 208-324-8181 production@leeradio.net KART 1400 AM www.947buckfm.com **KBAR 1230 AM** KEDJ 103.1 FM www.1031theedge.com KKMV 106.1 FM www.kat106.com KXTA 970 AM/99.1 FM www.991laperrona.com KXTA 97.5 FM www.club975.com KZDZ 99.9 FM www.hot100now.com Locally Owned Radio, LLC 21361 Highway 30

Locally Owned Radio, LLC 21361 Highway 30 Twin Falls, ID 83301 208-735-8300 lcjohnson38@gmail.com KIKX 104.7 FM www.1047bobfm.com KIRQ 106.7 FM www.q1067.com KTPZ 92.7 FM www.ttpz927.com KYUN 95.1 FM www.breeze951.com KYUN 102.1 FM www.bull1021.com KYUN 105.1 FM www.irock1051.com <u>Rich Broadcasting</u> 201 S. Main Hailey, ID 83333 208-788-7118 kech95@richbroadcasting.com KECH 95.3 FM www.kech95.com KSKI 94.5 FM www.945kski.com KYZK 107.5 FM www.star1075.com

Salt and Light Radio P.O. Box 5594 Twin Falls, ID 83303 208-490-7754 www.saltandlightradio.com diana@saltandlightradio.com KTFI 1270 AM

Town Square Media 415 Park Ave. Twin Falls, ID 83301 208-733-7512 benito.baeza@townsquaremedia.com KEZJ 95.7 FM www.kezj.com KLIX 1310 AM www.newsradio1310.com KLIX 96.5 FM www.kool965.com KSNQ 98.3 FM www.983thesnake.com

REGION 5: SOUTHEASTERN IDAHO

Pocatello, American Falls, Blackfoot, Preston

Daily Newspapers

Idaho State Journal P.O. Box 431 305 S. Arthur Ave. Pocatello, ID 83204 208-232-4161 www.idahostatejournal.com newsroom@journalnet.com

Non-Daily Newspapers

Aberdeen Times P.O. Box 856 31 S. Main St. Aberdeen, ID 83210 208-397-4440 www.press-times.com times1@dcdi.net

The Bengal Idaho State University 921 S. 8th Ave., Stop 8009 Pocatello, ID 83209 208-232-2247 www.isubengal.com bgchief@isu.edu

Caribou County Sun P.O. Box 815 169 S. First St. W. Soda Springs, ID 83276 208-547-3260 ccsun10@aol.com

Idaho Enterprise P.O. Box 205 100 E. 90 S. Malad City, ID 83252 208-766-4773 www.idahoenterprise.com newsdesk1@atcnet.net

The News Examiner P.O. Box 278 847 Washington St. Montpelier, ID 83254 208-847-0552 www.news-examiner.net newseditor@news-examiner.net Morning News P.O. Box 70 34 N. Ash St. Blackfoot, ID 83221 208-785-1100 www.am-news.com mnews@am.news.com

Power County Press P.O. Box 547 174 Idaho St. American Falls, ID 83211 208-226-5294 www.press-times.com press1@press-times.com

Preston Citizen P.O. Box 389 1250 Industrial Park Rd. Preston, ID 83263 208-852-0155 www.prestoncitizen.com editor@presscitizen.com

The Shelley Pioneer P.O. Box P 650 N. State St. Shelley, ID 83274 208-357-7661 www.theshelleypioneer.com info@theshelleypioneer.com

Sho-Ban News P.O. Box 900 Fort Hall, ID 83203 208-478-3701 www.shobannews.com shobnews@ida.net

Television Stations

KISU TV – PBS Channel 10 921 S. 8th Ave., Stop-8111 Pocatello, ID 83209 208-282-2857 www.idahoptv.org idptv@idahoptv.org

Radio Stations

Idaho Wireless P.O. Box 97 436 Main St. Pocatello, ID 83204 208-234-1290 sales@eastidahoradio.com KORR 104.1 FM www.korr104.com KOUU 1290 AM/102.9 FM www.countryclassicsidaho.com KSEI 930 AM KZBQ 93.9 FM KZBQ 102.5 FM www.kzbq.com

<u>KACH Radio</u> 1633 N. Radio Station Rd. Preston, ID 83263 208-852-1340 kach@plmw.com KACH 1340 AM www.kachradio.com

Jerome Cooperative Creamery

KPVI TV – NBC Channel 6 902 E. Sherman St. Pocatello, ID 83201 208-235-3152 www.kpvi.com newsroom@kpvi.com

<u>KVSI Radio</u> P.O. Box 340 Montpelier, ID 83254 208-847-1450 kvsi@dcdi.net www.kvsi.com KVSI 1450 AM/107.7 FM

<u>Rich Broadcasting</u> 902 E. Sherman St. Pocatello, ID 83201 208-524-5900 sandie@richbroadcasting.com KID 590 AM/92.1 FM/106.3 FM www.590.kid.com KID 96.1 FM/KCHQ 102.1 FM www.rivercounryfm.com KLLP 98.5 www.star98radio.com KPKY 94.9 FM/104.5 FM www.949therock.com

Photo Courtesy of Idaho State Historical Society



Idaho Falls, Rexburg, Challis, Salmon

Daily Newspapers

Post Register P.O. Box 1800 333 Northgate Mile Idaho Falls, ID 83403 208-522-1800 www.pressregister.com news@pressregister.com

Non-Daily Newspapers

Arco Advertiser P.O. Box 903 146 S. Front St. Arco, ID 83213 208-527-3038 arcoadv@aol.com

Blackfoot Morning News P.O. Box 70 34 N. Ash Blackfoot, ID 83221 208-785-1100 www.am-news.com mnews@am-news.com

Challis Messenger P.O. Box 405 310 E. Main Ave. Challis, ID 83226 208-879-4445 www.challismessenger.com info@challismessenger.com

The Idaho Scroll Brigham Young University-Idaho 525 S. Center St. Rexburg, ID 83440 208-496-3737 www.byuiscroll.org scrolleditor@byui.edu Jefferson Star P.O. Box 37 134 W. Main St. Rigby, ID 83442 208-745-8701 www.jeffersonstarnews.com info@jeffersonstarnews.com

Recorder Herald P.O. Box 310 519 Van Dreff St. Salmon, ID 83467 208-756-2221 rhnews@custertel.net

Standard Journal P.O. Box 10 23 S. 1st E. Rexburg, ID 83440 208-356-5441 www.uvsj.com editor@uvsj.com

Teton Valley News 75 N. Main St. Driggs, ID 83422 208-354-8101 www.tetonvalleynews.net editor@tetonvalleynews.net

Television Stations

KIDK TV – CBS Channel 3 1915 N. Yellowstone Highway Idaho Falls, ID 83401 208-525-2520 www.kidk.com newsdesk@localnews8.com

KIFI TV – ABC Channel 8 1915 N. Yellowstone Highway Idaho Falls, ID 83401 208-525-2520 www.localnews8.com newsdesk@localnews8.com

Radio Stations

Brigham Young University Idaho 525 Center St., 102UCB Rexburg, ID 83460 208-496-2022 isleb@byui.edu www.buyiradio.org KBYI 94.3 FM/KBYR 91.5 FM

Riverbend Communications 400 W. Sunnyside Rd. Idaho Falls, ID 83402 208-523-3722 spots@eiradio.com KCVI 101.5 FM www.kbear.fm KEIR 1260 AM www.eastidahonews.com KFTZ 103.3 FM www.z103.fm KLCE 97.3 FM www.klce.com KTHK 105.5 FM www.1055thehawk.com

Salmon River Communications 315 Riverfront Dr. Salmon, ID 83647 208-756-2218 www.ksraradio.com ksraswapshot@yahoo.com KSRA 960 AM/92.7 FM/94.3FM KXPI TV – FOX Channel 5 1915 N. Yellowstone Highway Idaho Falls, ID 83401 208-525-2520 www.foxeastidaho.com newsdesk@localnews8.com

Sand Hill Media Group 854 Lindsay Blvd. Idaho Falls, ID 83402 208-522-1101 **GENX 92.5 FM** www.x925.com contactus@925.com La Super Caliente 103.7 FM/104.5 FM www.lasupercaliente.com contactus@lasupercaliente.com KOEO 107.1 FM www.arrow107.com contactus@arrow107.com KSNA 100.7 FM www.100myfm.com contactus@100mvfm.com KSPZ 980 AM/94.5 FM/105.1 FM www.980thezone.com contactus@980thezone.com KUPI 99.1/99.5 FM www.99kupi.com contactus@99kupi.com

Source: Idaho Media 2017 Directory, Idaho Housing and Finance Association

Economy



Agriculture near Hazelton

Photo Courtesy of Idaho Tourism

Labor Force	2014	2015	2016	2017	2018
Civilian Labor Force	779,631	794,675	812,856	833,462	857,049
Unemployment	38,106	33,666	30,577	26,299	24,317
% Unemployed	4.9	4.2	3.8	3.2	2.8
Employment	741,525	761,009	782,279	807,163	832,732

Labor and Wages

Source: Labor Market Information website: lmi.idaho.gov, Idaho Department of Labor

Average Annual Employment & Wages Per Job

	2007		20	16	2017	
	Avg Empl	Avg Wage	Avg Empl	Avg Wage	Avg Empl	Avg Wage
Agriculture	21,588	\$27,725	24,603	\$34,039	24,654	\$35,464
Mining	2,290	\$66,779	2,366	\$71,658	2,172	\$71,315
Construction	31,217	\$38,153	39,479	\$41,605	42,716	\$42,803
Manufacturing	53,124	\$49,388	63,769	\$55,247	66,120	\$61,475
Trade, Utilities, & Transportation	120,169	\$31,671	134,814	\$37,643	136,734	\$38,821
Information	9,673	\$41,117	8,994	\$49,216	8,892	\$50,919
Financial Activities	26,881	\$41,606	29,914	\$52,481	30,953	\$53,873
Professional & Business Services	74,114	\$42,524	84,538	\$45,898	88,322	\$48,583
Educational & Health Services	80,572	\$35,329	94,933	\$40,754	96,364	\$40,904
Leisure & Hospitality	57,879	\$13,806	71,676	\$15,816	74,926	\$16,372
Other Services	15,303	\$24,190	17,321	\$28,578	17,923	\$30,083
Government	112,664	\$36,191	115,594	\$40,182	117,564	\$41,445

Source: Bureau of Economic Analysis, Idaho Department of Labor

Idaho Rankings in Employment & Labor

		US	NW
	Value	Ranking	Ranking*
Average Annual Pay (2016)	\$39,637	49	7
Unemployment Rate (2017)	2.9%	7	1
Labor Force: % Women (2016)	57.2%	30	6
Job Growth (2016–2017)	2.1%	7	4
% Emp: Construction (2017)	6.1%	7	4
% Emp: Manufacturing (2017)	9.4%	21	2
% Emp: Mining/Logging (2017)	0.5%	13	4
% Emp: Ed and Health Svcs (2017)	14.8%	29	2

*Idaho's rank relative to the state's six neighbors: Montana, Wyoming, Utah, Nevada, Oregon and Washington. Values are Ranked from High to Low (Highest = 1)

Source: Idaho Fiscal Facts 2018: A Legislator's Handbook of Facts, Figures, & Trends

County Name	Labor Force	Employed	Unemployed	% Unemployed
Ada	244,525	238,510	6,015	2.5%
Adams	1,722	1,628	94	5.5%
Bannock	41,686	40,547	1,139	2.7%
Bear Lake	2,835	2,753	82	2.9%
Benewah	4,021	3,835	186	4.6%
Bingham	23,357	22,724	633	2.7%
Blaine	12,323	12,032	291	2.4%
Boise	3,329	3,188	141	4.2%
Bonner	19,610	18,807	803	4.1%
Bonneville	55,403	54,077	1,326	2.4%
Boundary	5,296	5,061	235	4.4%
Butte	1,382	1,338	44	3.2%
Camas	690	674	16	2.3%
Canyon	100,275	97,188	3,087	3.1%
Caribou	3,831	3,723	108	2.8%
Cassia	11,750	11,488	262	2.2%
Clark	405	393	12	3.0%
Clearwater	2,925	2,728	197	6.7%
Custer	2,190	2,102	88	4.0%
Elmore	11,416	11,044	372	3.3%
Franklin	6,920	6,772	148	2.1%
Fremont	7,781	7,592	189	2.4%
Gem	8,141	7,862	279	3.4%
Gooding	8,105	7,910	195	2.4%
Idaho	6,426	6,125	301	4.7%
Jefferson	13,488	13,183	305	2.3%
Jerome	11,963	11,659	304	2.5%
Kootenai	77,765	75,065	2,700	3.5%
Latah	20,267	19,769	498	2.5%
Lemhi	3,511	3,354	157	4.5%
Lewis	1,637	1,547	90	5.5%
Lincoln	2,738	2,646	92	3.4%
Madison	21,678	21,304	374	1.7%
Minidoka	11,031	10,753	278	2.5%
Nez Perce	21,053	20,474	579	2.8%
Oneida	2,339	2,288	51	2.2%
Owyhee	5,448	5,252	196	3.6%
Payette	11,535	11,122	413	3.6%
Power	4,090	3,972	118	2.9%
Shoshone	5,068	4,777	291	5.7%
Teton	6,407	6,263	144	2.2%
Twin Falls	40,747	39,651	1,096	2.7%
Valley	5,313	5,113	200	3.8%
Washington	4,632	4,440	192	4.1%

Annual Average Labor Force (2018)

Source: Local Area Unemployment Statistics, County Data: US Department of Labor, Bureau of Labor Statistics

Per Capita Income						
	2013	2014	2015	2016	2017	
State of Idaho	\$36,146	\$37,153	\$38,392	\$40,508	\$41,826	
United States	\$44,765	\$46,414	\$48,112	\$49,831	\$51,640	

Source: Work Force Trends, Idaho Department of Labor

County Per Capita Income (2017)

	v 1		
Ada	\$49,900	Gem	\$36,225
Adams	\$36,851	Gooding	\$56,256
Bannock	\$36,987	Idaho	\$32,369
Bear Lake	\$37,634	Jefferson	\$33,779
Benewah	\$35,520	Jerome	\$38,279
Bingham	\$35,535	Kootenai	\$42,224
Blaine	\$102,546	Latah	\$39,575
Boise	\$43,549	Lemhi	\$40,056
Bonner	\$39,310	Lewis	\$44,577
Bonneville	\$45,413	Lincoln	\$34,342
Boundary	\$34,576	Madison	\$25,132
Butte	\$37,885	Minidoka	\$37,706
Camas	\$37,216	Nez Perce	\$42,487
Canyon	\$31,370	Oneida	\$34,831
Caribou	\$38,020	Owyhee	\$35,410
Cassia	\$44,132	Payette	\$38,509
Clark	\$38,562	Power	\$36,969
Clearwater	\$34,454	Shoshone	\$35,285
Custer	\$42,868	Teton	\$37,314
Elmore	\$36,239	Twin Falls	\$38,291
Franklin	\$34,781	Valley	\$46,550
Fremont	\$35,638	Washington	\$34,313

Source: US Dept. of Commerce, Bureau of Economic Analysis: Regional Data

Major Private Employers

Business	Industry
Albertsons	Retail Trade
Battelle Energy Alliance	Professional & Technical Services
Brigham Young University Idaho	Private Education
Hewlett-Packard Company	Technology & Manufacturing
Idaho Power Co	Public Utilities
J. R. Simplot Company	Manufacturing
Kootenai Medical Center	Health Services
Micron Technology	Technology & Manufacturing
Saint Alphonsus Regional Medical Center	Health Services
St. Lukes Regional Medical Center	Health Services
Wal-Mart	Retail Trade
Wells Fargo Bank	Banking

Source: Work Force Trends, Idaho Department of Labor



Stanley, Idaho

Photo Courtesy of Jodi Doggett

Agriculture

Agriculture		Ranking	
	Value	US	NW*
Number of Farms (2016)	24,300	34	4
Avg Acres Per Farm (2016)	486	14	5
Farm Income: Crops (2016)	\$2,809,522,000	21	3
Farm Income: Livestock (2016)	\$4,300,405,000	12	1
Farm Income: Gov't Pymts (2016)	\$158,281,000	25	3
Acres Planted (2017)	4,195,000	21	2
Acres Harvested (2017)	4,064,000	22	2

*Idaho's rank relative to the state's six neighbors: Montana, Wyoming, Utah, Nevada, Oregon and Washington. Values are Ranked from High to Low (Highest = 1)

Source: Idaho Fiscal Facts 2018: A Legislator's Handbook of Facts, Figures, & Trends

Cash Receipts Breakdown - Livestock & Crops

2017 Livestock Cash Receipts	\$4,380,506,000
2017 Crops Cash Receipts	\$2,962,456,000
2017 Total Cash Receipts	\$7,342,962,000

Source: Idaho Agriculture Facts 2017, Idaho State Department of Agriculture

2017 Top Idaho	Commodities
----------------	-------------

Potatoes 1 34 Trout 1 46 Austrian Winter Peas 1 43 Barley 1 34 Alfalfa Hay 2 8 Sugarbeets 2 18 Wrinkled Seed Peas 2 30 Hops 2 13 Peppermint Oil 2 29 Cheese 3 8 Prunes & Plums (Fresh) 3 21 Milk 4 7 Oniona (Dry) 4 8 Lentils 4 4 Milk Cows 4 6 Spring Wheat 4 8 Dry Edible Beans 5 8 Dry Edible Peas 6 2 Canola 7 1 Sheep and Lambs 7 4 Winter Wheat 7 7 All Hay 8 4	Product	Rank	% of US
Austrian Winter Peas 1 43 Barley 1 34 Alfalfa Hay 2 8 Sugarbeets 2 18 Wrinkled Seed Peas 2 30 Hops 2 13 Peppermint Oil 2 29 Cheese 3 8 Prunes & Plums (Fresh) 3 21 Milk 4 7 Oniona (Dry) 4 8 Lentils 4 4 Milk Cows 4 6 Spring Wheat 4 8 Dry Edible Beans 5 8 Dry Edible Peas 6 2 Canola 7 1 Sheep and Lambs 7 4 Winter Wheat 7 4 Wool 7 7 All Hay 8 4	Potatoes	1	34
Barley 1 34 Alfalfa Hay 2 8 Sugarbeets 2 18 Wrinkled Seed Peas 2 30 Hops 2 13 Peppermint Oil 2 29 Cheese 3 8 Prunes & Plums (Fresh) 3 21 Milk 4 7 Oniona (Dry) 4 8 Lentils 4 4 Milk Cows 4 6 Spring Wheat 4 8 Dry Edible Beans 5 8 Dry Edible Peas 6 2 Canola 7 1 Sheep and Lambs 7 4 Wool 7 7 All Hay 8 4	Trout	1	46
Alfalfa Hay 2 8 Sugarbeets 2 18 Wrinkled Seed Peas 2 30 Hops 2 13 Peppermint Oil 2 29 Cheese 3 8 Prunes & Plums (Fresh) 3 21 Milk 4 7 Oniona (Dry) 4 8 Lentils 4 4 Milk Cows 4 6 Spring Wheat 4 8 Dry Edible Beans 5 8 Dry Edible Peas 6 2 Canola 7 1 Sheep and Lambs 7 4 Wool 7 7 All Hay 8 4	Austrian Winter Peas	1	43
Sugarbeets218Wrinkled Seed Peas230Hops213Peppermint Oil229Cheese38Prunes & Plums (Fresh)321Milk47Oniona (Dry)48Lentils44Milk Cows46Spring Wheat48Dry Edible Beans58Dry Edible Peas62Canola71Sheep and Lambs74Winter Wheat74Wool77All Hay84	Barley	1	34
Wrinkled Seed Peas230Hops213Peppermint Oil229Cheese38Prunes & Plums (Fresh)321Milk47Oniona (Dry)48Lentils44Milk Cows46Spring Wheat48Dry Edible Beans58Dry Edible Peas62Canola71Sheep and Lambs74Winter Wheat74Wool77All Hay84	Alfalfa Hay	2	8
Hops213Peppermint Oil229Cheese38Prunes & Plums (Fresh)321Milk47Oniona (Dry)48Lentils44Milk Cows46Spring Wheat48Dry Edible Beans58Dry Edible Peas62Canola71Sheep and Lambs74Winter Wheat74Wool77All Hay84	Sugarbeets	2	18
Peppermint Oil229Cheese38Prunes & Plums (Fresh)321Milk47Oniona (Dry)48Lentils44Milk Cows46Spring Wheat48Dry Edible Beans58Dry Edible Peas62Canola71Sheep and Lambs74Winter Wheat74Wool77All Hay84	Wrinkled Seed Peas	2	30
Cheese38Prunes & Plums (Fresh)321Milk47Oniona (Dry)48Lentils44Milk Cows46Spring Wheat48Dry Edible Beans58Dry Edible Peas62Canola71Sheep and Lambs74Winter Wheat74Wool77All Hay84	Hops	2	13
Prunes & Plums (Fresh)321Milk47Oniona (Dry)48Lentils44Milk Cows46Spring Wheat48Dry Edible Beans58Dry Edible Peas62Canola71Sheep and Lambs74Winter Wheat74Wool77All Hay84	Peppermint Oil	2	29
Milk47Oniona (Dry)48Lentils44Milk Cows46Spring Wheat48Dry Edible Beans58Dry Edible Peas62Canola71Sheep and Lambs74Winter Wheat74Wool77All Hay84	Cheese	3	8
Oniona (Dry)48Lentils44Milk Cows46Spring Wheat48Dry Edible Beans58Dry Edible Peas62Canola71Sheep and Lambs74Winter Wheat74Wool77All Hay84	Prunes & Plums (Fresh)	3	21
Lentils44Milk Cows46Spring Wheat48Dry Edible Beans58Dry Edible Peas62Canola71Sheep and Lambs74Winter Wheat74Wool77All Hay84	Milk	4	7
Milk Cows46Spring Wheat48Dry Edible Beans58Dry Edible Peas62Canola71Sheep and Lambs74Winter Wheat74Wool77All Hay84	Oniona (Dry)	4	8
Spring Wheat48Dry Edible Beans58Dry Edible Peas62Canola71Sheep and Lambs74Winter Wheat74Wool77All Hay84	Lentils	4	4
Dry Edible Beans58Dry Edible Peas62Canola71Sheep and Lambs74Winter Wheat74Wool77All Hay84	Milk Cows	4	6
Dry Edible Peas62Canola71Sheep and Lambs74Winter Wheat74Wool77All Hay84	Spring Wheat	4	8
Canola71Sheep and Lambs74Winter Wheat74Wool77All Hay84	Dry Edible Beans	5	8
Sheep and Lambs74Winter Wheat74Wool77All Hay84	Dry Edible Peas	6	2
Winter Wheat74Wool77All Hay84	Canola	7	1
Winter Wheat74Wool77All Hay84	Sheep and Lambs	7	4
All Hay 8 4		7	4
	Wool	7	7
Honey 8 3	All Hay	8	4
1101109	Honey	8	3
All Cattle and Calves 12 3		12	3

Source: Idaho Agriculture Facts 2017, Idaho State Department of Agriculture

Idaho Food and Agriculture Products Exported (2018)			
Commodity	\$ (Millions)		
Dairy	\$356.2		
Processed Vegetables	\$296.0		
Wheat	\$295.7		
Beef	\$179.2		
Fresh Vegetables	\$157.7		
Feeds	\$106.2		
Processed Grain Products	\$74.6		
Livestock	\$61.8		
Hides and Skins	\$35.7		
Corn	\$16.1		
Poultry	\$8.7		
Pork	\$3.4		
Fresh Fruits	\$3.0		
Processed Fruits	\$2.7		
Vegetable Oils	\$1.0		
Other	\$383.0		
Total	\$1,992.9		

Source: Idaho Agriculture Facts 2017, Idaho State Department of Agriculture

Commodity	Harvested Acres	Cash Receipts (\$1000)
Milk (all)	N/A	\$2,515,844
Cattle and Calves	N/A	\$1,376,883
Potatoes	310,000	\$974,966
Нау	1,430,000	\$717,832
Wheat	1,109,000	\$426,305
Sugarbeets	166,000	\$292,040
Barley	510,000	\$230,138
Corn (Grain)	115,000	\$99,216
Dry Edible Beans	178,000	\$83,030
Hops	7,000	\$68,796
Onions	8,000	\$47,483
Peppermint	16,000	\$29,568
Apples	2,100	\$8,150
Dry Edible Peas	13,000	\$2,855
Lentils	35,000	\$8,789
Peaches	800	\$6,629
Honey	N/A	\$7,482
Oats	10,000	\$1,938

Source: Idaho Agriculture Facts 2017, Idaho State Department of Agriculture



Where Idaho Agricultural Exports Go: 2017 Export Market Share

Country	% Market Share
Canada	26.05%
Mexico	20.45%
China	7.41%
South Korea	6.79%
Japan	5.57%
Netherlands	5.18%
Spain	3.41%
Australia	2.96%
Peru	1.58%
Singapore	1.30%
Philippines	1.24%
Chile	1.14%
Thailand	1.04%
Taiwan	1.00%
Other	14.88%

Source: Idaho Agriculture Facts 2017 Idaho State Department of Agriculture

Transportation

11 and poi tation			
		Ranl	king
	Value	US	NW*
Per Cap Fed Highway Fund (2016)	\$173	12	3
% Federally Funded Road & Street Miles (2016)	22.8	36	4
Pub Road & Street Mileage (2016)	51,342	35	4
Highway Fatalities Per 100 Million Vehicle Miles (2015)	1.3	15	3
Alcohol Related Fatalities as a % of all Highway Fatalities (2016)	35	17	2
Safety Belt Usage Rate (2016)	82.9%	39	5
Vehicle Registrations (2016)	1,842,245	37	5
% Fatalities Young Drivers (2015)	7.9	5	2

*Idaho's rank relative to the state's six neighbors: Montana, Wyoming, Utah, Nevada, Oregon and Washington. Values are Ranked from High to Low (Highest = 1)

Source: Idaho Fiscal Facts 2017: A Legislator's Handbook of Facts, Figures, & Trends

Revenue and Expenditures

GLOSSARY OF TERMS

Fiscal Year (FY): The accounting year used by the state, July 1 of a given year through June 30 of the following year.

Appropriation:

1. Annual fixed budgets that state officers, departments and institutions may not exceed.

2. That portion of the total state budget allocated by the Legislature to a state agency or program for one fiscal year.

Classification of funds:

1. General: The state's primary source of revenue. In FY 2010 General Fund revenue came from taxes on tobacco and alcohol (1.8%), corporate income tax (4.3%), sales tax (42.2%), individual income tax (46.9%), and the remainder from a variety of other taxes and certain licenses and fees not specifically appropriated to any other fund (4.8%). General tax revenues are used to finance the operations of state government that do not have their own dedicated source of revenue, such as education and prisons.

2. Dedicated/Other: Represents revenue received from a specified source or sources, and disbursed for a specific function or government as required by law. For example, the Department of Fish & Game receives no General Fund money. Instead, the revenue generated by the sale of fishing and hunting licenses and tags is dedicated exclusively to paying for the department's fish and wildlife management and activities.

3. Federal: Identifies moneys from the federal government for specified state administered services.

By Revenue Source	FY 2019	FY 2020	% Chg
Individual Income Tax	\$1,661.1	\$1,779.7	7.1%
Corporate Income Tax	\$283.2	\$264.1	(6.7%)
Sales Tax	\$1,597.7	\$1,691.3	5.9%
All Other Sources	\$192.6	\$193.5	0.5%
Revenues*	\$3,734.6	\$3,734.6	5.2%

General Fund Revenues (Millions)

*The FY 2020 revenue forecast was revised Aug 2019 and is \$128.8M less than originally forecast in January 2019

Source: Idaho Fiscal Facts 2019: A Legislator's Handbook of Facts, Figures, & Trends

General Fund Appropr	General Fund Appropriations (Millions)				
By Functional Area	FY 2019	FY 2020	% Chg		
Education	\$2,295.3	\$2,427.1	5.7%		
Economic Development	\$39.5	\$46.0	16.5%		
Law & Justice	\$362.3	\$374.6	3.4%		
Natural Resources	\$50.2	\$52.3	4.2%		
Health & Human Services	\$784.9	\$885.4	12.8%		
General Government	\$120.5	\$124.9	3.7%		
Revenues*	\$3,652.7	\$3,910.4	7.1%		

Conoral Fund Appropriations (Millions)

*Totals may not add due to rounding

Source: Idaho Fiscal Facts 2019: A Legislator's Handbook of Facts, Figures, & Trends

	•	-	
By Fund Source	FY 2019	FY 2020	% Chg
General Fund	\$3,652.7	\$3,910.4	7.1%
Dedicated Funds	\$1,785.6	\$1,793.8	0.5%
Federal Funds	\$2,886.2	\$3,257.6	12.9%
Total Sources*	\$8,324.5	\$8,961.8	7.7%

Appropriations by Fund Source (Millions)

*Totals may not add due to rounding

Source: Idaho Fiscal Facts 2019: A Legislator's Handbook of Facts, Figures, & Trends

ini i unuo rippi opriud	(10110)	
By Functional Area	FY 2019	FY 2020	% Chg
Education	\$3,007.4	\$3,180.0	5.7%
Economic Development	\$1,015.2	\$1,099.5	8.3%
Law and Justice	\$485.6	\$489.2	0.7%
Natural Resources	\$311.7	\$330.5	6.0%
Health and Human Services	\$3,074.1	\$3,441.5	11.9%
General Government	\$430.4	\$421.0	(2.2%)
Total Appropriations*	\$8,324.5	\$8,961.8	7.7%

All Funds Appropriations (Millions)

*Totals may not add due to rounding

Source: Idaho Fiscal Facts 2019: A Legislator's Handbook of Facts, Figures, & Trends

Lands

Idaho Land Ownership

Description	Acres	% of Total
Federal Land	33,578,441	62.9%
BLM	11,771,810	22.0%
USFS	20,361,678	38.1%
Other*	1,444,952	2.7%
Water	310,539	0.6%
State Land	2,747,864	5.1%
Endowments	2,483,837	4.7%
Fish & Game	223,573	0.4%
Parks & Recreation	40,454	0.1%
Private Land	15,841,229	29.7%
Tribal Land	935,652	1.8%
Total	53,413,725	100.0%

*Includes NPS, NWR, Military/DOD, DOE, COE, BOR

** Includes Bereau of Indian Affairs and reservations

Idaho is the 14th largest state. Its 53 million acres include 500,000 acres of lakes, reservoirs and rivers.

Source: Idaho Fiscal Facts 2019: A Legislator's Handbook of Facts, Figures, & Trends

			1 2 2		
County	Federal	%	State & Tribal	Private	Total
Custer	2,919,413	92%	54,739	178,702	3,158,302
Lemhi	2,637,768	90%	37,822	241,277	2,920,956
Butte	1,245,031	87%	13,249	173,402	1,431,682
Valley	2,044,509	86%	67,987	264,242	2,388,457
Idaho	4,527,346	83%	112,149	785,195	5,437,765
Owyhee	3,860,625	78%	472,097	587,200	4,926,001
Blaine	1,305,378	77%	60,953	327,645	1,697,890
Lincoln	585,229	76%	22,246	163,522	771,154
Shoshone	1,266,008	75%	74,187	347,438	1,690,306
Boise	895,854	73%	87,553	233,240	1,220,059
Elmore	1,388,308	70%	120,425	468,354	1,985,283
Clark	738,107	65%	79,270	310,666	1,128,044
Camas	442,495	64%	27,861	218,330	688,686
Adams	560,592	64%	41,013	273,648	875,428
Boundary	493,774	60%	118,742	198,580	817,744
Freemont	709,079	58%	115,600	380,932	1,212,499
Gooding	253,483	54%	21,190	193,043	469,537
Cassia	881,913	53%	53,078	712,257	1,650,360
Oneida	404,889	53%	12,979	350,264	768,132
Clearwater	820,373	52%	247,072	519,809	1,591,439
Minidoka	246,028	50%	7,668	231,861	487,526
Twin Falls	619,461	50%	29,586	581,910	1,233,451
Bonneville	600,188	49%	59,548	534,372	1,216,322
Bear Lake	300,093	47%	19,783	316,890	636,910
Jefferson	332,294	47%	29,515	341,710	707,448
Ada	294,202	43%	46,956	333,686	678,788
Caribou	452,940	39%	168,911	520,487	1,151,322
Bonner		39%	170,714		1,131,322
	481,470	37%		462,187	
Jerome	143,214	37%	7,989	232,936	385,295
Gem	133,975		19,604	205,246	361,383
Washington	347,220	37%	72,482	518,908	938,633
Teton	95,822	33%	1,637	190,739	288,198
Franklin	138,419	32%	13,284	275,573	427,275
Power	281,606	31%	188,400	446,775	922,423
Kootenai	253,790	30%	60,821	480,926	837,879
Bannock	194,861	27%	162,830	375,418	734,554
Bingham	353,386	26%	380,720	618,300	1,356,449
Payette	65,006	25%	8,532	184,914	260,479
Madison	60,823	20%	22,060	219,109	302,959
Latah	110,035	16%	36,362	542,941	689,338
Benewah	45,931	9%	124,543	328,940	501,954
Nez Perce	30,028	6%	149,519	361,876	545,010
Canyon	14,366	4%	4,196	362,080	385,796
Lewis	3,107	1%	57,644	245,699	307,046
TOTALS	33,578,441	63%	3,683,517	15,841,229	53,413,725

Land Ownership by County (in acres)

Source: Idaho Fiscal Facts 2019: A Legislator's Handbook of Facts, Figures, & Trends

Economy and Industry Total Housing Units (2017)-Estimate

	0		
Ada	172,399	Gem	7,224
Adams	2,672	Gooding	6,169
Bannock	33,870	Idaho	8,757
Bear Lake	4,045	Jefferson	9,105
Benewah	4,706	Jerome	8,397
Bingham	16,513	Kootenai	67,941
Blaine	15,287	Latah	16,626
Boise	5,441	Lemhi	4,828
Bonner	24,935	Lewis	1,909
Bonneville	41,593	Lincoln	1,994
Boundary	5,359	Madison	13,292
Butte	1,338	Minidoka	7,942
Camas	810	Nez Perce	17,686
Canyon	73,265	Oneida	1,967
Caribou	3,268	Owyhee	4,857
Cassia	8,619	Payette	9,263
Clark	553	Power	2,992
Clearwater	4,555	Shoshone	7,096
Custer	3,196	Teton	5,610
Elmore	12,394	Twin Falls	32,465
Franklin	4,726	Valley	12,097
Fremont	8,813	Washington	4,622
		Total	701,196

Source: US Census Bureau

Hagerman State Bank

Photo Courtesy of Laura Weston





Eastern Idaho Fairgrounds

Photo Courtesy of Idaho State Historical Society

Average Cost of Living (2019)

Based on average housing costs, utilities, health care, transportation, groceries, and other services, Idaho ranks 6th for lowest cost-of-living in the US. The national average index is 100.00. A state with an index of 95.00 has a cost-of-living that is 5% lower than the national average. The list below provides a comparison of the relative cost-of-living in the western states.

State	Index
Idaho	92.3
Wyoming	89.3
Utah	98.4
New Mexico	87.5
Arizona	97.0
Montana	106.9
Colorado	105.6
Nevada	108.5
Washington	110.7
Oregon	134.2
California	151.7

Source: Missouri Economic Research and Information Center

Export Markets for Idaho Goods (2018)

Canada	\$925,998,492
Taiwan	\$675,149,257
China	\$417,262,119
Singapore	\$345,039,391
Mexico	\$230,105,083
Japan	\$215,164,194
United Kingdom	\$188,815,187
Malaysia	\$111,042,237
Hong Kong	\$109,056,204
South Korea	\$107,624,407

Source: Idaho Department of Commerce

Idaho Exports (2018)

Description	Export Totals	% Change since 2017		
Semiconductors & Industrial	\$2,240,207,985	9.12		
Food & Agriculture	\$849,609,646	2.44		
Fertilizer, Pesticide, Chemicals	\$200,533,363	-3.44		
Transportation Equipment	\$186,814,901	10.07		
Mining Products	\$156,141,902	-18.33		
Wood, Paper, Pulp, Printing	\$143,559,039	-7.51		
Personal Care Products	\$89,865,849	-3.18		
Fabricated Metal Products	\$60,242,856	-12.68		
Other	\$47,976,906	8.35		
Office, Home, Outdoor	\$33,199,779	-20.90		
Apparel	\$8,718,441	14.91		
Textiles	\$4,722,773	100.89		

Source: Idaho Department of Commerce

Demographics



Sacajawea Festival

Photo courtesy of Idaho Tourism

County	population 2010	population est. 2019	# change from 2010	% change from 2010	2010 rank	2019 rank
State	1,567,582	1,790,182	222,600	14.20%		
Ada	392,365	469,966	77,601	19.78%	1	1
Adams	3,976	4,250	274	6.89%	40	40
Bannock	82,839	87,138	4,299	5.19%	5	5
Bear Lake	5,986	6,050	64	1.07%	36	36
Benewah	9,285	9,226	-59	-0.64%	30	30
Bingham	45,607	46,236	629	1.38%	7	7
Blaine	21,376	22,601	1,225	5.73%	17	17
Boise	7,028	7,634	606	8.62%	34	34
Bonner	40,877	44,727	3,850	9.42%	8	8
Bonneville	104,234	116,854	12,620	12.11%	4	4
Boundary	10,972	11,948	976	8.90%	26	25
Butte	2,891	2,611	-280	-9.69%	42	42
Camas	1,117	1,127	10	0.90%	43	43
Canyon	188,923	223,499	34,576	18.30%	2	2
Caribou	6,963	7,060	97	1.39%	35	35
Cassia	22,952	23,864	912	3.97%	14	15
Clark	982	852	-130	-13.24%	44	44
Clearwater	8,761	8,758	-3	-0.03%	31	31
Custer	4,368	4,280	-88	-2.01%	38	39
Elmore	27,038	27,259	221	0.82%	12	13
Franklin	12,786	13,726	940	7.35%	23	22
Fremont Gem	13,242	13,168	-74	-0.56%	22 19	23 19
Gooding	16,719 15,464	17,634 15,196	915 -268	5.47% -1.73%	21	21
Idaho	15,404	16,513	-208	-1.73%	21	21
Jefferson	26,140	29,439	3,299	12.62%	13	12
Jerome	20,140	29,439	1,641	7.33%	15	14
Kootenai	138,494	161,505	23,011	16.62%	3	3
Latah	37,244	39,304	2,060	5.53%	11	11
Lemhi	7,936	7,961	25	0.32%	32	32
Lewis	3,821	3,861	40	1.05%	41	41
Lincoln	5,208	5,360	152	2.92%	37	37
Madison	37,536	40,134	2,598	6.92%	10	10
Minidoka	20,069	20,825	756	3.77%	18	18
Nez Perce	39,265	40,408	1,143	2.91%	9	9
Oneida	4,286	4,488	202	4.71%	39	38
Owyhee	11,526	11,693	167	1.45%	25	26
Payette	22,623	23,551	928	4.10%	15	16
Power	7,817	7,768	-49	-0.63%	33	33
Shoshone	12,765	12,796	31	0.24%	24	24
Teton	10,170	11,640	1,470	14.45%	28	27
Twin Falls	77,230	86,081	8,851	11.46%	6	6
Valley	9,862	11,041	1,179	11.95%	29	28
Washington	10,198	10,161	-37	-0.36%	27	29

Idaho County Population Figures 2000 – 2016

2010 populations from US Census Bureau

2019 population estimates: http://worldpopulationreview.com/us-counties/id/

County	1920	1930	1940	1950	1960
Ada	35,213	37,925	50,401	70,649	93,460
Adams	2,966	2,867	3,407	3,347	2,978
Bannock	27,532	31,266	34,759	41,745	49,342
Bear Lake	8,783	7,872	7,911	6,834	7,148
Benewah	6,997	6,371	7,332	6,173	6,036
Bingham	18,310	18,561	21,044	23,271	28,218
Blaine	4,473	3,768	5,295	5,384	4,598
Boise	1,822	1,847	2,333	1,776	1,646
Bonner	12,957	13,152	15,667	14,853	15,587
Bonneville	17,501	19,664	25,697	30,210	46,906
Boundary	4,474	4,555	5,987	5,908	5,809
Butte	2,940	1,934	1,877	2,722	3,498
Camas	1,730	1,411	1,360	1,079	917
Canyon	26,932	30,930	40,987	53,597	57,662
Caribou	2,191	2,121	2,284	5,576	5,976
Cassia	15,659	13,116	14,430	14,629	16,121
Clark	1,886	1,122	1,005	918	915
Clearwater	4,993	6,599	8,243	8,217	8,548
Custer	3,550	3,162	3,549	3,318	2,996
Elmore	5,087	4,491	5,518	6,687	16,719
Franklin	8,650	9,379	10,229	9,867	8,457
Fremont	10,380	9,924	10,304	9,351	8,679
Gem	6,427	7,419	9,544	8,730	9,127
Gooding	7,548	7,580	9,257	11,101	9,544
Idaho	11,749	10,107	12,691	11,423	13,542
Jefferson	9,441	9,171	10,762	10,495	11,672
Jerome	5,729	8,358	9,900	12,080	11,712
Kootenai	17,878	19,469	22,283	24,947	29,556
Latah	18,092	17,798	18,804	20,971	21,170
Lemhi	5,164	4,643	6,521	6,278	5,816
Lewis	5,851	5,238	4,666	4,208	4,423
Lincoln	3,446	3,242	4,230	4,256	3,686
Madison	9,167	8,316	9,186	9,156	9,417
Minidoka	9,035	8,403	9,870	9,785	14,394
Nez Perce	15,253	17,591	18,873	22,658	27,066
Oneida	6,723	5,870	5,417	4,387	3,603
Owyhee	4,694	4,103	5,652	6,307	6,375
Payette	7,021	7,318	9,511	11,921	12,363
Power	5,105	4,457	3,965	3,988	4,111
Shoshone	14,250	19,060	21,230	22,806	20,876
Teton	3,921	3,573	3,601	3,204	2,639
Twin Falls	28,398	29,828	36,403	40,979	41,842
Valley	2,524	3,488	4,035	4,270	3,663
Washington	9,424	7,962	8,853	8,576	8,378
		/	/	, -	/ -

Historical Populations by County 1920 through 1960

Source: US Census Bureau, April 2011

County	1970	1980	1990	2000	2010
Ada	112,230	173,125	205,775	300,904	392,365
Adams	2,877	3,347	3,254	3,476	3,976
Bannock	52,200	65,421	66,026	75,565	82,839
Bear Lake	5,801	6,931	6,084	6,411	5,986
Benewah	6,230	8,292	7,937	9,171	9,285
Bingham	29,167	36,489	37,583	41,735	45,607
Blaine	5,749	9,841	13,552	18,991	21,376
Boise	1,763	2,999	3,509	6,670	7,028
Bonner	15,560	24,163	26,622	36,835	40,877
Bonneville	52,457	65,980	72,207	82,522	104,234
Boundary	5,484	7,289	8,332	9,871	10,972
Butte	2,925	3,342	2,918	2,899	2,891
Camas	728	818	727	991	1,117
Canyon	61,288	83,756	90,076	131,441	188,923
Caribou	6,534	8,695	6,963	7,304	6,963
Cassia	17,017	19,427	19,532	21,416	22,952
Clark	741	798	762	1,022	982
Clearwater	10,871	10,390	8,505	8,930	8,761
Custer	2,967	3,385	4,133	4,342	4,368
Elmore	17,479	21,565	21,205	29,130	27,038
Franklin	7,373	8,895	9,232	11,329	12,786
Fremont	8,710	10,813	10,937	11,819	13,242
Gem	9,387	11,972	11,844	15,181	16,719
Gooding	8,645	11,874	11,633	14,155	15,464
Idaho	12,891	14,769	13,783	15,511	16,267
Jefferson	11,740	15,304	16,543	19,155	26,140
Jerome	10,253	14,840	15,138	18,342	22,374
Kootenai	35,332	59,770	69,795	108,685	138,494
Latah	24,898	28,749	30,617	34,935	37,244
Lemhi	5,566	7,460	6,899	7,806	7,936
Lewis	3,867	4,118	3,516	3,747	3,821
Lincoln	3,057	3,436	3,308	4,044	5,208
Madison	13,452	19,480	23,674	27,467	37,536
Minidoka	15,731	19,718	19,361	20,174	20,069
Nez Perce	30,376	33,220	33,754	37,410	39,265
Oneida	2,864	3,258	3,492	4,125	4,286
Owyhee	6,422	8,272	8,392	10,644	11,526
Payette	12,401	15,825	16,434	20,578	22,623
Power	4,864	6,844	7,086	7,538	7,817
Shoshone	19,718	19,226	13,931	13,771	12,765
Teton	2,351	2,897	3,439	5,999	10,170
Twin Falls	41,807	52,927	53,580	64,284	77,230
Valley	3,609	5,604	6,109	7,651	9,862
Washington	7,633	8,803	8,550	9,977	10,198
State Total	713,015	944,127	1,006,749	1,293,953	1,567,582
otate iotai	/ 10,010	/ 1,1,1,2/	2,000,717	_,_,0,,00	1,007,001

Historical Populations by County 1970 through 2010

Source: US Census Bureau, April 2011

Idaho City Populations 2000 – 2010

City	04/01/2000	04/01/2010	# Change 2000 – 2010	% Change 2000 – 2010
Aberdeen	1,840	1,994	154	8.4%
Acequia	144	124	-20	-13.9%
Albion	262	267	5	1.9%
American Falls	4,111	4,457	346	8.4%
Ammon	6,187	13,816	7,629	123.3%
Arco	1,026	995	-31	-3.0%
Arimo	348	355	7	2.0%
Ashton	1,129	1,127	-2	-0.2%
Athol	676	692	16	2.4%
Atomic City	25	29	4	16.0%
Bancroft	382	377	-5	-1.3%
Basalt	419	394	-25	-6.0%
Bellevue	1,876	2,287	411	21.9%
Blackfoot	10,419	11,899	1,480	14.2%
Bliss	275	318	43	15.6%
Bloomington	273	206	-45	-17.9%
Boise City	185,787	205,671	19,884	10.7%
Bonners Ferry	2,515	2,543	28	1.1%
Bovill	305	2,343	-45	-14.8%
Buhl	3,985	4,122	-45	-14.8%
	,	,	1,029	
Burley	9,316	10,345	,	11.0%
Butte City	76	74	-2	-2.6%
Caldwell	25,967	46,237	20,270	78.1%
Cambridge	360	328	-32	-8.9%
Carey	513	604	91	17.7%
Cascade	997	939	-58	-5.8%
Castleford	277	226	-51	-18.4%
Challis	909	1,081	172	18.9%
Chubbuck	9,700	13,922	4,222	43.5%
Clark Fork	530	536	6	1.1%
Clayton	27	7	-20	-74.1%
Clifton	213	259	46	21.6%
Coeur d'Alene	34,514	44,137	9,623	27.9%
Cottonwood	944	900	-44	-4.7%
Council	816	839	23	2.8%
Craigmont	556	501	-55	-9.9%
Crouch	154	162	8	5.2%
Culdesac	378	380	2	0.5%
Dalton Gardens	2,278	2,335	57	2.5%
Dayton	444	463	19	4.3%
Deary	552	506	-46	-8.3%
Declo	338	343	5	1.5%
Dietrich	150	332	182	121.3%
Donnelly	138	152	14	10.1%
Dover	342	556	214	62.6%
Downey	613	625	12	2.0%
Driggs	1,100	1,660	560	50.9%
Drummond	1,100	1,000	1	6.7%
Dubois	647	677	30	4.6%
		19,908		4.6% 79.6%
Eagle Fact Hone	11,085		8,823	
East Hope	200	210	10	5.0%
Eden	411	405	-6	-1.5%

Idaho City Populations 2000 – 2010 (continued)

City	04/01/2000	04/01/2010	# Change 2000 – 2010	% Change 2000 – 2010
Elk River	156	125	-31	-19.9%
Emmett	5,490	6,557	1,067	19.4%
Fairfield	395	416	21	5.3%
Ferdinand	145	159	14	9.7%
Fernan Lake Village	186	169	-17	-9.1%
Filer	1,620	2,508	888	54.8%
Firth	408	477	69	16.9%
Franklin	641	641	0	0.0%
Fruitland	3,805	4,684	879	23.1%
Garden City	10,624	10,972	348	3.3%
Genesee	946	955	9	1.0%
Georgetown	538	476	-62	-11.5%
Glenns Ferry	1,611	1,319	-292	-18.1%
Gooding	3,384	3,567	183	5.4%
Grace	990	915	-75	-7.6%
Grand View	470	452	-18	-3.8%
Grangeville	3,228	3,141	-87	-2.7%
Greenleaf	862	846	-16	-1.9%
Hagerman	656	872	216	32.9%
Hailey	6,200	7,960	1,760	28.4%
Hamer	12	48	36	300.0%
Hansen	970	1,144	174	17.9%
Harrison	267	203	-64	-24.0%
Hauser	668	678	10	1.5%
Hayden	9,159	13,294	4,135	45.1%
Hayden Lake	494	574	80	16.2%
Hazelton	687	753	66	9.6%
Heyburn	2,899	3,089	190	6.6%
Hollister	237	272	35	14.8%
Homedale	2,528	2,633	105	4.2%
Норе	79	86	7	8.9%
Horseshoe Bend	79	707	-63	-8.2%
Huetter	96	100	-03	4.2%
	458	485	27	5.9%
Idaho City Idaho Falls	50,730	56,813	6,083	12.0%
Inkom	738	854	116	15.7%
Iona	1,201	1,803	602	50.1%
Irwin Island Park	157	219	62	39.5%
	215	286	71	33.0%
Jerome	7,780	10,890	3,110	40.0%
Juliaetta	609	579	-30	-4.9%
Kamiah	1,160	1,295	135	11.6%
Kellogg	2,395	2,120	-275	-11.5%
Kendrick	369	303	-66	-17.9%
Ketchum	3,003	2,689	-314	-10.5%
Kimberly	2,614	3,264	650	24.9%
Kooskia	675	607	-68	-10.1%
Kootenai	441	678	237	53.7%
Kuna	5,382	15,210	9,828	182.6%
Lapwai	1,134	1,137	3	0.3%
Lava Hot Springs	521	407	-114	-21.9%
Leadore	90	105	15	16.7%
Lewiston	30,904	31,894	990	3.2%

City	04/01/2000	04/01/2010	# Change 2000 – 2010	% Change 2000 – 2010
Lewisville	467	458	-9	-1.9%
Mackay	566	517	-49	-8.7%
Malad City	2,158	2,095	-63	-2.9%
Malta	177	193	16	9.0%
Marsing	890	1,031	141	15.8%
McCall	2,084	2,991	907	43.5%
McCammon	805	809	4	0.5%
Melba	439	513	74	16.9%
Menan	707	741	34	4.8%
Meridian	34,919	75,092	40,173	115.0%
Middleton	2,978	5,524	2,546	85.5%
Midvale	176	171	-5	-2.8%
Minidoka	129	112	-17	-13.2%
Montpelier	2,785	2,597	-188	-6.8%
Moore	196	189	-7	-3.6%
Moscow	21,291	23,800	2,509	11.8%
Mountain Home	11,143	14,206	3,063	27.5%
Moyie Springs	656	718	62	9.5%
Mud Lake	270	358	88	32.6%
Mullan	840	692	-148	-17.6%
Murtaugh	139	115	-24	-17.3%
Nampa	51,867	81,557	29,690	57.2%
New Meadows	533	495	-38	-7.1%
New Plymouth	1,400	1,538	138	9.9%
Newdale	358	323	-35	-9.8%
Nezperce	523	466	-57	-10.9%
Notus	458	531	73	15.9%
Oakley	668	763	95	14.2%
Oldtown	190	184	-6	-3.2%
Onaway	230	187	-43	-18.7%
Orofino	3,247	3,142	-105	-3.2%
Osburn	1,545	1,555	10	0.6%
Oxford	53	48	-5	-9.4%
Paris	576	513	-63	-10.9%
Parker	319	305	-14	-4.4%
Parkline*	65	305 80	-14 15	
				23.1%
Parma	1,771 998	1,983	212	12.0%
Paul		1,169	171	17.1%
Payette	7,054	7,433	379	5.4%
Peck	186	197	11	5.9%
Pierce	617	508	-109	-17.7%
Pinehurst	1,661	1,619	-42	-2.5%
Placerville	60	53	-7	-11.7%
Plummer	990	1,044	54	5.5%
Pocatello	51,466	54,255	2,789	5.4%
Ponderay	638	1,137	499	78.2%
Post Falls	17,247	27,574	10,327	59.9%
Potlatch	791	804	13	1.6%
Preston	4,682	5,204	522	11.1%
Priest River	1,754	1,751	-3	-0.2%
Rathdrum	4,816	6,826	2,010	41.7%
Reubens	72	71	-1	-1.4%
Rexburg	17,257	25,484	8,227	47.7%

Idaho City Populations 2000 – 2010 (continued)

Idaho City Populations	2000 – 2010 (continued)
-------------------------------	--------------------------------

City	04/01/2000	04/01/2010	# Change 2000 – 2010	% Change 2000 – 2010
Richfield	412	482	70	17.0%
Rigby	2,998	3,945	947	31.6%
Riggins	410	419	9	2.2%
Ririe	545	656	111	20.4%
Roberts	647	580	-67	-10.4%
Rockland	316	295	-21	-6.6%
Rupert	5,645	5,554	-91	-1.6%
Salmon	3,122	3,112	-10	-0.3%
Sandpoint	6,835	7,365	530	7.8%
Shelley	3,813	4,409	596	15.6%
Shoshone	1,398	1,461	63	4.5%
Smelterville	651	627	-24	-3.7%
Soda Springs	3,381	3,058	-323	-9.6%
Spencer	38	37	-1	-2.6%
Spirit Lake	1,376	1,945	569	41.4%
St. Anthony	3,342	3,542	200	6.0%
St. Charles	156	131	-25	-16.0%
St. Maries	2,652	2,402	-250	-9.4%
Stanley	100	63	-37	-37.0%
Star**	1,795	5,793	3,998	222.7%
State Line	28	38	10	35.7%
Stites	226	221	-5	-2.2%
Sugar City	1,242	1,514	272	21.9%
Sun Valley	1,427	1,406	-21	-1.5%
Swan Valley	213	204	-9	-4.2%
Tensed	126	123	-3	-2.4%
Teton	569	735	166	29.2%
Tetonia	247	269	22	8.9%
Trov	798	862	64	8.0%
Twin Falls	34,469	44,125	9,656	28.0%
Ucon	943	1,108	165	17.5%
Victor	840	1,928	1,088	129.5%
Wallace	960	784	-176	-18.3%
Wardner	215	188	-27	-12.6%
Warm River	10	3	-27	-70.0%
Weippe	416	441	25	6.0%
Weiser	5,343	5,507	164	3.1%
Wendell	2,338	2,782	444	19.0%
Weston	425	437	12	2.8%
White Bird	106	437 91	-15	-14.2%
Wilder	1,462	1,533	-15 71	-14.2%
Wilder	308	340	/1 32	4.9%
Worley	223	257	34	15.2%

*Parkline incorporated December 13, 1994. **Star incorporated December 10, 1997. Source: US Census Bureau, Released April 2010

	City und Cot			" Cl	0/ 61
County	City	04/01/2000	04/01/2010	# Change 2000 – 2010	% Change 2000 – 2010
Ada	Boise City	185,787	205,671	19,884	10.70%
	Eagle	11,085	19,908	8,823	79.60%
	Garden City	10,624	10,972	348	3.30%
	Kuna	5,382	15,210	9,828	182.60%
	Meridian	34,919	75,092	40,173	115.00%
	Star*	1,795	5,793	3,998	222.70%
	City Total	247,797	332,646	84,849	34.20%
	Rest of County	53,107	59,719	6,612	12.50%
	County Total	300,904	392,365	91,461	30.40%
Adams	Council	816	839	23	2.80%
	New Meadows	533	496	-37	-6.90%
	City Total	1,349	1,335	-14	-1.00%
	Rest of County	2,127	2,641	514	24.20%
	County Total	3,476	3,976	500	14.40%
		,	.,		
Bannock	Arimo	348	355	7	2.00%
	Chubbuck	9,700	13,922	4,222	43.50%
	Downey	613	625	12	2.00%
	Fort Hall CDP (partial)	1,674	1,795	121	7.20%
	Inkom	738	854	116	15.70%
	Lava Hot Springs	521	407	-114	-21.90%
	McCammon	805	809	4	0.50%
	Pocatello (partial)	51,442	54,230	2,788	5.40%
	City Total	65,841	72,997	7,156	10.90%
	Rest of County	9,724	9,842	118	1.20%
	County Total	75,565	82,839	7,274	9.60%
Bear Lake	Bloomington	251	206	-45	-17.90%
Deal Lake	Georgetown	538	476	-62	-11.50%
	Montpelier	2,785	2,597	-188	-6.80%
	Paris	576	513	-63	-10.90%
	St. Charles	156	131	-03	-16.00%
	City Total	4,306	3,923	-23	-10.00%
	2	4,300 2,105	2,063	-383 -42	-8.90%
	Rest of County County Total	6,411	5,986	-42	-6.60%
	County Total	0,411	3,960	-423	-0.00%
Benewah	Parkline**	65	80	15	23.10%
	Plummer	990	1,044	54	5.50%
	St. Maries	2,652	2,402	-250	-9.40%
	Tensed	126	123	-3	-2.40%
	City Total	3,833	3,649	-184	-4.80%
	Rest of County	5,338	5,636	298	5.60%
	County Total	9,171	9,285	114	1.20%
Bingham	Aberdeen	1,403	1,994	591	42.10%

City and County Populations 2000 & 2010

·				# Change	% Change
County	City		04/01/2010	2000 - 2010	2000 - 2010
	Atomic City	25	29	4	16.00%
	Basalt	397	394	-3	-0.80%
	Blackfoot	9,721	11,889	2,168	22.30%
	Firth	424	477	53	12.50%
	Fort Hall CDP (partial)	1,519	1,406	-113	-7.40%
	Shelley	3,622	4,409	787	21.70%
	City Total	17,111	20,598	3,487	20.40%
	Rest of County	24,624	25,009	385	1.60%
	County Total	41,735	45,607	3,872	9.30%
	County Iotai	41,755	43,007	3,072	9.3070
Blaine	Bellevue	1,876	2,287	411	21.90%
	Carey	513	604	91	17.70%
	Hailey	6,200	7,960	1,760	28.40%
	Ketchum	3,003	2,689	-314	-10.50%
	Sun Valley	1,427	1,406	-21	-1.50%
	City Total	13,019	14,946	1,927	14.80%
	Rest of County	5,972	6,430	458	7.70%
	County Total	18,991	21,376	2,385	12.60%
	County Iotai	10,771	21,570	2,303	12.0070
Boise	Crouch	154	162	8	5.20%
	Horseshoe Bend	770	707	-63	-8.20%
	Idaho City	458	485	27	5.90%
	Placerville	60	53	-7	-11.70%
	City Total	1,442	1,407	-35	-2.40%
	Rest of County	5,228	5,621	393	7.50%
	County Total	6,670	7,028	358	5.40%
Bonner	Clark Fork	530	536	6	1.10%
boimer	Dover	342	556	214	62.60%
		200	210	10	
	East Hope				5.00%
	Норе	79	86	7	8.90%
	Kootenai	441	678	237	53.70%
	Oldtown	190	184	-6	-3.20%
	Ponderay	638	1,137	499	78.20%
	Priest River	1,754	1,751	-3	-0.20%
	Sandpoint	6,835	7,365	530	7.80%
	City Total	11,009	12,503	1,494	13.60%
	Rest of County	25,826	28,374	2,548	9.90%
	County Total	36,835	40,877	4,042	11.00%
Bonneville	Ammon	6,187	13,816	7,629	123.30%
Jointevine	Idaho Falls	50,730		6,083	
		,	56,813 1,803	,	12.00%
	Iona	1,201	,	602 62	50.10%
	Irwin	157	219		39.50%
	Ririe (partial)	25	30	5	20.00%
	Swan Valley	213	204	-9	-4.20%
	Ucon	943	1,108	165	17.50%
	City Total	59,456	73,993	14,537	24.50%
	Rest of County	23,066	30,241	7,175	31.10%
	County Total	82,522	104,234	21,712	26.30%
Boundary	Bonners Ferry	2,515	2,543	28	1.10%
	Moyie Springs	656	718	62	9.50%
	moyie springs	050	/10	01	2.0070

City and County Populations 2000 & 2010 (continued)

County	City	04/01/2000	04/01/2010	# Change 2000 – 2010	% Change 2000 – 2010
	Rest of County	6,700	7,711	1,011	15.10%
	County Total	9,871	10,972	1,101	11.20%
Butte	Arco	1,026	995	-31	-3.00%
	Butte City	76	74	-2	-2.60%
	Moore	196	189	-7	-3.60%
	City Total	1,298	1,258	-40	-3.10%
	Rest of County	1,601	1,633	32	2.00%
	County Total	2,899	2,891	-8	-0.30%
Camas	Fairfield	395	416	21	5.30%
	City Total	395	416	21	5.30%
	Rest of County	596	701	105	17.60%
	County Total	991	1,117	126	12.70%
Canyon	Caldwell	25,967	46,237	20,270	78.10%
	Greenleaf	862	846	-16	-1.90%
	Melba	439	513	74	16.90%
	Middleton	2,978	5,524	2,546	85.50%
	Nampa	51,867	81,557	29,690	57.20%
	Notus	458	531	73	15.90%
	Parma	1,771	1,983	212	12.00%
	Wilder	1,462	1,533	71	4.90%
	City Total	85,804	138,724	52,920	61.70%
	Rest of County	45,637	50,199	4,562	10.00%
	County Total	131,441	188,923	57,482	43.70%
Caribou	Bancroft	382	377	-5	-1.30%
	Grace	990	915	-75	-7.60%
	Soda Springs	3,381	3,058	-323	-9.60%
	City Total	4,753	4,350	-403	-8.50%
	Rest of County	2,551	2,613	62	2.40%
	County Total	7,304	6,963	-341	-4.70%
Cassia	Albion	262	267	5	1.90%
	Burley (partial)	9,074	10,076	1,002	11.00%
	Declo	338	343	5	1.50%
	Malta	177	193	16	9.00%
	Oakley	668	763	95	14.20%
	City Total	10,519	11,642	1,123	10.70%
	Rest of County	10,897	11,310	413	3.80%
	County Total	21,416	22,952	1,536	7.20%
Clark	Dubois	647	677	30	4.60%
	Spencer	38	37	-1	-2.60%
	City Total	685	714	29	4.20%
	Rest of County	337	268	-69	-20.50%
	County Total	1,022	982	-40	-3.90%
Clearwater	Elk River	156	125	-31	-19.90%
	Orofino	3,247	3,142	-105	-3.20%
	Pierce	617	508	-109	-17.70%
	Weippe	416	441	25	6.00%

County	City	04/01/2000	04/01/2010	# Change 2000 – 2010	% Change 2000 – 2010
	City Total	4,436	4,216	-220	-5.00%
	Rest of County	4,494	4,545	51	1.10%
	County Total	8,930	8,761	-169	-1.90%
Custer	Challis	909	1,081	172	18.90%
	Clayton	27	7	-20	-74.10%
	Mackay	566	517	-49	-8.70%
	Stanley	100	63	-37	-37.00%
	City Total	1,602	1,668	66	4.10%
	Rest of County	2,740	2,700	-40	-1.50%
	County Total	4,342	4,368	26	0.60%
Elmore	Glenns Ferry	1,611	1,319	-292	-18.10%
	Mountain Home AFB CDP	8,894	3,238	-5,656	-63.60%
	Mountain Home	11,143	14,206	3,063	27.50%
	City Total	21,648	18,763	-2,885	-13.30%
	Rest of County	7,482	8,275	793	10.60%
	County Total	29,130	27,038	-2,092	-7.20%
Franklin	Clifton	213	259	46	21.60%
	Dayton	444	463	19	4.30%
	Franklin	641	641	0	0.00%
	Oxford	53	48	-5	-9.40%
	Preston	4,682	5,204	522	11.10%
	Weston	425	437	12	2.80%
	City Total	6,458	7,052	594	9.20%
	Rest of County	4,871	5,734	863	17.70%
	County Total	11,329	12,786	1,457	12.90%
Fremont	Ashton	1,129	1,127	-2	-0.20%
	Drummond	15	16	1	6.70%
	Island Park	215	286	71	33.00%
	Newdale	358	323	-35	-9.80%
	Parker	319	305	-14	-4.40%
	St. Anthony	3,342	3,542	200	6.00%
	Teton	569	735	166	29.20%
	Warm River	10	3	-7	-70.00%
	City Total	5,957	6,337	380	6.40%
	Rest of County	5,862	6,905	1,043	17.80%
	County Total	11,819	13,242	1,423	12.00%
Gem	Emmett	5,490	6,557	1,067	19.40%
	City Total	5,490	6,557	1,067	19.40%
	Rest of County	9,691	10,162	471	4.90%
	County Total	15,181	16,719	1,538	10.10%
Gooding	Bliss	275	318	43	15.60%
0	Gooding	3,384	3,567	183	5.40%
	Hagerman	656	872	216	32.90%
	Wendell	2,338	2,782	444	19.00%
	City Total	6,653	7,539	886	13.30%

County	City		04/01/2010	# Change 2000 – 2010	% Change 2000 – 2010
	Rest of County	7,502	7,925	423	5.60%
	County Total	14,155	15,464	1,309	9.20%
Idaho	Cottonwood	944	900	-44	-4.70%
	Ferdinand	145	159	14	9.70%
	Grangeville	3,228	3,141	-87	-2.70%
	Kooskia	675	607	-68	-10.10%
	Riggins	410	419	9	2.20%
	Stites	226	221	-5	-2.20%
	White Bird	106	91	-15	-14.20%
	City Total	5,734	5,538	-196	-3.40%
	Rest of County	9,777	10,729	952	9.70%
	County Total	15,511	16,267	756	4.90%
Jefferson	Hamer	12	48	36	300.00%
	Lewisville	467	458	-9	-1.90%
	Menan	707	741	34	4.80%
	Mud Lake	270	358	88	32.60%
	Rigby	2,998	3,945	947	31.60%
	Ririe (partial)	520	626	106	20.40%
	Roberts	647	580	-67	-10.40%
	City Total	5,621	6,756	1,135	20.20%
	Rest of County	13,534	19,384	5,850	43.20%
	County Total	19,155	26,140	6,985	36.50%
Jerome	Eden	411	405	-6	-1.50%
	Hazelton	687	753	66	9.60%
	Jerome	7,780	10,890	3,110	40.00%
	City Total	8,878	12,048	3,170	35.70%
	Rest of County	9,464	10,326	862	9.10%
	County Total	18,342	22,374	4,032	22.00%
Kootenai	Athol	676	692	16	2.40%
riootoniui	Coeur d'Alene	34,514	44,137	9,623	27.90%
	Dalton Gardens	2,278	2,335	57	2.50%
	Fernan Lake Village	186	169	-17	-9.10%
	Harrison	267	203	-64	-24.00%
	Hauser	668	678	10	1.50%
	Hayden	9,159	13,294	4,135	45.10%
	Hayden Lake	494	574	80	16.20%
	Huetter	96	100	4	4.20%
	Post Falls	17,247	27,574	10,327	59.90%
	Rathdrum	4,816	6,826	2,010	41.70%
	Spirit Lake	1,376	1,945	569	41.40%
	State Line	28	38	10	35.70%
	Worley	223	257	34	15.20%
	City Total	72,028	98,822	26,794	37.20%
	Rest of County	36,657	39,672	3,015	8.20%
	County Total	108,685	138,494	29,809	27.40%
Latah	Bovill	305	260	-45	-14.80%
Lutan		552	506	-45	
	Deary				-8.30%
	Genesee	946	955	9	1.00%
	Juliaetta	609	579	-30	-4.90%
	Kendrick	369	303	-66	-17.90%
	Moscow	21,291	23,800	2,509	11.80%

County	City	04/01/2000	04/01/2010	# Change 2000 – 2010	% Change 2000 – 2010
	Onaway	230	187	-43	-18.70%
	Potlatch	791	804	13	1.60%
	Troy	798	862	64	8.00%
	City Total	25,891	28,256	2,365	9.10%
	Rest of County	9,044	8,988	-56	-0.60%
	County Total	34,935	37,244	2,309	6.60%
Lemhi	Leadore	90	105	15	16.70%
	Salmon	3,122	3,112	-10	-0.30%
	City Total	3,212	3,217	5	0.20%
	Rest of County	4,594	4,719	125	2.70%
	County Total	7,806	7,936	130	1.70%
Lewis	Craigmont	556	501	-55	-9.90%
	Kamiah	1,160	1,295	135	11.60%
	Nezperce	523	466	-57	-10.90%
	Reubens	72	71	-1	-1.40%
	Winchester	308	340	32	10.40%
	City Total	2,619	2,673	54	2.10%
	Rest of County	1,128	1,148	20	1.80%
	County Total	3,747	3,821	74	2.00%
Lincoln	Dietrich	150	332	182	121.30%
Lincom	Richfield	412	482	70	17.00%
	Shoshone	1,398	1,461	63	4.50%
	City Total	1,960	2,275	315	16.10%
	Rest of County	2,084	2,933	849	40.70%
	County Total	4,044	5,208	1,164	28.80%
Madiaan	Dershuure	17.057	25 404	0.007	47 700/
Madison	Rexburg	17,257	25,484	8,227	47.70%
	Sugar City	1,242	1,514	272	21.90%
	City Total	18,499	26,998	8,499	45.90%
	Rest of County	8,968	10,538	1,570	17.50%
	County Total	27,467	37,536	10,069	36.70%
Minidoka	Acequia	144	124	-20	-13.90%
	Burley (partial)	242	269	27	11.20%
	Heyburn	2,899	3,089	190	6.60%
	Minidoka	129	112	-17	-13.20%
	Paul	998	1,169	171	17.10%
	Rupert	5,645	5,554	-91	-1.60%
	City Total	10,057	10,317	260	2.60%
	Rest of County	10,117	9,752	-365	-3.60%
	County Total	20,174	20,069	-105	-0.50%
Nez Perce	Culdesac	378	380	2	0.50%
	Lapwai	1,134	1,137	3	0.30%
	Lewiston	30,904	31,894	990	3.20%
	Peck	186	197	11	5.90%
	City Total	32,602	33,608	1,006	3.10%
	Rest of County	4,808	5,657	849	17.70%
	County Total	37,410	39,265	1,855	5.00%

County	City	04/01/2000	04/01/2010	# Change 2000 – 2010	% Change 2000 – 2010
Oneida	Malad City	2,158	2,095	-63	-2.90%
Offerua	City Total	2,158	2,095	-63	-2.90%
	Rest of County	1,967	2,093	224	-2.90%
	J	,	,	161	3.90%
	County Total	4,125	4,286	101	3.90%
Owyhee	Grand View	470	452	-18	-3.80%
	Homedale	2,528	2,633	105	4.20%
	Marsing	890	1,031	141	15.80%
	City Total	3,888	4,116	228	5.90%
	Rest of County	6,756	7,410	654	9.70%
	County Total	10,644	11,526	882	8.30%
Dovotto	Fruitland	2 905	4,684	879	22 100%
Payette		3,805	4,084	138	23.10%
	New Plymouth	1,400	,		
	Payette	7,054	7,433	379	5.40%
	City Total	12,259	13,655	1,396	11.40%
	Rest of County	8,319	8,968	649	7.80%
	County Total	20,578	22,623	2,045	9.90%
Power	American Falls	4,111	4,457	346	8.40%
	Arbon Valley CDP	627	599	-28	-4.50%
	Pocatello (partial)	24	25	1	4.20%
	Rockland	316	295	-21	-6.60%
	City Total	5,078	5,376	298	5.90%
	Rest of County	2,460	2,441	-19	-0.80%
	County Total	7,538	7,817	279	3.70%
al 1	11				
Shoshone	Kellogg	2,395	2,120	-275	-11.50%
	Mullan	840	692	-148	-17.60%
	Osburn	1,545	1,555	10	0.60%
	Pinehurst	1,661	1,619	-42	-2.50%
	Smelterville	651	627	-24	-3.70%
	Wallace	960	784	-176	-18.30%
	Wardner	215	188	-27	-12.60%
	City Total	8,267	7,585	-682	-8.20%
	Rest of County	5,504	5,180	-324	-5.90%
	County Total	13,771	12,765	-1,006	-7.30%
Teton	Driggs	1,100	1,660	560	50.90%
101011	Tetonia	247	269	22	8.90%
	Victor	840	1,928	1,088	129.50%
	City Total	2,187	3,857	1,670	76.40%
	Rest of County	3,812	6,313	2,501	65.60%
	County Total	5,999	10,170	4,171	69.50%
Twin Falls	Buhl	3,999	4,122	4,171	3.40%
1 WIII Falls	Castleford		4,122	-51	-18.40%
	Filer	277			
		1,620	2,508	888	54.80%
	Hansen	970	1,144	174	17.90%
	Hollister	237	272	35	14.80%
	Kimberly	2,614	3,264	650	24.90%
	Murtaugh	139	115	-24	-17.30%
	Twin Falls	34,469	44,125	9,656	28.00%
	City Total	44,311	55,776	11,465	25.90%

County	City	04/01/2000	04/01/2010	# Change 2000 – 2010	% Change 2000 – 2010
	Rest of County	19,973	21,454	1,481	7.40%
	County Total	64,284	77,230	12,946	20.10%
Valley	Cascade	997	939	-58	-5.80%
	Donnelly	138	152	14	10.10%
	McCall	2,084	2,991	907	43.50%
	City Total	3,219	4,082	863	26.80%
	Rest of County	4,432	5,780	1,348	30.40%
	County Total	7,651	9,862	2,211	28.90%
Washington	Cambridge	360	328	-32	-8.90%
	Midvale	176	171	-5	-2.80%
	Weiser	5,343	5,507	164	3.10%
	City Total	5,879	6,006	127	2.20%
	Rest of County	4,098	4,192	94	2.30%
	County Total	9,977	10,198	221	2.20%

*Parkline incorporated December 13, 1994. **Star incorporated December 10, 1997. Source: US Census Bureau, Released April 2010

Idaho's 20 Largest Cities

			-		
		2010	2015		Percent
Rank	City	Census	Estimate	Change	Change
1	Boise	205,671	214,196	8,525	4.14%
2	Nampa	81,557	86,203	4,646	5.70%
3	Meridian	75,092	84,018	8,926	11.89%
4	Idaho Falls	56,813	58,374	1,561	2.75%
5	Pocatello	54,255	54,549	294	0.54%
6	Caldwell	46,237	49,149	2,912	6.30%
7	Coeur d'Alene	44,137	46,796	2,659	6.02%
8	Twin Falls	44,125	45,984	1,859	4.21%
9	Lewiston	31,894	32,284	390	1.22%
10	Post Falls	27,574	29,320	1,746	6.33%
11	Rexburg	25,484	26,723	1,239	4.86%
12	Moscow	23,800	24,688	888	3.73%
13	Eagle	19,908	21,863	1,955	9.82%
14	Kuna	15,210	16,557	1,347	8.86%
15	Ammon	13,816	14,469	653	4.73%
16	Chubbuck	13,922	14,224	302	2.17%
17	Mtn Home	14,206	13,804	-402	-2.83%
18	Hayden	13,294	13,749	455	3.42%
19	Blackfoot	11,899	11,843	-56	-0.47%
20	Garden City	10,972	11,313	341	3.11%

Source: US Census Bureau, Population Estimates, July 2015

	Total Population	Male Population	Female Population
Under 5 years	114,112	57,926	56,186
5 to 9 years	122,893	63,079	59,814
10 to 14 years	125,020	64,091	60,929
15 to 19 years	117,877	60,533	57,344
20 to 24 years	112,160	58,696	53,464
25 to 29 years	108,302	55,189	53,113
30 to 34 years	107,800	54,439	53,366
35 to 39 years	105,746	54,045	51,701
40 to 44 years	98,768	49,484	49,284
45 to 49 years	96,598	48,727	47,871
50 to 54 years	102,313	50,746	51,567
55 to 59 years	103,638	50,110	53,528
60 to 64 years	99,699	49,539	50,160
65 to 69 years	85,132	42,434	42,698
70 to 74 years	60,927	28,970	31,957
75 to 79 years	40,646	19,231	21,415
80 to 84 years	28,594	13,006	15,588
85 years and over	27,150	10,382	16,768
Total	1,657,375	830,627	826,748

Population by Age and Sex July 1, 2015 Estimate

Source: US Census Bureau

Historic Population by Age and Sex

	1	980	1	990	2	000	20	010
Age	Male	Female	Male	Female	Male	Female	Male	Female
0-4	48,073	45,458	41,082	39,111	50,047	47,596	62,468	59,304
5-9	42,392	40,342	46,183	43,860	51,860	48,896	61,887	59,308
10-14	40,501	38,717	46,328	43,858	53,697	50,911	60,104	56,851
15-19	44,000	43,982	40,845	39,593	56,131	54,727	58,936	56,423
20-24	43,487	42,747	34,083	31,709	48,934	45,060	54,782	53,427
25-29	41,803	40,658	36,247	35,820	44,117	41,011	54,818	51,916
30-34	37,079	35,862	40,257	40,476	43,111	41,194	52,206	50,025
35-39	29,156	28,488	40,123	39,771	47,940	46,973	49,149	47,696
40-44	23,720	22,962	35,254	34,020	49,149	48,906	47,948	46,816
45-49	20,467	20,506	27,547	27,000	46,290	45,882	51,546	52,014
50-54	20,061	20,415	22,309	22,051	39,499	38,577	52,006	52,971
55-59	19,934	21,248	19,292	20,115	29,949	30,075	48,095	48,902
60-64	18,444	19,753	18,626	19,924	23,775	23,730	41,542	41,774
65-69	16,118	16,922	17,854	20,132	19,462	20,707	31,148	32,280
70-74	11,819	13,433	14,461	17,308	16,768	19,033	22,648	23,458
75-79	7,271	9,393	10,692	13,837	13,280	17,163	15,960	18,315
80-84	3,930	6,318	6,144	9,439	8,670	12,776	11,073	14,541
85+	2,900	5,576	3,629	7,769	5,981	12,076	9,008	16,234
Total	471,155	472,780	500,956	505,793	648,660	645,293	785,324	782,258
Totals	943	,935	1,00	6,749	1,29	3,953	1,56	7,582

Source: US Census Bureau

Idaho Population by Race

Total population	1,657,375	1,657,375
One race	1,613,461	97.40%
Two or more races	43,914	2.60%
One race	1,613,461	97.40%
White	1,507,880	91.00%
Black or African American	11,231	0.70%
American Indian and Alaska Native	21,323	1.30%
Cherokee tribal grouping	1,344	0.10%
Chippewa tribal grouping	529	0.00%
Navajo tribal grouping	776	0.00%
Sioux tribal grouping	959	0.10%
Asian	22,720	1.40%
Asian Indian	2,764	0.20%
Chinese	5,731	0.30%
Filipino	3,982	0.20%
Japanese	2,801	0.20%
Korean	1,559	0.10%
Vietnamese	1,491	0.10%
Other Asian	4,392	0.30%
Native Hawaiian and Other Pacific Islander	2,343	0.10%
Native Hawaiian	803	0.00%
Guamanian or Chamorro	280	0.00%
Samoan	242	0.00%
Other Pacific Islander	1,018	0.10%
Some other race	47,964	2.90%
Two or more races	43,914	2.60%
White and Black or African American	5,593	0.30%
White and American Indian and Alaska Native	15,281	0.90%
White and Asian	10,377	0.60%
Black or African American and American	340	0.00%
Indian and Alaska Native	340	0.00%
Hispanic or Latino (of any race)	201,978	12.20%
Mexican	175,796	10.60%
Puerto Rican	3,770	0.20%
Cuban	1,167	0.10%
Other Hispanic or Latino	21,245	1.30%
Not Hispanic or Latino	1,455,397	87.80%

Source: US Census Bureau 2011-2017 American Community Survey 5-Year Estimates

		1		
State	2010 Census	2017 Estimate	# Change	% Change
Washington	6,724,540	7,405,743	681,203	10.1%
Oregon	3,831,074	4,142,776	311,702	8.1%
Utah	2,763,885	3,101,833	337,948	12.2%
Nevada	2,700,551	2,988,039	297,488	11.0%
Idaho	1,567,582	1,716,943	149,361	9.5%
Montana	989,415	1,050,493	61,078	6.2%
Wyoming	563,626	579,315	15,689	2.8%

Northwest State Populations

Source: US Census Bureau 2010-2017 American Community Survey 5-Year Estimates

Idaho Life Expectancy at Birth (2017)

<u>Total</u>	Male	<u>Female</u>
79.2	77.2	81.3

U.S. life expectancy in 2016 was 78.6 years, 76.1 years for males, and 81.1 years for females.

Births and Deaths in Idaho

Year	Live Births	Rate 1	Deaths	Rate 2
1980	20,140	21.3	6,753	7.2
1981	19,488	20.6	6,902	7.3
1982	19,581	20.4	6,924	7.2
1983	18,742	19.0	7,204	7.3
1984	17,996	18.0	7,229	7.2
1985	17,539	17.5	7,105	7.1
1986	16,424	16.4	7,345	7.3
1987	15,926	16.0	7,305	7.3
1988	15,732	15.7	7,654	7.6
1989	15,865	15.8	7,387	7.4
1990	16,442	16.3	7,386	7.3
1991	16,789	16.2	7,678	7.4
1992	17,319	16.2	7,870	7.4
1993	17,412	15.8	8,360	7.6
1994	17,541	15.4	8,395	7.4
1995	18,003	15.5	8,491	7.3
1996	18,564	15.6	8,706	7.3
1997	18,537	15.3	8,952	7.4
1998	19,350	15.7	9,141	7.4
1999	19,870	15.9	9,508	7.6
2000	20,305	15.7	9,535	7.4
2001	20,686	15.7	9,751	7.4
2002	20,973	15.6	9,909	7.4
2003	21,794	16.0	10,364	7.6
2004	22,529	16.2	10,013	7.2
2005	23,064	16.1	10,513	7.4
2006	24,185	16.5	10,556	7.2
2007	25,023	16.7	10,742	7.2
2008	25,156	16.5	10,927	7.2
2009	23,726	15.3	11,065	7.2
2010	23,202	14.8	11,411	7.3
2011	22,311	14.1	11,990	7.6
2012	22,941	14.4	11,993	7.5
2013	22,348	13.9	12,426	7.7
2014	22,888	14.0	12,610	7.7
2015	22,832	13.8	13,031	7.9

Idaho Vital Statistics 2017, Idaho Department of Health and Welfare, Division of Public Health, Bureau of Vital Records and Health Statistics, December 2017.

Cause of Death (rank by total)	Male	Female	Total
All causes	7,364	6,643	14,007
1. Malignant neoplasms (cancer)	1,638	1,377	3,015
2. Diseases of heart	1,737	1,348	3,085
3. Chronic lower respiratory diseases	448	477	925
4. Accidents	544	334	311
5. Cerebrovascular diseases	311	411	722
6. Alzheimer's disease	194	479	673
7. Diabetes mellitus	223	170	393
8. Intentional self-harm (suicide)	321	72	393
9. Chronic liver disease and cirrhosis	130	67	192
10. Parkinson disease	135	70	205
All other causes	1,683	1,838	3,701

Ten Leading Causes of Death to Idahoans

Idaho Vital Statistics 2017 Idaho Department of Health and Welfare, Division of Public Health, Bureau of Vital Records and Health Statistics, December, 2017.

Fast Facts (2017)

Oldest Groom:	92	Oldest Bride:	88
Youngest Groom:	16	Youngest Bride:	14

Day Most Marriages Occured: June 24 (255 marriages) Days Fewest Marriages Occured: January 15 & December 10 (2 marriages)

Oldest Male Divorcee:	89	Oldest Female Divorcee:	90
Youngest Male Divorcee:	17	Youngest Female Divorcee:	16

Days Most Divorces Finalized: April 11 & November 27 (47 divorces) Greatest Number of Previous Marriages for Male Divorcees: 9 Greatest Number of Previous Marriages for Female Divorcees: 7 Marriage of Longest Duration Ending in a Divorce: 65 years Marriage of Shortest Duration Ending in a Divorce: 12 days

Idaho Vital Statistics 2017, Idaho Department of Health and Welfare, Division of Public Health, Bureau of Vital Records and Health Statistics, December 2017.

Marriages and Divorces in Idaho

Year	Marriages	Rate*	Divorces	Rate*
1982	14,066	14.7	6,238	6.5
1983	13,421	13.6	6,228	6.3
1984	13,264	13.2	6,210	6.2
1985	12,277	12.2	6,207	6.2
1986	11,957	12.1	6,067	6.1
1987	11,428	11.6	5,892	6.0
1988	12,165	12.3	5,987	6.1
1989	13,193	13.3	6,275	6.3
1990	14,064	13.7	6,446	6.4

Year	Marriages	Rate*	Divorces	Rate*
1991	14,352	13.8	6,619	6.4
1992	14,458	13.6	6,857	6.4
1993	14,836	13.5	6,899	6.3
1994	14,895	13.1	6,799	6.0
1995	15,106	13.0	6,749	5.8
1996	15,027	12.7	6,985	5.9
1997	15,114	12.5	7,035	5.8
1998	15,266	12.4	6,980	5.7
1999	15,489	12.4	6,947	5.6
2000	15,057	11.6	7,110	5.5
2001	14,820	11.2	7,025	5.3
2002	14,683	10.9	7,087	5.3
2003	14,867	10.9	7,080	5.2
2004	14,997	10.8	6,921	5.0
2005	14,993	10.4	7,118	5.0
2006	14,855	10.1	7,392	5.0
2007	14,973	10.0	7,344	4.9
2008	14,641	9.6	7,424	4.9
2009	13,771	8.9	7,729	5.0
2010	13,757	8.8	8,136	5.2
2011	13,757	8.6	7,773	4.9
2012	13,114	8.2	7,598	3.6
2013	13,207	8.2	7,248	4.5
2014	13,699	8.4	6,943	4.2
2015	13,500	8.2	6,817	4.1

Marriages and Divorces in Idaho (continued)

* Rate per 1,000 population.

Idaho Vital Statistics 2015, Idaho Department of Health and Welfare, Division of Public Health, Bureau of Vital Records and Health Statistics, December 2016.

Fort Sherman Officer's Quarters

Photo Courtesy of Idaho State Historical Society



Social Welfare	Value	US	NW*
% of Population in Poverty (2014)	14.8%	25	4
Per Capita Social Security Payment (2013)	\$2,516	33	3
% of Population in Medicare (2013)	16.6%	30	3
Recipients of TANF Payments (2015)	2,639	49	6
% Change in TANF recipients (2014-2015)	-7.3	15	4
% of SNAP Recipients (2015)	11.9%	35	4
Health			
Community Hospitals Per 100,000 Population (2014)	2.4	15	3
Birth Rate Per 1,000 Population (2014)	14	7	2
Teen Birth Rate, % of All Births (2013)	6.4	27	4
Births to Unmarried Women, % of All Births (2014)	27.8%	48	6
Abortions Per 1,000 Live Births (2014)	65	44	6
Deaths (2012)	12,434	40	5
Cancer Deaths (2015)	2,790	40	5
Heart Disease Deaths (2013)	2,495	42	5
Suicide Deaths (2013)	308	38	5
AIDS Deaths (2013)	7	43	5
Percent of Adults Overweight (2013)	65%	24	1
% of Chilren (19-35 months) Fully Immunized (2014)	56.9%	45	5
Crime & Law Enforcement			
Violent Crimes Per 100,000 Population (2014)	204	43	5
Murders Per 100,000 Population (2014)	2	42	6
State Prisoner Incarceration per 100,000 Population (2014)	489	11	1
Death Row Inmates (2013)	12	22	3
Law Officers per 10,000 Population (2014)	17	38	1
Per Capita State & Local Expenditures for Police (2013)	\$253	33	5
Per Capita State & Local Expenditures for Corrections (2013)	\$199	24	6
Population Estimates			
Population (2015)	1,654,930	39	5
Percent Change (2014 - 2015)	1.2%	11	5
Persons Per Square Mile	20	44	5
% White Population (2014)	93.5%	5	1
% Hispanic Population (2014)	10.1%	20	5
2030 Popluation (projected)	1,969,624	37	5
2000-2015 % Population Change (projected)	18.0%	6	3
Net Domestic Migration (2014 - 2015)	6,880	15	4
Population per U.S. House Seat (2016)	827,456	4	2
Population per State Legislator (2016)	15,761	39	5

*Idaho's rank relative to the state's six neighbors: Montana, Wyoming, Utah, Nevada, Oregon and Washington. Values are Ranked from High to Low (Highest = 1) Source: *Idaho Fiscal Facts 2016: A Legislator's Handbook of Facts, Figures, & Trends*

The Basque People in Idaho



Basque Musicians at Jaialdi

The singular remarkable fact about the Basques is that they still exist. In 1896, Lewy D'Abartiague observed in his study of their origins:

"This people is perhaps the only one in the world, at the least, the only one in Europe, whose origin remains absolutely unknown. It is strange to think at the end of the 19th century, which has been so fertile on the subject of origins, that these few people still remain a mystery."

The vast majority of the Basques living in the Boise area came from the province of Bizkaia. Bizkaia is the most westerly of the seven territories making up the Basque Country (Euskadi or Euskal Herria in the Basque language). Three of these territories, or provinces – Lapurdi, Behenafarroa and Zuberoa – today belong to France. The other four – Alava, Biscay, Guipuzcoa and Navarre (Araba, Bizkaia, Gipuzkoa and Nafarroa) – are in Spain. Of the Spanish territories, Alava, Biscay and Guipuzcoa currently form the Basque autonomous community, which has its own

Photo Courtesy of Idaho Tourism

government in the city of Vito ria-Gaste iz. Navarre has its own, separate, autonomous community.

Basque names first started appearing here in the late 1800's. Although it was not something they had done in their homeland, many began working as sheepherders as the English and Scots had a lot of sheep and needed workers. Some Basques also worked in mining and logging. They were known to be honest, hard working people, and more and more came to this area as work was available.

Today, the "Basque Block" in downtown Boise reflects the very close-knit, active Basque community. Buildings between 6th and Capitol Boulevard on Grove Street house a number of businesses which are used for various activities, but are all important in keeping the Basque culture alive in Boise. Through the art of traditional Basque dance, the Oinkari Basque Dancers have shared their culture locally and globally since the early 1960's.

Source: www.boisebasques.com

Hispanics in Idaho



Idaho Latin Expo

Photo Courtesy of Idaho Commission on Hispanic Affairs

Twenty-first century Idaho has quickly become one of the nation's most popular destinations for Mexican immigration. But Mexican immigration to the Snake River basin long predates Idaho statehood. Mexicans who became Americans after the U.S. conquered their territory in 1848 have lived in Idaho since the 1860s. They were miners, muleteers, ranchers, cowboys and laborers. The 1870 census counted 60 Latinos living in the Idaho Territory, most of whom were of Mexican descent.

For Idaho growers and the state's political leaders, Mexican Americans proved the ideal farm workers. They supplied their own transportation, had the requisite agricultural skills and experience, worked for lower wages than locals, made few if any demands on social services and moved on when the task was completed. Essential to the prosperity of the state's agricultural sector, they were almost invisible.

In the decades of the 1950s and 1960s,

however, all that began to change. After enduring several years of nomadic life, if the opportunities emerged, many of these families settled permanently in Idaho where they sought to make a better life for themselves and their children. To encourage migrants to come to Idaho, the Legislature created the Governor's Migratory Labor Committee. The committee oversaw modest attempts to improve housing conditions and issued annual reports. Disturbed by their increasing awareness of the dire conditions under which migrants lived, Protestant religious organizations formed the Southern Idaho Migrant Ministry (SIMM) to pressure government and the farm industry to improve conditions.

The census for 1950, 1960 and beyond demonstrates the demographic changes that occurred. Census figures should be used with a certain amount of caution. With that in mind, of a total population of 588,637 in 1950, census enumerators

Hispanics in Idaho (continued)

counted 2,365 people of "Spanish descent." Only 326 claimed to have been born in Mexico. When it is remembered that the 1920 census found 1,215 people living in the state who were born in Mexico it would appear that the Mexican-born population of Idaho was in decline by 1950. That may be true, but 10 years later the Mexican-born segment of the population rose dramatically to 1,010, or one-third of a population of 3,341 of "Spanish descent," out of a total state population of 667, 191. As in the 1920s and 1930s, as well as the 1950s and 1960s, newspaper accounts, company records and other sources provide a picture of a constant and growing presence of seasonal Mexican American agricultural workers who came and went with the demands of the planting and harvesting cycle.

As more and more migrants of Mexican heritage found permanent work in Idaho, they organized community activities such as parades, fiestas, and dances that expressed their unique cultural identity. Encouraged by the civil rights movement of the 1960s, activists in Idaho's Latino community pushed hard to create their own organizations that would address their community's concerns. One of those formed in 1971 was the Idaho Migrant Council. Run by a board of Mexican American farm workers, over the past 34 years the Idaho Migrant Council has fought for improved housing, better health care, and greater educational opportunities for the members of its community. Since 1970, economic opportunities for Mexican immigrants and for Mexican Americans have expanded. While 95 percent of farm workers are still Mexican nationals or Mexican Americans, economic opportunities have opened up in every conceivable field. Mexican Americans can be found in all the professions, in business, government, skilled trades, and more. They are an important and fast growing segment of Idaho's population. Recent census estimates indicate Idaho's Hispanic population at 138,870.

Excerpted with permission from an article written by Errol D. Jones, Ph.D. which appeared in the Fall 2005 edition of Idaho Issues

North Fork Payette River Bridge (Rainbow Bridge) Photo Courtesy of Idaho State Historical Society





Hispanic Heritage Month

Photo Courtesy of Idaho Commission on Hispanic Affairs

Idaho's Native American Tribes The Coeur d'Alene Tribe



History and Demographics

The name, "Coeur d'Alene" was given to the tribe in the late 18th or early 19th century by French traders and trappers. In French, it means "Heart of the Awl," referring to the sharpness of the trading skills exhibited by tribal members in their dealings with visitors. However, the Coeur d'Alene people call themselves Schitsu'umsh, or "The ones who were found here" because they have lived in the region since time immemorial.

The Tribe's aboriginal territory stretched more than 5 million acres from eastern Washington, across north Idaho and into western Montana and the Coeur d'Alene people lived off the land, streams and lakes. Located in Kootenai and Benewah Counties in north Idaho, the Coeur d'Alene Indian Reservation was established by an Executive Order in 1873. The reservation features mountains, lakes, timber, and fertile farm land. Today, the Coeur d'Alene Tribe has more than 2,400 enrolled members, approximately 1,500 of whom live on the reservation.

Government

Tribal Government consists of a sevenmember tribal council elected by the tribal membership. Each council position serves a three-year term. The Chairman, Vice Chairman and Secretary-Treasurer positions are one year terms elected each year by the tribal council. The Coeur d'Alene Tribal Council has sovereign authority over the 345,000 acre reservation. Their responsibilities include maintaining a government-to-government relationship with federal and state governments, as well as working with elected officials from city and county governments on and around the reservation.

The Tribal government operates through nineteen departments that collectively provide services to tribal

The Coeur d'Alene Tribe (continued)

members and the community, including the Tribal Police Department, Tribal Housing Authority, natural resources protection and conservation, employment, and road and infrastructure maintenance.

Economic Impact

The Coeur d'Alene Tribe is the second largest employer in northern Idaho with nearly 2,000 employees working in the tribe's various government and business operations. Roughly 60% of the tribe's employees are non-native. As a result of tribal operations, including government, hospitality, gaming and other business operations, 4,360 jobs are created in the region.

The Tribe's economic impact on Idaho's economy is approximately \$330 million and the tribe's operations account generates approximately \$13 million in taxes to the state, county and local governments.

The Tribe has grown its operations steadily over the past two decades. After bringing gaming to the Coeur d'Alene reservation, the Tribe has continued to add on to the Casino, with the most recent \$75 million expansion completed in 2011. The Circling Raven Golf Club has received international accolades and the hospitality at the Coeur d'Alene Resort Hotel is second to none.

In addition to the 1,000 jobs provided at the Coeur d'Alene Casino Resort Hotel, Spa Ssakwa'q'n, and the Circling Raven Golf Club, the Tribe provides a vast array of job opportunities to those living in north Idaho through the Benewah Medical and Wellness Center, the Coeur d'Alene Tribal Farm, Coeur d'Alene Tribe Physical Therapy LLC, the Benewah Market and Ace Hardware, Red Spectrum Communications, and the Benewah Automotive Center.

A National Model for Rural Healthcare

Decades ago, all people who lived in the area, tribal and non-tribal, had poor access to quality healthcare. The Coeur d'Alene Tribe first opened the Benewah Medical Center (BMC) in the early 1990s after seeing the poor state of healthcare and access to medical care in the communities on and around the reservation.

The medical center has grown and evolved over the years and the Tribe proudly opened its brand new, \$17.3 million stateof-the-art facility in the fall of 2012. Today, the BMC serves about approximately 35,000 patient visits annually and continues to provide quality healthcare to anyone who needs it, regardless of their ability to pay. Approximately half of the BMC's patients are non-tribal.

The Tribe has also operated the Benewah Wellness Center since 1998. The Wellness Center, a \$5 million fitness facility that covers 43,000 square feet, completes an award-winning medical operation that has evolved to be a national model for both Indian health care and rural health care.

A Legacy of Giving and Community Involvement

Giving back to the community has been part of the Tribe's culture since the beginning of time. In 1992, the leadership of the Coeur d'Alene Tribe voluntarily committed 5% of net gaming revenues to support education in the region annually, both on and off the reservation. Since then, the Tribe has given more than \$24 million to schools, school districts, universities and nonprofit organizations across the state and the Inland Northwest region. The Tribe is proud to continue its support year after year and annual donations each year have been more than \$1 million per year since 2005.

In addition to its commitment to education, the Tribe supports many of the nonprofit organizations in the community and around the state by donating to events, fundraisers, capital campaigns, and charitable causes, including a \$1 million commitment to the Salvation Army Ray & Joan Kroc Center in Coeur d'Alene and support for the Boys & Girls Club of Kootenai County.

The Coeur d'Alene Tribe 850 A Street PO Box 408 Plummer ID 83851 208-686-1800 www.cdatribe-nsn.gov

Narrative and photo courtesy of The Coeur d'Alene Tribe

The Kootenai Tribe



Kootenai Tribal Council

Left to Right (rear): Velma Bahe, Tribal Council Secretary; Ron Abraham, Alternate Council Member; Gary Aitken, Jr. Tribal Chairman; Desiré Aitken, Council Member; Dianne David, Council Member. Seated: Kym Cooper, Council Member; Angela Cooper, Vice-Chairwoman. (Not Pictured: Rex Aitken, Council Member; Jennifer Porter, Alternate Council Member).

The Kootenai Tribe of Idaho is a sovereign nation governed by the Kootenai Tribal Council. This nine-person board is comprised of nine adult Kootenai Tribal members, and includes a Chairman, Vice-Chairman, Secretary and Treasurer. There are also three general Tribal Council members and two alternate Tribal Council members.

The Kootenai Tribe of Idaho is divided into three districts based on family groups. Members of the Kootenai Tribal Council are selected from the districts from which they are members. Elected officials serve a four-year term.

Kootenai elders pass down the history of the beginning of time, which tells that the Kootenai people were created by Quilxka Nupika, the supreme being, and placed on earth to keep the Creator-Spirit's Covenant – to guard and keep the land forever.

The Kootenai people lived in peace until

the arrival of strangers who spoke a new language and used guns to get their way. They wanted the Native Americans to sign a treaty and move to the reservations. The Kootenai people kept the Covenant, and no Kootenai ever signed the treaty.

It was a difficult time. The U.S.-Canadian border split the people into seven communities. Despite promises that the lands along the Kootenai River would always belong to the tribe, that land kept being taken away. Horrible new diseases killed many tribal members. The struggle for their homeland went on.

On September 20, 1974, following years of loss of their aboriginal lands, the 67 remaining Kootenais declared war on the United States. Although it was a peaceful war, the publicity got the nation's attention and at long last the Kootenais were deeded 12.5 acres of land. Things took a positive turn for the tribe.

The Kootenai Tribe (continued)

In 1986, the Kootenai Tribe of Idaho celebrated the first major step in their economic independence – the Kootenai River Inn. The Inn is wholly owned by the Kootenai Tribe, which is very proud of the fine facility.

The tribal elders hand down the skills and traditions of the ancestors, and many tribal members still speak the Kootenai language. Tribal customs and culture are preserved for future generations.

During all those terrible years, the

Kootenais never lost sight of their original purpose - to be the guardians of the land forever. They continue to work to that purpose. Kootenai Tribe of Idaho

PO Box 1269 Bonners Ferry ID 83805 208-267-3519 www.kootenai.org

Narrative and photo courtesy of The Kootenai Tribe

The Nez Perce Tribe

PER

The Nez Perce Tribe is federally recognized as a sovereign government

with headquarters located in Lapwai, Idaho. There are approximately 3,500 Nez Perce Tribal members. two-thirds of whom live on or near the reservation. The name "Nez Perce" was given to the Tribe through an interpreter with the 1805 Lewis and Clark expedition. The French Canadians interpreted the meaning as "Pierced Nose," However this cultural practice was not common to the Nimi'ipuu. which is how the Nez Perce refer to themselves. Nimi'ipuu means the "real people" or "we the people".

Anthropological evidence documents that the Nimi'ipuu have inhabited their homelands for well over 11,000 years. The traditional homeland of the Nimi'ipuu is North Central Idaho, including areas in Southeastern Washington, Northeastern Oregon with usual and accustomed areas in Western Montana and Wyoming. The Nimi'ipuu aboriginal territory was approximately 17 million acres or approximately 70 thousand square kilometers or 27 thousand square miles; including the Clearwater River Basin, the South and Middle forks of the Salmon River Basin and their tributaries. The present day reservation boundaries were established

by the Treaty of 1863 and cover 750,000 acres. This treaty was one of three treaties entered into with the United States government. The other treaties were the original Treaty of 1855 as well as the Treaty of 1868. These treaties reserved rights that the Nez Perce Tribe have always possessed. These include the right to hunt, gather and graze livestock

and the right to fish in all usual and accustomed places.

The Nez Perce Tribe is governed by the Nez Perce Tribal Executive Committee or NPTEC. NPTEC consists of nine members that are elected to three year terms by a vote of the tribal membership each May known as the General Council. As is stated in the 1948 constitution adopted by the Nez Perce Tribe, it is the obligation of the NPTEC to protect the health and welfare of the Nez Perce people by protecting and preserving treaty rights, sovereign authority, and culture of the Nez Perce Tribe.

The Nez Perce Tribe of today is a complex and varied governmental structure that has an impact and influence in a wide variety of areas in the states of Idaho. Washington and Oregon. The Nez Perce

The Nez Perce Tribe (continued)

Tribe have adapted to the demands of modern society by using its past history and tradition as a guide. The Nez Perce Tribe is the second largest employer in the region and employs over 900 people at various locations across the reservation as well as in McCall, Idaho; Clarkston, Washington; and Joseph, Oregon. Major departments within the government include a Natural Resources, Fisheries, health and human services, education and cultural resources. The current Chairman of the Nez Perce Tribal Executive Committee is Anthony Johnson. Nez Perce Tribal Executive Committee PO Box 305 Lapwai ID 83540 208-843-2253 www.nezperce.org Narrative courtesy of The Nez Perce Tribe



Artifacts, Nez Perce National Historical Park

Photo Courtesy of Idaho Tourism

The Shoshone – Bannock Tribes

Early trappers and settlers reported the presence of Shoshone-Bannock people at the headwaters of the Salmon in techniques for harvesting fish the Stanley Basin, "they subsist upon the flesh of elk, deer and bighorns and upon salmon.."

In the early 1830s, the lower reaches of the Snake and its adjoining tributaries, the Boise, Payette, and Weiser to the east and the Owyhee, Malheur and Burnt to the west continued to be highly productive fisheries for the Shoshone-Bannock people. The descriptions indicate substantial yields, sophisticated techniques for harvesting fish and large scale efforts to preserve and store the catches for trade and for subsistence in off-seasons.

There is evidence to suggest that the Shoshone and Bannock tribes made use of the horse as early as 1690-1700 in the plains, the Columbia River, and the northern plains. The acquisition of the horse allowed the Shoshones and Bannocks to extend their range northward in pursuit of game, perhaps as far as Saskatchewan. The horse may have changed their land use patterns, allowing for more freedom and range.

In the winter months the primary food was dried meat taken from the fall hunts of buffalo, elk, and deer, as well as roots and berries that could be found within the region of the winter camp.

For the Bannock, this camp was usually made on the Snake River above Idaho Falls at the mouth of Henry's Fork. Mule deer and cottontail rabbits which wintered in this area provided an additional source of subsistence. Historically, the Shoshones wintered apart from the Bannocks. They tended to spend the winter on the Portneuf River between Pocatello and McCammon, Id.

Many Native American tribes have had a long relationship with the Yellowstone National Park area. The Bannock Trail which runs across the northern part of the park was used for over 11,000 years by tribes hunting bison and other animals. The

Nez Perce national Historic Trail follows the route that Chief Joseph and his band took in 1877 when they crossed through the park. Many other Native American Indian trails followed routes around the geyser basins, in some of the same locations as our current road system. This helps disprove an old myth that said Native Americans were afraid of Yellowstone's geysers. In fact, Sheepeater Indians used the geysers to help soften bighorn sheep horns so they could be made into bows. Descendants of the Sheepeaters, a Shoshone group, were moved to the Wind River Shoshone reservation in Fort Washakie, Wyoming, and the Shoshone -Bannock reservation at Fort Hall, Idaho.

Spring found Bannocks and Shoshones broken into smaller groups for hunting and in late spring and summer traveling to fisheries for salmon. During the midsummer and fall, the primary activity was the hunt for buffalo and other game animals. At this time of year, roots and plants were also collected.

Lewis and Clark kept journals of the Indians encountered. The first meeting of the expedition and the Lemhi-Shoshones occurred on August 13, 1805 just north of Lemhi; trading for food and other items. Lewis' journal described his encounter with an Indian, " he gave me a small morsel of the flesh of an antelope boiled, and a piece of fresh salmon roasted; both which I eat with a very good relish." While the horse was important for hunting larger game, the Shoshone and Bannock also utilized smaller animals, beaver, buffalo deer, antelope skins and ermine skins were used for decorating clothing. Elk horns were used to sharpen knives and arrow points, the horns of buffalo and bighorn sheep were made into utensils, such as spoons and shields were often made of buffalo hide.

Shoshone and Bannock people have historically utilized the hides of buffalo, deer, elk, and used the elk teeth, bones and hooves of these animals to decorate their clothing. The Bannock have created

The Shoshone - Bannock Tribes (continued)

designs that are intricate patterns that reflect the colors of nature. Shoshones have historically utilized floral patterns and the colors of nature. Today, however, both groups have blended designs that continue the excellent craftsmanship and beadwork that excels above other Tribes' work. Eagle feather war bonnets are worn by Shoshone and Bannock men. Historically, these reflected the accomplishments of warriors or other band leaders. Today, the bonnets are used for ceremonial purposes, including dances, parades and other tribal gatherings. Shoshone-Bannock Business Council Inc. PO Box 306 Fort Hall ID 83203 208-238-3700 www.shoshonebannocktribes.com Narrative courtesy of Louise Dixey and The Shoshone-Bannock Tribe

Sitesiterie Burneek Inter

The Shoshone – Paiute Tribes of the Duck Valley Indian Reservation

The Tribes once freely occupied the lands of their forefathers and foremothers in the tri-state area of what are now Idaho, Nevada and Oregon. This however quickly changed at the coming of the populations from Europe. Land and resources were wrestled away from the Shoshone and Paiute. Treaties were made with the United States of which some were ratified and others not. The chiefs signed all the treaties in good faith and for the survival of their people.

Descendents of the Western Shoshone and the Northern Paiute occupy the Duck Valley Indian Reservation of Idaho and Nevada. Various bands of the two closely related tribes have jointly utilized the area from time immemorial.

On April 16, 1877, United States President Rutherford B. Hayes established the reservation for the Western Shoshone and on May 4, 1886, United States President Grover Cleveland expanded the Reservation for the Northern Paiute through respective Executive Orders. On July 1, 1910 United States President William H. Taft further expanded the reservation by yet another Executive Order.

In the early days of the Duck Valley reservation the people lived in earthen willow and sagebrush huts. Respective bands of Western Shoshone occupied and revolved on and off the reservation depending on their survival needs and because of the unfulfilled promises of food and supplies from the federal government. Some bands adapted as best they could and others did not want to readily leave their expanded homelands and campsites which were located off the reservation. In 1884, an effort to move the Western Shoshone to the Fort Hall Reservation in Idaho (and open up Duck Valley lands for non-Indian homesteads) was successfully resisted by the headmen of the bands.

The Northern Paiute bands became allied with their kin the Bannock in the Bannock War of 1878 and were subsequently sent to a prisoner of war camp in Yakima, Washington. Upon their release, the survivors were returned to their homelands. It was at this time in 1886 that President Grover Cleveland expanded the Western Shoshone reservation.

The tribal bands located at Duck Valley existed as best as they were allowed under the watchful eye of the Indian Agent and Indian Police. Farming and ranching was the mainstay for the people. The Shoshone and Paiute united at Duck Valley under the Indian Reorganization Act of 1934 and formed a tribal government through a Constitution and Bylaws which was adopted in 1936.

From 1884 through 1911 a boarding school operated on the reservation. Thereafter 3 day schools were operated in three separate locations on the reservation. In Owyhee, the Swayne School was built. In 1931 the day schools were closed and all students attended the Swayne School. Students of the higher grades were sent to off reservation boarding schools until 1946 when high school classes were added. In 1956 the reservation school system was consolidated into the Elko County School

The Shoshone - Paiute Tribes (continued)

District of Nevada and today is known as the Owyhee Combined Schools (K-12). Recently, a Community Education Center was placed in Owyhee for GED and higher education courses.

The first full time physician was assigned to Duck Valley in 1882 and by 1897 a small one-room infirmary hospital was built and was replaced by 1920 with a structure which had two seven bed wards. In July of 1937 the native stone hospital was completed with a 20 bed ward, x-ray and laboratory facilities. The native stone hospital was closed in 1976 when the modern Owyhee Community Health Facility was completed.

The Shoshone-Paiute Tribes of Duck Valley are governed by the Business Council. The Business Council is composed of a Chairman, Vice Chairman and five Council Members, all of whom are elected to serve three-year terms. The Business Council directs the Tribal government. The Chairman manages the operations of Tribal government with assistance from the Chief Executive Officer. There are four divisions of tribal administration: Health & Human Services, Judicial Services, Tribal Programs and Support Services.

Farming and Ranching are still mainstays for Duck Valley and is reflected in the 12,000 acres of subjugated lands. The Duck Valley Reservation is composed of 289,819 acres held in trust by the United States Government for the use and occupancy of the Shoshone-Paiute Tribes. Wildhorse Reservoir was constructed in 1936 for the Duck Valley Irrigation Project. Tribal membership is over 1800 with approximately 1200 living on the reservation. The Shoshone-Paiute Tribes of Duck Valley continue to exist within the original territories of their ancestors.

Cir: 2004 Lindsey W. Manning Shoshone Paiute Business Council Duck Valley Reservation PO Box 219 Owyhee NV 89832 702-757-3161 shopaitribes.com Narrative courtesy of The Shoshone - Paiute Tribes of the Duck Valley Indian Reservation

Col. E.M. Heigho House

Photo Courtesy of Idaho State Historical Society

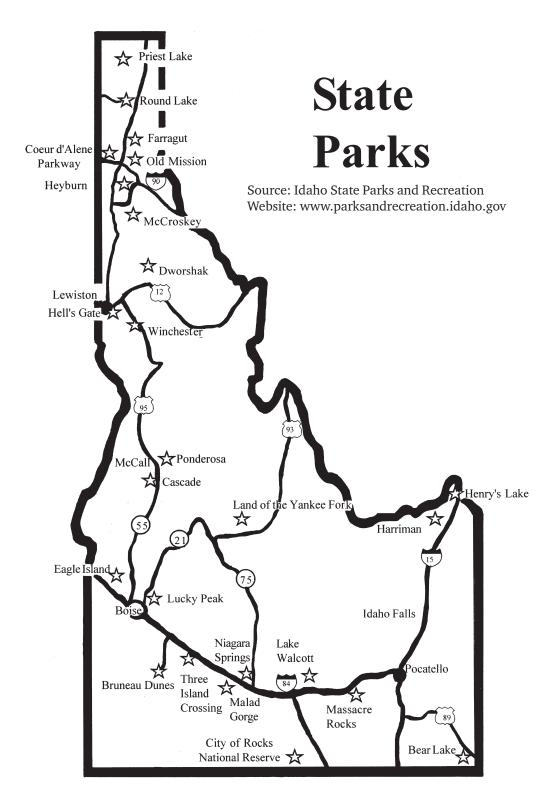


Recreation



Rafting on the Payette

Photo courtesy of Jeff Harvey



IDAHO BLUE BOOK

Bear Lake

Bear Lake State Park is located in a high mountain valley in the extreme southeast corner of Idaho. At 5,900 feet elevation, the park offers a wide variety of both summer and winter recreation opportunities. Bear Lake itself is 20 miles long and 8 miles wide with half of the lake in Idaho and half in Utah. The lake is a water sports Mecca attracting boaters, water skiers, and beach lovers from all over the country. All that inviting water is hard to resist. Swimmers will enjoy a two-mile-long beach on the north end of the lake, plus a 1-1/2 mile beach on the east side. The gradual slope of the lake bottom provides an enormous swimming area. Ramps are available for boaters and water skiers who want to enjoy the water, too. Anglers can try for a native cutthroat or lake trout in the summer. In the winter, they can come back with buckets and nets when the Bonneville cisco run. The fish is found nowhere else on Earth. Address: 3rd North 10th East St.Charles, ID 83272 Phone: (208) 945-2325

Bruneau Dunes

The tallest sand dune rises 470 feet above small lakes in the high desert south of Mountain Home. The state park includes desert, dune, prairie, lake and marsh habitat with opportunities to observe nocturnal species. Activities include fishing, birdwatching, camping, hiking, swimming and viewing the stars at one of only two public observatories in Idaho. Feel free to climb but no vehicles are allowed on the dunes. A visitor center offers information on birds of prev. insects, fossils, wildlife and the sand dunes. A variety of gift items are available for purchase. Two cabins are available for rent. Also 82 serviced with W/E and 31 standard sites. The Equestrian Area provides facilities for visitors to camp with their horses and there is a 9-mile riding trail around the park.

Address: 27608 Sand Dunes Rd. Mountain Home, ID 83647 Phone: (208) 366-7919

Castle Rocks

Castle Rocks, nestled in Big Cove, at the base of the 10,339-foot Cache Peak, offers diverse recreational opportunities in a magnificent setting. It is a place where solitude, natural beauty, and ranching heritage combine to enrich the visitor's experience. The park is located two miles northwest of the village of Almo in southern Cassia County, Idaho. Until 1999, the 1,240-acre ranch was privately owned. The Conservation Fund, and the Access Fund, purchased the property to be placed in public ownership. Congress passed the Castle Rock Ranch Acquisition Act on November 1, 2000. An additional 200 acres, connecting the Ranch Unit to the base of Cache Peak, was purchased in 2007. Today, the Idaho Department of Parks and Recreation (IDPR), Bureau of Land Management, and the USDA Forest Service, manage the Castle Rocks area in partnership. Visitors may see remnants of the ranch that was first homesteaded in 1888. The irrigation ditches and pasture are still in use today. Efforts are underway to convert the 1912 brick house into a Bed & Breakfast. Castle Rocks is a special place where time stands still and the user is a respectful guest.

Address: 748 East 2800 South Almo, ID 83312 Phone: (208) 824-5901

City of Rocks National Reserve On his way to California in 1849, emigrant James F. Wilkens described the dramatic geological area he encountered as "City of Rocks." The name remains, as well as hundreds of pioneer inscriptions, wagon ruts, and journal accounts, testifying to the nearly quarter-million people who traveled through here between 1843 and 1869. Visitors today will see nearly the same scene - granite spires and monoliths reaching 60 stories tall. Geologists estimate the oldest granite to exceed 2.5 billion years. Established in 1988 as a national reserve, City of Rocks encompasses 14,407 acres of land (about one quarter is privately owned) and is reneowned for its scenic, geologic, and historic significance. The City of Rocks area was an important landmark on the California Trail. City of Rocks is one of the finest granite-face climbing sites anywhere. Climbers find the younger granite of the Almo Pluton to be some of the best rock they've ever ascended. About 700 routes have been developed to date. City of Rocks also has ample access to hiking, mountain biking, and horseback riding. The winter months provide excellent opportunities for snowshoeing and skiing.

Address: 3035 S. Elba-Almo Rd. Almo, ID 83312 Phone: (208) 824-5901

Coeur d'Alene Parkway

Walkers, hikers and bikers love this linear park that follows the north shore of beautiful Lake Coeur d'Alene. The Coeur d' Alene Parkway lies along the north shore of Lake Coeur d'Alene, following Centennial Trail east from Coeur d'Alene to Higgens Point. At Higgens Point there is a boatlaunch facility, a picnic area overlooking the lake, and docks. Over 1,000 feet of public shoreline parallels the path. Also available are an exercise court, roadside picnic tables, toilet facilities and benches for those who wish to stop and enjoy the lake view. Address: E. Coeur d'Alene Lake Dr. Coeur d'Alene, ID 83814 Phone: (208) 699-2224

Coeur d'Alene's Old Mission

The oldest standing building in all of Idaho is found here, in the Coeur d'Alene's Old Mission State Park. The Mission of the Sacred Heart or Sacred Heart Mission was constructed between 1850 and 1853 by Catholic missionaries and members of the Coeur d'Alene Tribe. Listed on the National Register of Historic Places, the Sacred Heart Mission and the Coeur d'Alene's Old Mission State Park provide an educational experience not found anywhere else, giving visitors an opportunity to examine the dynamics and complexities between Jesuit missionaries and the tribal people among whom they settled. The park features the Sacred Heart Mission building, a restored Parish House and an historic cemetery. The visitor center includes a gift shop and an interpretive movie about the history of the Mission and the Coeur d'Alene Indians. Location: Cataldo, ID, Northern Idaho, one mile east of Cataldo, I-90 off Exit 39 Address: Exit 39 I-90; 3172 S. Mission Rd. Cateldo, ID 83810 Phone: (208) 682-3814

Dworshak

Dworshak State Park is located among trees and meadows on the western shore of Dworshak Reservoir. The park is comprised of three units - Freeman Creek, Three Meadows Group Camp, and Big Eddy Lodge and Marina. Camping, boating, fishing, swimming, hiking and water-skiing are just some of the many activities that await park visitors. A boat ramp and handling dock provide easy launching most of the year. A fish-cleaning station is nearby to help with the day's catch.

Address: 9934 Freeman Creek Lenore, ID 83541 Phone: (208) 476-5994

Eagle Island

Eagle Island is a 545-acre day-use park west of Boise that features a popular swimming beach, a grassy picnic area, a waterslide and more than five miles of equestrian trails for those looking for a place to ride horses. Waterslide is open weekends from 12pm - 8 pm during the summer. Horseshoe pits and a volleyball area complete the park. Address: 165 S. Eagle Island Pkwy Eagle, ID 83616 Phone: (208) 939-0696

Farragut

Farragut State Park is located 30 miles north of Coeur d'Alene on the shores of Lake Pend Oreille, Idaho's largest lake. Once the world's second largest naval training station, today the 4,000-acre park provides a multitude of recreation opportunities. To the traditional activities of picnicking, swimming, boating, hiking and camping, visitors can add playing disc golf, visiting the Farragut Naval Training Center Museum, taking advantage of the orienteering course, model airplane flyer's

field, taking the kids to the playground, and using the horseshoe pits and sand volleyball courts.

Address: 13550 E. Hwy. 54 Athol, ID 83801 Phone: (208) 683-2425

Harriman

Harriman State Park lies within an 16,000-acre wildlife refuge in the greater Yellowstone Ecosystem. Moose, Elk, and Sandhill Cranes are common, as is North America's largest waterfowl, the Trumpeter Swan. Known as one of the best fly-fishing streams in the nation, the Henrys Fork meanders for eight miles through Harriman. Over 20 miles of trails are available for hiking, biking, horseback riding, and cross county skiing. Guided horseback tours are offered by a park vendor, Dry Ridge Outfitters, 208-558-RIDE (7433).

Address: 3489 Green Canyon Road Island Park, ID 83429 Phone: (208) 558-7368

Hells Gate

Hells Gate State Park is the gateway to both Idaho's Lewis and Clark country and to Hells Canyon, the deepest river gorge in North America. Shady campsites along the Snake River make comfortable base-camps for exploration of the surrounding area. Jet boat excursions into Hells Canyon leave on a regular basis from the park's docks. The Nez Perce National Historic Park is only 30 minutes away. A wide choice of restaurants and shopping are just minutes away, in nearby Lewiston Idaho.

Address: 5100 Hells Gate Rd.

Lewiston, ID 83501

Phone: (208) 799-5015

Henry's Lake

Located just 15 miles west of Yellowstone National Park, this high mountain lake is the kind of place fishermen dream about. The state park, named after explorer Major Andrew Henry, opens the Thursday before Memorial Day and closes mid-October, weather permitting. Anglers fish for cutthroat, brook and rainbow-cutthroat hybrid trout. The park has a modern fish cleaning station near the boat ramp. Camping is at one of 44 sites and there are camping-cabins also available for rent. During winter, information on Henrys Lake can be obtained by calling Harriman State Park.

Address: 3917 E. 5100 N. Island Park, ID 83429 Phone: (208) 558-7532

Heyburn

Heyburn State Park is the oldest park in the Pacific Northwest. Created in 1908, it is comprised of approximately 5,500 acres of land and 2,300 acres of water. The park includes three lakes; Chatcolet, Benewah, and Hidden Lakes, with the shadowy St. Joe River meandering along the eastern boundary of the park. Natural and cultural history is plentiful at Heyburn. Before it was a park, the general area was a gathering place for the Coeur d' Alene Indian tribe. In the 1930's, the park was a Civilian Conservation Corps camp and those hardworking crews built many of the park's buildings. Heyburn is a natural park with a variety of different habitats. Large, tall Ponderosa pines tower over grassy hillsides covered in wildflowers. On shadier slopes, cedar trees mix with hemlocks and huge white pines. On the edges of the lakes, the wetland/marsh areas are home to many types of wildflowers and plants. Address: 57 Chatcolet Rd.

Plummer, ID 83851 Phone: (208) 686-1308

Lake Cascade

Lake Cascade State Park provides diverse and exciting recreational opportunities throughout all four seasons. Popular for all types of boating, prevailing winds on the water make it especially well suited for sailing and windsurfing. Rainbow trout, Coho salmon, small mouth bass and perch can be caught from the shore or by boat in the summer or through the ice in the winter. Hiking, bird watching, photography, mountain biking, all types of boating, ice fishing, snowmobiling, cross country skiing, and just plain relaxing are all easily accessible from Lake Cascade State Park. Lake Cascade offers two group camping opportunities, including Snowbank group camp and Osprey Point group yurts, 279 individual campsites in 10 developed campgrounds (with power, sewer, and water at Poison Creek and Ridgeview), two dispersed camping areas with primitive camping, several day use areas, and 6 boat launch ramps. The various campgrounds and facilities of the park are dispersed around Lake Cascade's forty-one square miles of surface water and 86 miles of shoreline. The office for the park is located in Cascade near the intersection of Dam Road and Lakeshore Drive.

Address: 100 Kellys Parkway Cascade ID, 83611 (PO Box 709) Phone: (208) 382-6544

Lake Walcott

Lake Walcott State Park is located at the northwest end of the Bureau of Reclamation's Lake Walcott Project, a welcome refuge on the edge of Idaho's high desert. Water skiing, power boating, windsurfing, sailing and bird watching are only a few of the activities that will make your stay at Lake Walcott enjoyable. Camping areas with RV hookups are available. Picnickers and tenters enjoy the acres of grass beneath groves of stately eastern hardwoods. Nearby sites of interest include Minidoka Falls near the park, Rupert City Park, and the historic railroad community of Minidoka. Address: 959 E. Minidoka Dam Rupert, ID 83350

Phone: (208) 436-1258

Land of the Yankee Fork

The Land of the Yankee Fork State Park brings to life Idaho's frontier mining history. This State Park is part of the larger Land of the Yankee Fork Historic Area located in scenic central Idaho. Managed by the Idaho Department of Parks and Recreation, the Salmon-Challis National Forest and the Challis District of the Bureau of Land Management this historic area provides unique historical interpretation and many recreational opportunities. At the Yankee Fork Visitor Center near Challis there are museum exhibits, a gold panning station, audiovisual programs, and friendly personnel to provide information on local mining history and area attractions. Also of interest are the ghost towns of Bonanza, Custer and Bayhorse, the Yankee Fork Gold Dredge, the Custer Motorway and the Challis Bison Jump. Land of the Yankee Fork provides outstanding trail opportunities from hiking and biking trails to motorised ATV and Motorbike trails. Camping in the National Forest and BLM lands is varied as well with both primitive and developed campsites available Address: 24424 Hwy 75

Challis, ID 83226 (PO Box 1086) Phone: (208) 879-5244

Lucky Peak

Three distinct day-use units can be found at this state park, near Lucky Peak Lake. Discovery Park is a popular roadside park for picnics, walking your pet or fishing in the Boise River. Sandy Point, at the base of Lucky Peak Dam is most popular for its sandy beach and clear, cool water. Spring Shores offers lakeside access for water enthusiasts by providing two boat ramps, parking, a full-service marina, on-site watercraft rentals and a convenience store. Address: 8725 E. Hwy 21

Boise, ID 83716

Phone: (208) 334-2432

Massacre Rocks

Oregon Trail emigrants referred to the Massacre Rocks area as "Gate of Death" and "Devil's Gate", but modern day travelers use terms like beautiful, serene, and restful to describe the park. The park is rich in Oregon Trail, geological, and natural histories. Rich in history, pioneers used this area, specifically what is now referred to as 'Register Rock,' as a rest stop for years. Today we invite horse owners to water and rest their animals in the corral at Register Rock. Many emigrant names are inscribed on the large rock, which is now protected by a weather shelter. A scenic picnic area surrounds the rock, creating a desert oasis for the modern traveler. The site also includes a horse rest area for highway travelers. Oregon Trail remnants are most easily seen from highway rest areas in either end of the park. For additional information on the Oregon Trail visit the Three Island Crossing State Park page and the Oregon/ California Trail Center website.

Address: 3592 N. Park Ln. American Falls, ID 83211 Phone: (208) 548-2672

McCroskey

This 5300-acre ridgeline park is dedicated to pioneer women. McCroskey State Park's highlight is an 18-mile skyline drive through the park on unimproved roads providing spectacular views of the rolling Palouse country and access to 32 miles of multi-purpose trails. Facilities include a group day use shelter, primitive camping areas and picnic areas along the road. The road is not recommended for large RVs and may be too rough for your family car.

Address: 1291 Chatcolet Rd.

Plummer, ID 83851

Phone: (208) 686-1308

Ponderosa

Ponderosa State Park covers most of a 1,000-acre peninsula that juts into beautiful Payette Lake near McCall. The scenic overlook at Osprey Point offers a spectacular view of the lake. The park offers hiking and biking trails, guided walks with park naturalists and evening campfire programs. The North Beach Unit has a beach and picnic area. The topography ranges from arid sagebrush flats to dense forests. Wildlife that can be viewed at the park include Canada geese, osprey, bald eagles, wood ducks, mallards, songbirds, deer, moose, beaver, muskrats and even bear. Winter activities include Nordic skiing and snowshoeing on groomed trails.

Address: 1920 N. Davis Ave. McCall, ID 83638 (PO Box 89) Phone: (208) 634-2164

Priest Lake

Priest Lake State Park lies just 30 miles from the Canadian Border, nestled deep below the crest of the Selkirk Mountains. Surrounded by the natural beauty of Northern Idaho and mile-high mountains, Priest Lake State Park sits along the eastern shores of Priest Lake, a 19-mile long, over 300 foot deep lake. Visitors to the park will enjoy the dense forests of cedar, fir and tamarack and will be able to observe the park's year round inhabitants such as the whitetail deer, black bear, moose and bald eagles. Noted for its extremely clear water, fed by streams cascading from the high Selkirk peaks, the main body of Priest Lake extends north south for 19 miles. A two-mile thoroughfare connects the main lake to the remote Upper Priest Lake that is accessible only by foot, mountain bike, or boat.

Address: 314 Indian Creek Park Rd.

Coolin, ID 83821

Phone: (208) 443-2200

Round Lake

Round Lake State Park is situated in 142 acres of forest surrounding a 58-acre lake at an elevation of 2,122 feet. The lake is the product of glacial activity dating back to the Pleistocene Epoch. Flocks of Canada geese pass over towering pine, hemlock and larch as osprey plunge to the lake for trout or perch. Robins and raven inspect the campgrounds while a lake breeze carries campfire smoke up through the canopy of ponderosa, western red cedar and paper birch. Close to shore, turtles and frogs, beaver and muskrat dart about for food amid the reeds and grasses, red alder, skunk cabbage and water lilies. Along one of three trails, hikers find beaver lodges, dams and ponds and, often, glimpse a resident moose. With an afternoon breeze stirring the lake's waters, trout jump after insects as grebe dive under ripples and water ouzel dance on logs. Echoing across the lake is a strange chorus of bullfrog and duck calls, red-winged blackbird screeches, odd splashes and plops, and the sound of children playing on the beach. Address: 1915 Dufort Road

Sagle, ID 83860

Phone: (208) 263-3489

Thousand Springs State Park Thousand Springs State Park, with its five beautiful units and multiple areas, is a testament to why the area is called the Magic Valley. Visitors can view wagon ruts and bridge abutments at Kelton Trail, explore the magnificent Malad Gorge, access the riding arena at Billingsley Creek, get writing inspiration at Vardis Fisher, step back in time and tour historic structures at Ritter Island and Bonnieview, take in the scenery at Earl M. Hardy Box Canyon Springs Nature Preserve, view Niagara Springs, and fish at Crystal Lake. Day use opportunities abound within the units of Thousand Springs State Park. Address: 1074 E. 2350 S.

Hagerman, ID 83332 (PO Box 149) Phone: (208) 837-4505

Three Island Crossing

Three Island Crossing State Park is located on the Snake River at Glenns Ferry. It is home to The Oregon Trail History and Education Center where visitors can learn about pioneer emigrants and Native American history. Oregon Trail pioneers knew this spot well. It was one of the most famous river crossings on the historic trail. Pioneer travelers used the three-island crossing until 1869, when Gus Glenn constructed a ferry about two miles upstream. The Glenns Ferry community sponsors "Three Island Days"a crossing commemoration the second Saturday of each August. Events often include living history presentations and historic skills fair. Address: 1083 S. Three Island Park Drive Glenns Ferry, ID 83623 (PO Box 609) Phone: (208) 366-2394

Winchester Lake State Park Winchester Lake State Park surrounds a 104-acre lake, nestled in a forested area at the foot of the Craig Mountains, just off US 95 adjoining the town of Winchester. Winters at the park are long and cold with ample snowfall. Four Yurts are available for rental all year. Summers are short with warm days and cool, refreshing evenings. Ponderosa pine and Douglas fir are the predominant vegetation. Fishing for perch, tiger muskie, bass and blue gill are popular. Wildlife often seen in the park includes white-tailed deer, Canada geese, muskrats, Steller's jay, racoons, osprey, bald eagles, and Columbian ground squirrels. The Wolf Education and Research Center is located one mile from the entrance to the park. Address: 1786 Forest Rd. Winchester ID 83555 Phone: (208) 924-7563



Bald Mountain Ski Resort

Managed by the Clearwater Ski Club, a local volunteer group, this small resort in North Central Idaho has been open since 1959 for skiing and snowboarding in the Orofino area.

Location: 2738 Bald Mountain Road Pierce, ID 83546 Contact info: Clearwater Ski Club PO Box 49 Pierce, ID 83546 (208) 464-2311 at the Hill; (208) 435-4782 in Town; www.skibaldmountain.com

Bogus Basin Ski Resort

Bogus Basin Mountain Recreation Area has been the Treasure Valley's winter playground for 66 years. Located 16 miles north of Boise, Mother Nature blankets the slopes of Bogus Basin Mountain Recreation Area with 150"-200" of natural snow. The result is 2,600 acres of ski-able, snowboardable terrain plus more night skiing terrain (165 groomed acres)than any other ski area in the northwestern U.S. This familyfriendly recreation area boasts 8 chairlifts covering 3 mountains, 54 groomed runs as well as ungroomed glades, 3 terrain parks. day lodges with food & beverage service, equipment rental shop, a retail store, ski & board school and child care. Nordic skiers enjoy 37km of groomed trails with 5km lighted at night as well as a beautiful lodge featuring limited food service, lessons, a rental shop, waxing bench and fireplace. Snowshoe trail passes and rentals are also available from the Nordic Center. The Pepsi GoldRush tubing hill is open weekends and holidays. 2-hour ticket includes tube rental. The 800-foot plunge offers thrills, and the ride back uphill is relaxing. Advanced tickets strongly recommended - the 2-hour sessions sell out quickly.

Contact Info: 2600 N. Bogus Basin Road Boise, ID 83702

Phone: (800) 367-4397; (208) 332-5100 www.bogusbasin.org

Brundage Mountain Ski Resort

Located eight miles north of McCall, ID, and just two hours north of Boise, Brundage Mountain Resort features 1500 acres of wide, elegantly-groomed runs, abundant powder glades, and is well known for having the Best Snow in Idaho[™]. Nestled in the scenic mountains of central Idaho, Brundage Mountain Resort offers the perfect combination of unparalleled conditions and the lack of crowds. Be sure to take advantage of our comfortable day lodge which houses a restaurant, retail, and rental shop. Enjoy outstanding views from our new food and beverage outlet at the top of the Bear Chair, called the Bear's Den. A spacious Kid's Center hosts dav-care for children as young as eight weeks old. Our popular ski programs for children go through age 10 with plenty of options for adults and older kids. We offer 325 inches of the Best Snow in IdahoTM, long wide runs, and easy access from McCall. The fact that there is rarely a crowded day at Brundage will help make your winter mountain experience even more enjoyable. Guided backcountry skiing by snowcat is offered on over 19,000 acres.

Contact info: 3890 Goose Lake Road McCall, ID 83638 Phone: (800)844-3246; 208-624-4151 www.brundage.com

Cottonwood Butte Ski Resort

The Cottonwood Butte Ski Area is located in the heart of the Camas Prairie near the town of Cottonwood, Idaho where the pleasurable atmosphere on the slopes, courteous management and friendly hospitality is not the exception but the rule. We offer four major groomed runs and several powder filled trails among the trees that are served by a 3,000 foot long t-bar. Our 845 foot vertical drop challenges the intermediate, advanced and expert skiers and snowboarders. Our bunny slope offers a gentle 30 foot vertical drop served by a rope tow for the beginner or less confident soul. We offer ski and snowboard rentals, a repair shop, a lunch counter and ski lessons. Night skiing on Fridays is offered during the Recreation

month of January. So take a little drive and escape to the Cottonwood Butte! Contact info: 490 Radar Rd Cottonwood, ID 83522 Phone: (208) 962-3624; www.cottonwoodbutte.org

Grand Targhee Ski Resort

Grand Targhee Resort is nestled on the west side of Wyoming's majestic Teton Mountains and receives 500 inches of snow annually. Famous for spectacular snow and magnificent scenery, Grand Targhee offers skiers two mountains totaling 2400 acres! Four chairlifts on Fred's Mountain gives access to 1500 acres and 2200 vertical feet. A high-speed quad on Peaked Mountain accesses open bowls, groomed runs and tree skiing with an additional 602 acres reserved for snowcat skiing. Tubing, snowshoeing, sleigh ride dinners, and spa services make for a complete winter vacation. Lodging is available slopeside, as well as off-site in Alta and in Driggs.

Location: Alta Wyoming via Driggs Idaho Contact Info: 3300 Ski Hill Road Alta, WY 83414 Phone: (307) 353-2300 www.grandtarghee.com

Kelly Canyon Ski Resort

This eastern Idaho resort founded in 1957 features intermediate terrain, a ski school, equipment rentals and four lifts serving 640 skiable acres. It provides the only night skiing in eastern Idaho. Terrain is described as 35% beginner, 45% intermediate and 20% advanced. Events are held on the mountain throughout the year.

Location: Eastern Idaho, 25 mi. NE of Idaho Falls

Contact Info: 5488 E. Kelly Canyon Road Ririe, ID 83443

Phone: (208) 538-6251; www.skikelly.com

Little Ski Hill

McCall's Little Ski Hill is one of the oldest ski areas developed in Idaho, preceded only by Sun Valley and Lookout Pass. The Payette Lakes Ski Club has maintained a non-profit organization status for the Little Ski Hill since 1937, when it was used for jumping. Night skiing is available on the weekends with Friday family nights and Saturday telemark nights. It is run by volunteers whose goal is the development of skiing and snowboarding as lifetime sports for all ages. This community-supported ski area offers something for everyone, with Nordic Skiing at Bear Basin and 405 vertical feet of alpine terrain at the Little Ski Hill! Location: Southwestern Idaho, 3 miles NW of McCall Address: 3635 ID 55 Contact Info: Box 442 McCall, ID 83638 Phone: (208) 634-5691; www.littleskihill.org

Lookout Pass Ski Area

Lookout Pass, Idaho's original ski area, opened in 1935. The ski area has tripled in size since 2003 with the addition of 2 new chair lifts. A new lodge addition, food court, and the new "Loft" Pub & Grub where added in the past couple of years. The region's Favorite Family Ski Area has easy access and great snow - averaging 400 inches per year means there's always great powder skiing with some of the best tree skiing glades in the west. A new front side terrain park, "Exit 0", with rails, banks, mounds and launches has also been added. A world-class terrain park featuring nine notorious 20-foot hits along with a 1,100-foot long, non-conforming halfpipe, and acres of expert tree skiing await your enjoyment. Lookout's famous FREE SKI SCHOOL for kids starts early January and runs through mid-March. Visit the website for the Events Calendar including our annual Winter Carnival and The Pacific Northwest Wife Carrying Contest. Location: Northern Idaho, 12 miles E. of Wallace on I-90

Address: 1-90 Exit 0 Contact info: Box 108 Wallace, ID 83873 Phone: (208) 744-1301 www.skilookout.com

Lost Trail Powder Mountain

Located north of Salmon on Hwy. 93 at the Montana border, Lost Trail Ski Area has excellent runs for all levels. This ski area is well known for its consistent good base and light snow. Cafeteria, rentals and ski lessons are available at the day lodge and overnight lodging is available in Salmon, Idaho. Location: Idaho-Montana border, north of Salmon Address: 9485 US-93 Sula, MT 59871 Contact Info: PO Box 311 Conner, MT 59827 Phone: (406) 821-3211; www.losttrail.com

Magic Mountain Ski and Summer Resort

This small ski area near the Twin Falls area features great snow, a four-lane tubing hill with a lift, a 700 ft. vertical drop, a day lodge with a cafeteria, equipment rental and a lounge. Lodging is available in Twin Falls. The lodge is available for wedding receptions, reunions and other events. Location: South Central Idaho, 28 miles south of Hansen on Rock Creek Road Address: 319 Orchard Drive Contact Info: PO Box 1241 Twin Falls, ID 83301 Phone: (208)736-7669 www.magicmountainresort.com

Pebble Creek Ski Resort

Pebble Creek is a vertical playground that attracts skiers of all abilities. Located 20 minutes south of Pocatello in the Caribou Targhee National Forest, Pebble Creek boasts 2200 vertical feet, 1100 skiable acres, 54 runs, virtually non-existent lift lines and terrain for all levels from beginners to those demanding an honest challenge. Terrain is considered 12% beginner, 35% intermediate and 53% advanced.

Location: Southeastern Idaho, SE of Pocatello

Contact Info: 3340 E Green Canyon Rd, Inkom, ID 83245

Phone: (208) 775-4452

www.pebblecreekskiarea.com

Email: info@ pebblecreekskiarea.com

Pomerelle Ski Resort

Pomerelle Resort welcomes guests with great snow, affordable rates, smiles and service. Located just 25 miles off I-84 (Declo/Albion exit #216) then via Idaho 77, Pomerelle is a relaxed, fun-filled, personalized day resort nestled in the Sawtooth National Forest. With an annual snowfall of 500", it is usually one of the first Idaho ski resorts to open and you will enjoy virtually no lift lines during the season. Pomerelle offers 24 daily groomed ski runs plus gladed tree skiing and caters to familyoriented ski/boarding enjoyment. The Ski School specializes in teaching toddlers and family members of all abilities and is a PSIA member school. Kids 6 and under ski free with a paying parent. Day Lodge offers Cafeteria, Rental Shop for both alpine/snowboard equipment, Accessory Shop and Ski Patrol. Terrain park features and competitive events are scheduled throughout the winter season. USFS cross country nongroomed/nonpatrolled trails/ loops are located adjacent to the resort; complimentary usage.

Location: South Central Idaho, near Burley, 25 miles off I-84, exit 216, Hwy 77 Address: 961 E. Howell Canyon Rd Malta, ID 83342 Contact info: PO Box 158 Albion, ID 83311 Phone: (208) 673-5599; www.pomerelle.com

Schweitzer Mountain Resort

With a dazzling view of Lake Pend Oreille, Schweitzer Mountain Resort lies high in the Selkirk Range of the Northwest Rocky Mountains, where abundant snowfall buries the slopes in more than 300 inches annually. With 2,900 skiable acres, Schweitzer is larger than Sun Valley, Alta, Crested Butte and Snowbird. Facilities include a day lodge, outdoor apparel and gift shops, a general store, restaurants, pubs, cafes, several full bars and a chapel. A ski school, day care, special children's programs and rental services are available. Snowboarding, cross-country ski trails, cat skiing, snowmobiling and tubing are also available. On-mountain lodging includes the European-style Selkirk Lodge, the luxurious White Pine Lodge and numerous condo units - affordable studios to superior quality six-bedroom jacuzzi units Location: Northern Idaho, 11 miles north of Sandpoint Contact info: 10,000 Schweitzer Mountain Road Sandpoint, ID 83864 Phone: (208) 263-9555 www.schweitzer.com

Silver Mountain Ski, Golf and Waterpark Resort

Silver Mountain Resort in Kellogg, Idaho receives over 300" of famously light snow and offers a big-mountain experience on 2,200 vertical feet of exciting terrain. The ski area spans two mountains - Kellogg Peak and Wardner Peak - three bowls, 73 named runs plus extensive off-piste, terrain park, and is home to some of the best tree skiing in the country. Our high speed gondola whisks visitors from Gondola Village which is located just 1/4 mile off I-90. The Village consists the Morning Star Lodge, Silver Rapids Indoor Waterpark, shops, restaurants and a day spa. Silver Rapids is Idaho's largest indoor waterpark and offers a FlowRider(tm) continuous surf wave, warm pools, hot tubs, a lazy river, slides, kid's play area and much more. The Galena Ridge Golf Course offers an exceptional golf experience. Whether you're a weekend enthusiast, a seasoned pro, or a first timer, the stunning beauty will elevate your game. Bike Country USA! Silver Mountain has epic downhill mountain biking offering an extensive network of trails. Gondola Village serves as a trailhead to the Trail of the Coeur d'Alenes and just up the road from Silver is the "must ride" Route of the Hiawatha. Location: North Idaho, 30 miles east of Coeur d'Alene on I-90 Contact info: 610 Bunker Avenue Kellogg, ID 83737 Phone: (208) 783-1111; (866) 344-2675; www.silvermt.com

Snowhaven Ski Resort

Snowhaven is a small ski resort near Grangeville with 7 runs served by a T-bar and rope tow. Ski and snowboard terrain includes 40 acres with a vertical drop of 440 ft. It offers a day lodge with a snack bar and sun deck, a ski shop and a ski school. New at Snowhaven: Snow tubing, with two runs 780 ft. long with a vertical drop of 150 ft. Location: North Central Idaho, SE of Lewiston Contact info: 225 W North Grangeville, ID 83530 Phone: (208) 983-3866; grangeville.us/snowhaven-ski-and-tubing-hill

Soldier Mountain Ski Resort

When you ski Soldier Mountain, you go back to simpler, less-crowded times. Backcountry skiing or catskiing is incredible. The mountain offers great low prices and awesome snow with 36+ runs and an enhanced snowboard terrain park. Soldier Mountain is one of Idaho's hidden gems, an easy-going resort located in the picturesque Sawtooth National Forest, halfway between Boise and Sun Valley.

Location: Central Idaho, 10 miles north of Fairfield

Contact info: 1043 N Soldier Rd Fairfield, ID 83327 Phone: (208) 764-2526; www.soldiermountain.com

Sun Valley Ski Resort

It's easy to imagine the reaction of the skiers who first gazed out onto the awe-inspiring Sawtooth Range. Sun Valley is a downhill paradise with more than 3400 vertical feet and over 2000 acres of varied terrain. In fact, Sun Valley offers something special to skiers and boarders of all ages and skill levels on not just one mountain, but two-Bald Mountain and Dollar Mountain, Bald Mountain features the consistency of pitch. no lift lines and a variety of terrain and a super pipe that have earned it a reputation as one of the world's finest ski mountains. Dollar Mountain is the perfect place to get acclimated to downhill sports featuring high speed quads, a tubing hill and a new full-featured terrain park. We also boast a world-class SnowSports school. Since 1936, the Sun Valley Lodge has welcomed visitors with elegant amenities and oldworld charm. Great on-site restaurants, hot pools, apres ski entertainment and boutique shopping abound here. But what keeps guests coming back are the congenial smiles that greet you no matter where you stay. From our hotels and cozy cottages to comfy condos, you'll find lodging that meets your liking in Sun Valley.

Location: Central Idaho, at Ketchum Address: 1 Sun Valley Road Contact info: PO Box 10 Sun Valley, ID 83353 Phone: (208) 622-4111; (888) 490-5950; www.sunvalley.com

Source: Idaho Department of Commerce; www.visitidaho.org

Nordic Skiing

Idaho's unique terrain of mountain valleys, broad sweeps of gently rolling hills and a rugged backcountry that includes the largest wilderness in the continental U.S., offers the Nordic ski enthusiast a very special experience. Nordic ski instruction and rentals are available at most ski resorts throughout the state. There are also several tour operators who offer Nordic ski packages, including backcountry touring, hut to hut skiing, or groomed trails for easy touring. Numerous Forest Service and privately groomed trails from 5 to 60 kilometers are found throughout the state.

Park N' Ski Program

The Idaho Department of Parks and Recreation operates a unique program called Park N' Ski through four separate trail systems and four state park ski areas. Many trails are groomed on a regular basis and provide amenities such as restrooms, warming shelters and backcountry huts/ yurts. The program offers a season pass and a three-day temporary permit. Permits may be purchased at a variety of places throughout the state, including sports shops, state parks offices, U.S. Forest Service ranger stations and chambers of commerce. In addition to the Park N'Ski areas, Farragut State Park, Priest Lake State Park, Round Lake State Park and Winchester State Park have cross-country ski trails available for use. For more information, contact the Idaho Department of Parks and Recreation, PO Box 83720, Boise ID 83720-0065, (208) 334-4199.

Snowboarding, Grand Targhee Ski Resort


Photo Courtesy of Idaho Tourism



Snowmobiling

Idaho has over 7,200 miles of snowmobile trails in 29 grooming programs located throughout the state. Millions of acres of open riding exist on Forest Service, Bureau of Land Management, State and private land. The Forest Service and BLM can provide information that identifies open and closed areas, closure dates and other details that may help you plan an enjoyable ride. Many county snowmobile programs also provide trail maps of the areas that are groomed. For more on where to ride in Idaho, contact the Department of Parks and Recreation at (208) 334-4199.

Source: Idaho Department of Parks & Recreation; parksandrecreation.idaho.gov/



Silver City Masonic Temple

Photo Courtesy of Idaho State Historical Society

Bureau of Land Management

The BLM manages 11.9 million acres of public land in Idaho, most of which is concentrated in the southern part of the State. Every Idaho county contains some BLM-managed land, which accounts for 36 percent of the total Federal acreage within Idaho's borders. Idaho's public lands feature alpine forests, rolling rangeland, and spectacular canyonlands with premier desert white-water streams—the Owyhee, Bruneau, Jarbidge, and Lower Salmon.

Idaho's public lands are rich in environmen-

tal, historical, recreational, and economic values. These lands, with historical features that include some of the best remaining original ruts of the Oregon Trail, will attract millions of recreational visits. Many of these visits will be made by the outdoor sportsmen of Idaho, where about one of every three persons owns a fishing or hunting license. BLM-managed lands also support the traditional commodity activities of grazing, mining, and timber production, which are vital to Idaho's rural economies.

BLM Districts and Field Offices

BOISE DISTRICT 3948 Development Avenue

Boise, Idaho 83705 Information: (208) 384-3300

BRUNEAU FIELD OFFICE 3948 Development Avenue Boise, Idaho 83705 Information: (208) 384-3300

FOUR RIVERS FIELD OFFICE Snake Rivers Birds of Prey National Conservation Area 3948 Development Avenue Boise, Idaho 83705 Information: (208) 384-3300

OWYHEE FIELD OFFICE 20 First Avenue West Marsing, Idaho 83639 Information: (208) 896-5912

COEUR D'ALENE DISTRICT 3815 Schreiber Way Coeur d'Alene, Idaho 83815 Information: (208) 769-5000

COEUR D'ALENE FIELD OFFICE 3815 Schreiber Way Coeur d'Alene, Idaho 83815 Information: (208) 769-5000

COTTONWOOD FIELD OFFICE 2 Butte Drive Cottonwood, Idaho 83522 Information: (208) 962-3245

IDAHO FALLS DISTRICT 1405 Hollipark Drive Idaho Falls, Idaho 83401 Information: (208) 524-7500 CHALLIS FIELD OFFICE 721 E Main Ave Ste 8 Challis, Idaho 83226 Information: (208) 879-6200

POCATELLO FIELD OFFICE 4350 Cliffs Drive Pocatello, Idaho 83204 Information: (208) 478-6340

SALMON FIELD OFFICE 1206 South Challis Street Salmon, ID 83467 Information: (208) 756-5400

UPPER SNAKE FIELD OFFICE 1405 Hollipark Drive Idaho Falls, Idaho 83401 Information: (208) 524-7500

TWIN FALLS DISTRICT 2878 Addison Ave. East Twin Falls, Idaho 83301 Information: (208) 735-2060

BURLEY FIELD OFFICE 15 East 200 South Burley, Idaho 83318 Information: (208) 677-6600

JARBIDGE FIELD OFFICE 2878 Addison Ave. East Twin Falls, Idaho 83301 Information: (208) 735-2060

SHOSHONE FIELD OFFICE Craters of the Moon National Monument 400 W F Street Shoshone, Idaho 83352 Information: (208) 732-7200

National Forests and Grasslands in Idaho

The National Forest system is responsible for administration of over 21 million acres of Idaho's forested land. This land serves a multiplicity of uses. The Forest Service must

BITTERROOT NATIONAL FOREST* 1801 N. 1st Street Hamilton, MT 59840 (406) 363-7100

BOISE NATIONAL FOREST 1249 Vinnell Way, Suite 200 Boise, ID 83709 (208) 373-4100

CARIBOU-TARGHEE NATIONAL FOREST* 1405 Hollipark Drive Idaho Falls, ID 83401 (208) 557-5900

CURLEW NATIONAL GRASSLANDS 1405 Hollipark Drive Idaho Falls, ID 83401 (208) 557-5900

IDAHO PANHANDLE NATIONAL FORESTS - COEUR D'ALENE, KANIKSU, and ST. JOE NATIONAL FORESTS* 3815 Schreiber Way Coeur d'Alene, ID 83815 (208) 765-7223

NEZ PERCE-CLEARWATER NATIONAL FOREST 903 3rd Street Kamiah, Idaho 83536 (208) 935-2513 juggle several competing uses including mining, recreation, logging, camping, wilderness, watershed protection, and scientific research, to name a few.

PAYETTE NATIONAL FOREST 500 W. Mission St. Building 2 McCall, Idaho 83638 (208) 634-0700

SALMON - CHALLIS NATIONAL FORESTS 1206 S. Challis Street Salmon, Idaho 83467 (208) 756-5100

SAWTOOTH NATIONAL FOREST* 2647 Kimberly Road East Twin Falls, Idaho 83301 (208) 737-3200

WALLOWA-WHITMAN NATIONAL FOREST* PO Box 907, 1550 Dewey Avenue Ste A Baker City, Oregon 97814 (541) 523-6391

UINTA-WASATCH-CACHE NATIONAL FOREST* 3285 East 3300 South Salt Lake City, UT 84109 (801) 466-6411

* Unit is in two or more states Source: US Forest Service, www.fs.fed.us

Major Land Areas, Sites and Rivers Designated by the U.S. Government

National Parks and Monuments

The first National Park (Yellowstone) was designated in 1872. The National Park Service was created in 1916 to advance a new concept of land use to conserve the scenery, natural, historic, and wildlife in perpetuity for the benefit and enjoyment of the people. The U.S. Congress establishes these Parks and Sites.

National Conservation Areas

National Conservation Areas (NCAs)

are designated by Congress to conserve, protect, enhance, and manage public land areas for the benefit and enjoyment of present and future generations. NCAs feature exceptional natural, recreational, cultural, wildlife, aquatic, archeological, paleontological, historical, educational or scientific resources.

National Recreation Areas

Congress in 1962 passed the National Recreation Area Act to help preserve and

expand outdoor recreation opportunities throughout the nation.

Wilderness Areas

In 1964, Congress passed the Wilderness Act to set aside certain lands from development and to preserve their natural character. The Wilderness Act defines wilderness as an area of undeveloped Federal land, usually 5,000 acres or more, in a substantially natural condition. It is without permanent improvements or human habitation, and has outstanding opportunities for solitude or a primitive and unconfined type of recreation. Such an area may contain ecological, geological, or other features or scientific, educational, scenic, or historical values.

Wild and Scenic Rivers

In 1968, Congress authorized the Wild and Scenic Rivers System Act which permits State Legislatures and the U.S. Congress to designate certain rivers as wild and scenic to preserve outstandingly remarkable scenic, recreational, geologic, fish and wildlife, historic, cultural, or other similar values in a natural and free-flowing condition for the benefit and enjoyment of present and future generations.

National Natural Areas & Landmarks

In 1972 Congress directed the Secretary of Interior to investigate and inventory areas which could be designated National Natural Landmarks and for possible inclusion into the National Parks System.

National Parks, Monuments and Reserves

City of Rocks National Reserve Established: 1988. "We encamped at the city of the rocks, a noted place from the granite rocks rising abruptly out of the ground," wrote James Wilkins in 1849. "They are in a romantic valley clustered together, which gives them the appearance of a city." Wilkins was among the first wagon travelers to fix the name City of Rocks to what looked like "a dismantled, rock-built city of the Stone Age." California Trail pioneers were leaving civilization as they knew it in the East for new lives in the West. Some wrote their names in axle grease on rock faces, and their signatures can be seen today. No doubt thirsty on this northern edge of the Great Basin Desert, one emigrant saw the distant rocks in August like "water thrown up into the air from numerous artificial hydrants." Beginning in 1843, City of Rocks was a landmark for emigrants on the California Trail and Salt Lake Alternate Trail and later on freight routes and the Kelton, Utah to Boise Idaho stage route. Contact Info: 3035 S Elba-Almo Rd Almo, ID 83312 Phone: (208) 824-5901

Craters of the Moon National Monument and Preserve

Established: 1924. A sea of lava flows with scattered islands of cinder cones and sagebrush describes this "weird and scenic landscape" known as Craters of the Moon. Craters of the Moon National Monument and Preserve contains three major lava fields covering almost half a million acres. These remarkably well preserved volcanic features resulted from geologic events that appear to have happened yesterday and will likely continue tomorrow. 18 miles W of Arco on Hwy 20. Address: 1266 Craters Loop Road Contact Info: PO Box 29

Arco, ID 83213 Phone: (208) 527-1335

Hagerman Fossil Bed National Monument

Established: 1988. Hagerman Fossil Beds contains the largest concentration of Hagerman Horse fossils in North America. The Monument is internationally significant because it protects the world's richest known fossil deposits from a time period called the late Pliocene epoch, 3.5 million years ago. These plants and animals represent the last glimpse of time that existed before the Ice Age, and the earliest appearances of modern flora and fauna. Contact Info: PO Box 570 Hagerman, ID 83332 Phone: (208) 933-4105

Nez Perce National Historical Park - Spalding Visitor Center Established: 1965. For thousands of years the valleys, prairies, mountains, and

plateaus of the inland northwest have



Idaho Falls City Building

been home to the Nimi'ipuu or Nez Perce people. Explore these places. Learn their stories. Treat them with care. The 38 sites of Nez Perce National Historical Park are scattered across the states of Idaho, Oregon, Washington and Montana and have been designated to commemorate the stories and history of the Nimiipuu and their interaction with explorers, fur traders, missionaries, soldiers, settlers, gold miners, and farmers who moved through or into the area.

Contact Info: 39063 US Hwy 95 Lapwai, ID 83540 Phone: (208) 843-7009

Yellowstone National Park

Established: 1872. Idaho contains a portion of the nation's oldest and most famous national park. A thin strip totaling 31,488 acres (of the park's 2 million plus acres) make up part of Idaho's eastern border. Long before any recorded human history in Yellowstone, a massive volcanic eruption spewed an immense volume of ash that covered all of the western U.S., much of the Midwest, northern Mexico and some areas of the eastern Pacific. The eruption dwarfed

Photo Courtesy of Idaho State Historical Society

that of Mt. St. Helens in 1980 and left a caldera 30 miles wide by 45 miles long. That climactic event occurred about 640,000 years ago, and was one of many processes that shaped Yellowstone National Park—a region once rumored to be "the place where hell bubbles up." Geothermal wonders, such as Old Faithful, are evidence of one of the world's largest active volcanoes. These spectacular features bemused and befuddled the park's earliest visitors, and helped lead to the creation of the world's first national park.

Contact Info: PO Box 168, Yellowstone National Park, WY 82190 Phone: (307) 344-7381

Hells Canyon National Recreation Area

Established:1975. Hells Canyon, North America's deepest river gorge, encompasses a vast and remote region with dramatic changes in elevation, terrain, climate and vegetation. Carved by the great Snake River, Hells Canyon plunges more than a mile below Oregon's west rim, and 8,000 feet below snowcapped He Devil Peak of Idaho's Seven Devils Mountains. There are no roads across Hells Canyon's 10-mile wide expanse, and only three roads that lead to the Snake River between Hells Canyon Dam and the Oregon-Washington boundary. Contact Info: 1550 Dewey Ave Ste A (PO Box 907) Baker City, OR 97814

Phone: (541) 523-6391 Sawtooth National **Recreation Area**

Established: 1972. The SNRA, a part of the Sawtooth National Forest, is one of

The National Wild and Scenic Rivers System was created in 1968 by Congress. Designation as a wild and scenic river is not designation as a national park. The Wild and Scenic Rivers Act does not generally lock up a river like a wilderness designation, the goal is to preserve the character of a river. Uses compatible with the management goals of a particular river are allowed; change is expected to happen. Development not damaging to the outstanding resources of a designated river, or curtailing its free flow, are usually allowed. The term "living landscape" has been frequently applied to wild and scenic rivers. Of course, each river designation is different, and each management plan is unique.

Battle Creek

Designated Reach: March 30, 2009. Battle Creek from its confluence with the Owyhee River to the upstream boundary of the Owyhee River Wilderness.

Classification/Mileage: Wild - 23.4 miles; Total - 23.4 miles.

Battle Creek flows through a narrow, extremely meandering 200 foot deep canyon. The canyon consists of nearly continuous vertical walls of rhyolite which are about 1/8 mile apart. Over the next 20 miles the canyon widens to no more than 3/8 miles across and deepens to as much as 500 feet. Tucked between the cliffs and stream channel is a lush riparian area of willow, chokecherry, dogwood, alder, rose,

the most breathtakingly beautiful spots in Western America. Three classic mountain ranges with 40 peaks of 10,000 feet or higher provide scenic landscapes in every direction. More than 300 high mountain lakes are within the SNRA and hundreds of sparkling streams with the clarity of crystal. Headwater creeks of the Salmon River converge in the Sawtooth Valley to form this legendary "River of No Return." Although the heartland of the SNRA is a 217,000-acre wilderness, it is only part of the total 756,000-acre SNRA.

Contact Info: 2647 Kimberly Road East, Twin Falls, ID 83301

Phone: (208) 737-3200

Wild and Scenic Rivers

currant, sedges and grasses. Battle Creek is not floatable, but provides a beautiful hike for those floating the Owyhee River.

Big Jacks Creek

Designated Reach: March 30, 2009. Big Jacks Creek from the downstream border of the Big Jacks Creek Wilderness in Section 8, Township 8 South, Range 4 East, to the point at which it enters the Northwest 1/4 of Section 26, Township 10 South, Range 2 East. Boise Meridian.

Classification/Mileage: Wild — 35.0 miles; Total - 35.0 miles.

Big Jacks Creek flows through Big Jacks Creek Wilderness. Enveloped by sheer and terraced canyon walls, this perennial stream is surrounded by riparian vegetation. Redband trout are found in the creek, and bighorn sheep inhabit the canyon. There are few trails that access this area.

Contact Info: Bureau of Land Management 3948 Development Avenue Boise Idaho 83705

Bruneau River

Designated Reach: March 30, 2009. The Bruneau River from the downstream boundary of the Bruneau-Jarbidge Wilderness to its upstream confluence with the West Fork of the Bruneau River.

Classification/Mileage: Wild — 38.7 miles; Recreational - 0.6 miles; Total -39.3 miles.

Nearly 40 miles of the Bruneau River's 50-mile total length is designated as wild, with a six-tenth-mile stretch at the Indian Hot Springs access point designated recreational. The Bruneau/Jarbidge River System flows north from the mountains of northern Nevada through the beautiful basalt and rhyolite canyons of the Owyhee Uplands to the Snake River in southern Idaho. The combination of sparkling water, steep multi-colored cliffs, and an interesting association of plants and animals make this desert canyon one of superior natural beauty and recreational appeal. The Bruneau River also provides challenging whitewater as it flows through this deep, wild and remote desert canyon.

Contact Info: Bureau of Land Management 3948 Development Avenue Boise Idaho 83705

West Fork of the Bruneau River Designated Reach: March 30, 2009. The West Fork of the Bruneau River from its confluence with the Jarbidge River to the downstream boundary of the Bruneau Canyon Grazing Allotment in the Southeast/Northeast quadrants of Section 5, Township 13 South, Range 7 East, Boise Meridian.

Classification/Mileage: Wild — 0.4 miles; Total — 0.4 miles.

The West Fork Bruneau River joins with the Jarbidge River to form the Bruneau River about 24 miles north of the Nevada border, just upstream of Indian Hot Springs. The canyon opens up at this portion of the river through the designated 0.3 miles and then becomes narrower as the Bruneau River flows north.

Contact Info: Bureau of Land Management 3948 Development Avenue Boise, Idaho 83705

Middle Fork of the Clearwater River

Designated Reach: October 2, 1968. The Middle Fork from the town of Kooskia upstream to the town of Lowell. The Lochsa River from its confluence with the Selway River at Lowell (forming the Middle Fork) upstream to the Powell Ranger Station. The Selway River from Lowell upstream to its origin. Classification/Mileage: Wild — 54.0 miles; Recreational — 131.0 miles; Total — 185.0 miles.

The Middle Fork Clearwater includes the Lochsa and Selway Rivers, premier whitewater rivers. Part of the exploration route of Lewis and Clark follows the Lochsa River. Most of the Selway lies in Idaho's Selway-Bitterroot Wilderness. These rivers offer clear, clean water, beautiful scenery with great plant diversity, and abundant wildlife.

Contact Info: Nez Perce - Clearwater

National Forest 903 3rd Street Kamiah, ID 83536

Bitterroot National Forest 1801 North 1st Street Hamilton, Montana 59840

Cottonwood Creek

Designated Reach: March 30, 2009. Cottonwood Creek from its confluence with Big Jacks Creek to the upstream boundary of the Big Jacks Creek Wilderness.

Classification/Mileage: Wild — 2.6 miles; Total — 2.6 miles.

Cottonwood Creek has dense riparian vegetation and tight meanders. Redband trout are found in the creek, and mule deer are common in the area. Access to the area is difficult.

Contact Info: Bureau of Land Management 3948 Development Avenue Boise, Idaho 83705

Deep Creek

Designated Reach: March 30, 2009. Deep Creek from its confluence with the Owyhee River to the upstream boundary of the Owyhee River Wilderness in Section 30, Township 12 South, Range 2 West, Boise Meridian.

Classification/Mileage: Wild — 13.1 miles; Total — 13.1 miles.

Deep Creek carves an extremely meandering, vertical walled canyon to its confluence with the Owyhee River. Deep Creek can be kayaked or canoed in the early spring when flows reach into the hundreds of cubic feet per second from snowmelt. Later in the spring, and again in the fall, Deep Creek provides outstanding hiking and backpacking opportunities.

Contact Info: Bureau of Land Management 3948 Development Avenue Boise, Idaho 83705

Dickshooter Creek

Designated Reach: March 30, 2009. Dickshooter Creek from its confluence with Deep Creek to a point on the stream 1/4 mile due west of the east boundary of Section 16, Township 12 South, Range 2 West, Boise Meridian.

Classification/Mileage: Wild — 9.3 miles; Total — 9.3 miles.

Dickshooter Creek flows south, and the stream cuts a narrow, deep gorge through the rolling plateau landscape until it joins with Deep Creek. The waters of Dickshooter cease to flow by late-spring to early summer, leaving behind only isolated pools in the gravel streambed. This canyon provides outstanding hiking and backpacking opportunities.

Contact Info: Bureau of Land Management 3948 Development Avenue Boise, Idaho 83705

Duncan Creek

Designated Reach: March 30, 2009. Duncan Creek from its confluence with Big Jacks Creek upstream to the east boundary of Section 18, Township 10 South, Range 4 East, Boise Meridian.

Classification/Mileage: Wild — 0.9 miles; Total — 0.9 miles.

Duncan Creek has dense riparian vegetation and tight meanders. Redband trout are found in the creek, and mule deer are common in the area. Access to the area is difficult.

Contact Info: Bureau of Land Management 3948 Development Avenue

Boise, Idaho 83705

Jarbidge River

Designated Reach: March 30, 2009. The Jarbidge River from its confluence with the West Fork of the Bruneau River to

the upstream boundary of the Bruneau-Jarbidge Rivers Wilderness.

Classification/Mileage: Wild — 28.8 miles; Total — 28.8 miles.

The Jarbidge River joins with the West Fork Bruneau River to form the Bruneau River about 24 miles north of the Nevada border, just upstream of Indian Hot Springs. The Jarbidge River provides challenging whitewater during the spring, with stretches reaching Class V and VI difficulty. This river lies within a canyon with steep walls and statuesque rock formations. Golden eagles are commonly seen, and chukars are abundant.

Contact Info: Bureau of Land Management 3948 Development Avenue

Boise, Idaho 83705

Little Jacks Creek

Designated Reach: March 30, 2009. Little Jacks Creek from the downstream boundary of the Little Jacks Creek Wilderness upstream to the mouth of OX Prong Creek.

Classification/Mileage: Wild — 12.4 miles; Total — 12.4 miles.

Surrounded by the Little Jacks Creek Wilderness, Little Jacks Creek is an attractive stream with excellent opportunities for viewing wildlife. Bighorn sheep are one of the main attractions. Little Jacks Creek lies within a multi-tiered, 1,000 foot deep canyon system. The stream has dense riparian vegetation and provides habitat for Redband trout. Spring is an opportune time to hike in this area.

Contact Info: Bureau of Land Management 3948 Development Avenue Boise, Idaho 83705

Doibe, iuuno 0070

Owyhee River

Designated Reach: March 30, 2009. The Owyhee River from the Idaho-Oregon State border to the upstream boundary of the Owyhee River Wilderness.

Classification/Mileage: Wild — 67.3 miles; Total — 67.3 miles.

The Owyhee River Canyon consists of steep, rhyolite walls ranging in height from 250 feet to over 1,000 feet near the Oregon border. The west end of the river

below the confluence with the South Fork Owyhee River is known as the "Grand Canyon of the Owyhee." Within this gorge can be found extensive areas of rhyolite pinnacle formations known as "hoodoos." This is the most dramatic area of hoodoo formations within the entire Owyhee River system. Floating the Owyhee is popular in the spring during higher water flows. Low water float trips are also possible in smaller craft.

Contact Info: Bureau of Land Management 3948 Development Avenue Boise, Idaho 83705

North Fork of the Owyhee River Designated Reach: March 30, 2009. The North Fork of the Owyhee River from the Idaho-Oregon State border upstream to the upstream boundary of the North Fork Owyhee River Wilderness.

Classification/Mileage: Wild — 15.1 miles; Recreational — 5.7 miles; Total — 20.8 miles.

Six miles of the North Fork Owyhee River, from the Idaho-Oregon border upstream to the Juniper Mountain road crossing, are designated as a recreational. Just over 15 miles, from the recreational river section upstream to the boundary of the North Fork Owyhee Wilderness, are designated wild. The North Fork Owyhee River consists of a steep, vertical walled canyon ranging in depth from 200 to 500 feet. As it flows toward Oregon, the canyon changes from a landscape dominated by rhyolite monoliths and pinnacle formations to one engulfed in sheer walls of blocky basalt. The river shoreline is lined with groves of mature and old-growth juniper woodlands. During high spring flows, a portion of this river is used by expert boaters as an outstanding Class V whitewater run.

Contact Info: Bureau of Land Management 3948 Development Avenue Boise, Idaho 83705

South Fork of the Owyhee River, Idaho

Designated Reach: March 30, 2009. The

South Fork of the Owyhee River upstream from its confluence with the Owyhee River to the upstream boundary of the Owyhee River Wilderness at the Idaho Nevada State border.

Classification/Mileage: Wild — 30.2 miles; Recreational — 1.2 miles; Total — 31.4 miles.

Along this fork, 31.4 miles are designated wild, from the Idaho-Nevada border (the upstream boundary of the Owyhee River Wilderness) to the confluence with the main Owyhee River. A short portion of this stretch, where the river crosses private land, will be managed as a recreational river. The South Fork Owyhee River enters Idaho from the north enclosed within a 550 foot deep canyon of basalt and rhyolite. Within the canyon there are beautiful rock pinnacles and hoodoos. This stretch of river is known as an outstanding wilderness river experience because of the canyon's scenic qualities, solitude opportunities, wildlife viewing, and length of trip available.

Contact Info: Bureau of Land Management 3948 Development Avenue Boise, Idaho 83705

Red Canyon River

Designated Reach: March 30, 2009. Red Canyon from its confluence with the Owyhee River to the upstream boundary of the Owyhee River Wilderness.

Classification/Mileage: Wild — 4.6 miles; Total — 4.6 miles.

Red Canyon flows south and the stream cuts a narrow, deep gorge through the rolling plateau landscape until it joins the Owyhee River. Like the other canyons of the Owyhee River system, Red Canyon contains basalt and rhyolite walls. Riparian vegetation is well-established, and this canyon provides outstanding hiking and backpacking opportunities.

Contact Info: Bureau of Land Management 3948 Development Avenue Boise, Idaho 83705

Rapid River

Designated Reach: December 31, 1975. The segment from the headwaters of the

main stem to the national forest boundary. The segment of the West Fork from the wilderness boundary downstream to the confluence with the main stem.

Classification/Mileage: Wild — 26.8 miles; Total — 26.8 miles.

The water quality of Rapid River is exceptional; the river contains three listed fish species, chinook salmon, steelhead, and bull trout, and associated critical habitat. The river's scenery is also outstanding; the steep gradient and narrow canyon focus the viewer's perspective on the fast-moving water and diverse riparian vegetation. Contact Info: Nez Perce National Forest

Salmon River Ranger District

303 Slatecreek Rd HC 01, Box 70 White Bird Idaho 83554

Saint Joe River

Designated Reach: November 10, 1978. The segment above the confluence of the North Fork of the St. Joe River to St. Joe Lake.

Classification/Mileage: Wild — 26.6 miles; Recreational — 39.7 miles; Total — 66.3 miles.

This northern Idaho river offers outstanding scenery, good fishing, and plenty of wildlife. The river was originally named the "St. Joseph" by Father Pierre-Jean DeSmet, a Catholic priest who established a mission there.

Contact Info: Idaho Panhandle National Forest

> 3815 Schreiber Way Coeur d'Alene Idaho 83815

Salmon River

Designated Reach: July 23, 1980. The segment of the main stem from the mouth of the North Fork of the Salmon River downstream to Long Tom Bar.

Classification/Mileage: Wild — 79.0 miles; Recreational — 46.0 miles; Total — 125.0 miles.

Known as "The River of No Return," the Salmon River is the longest free flowing river (425 miles) within one state in the lower 48. It originates in the Sawtooth and Lemhi Valleys of central and eastern Idaho, and snows from the Sawtooth and Salmon River Mountains in the south, and the Clearwater and Bitterroot Mountains in the north, feed this wild river. The upper section passes through the Frank Church River of No Return Wilderness, while the lower section forms the southern boundary of the Gospel-Hump Wilderness. The Salmon flows through a vast wilderness in the second deepest gorge on the continent. Only the Snake River (Hells) Canyon is deeper. The Salmon's granite-walled canyon is one-fifth of a mile deeper than the Grand Canyon. For approximately 180 miles, the Salmon Canyon is more than one mile deep. Largely due to this incredible wilderness, Congress designated 46 miles of the river, from North Fork to Corn Creek, as a recreational river and 79 miles, from Corn Creek to Long Tom Bar, as a wild river. From North Fork to Corn Creek, the spectacular canyon of the Salmon River has exposed some of the oldest known rocks in the state of Idaho. In the vicinity of Shoup, these rocks, called gneiss, have been dated as 1.5 billion years old. From Corn Creek to Long Tom Bar, the majority of the rocks exposed in the canyon walls are part of the Idaho Batholith. These rocks are generally called quartz monzonite and are approximately 65 million years old. The canyon itself was formed 35 to 45 million years ago. This rugged canyon provides habitat for an abundant and varied wildlife resource. Big game species commonly observed along the river include bighorn sheep, elk, mule deer, white-tailed deer, mountain goats, black bear, cougar, and moose. Small mammal populations also are well represented by species such as bobcat, coyote, red fox, porcupine, badger, beaver, mink, marten, river otter, muskrat, weasel, marmots and skunks. Waterfowl, shorebirds, and songbirds are particularly abundant during seasonal migrations. Chukar, partridge, blue grouse, ruffed grouse, and spruce grouse are also common residents. The main stem of the Salmon River provides habitat for a variety of fish species. These include: cutthroat trout, bull trout, rainbow trout, mountain white fish, sockeye salmon, chinook salmon (spring/ summer/fall run), steelhead, smallmouth bass, squawfish, sucker and sturgeon. The river offers high quality sportfishing for resident populations of cutthroat and rainbow trout, steelhead and whitefish.

Evidence suggests that man first inhabited the Salmon River country 8,000 years ago. White man came to the Salmon river in the very early 1800's following Lewis and Clark's 1805 expedition. There are several Native American and pioneer historical sites to visit along the river corridor. Many, such as the Jim Moore place, an early mining claim, are on the National Register of Historic Places.

Contact Info: Salmon-Challis National Forest

> North Fork Ranger District Box 180 North Fork, Idaho 83466

Middle Fork of the Salmon River

Designated Reach: October 2, 1968. From its origin to its confluence with the Main Salmon River.

Classification/Mileage: Wild — 103.0 miles; Recreational — 1.0 mile; Total — 104.0 miles.

One of the original eight rivers in the nation designated as Wild and Scenic on October 2, 1968, the Middle Fork of the Salmon River originates 20 miles northwest of Stanley Idaho, with the merging of Bear Valley and Marsh Creeks. The designated segment extends 100 miles from Dagger Falls to the confluence of the Middle Fork and the Main Salmon. The river traverses northeast through the heart of Idaho and the Frank Church River of No Return Wilderness, flowing through a canyon that is the third deepest in North America. The Middle Fork is one of the last free flowing tributaries of the Salmon River system. Because of its remote location, man's presence in the area was somewhat limited, leaving it in the condition we see today. Only a few trails, landing strips, private ranches, and Forest Service stations are evidence of man's intrusion. While man's impact on the area has been relatively light, it has been diverse. The Native Americans who occupied the Middle Fork drainage were known as The Sheepeaters. They gained their name from the bighorn sheep that were prevalent in the area and constituted much of their diet. White trappers, miners and settlers began coming into the area in the 1850's. No road access was ever built, and all supplies came in by horseback. Floating the river began in the 20's with a few adventurous souls who wanted to see beyond the rock wall canyon at Big Creek where the trail ended. Wildlife along the Middle Fork river is abundant due to the designation and isolation of the Frank Church River of No Return Wilderness. The river moves through a variety of climates and land types, from alpine forest to high mountain desert to sheer rock walled canyon, creating a wide variety of habitats. Deer, elk, bighorn sheep, mountain goat, bear and cougar are just a few of the animals to make the area their home. The Middle Fork drainage was one of the sites for the wolf reintroduction program. The fishery is one of the best catch and release fly fisheries in the nation. The Frank Church River of No Return Wilderness occupies part of an extensive geological formation known as the Idaho Batholith. This formation, mainly granite, has been severely eroded, exposing underlying rock formations laid down during the Precambrian, Permian, Triassic, and Cretaceous periods.

Contact Info: Salmon-Challis National Forest

> Middle Fork Ranger District 311 N US Hwy 93 Challis, Idaho 83226

Sheep Creek

Designated Reach: March 30, 2009. Sheep Creek from its confluence with the Bruneau River to the upstream boundary of the Bruneau-Jarbidge Rivers Wilderness.

Classification/Mileage: Wild — 25.6 miles; Total — 25.6 miles.

Sheep Creek flows through an extremely narrow, winding canyon with sheer vertical walls. High water flows are in the spring and provide challenging whitewater for the most experienced boaters. Access to Sheep Creek is difficult because of its remoteness and primitive roads.

Contact Info: Bureau of Land Management 3948 Development Avenue Boise, Idaho 83705

Snake River

Designated Reach: December 1, 1975. The segment from Hells Canyon Dam downstream to an eastward extension of the north boundary of section 1, T5N, R47E, Willamette meridian.

Classification/Mileage: Wild — 32.5 miles; Scenic — 34.4 miles; Total — 66.9 miles.

The Snake River likely got its name from the first white explorers who misinterpreted the sign made by the Shoshone people-who identified themselves in sign language by moving the hand in a swimming motionwhich appeared to these explorers to be a "snake"; it actually signified that they lived near the river with many fish. In the 1950's the name "Hells Canvon" was borrowed from Hells Canyon Creek, which enters the river near what is now Hells Canyon Dam. In the old days, Hells Canyon was known as Snake River Canyon or Box Canyon, though a few locals called it the "Grand Canyon of the Snake." The Hells Canvon area was once home to Shoshone and Nez Perce tribes. According to the Nez Perce tribe, Coyote dug the Snake River Canyon in a day to protect the people on the west side of the river from the Seven Devils, a band of evil spirits living in the mountain range to the east. In the late nineteenth century, the military drove the Native Americans out and settlers began ranching and mining in the canyon. Today, boaters can explore archaeological sites and old homesteads, all part of the canyon's rich, colorful history. Hells Canyon is one of the most imposing river gorges in the West. Until a million years ago, the Owyhee Mountains acted as a dam between the Snake River and its current confluence with the Columbia River, creating a vast lake in what is now southwestern Idaho. When the mountains were finally breached, the Snake roared northward, cutting a giant chasm through the volcanic rock. The resulting canyon, roughly ten miles across, is not as dramatic as the Grand Canvon. However, when the surrounding peaks are visible from the river, the sense of depth is tremendous. The adjacent ridges average 5,500' above the river. He Devil Mountain, tallest of the Seven Devils (9,393') towers almost 8,000' above the river, creating the deepest gorge in the United States. The river is as big as the landscape. Below Hells Canyon Dam, the Snake usually carries more water than the Colorado River through the Grand Canyon. Below the confluence with the Salmon River, flows average 35,000 cfs and often peak over 100,000 when the Salmon is high. Further downstream, the Clearwater and other rivers dump their flows into the Snake River, creating the Columbia River's largest tributary. (The total drainage area is approximately the size of Oregon.) Contact Info: Wallowa-Whitman

> National Forest 1550 Dewey Ave Ste A Baker City, OR 97814

Wickahoney Creek

Designated Reach: March 30, 2009. Wickahoney Creek from its confluence with Big Jacks Creek to the upstream boundary of the Big Jacks Creek Wilderness.

Classification/Mileage: Wild — 1.5 miles; Total — 1.5 miles.

Wickahoney Creek has dense riparian vegetation and tight meanders. Redband trout are found in the creek, and mule deer are common in the area. Access to the area is difficult.

Contact Info: Bureau of Land Management

> 3948 Development Avenue Boise, Idaho 83705

Source: National Wild & Scenic Rivers System



National Conservation Areas

Morley Nelson Snake River Birds of Prey National Conservation Area

Created: 1993

Along the Snake River, 20 miles south of Boise Idaho, the NCA contains 485,000 acres. This includes 81 miles of the Snake River, 65,000 acres of critical nesting habitat, and 420,000 acres of prey habitat. A unique combination of climate, geology, soils, and vegetation has created a complete and stable ecosystem where predators and prey occur in extraordinary numbers. Canyon walls along the Snake River, ranging up to 600 feet high, provide abundant nest sites for birds of prey. Deep, wind blown soils cover expansive plateaus above the canyon. An unusual variety and high number of small mammals burrow in the fine textured soils, and find food and cover in the dense grasses and shrubs that grow on the plateau. Paiute ground squirrels are the most abundant burrowing species. Portions of the area support the densest ground squirrel populations ever recorded, they are the main prey of Prairie falcons. Blacktailed jackrabbits are an important prey species, especially for Golden eagles. Pocket gophers, kangaroo rats, and deer mice are also common prey species. The NCA contains the densest concentration of nesting birds of prey in North America, and one of the densest in the world,

more than 700 pairs of raptors nest here, representing 15 species. The NCA's prairie falcon population represents a significant portion of the species population. In all, 259 wildlife species inhabit the area; 45 mammal, 165 bird, 8 amphibian, 16 reptile, and 25 fish species. The Snake River Canvon within the NCA contains some of the oldest and most remarkable Native American archaeological sites in Idaho. Over 200 sites are recorded, including numerous outstanding petroglyphs. Human occupation has been dated to 10,000 B.C. In 1979 the Black Butte-Guffey Butte Archaeological District, located entirely within the NCA, was placed on the National Register of Historic Places. Portions of the Oregon National Historic Trail traverse the length of the NCA. Certain trail remnants are among the best preserved in the nation. The 1860's discovery of gold in the nearby Owyhee Mountains brought settlement to the area. Three sites from this period are on the National Register of Historic Places, including Swan Falls Dam (1901), the first hydroelectric dam on the Snake River. Contact Info: Bureau of Land Management

> Lower Snake River District 3948 Development Avenue Boise Idaho 83705 208- 384-3300

National Natural Landmarks

The National Natural Landmarks Program recognizes and encourages the conservation of outstanding examples of our country's natural history. It is the only natural areas program of national scope that identifies and recognizes the best examples of biological and geological features in both public and private ownership. National Natural Landmarks (NNLs) are designated by the Secretary of the Interior, with the owner's concurrence. To date, fewer than 600 sites have been designated. The National Park Service administers the NNL Program, and if requested, assists NNL owners and managers with the conservation of these important sites.**NNLs are not National Parks. NNL status does not indicate public ownership, and many sites are not open for visitation.* Recreation

Big Southern Butte

Butte County - 37 miles northwest of Blackfoot. Designated 1976.

Owner: Federal.

Acres: 5,756

The butte is composed of light-colored silicic volcanic rocks and stands nearly 760 meters above the low relief surface of the Eastern Snake River Plain. The site is an ecological "island" supporting vegetation such as lodgepole pine (Pinus contorta), aspen (Populus sp.), Douglas fir (Pseudotsuga menziesii), and manzanita (Arctostaphylos sp.) not common to this region. The largest area of volcanic rocks of young age in the United States.

Big Springs

Fremont County - 54 miles northeast of Rexburg. Designated 1980.

Owner: Federal.

Acres: 7

The springs emanate from rhyolite lava flows of the Madison Plateau, which comprise one of the largest rhyolite lava fields in the United States. Big Springs is the only first magnitude spring in the United States that issues forth from rhyolitic lava flows. It is the source of the South Fork of the Henry's Fork River.

Cassia Silent City of Rocks Cassia County. Designated 1974.

Owner: Federal, State and Private. Acres: 20,214

Contains monolithic landforms created by exfoliation processes on exposed massive granite plutons, and the best example of bornhardts in the country.

Crater Rings

Elmore County. Designated 1980. Owner: Federal.

Acres: 1,262

Two adjacent and symmetrical pit craters that are among the few examples of this type of crater in the continental United States. The pit craters, which are volcanic conduits in which the lava column rises and falls, were formed by explosions followed by collapse.

Great Rift System

Blaine County and extends into Minidoka and Power Counties - 43 miles northwest of Pocatello. Designated 1968.

Owner: Federal.

Acres: 171,999

As a tensional fracture in the Earth's crust that may extend to the crust-mantle interface, the Great Rift System is unique in North America and has few counterparts in the world. It also illustrates primary vegetation succession on very young lava flows.

Hagerman Fauna Sites

Twin Falls County - West and southwest of Hagerman. Designated 1975.

Owner: Federal and State.

Acres: 4,243

Contains the world's richest deposits of Upper Pliocene Age terrestrial fossils, therefore considered to be of international significance.

Hell's Half Acre Lava Field

Bingham County and extends into Bonneville County - The center of the site is 20 miles west of Idaho Falls. Designated 1976.

Owner: Federal and State.

Acres: 42,038

A complete, young, unweathered, fully exposed pahoehoe lava flow and an outstanding example of pioneer vegetation establishing itself on a lava flow.

Hobo Cedar Grove Botanical Area

Shoshone County - 12 miles northeast of Clarkia. Designated 1980.

Owner: Federal.

Acres: 246

An outstanding example of pristine western red cedar forest. Two communities are represented: cedar/Oregon boxwood on the uplands and cedar/fern on the lowlands.

Niagara Springs

Gooding County. Designated 1980. Owner: Private Acres: 51 The least developed of the large springs discharging into the Snake River from the Snake River Plain aquifer system. It is outstandingly illustrative of the enormous volume of water transmitted through this aquifer.

North Menan Butte

Jefferson County and extends into Madison County. Designated 1980. Owner: Federal and Private. Acres: 2,865


Contains outstanding examples of glass tuff cones, which are found in only a few places in the world. Their large size and unusual composition make them particularly illustrative of an unusual aspect of basaltic volcanism.

Sheep Rock

Adams County - In Payette National Forest, 35 miles northwest of Council and two miles east of the Snake River. Designated 1976. Owner: Federal. Acres: 17

Provides the best view of the horizontally layered lavas that represent successive flows on the Columbia River Basalt Plateau, and an unobstructed view of two contrasting series of volcanic rocks separated by a major unconformity—an important geologic phenomenon.

Source: National Park Service; www.nature. nps.gov



National Historic and Recreation Trails

Ashton to Tetonia Trail

The Ashton-Tetonia Trail opened to the public in 2010, and is administered by the Idaho department of Parks and Recreation. It is managed through Harriman State Park. This 29.6 mile trail follows the abandoned railroad grade of the Teton Valley Branch of the Union Pacific Railroad from Ashton to Tetonia.

Address: c/o Harriman State Park, 3489 Green Canyon Rd, Island Park, ID 83429; Phone: (208) 558-7368

California National Historic Trail

The California Trail carried over 250,000 gold-seekers and farmers to the gold fields and rich farmlands of California during the 1840's and 1850's, the greatest mass migration in American history. Today, more than 1,000 miles of trail ruts and traces can still be seen in the vast undeveloped lands between Casper, Wyoming and the West Coast, reminders of the sacrifices, struggles, and triumphs of early American travelers and settlers. More than 240 historic sites along the trail will eventually be available for public use and interpretation. The California Trail system (more than 5,500 miles) was developed over a period of years, and numerous cutoffs and alternate routes were tried to see which was the "best" in terms of terrain, length and sufficient water and grass for livestock. The general route began at various jumping off points along the Missouri River and stretched to various points in California, Oregon, and the Sierra Nevada. The specific route that emigrants and forty-niners used depended on their starting point in Missouri, their final destination in California, the condition of their wagons and livestock, and yearly changes in water and forage along the different routes. The trail passes through the states of Missouri, Kansas, Nebraska, Colorado, Wyoming, Idaho, Utah, Nevada, Oregon, and California.

Address: National Park Service, Salt Lake City Field Office, 324 S State St. Suite 200, Salt Lake City, UT 84111;

Phone: (801) 741-1012

Continental Divide National Scenic Trail

Elevations range from 7,000 to 11,000 feet. From Summit Lake Trail in Yellowstone National Park, the trail meanders along the Idaho-Montana border for 80 miles through the Beaverhead National Forest. The Continental Divide National Scenic Trail does not actually go through Idaho, but rather runs along the border of Idaho and Montana. It runs through the rugged and beautiful Beaverhead Range, then east through the Centennial Mountains. Address: US Forest Service Intermountain Region, 324 25th St., Ogden, UT 84401

Phone: (801) 625-5605

Idaho Centennial Trail

The Idaho Centennial Trail travels 1200 miles from the Canadian border to the border with Nevada. It passes through all the ecological zones of the state: old growth cedar groves, clear glacial lakes, precipitous and rugged peaks, deep forests carpeted with ferns, granite spires, rushing rivers, and sagebrush steppes. The wildlife varies with the landscape, and adventurers may encounter just about any species in Idaho. The rivers and lakes are uniformly filled with game fish; raptors and waterfowl nest along the waterways. The forests are home to big game, from bighorn sheep and mountain goats to deer, elk, and moose. The expansive sage grasslands offer habitat to antelope, pheasant, grouse, and other upland game birds. The trail includes single track trails, jeep trails, and dirt roads, so any kind of user can appreciate the best that Idaho has to offer. The trail branches in the center of the state, so those on mountain bikes, snowmobiles, ATVs or trail bikes have a non-wilderness alternative. From Murphy Hot Springs at the Nevada state

line to Upper Priest Falls, near the Canadian border. Enroute it passes through the Owyhee Uplands, the Sawtooth National Forest and National Recreation Area, the Challis, Boise, Payette and Nez Perce National Forests, the Frank Church River of No Return Wilderness, the Clearwater National Forest, and the Idaho Panhandle National Forests.

Web Address: http://idahocentennialtrail. blogspot.com

Lewis and Clark National Trail

The Lewis and Clark Expedition, which occurred from 1804 to 1806, was one of the most dramatic and significant episodes in the history of the United States. It stands, incomparably, as our nation's epic in documented exploration of the American West. On the journey to the Pacific Ocean, the Lewis and Clark Expedition passed through north central Idaho. There are several historic sites and trails.

Traveller's Rest: Campsites of September 9-10, 1805, and June 30, 1806, near present-day Lolo, Montana. Campsites of September 11 and 12, 1805, along presentday Lolo Creek in Montana.

Lolo Hot Springs: A resort today.

Packer Meadows: The site where the Expedition rested on the return trip. Find it just east of the visitor center at Lolo Pass. **Glade Creek Camp:** The site where the Expedition camped on September 13, 1805, a mile from the Lolo Pass Visitor Center and a few hundred yards off Forest Service Road 5670.

Colt Killed Camp: The site where the Expedition camped on September 14, 1805. It's at the Powell Ranger Station. Here the Expedition, unable to find game on the mountain, killed a young horse for food.

Whitehouse Pond: The small pond named by Private Whitehouse and noted in his journal. From here the Expedition left the river bottom and climbed up a steep ridge to the moutains to the north. A visitor seeking the true Lewis and Clark experience can hike a five-mile trail up that ridge line. **Sites accessible from Kamiah or Weippe:** Along well-maintained gravel roads near Weippe.

Salmon Trout Camp: The site where the Corps camped June 18, 1806, waiting for the snows to melt in the high country. Short of food as they had been unsuccessful at hunting, they shot at several salmon a number of times without success.

Small Prairie Camp: The site where the Corps camped June 15, 1806, in a hard rain. Lewis and Clark Grove: The site where Captain Clark, with five hunters, camped September 19, 1805, after coming 22 miles "…over a mountain, …through much falling timber (which caused our road of to day to be double the derect distance on the course)…."

Pheasant Camp: The site where the main party under Captain Lewis camped September 21, 1805. Lewis wrote, "…we killed a few pheasants...."

Weippe: The site where Clark came across a few Nez Perce Indians near present-day Weippe on September 20, 1805. Today the site of the meeting is commemorated with a highway sign. The route along the ridge line followed by the Expedition is visible to the east.

Address: Lewis & Clark National Historic Trail, 601 Riverfront Dr, Omaha NE 68201; Phone: (402) 661-1804

Nee-Me-Poo (Nez Perce) National Historical Trail

In the summer of 1877, the Nez Perce were forced to move to a reservation, and a small band, some led by Chief Joseph, resisted. After repeated treaties had been broken, a small group of Nez Perce warriors lost patience and killed some particularly unfriendly settlers. Fearing retribution, the band fled through Idaho, Wyoming, and Montana, seeking refuge in Canada. They were pursued doggedly by the US Army and several volunteers, and eventually caught after fleeing over 1500 miles in three and a half months. Location: In its 1,170-mile route toward Canada, the trail runs from Wallowa Lake, Oregon to the Bear Paws Mountains in northern Montana, and passes through the states of Oregon, Idaho, Wyoming, and Montana, crossing tribal, private, county, state, and Federal lands.

Address: NPNHT Administration, 12730 Highway 12, Orofino, ID 83544 Phone: (208) 476-8334



Nee-Mee-Po National Historic Trail in North Central Idaho Photo Courtesy of Steve Lee

The Nez Perce (Nimíipuu or Nee-Me-Poo) National Historic Trail stretches from Wallowa Lake, Oregon, to the Bear Paw Battlefield near Chinook, Montana. It was added to the National Trails System by Congress in 1986.

Oregon Trail National Historic Trail

In the mid-1800s, thousands of pioneers followed the Oregon Trail 2,000 miles from Missouri to Oregon in search of a better life. However, the Oregon Trail was never just one route. The Idaho portion of the Oregon Trail crossed deserts, mountains, and dangerously turbulent or deep rivers. Some emigrants deviated from the main trail in search of water and livestock forage, while others found shortcuts and better routes to avoid difficult terrain. Two segments of the primary route, North Trail and Sinker Creek, are located in southwestern Idaho, and visitors today can still see original wagon ruts. Interpretive sites at Bonneville Point, 16 miles southeast of Boise, and at the Milner Site, 4 miles west of Burley, explain the challenges faced by courageous pioneers. Natural landmarks on the Oregon Trail include:

Smith's Fort: Trading post owned by mountain man Peg Leg Smith who supplied travelers 1848-1849.

Sheep Rock: Named for mountain sheep seen by early travelers. Now called Soda Point, it is not far from the modern town of Soda Springs. Hudspeth's Cutoff branches from the main trail here.

Soda Springs: Steamboat Spring and Beer Spring were dubbed the Soda Springs because they bubbled out of the ground. Now covered by the Soda Point Reservoir. The modern town of Soda Springs gets its name from these springs.

American Falls: These falls were mentioned in the diaries of immigrants traveling the trails.

Massacre Rocks: 25 families from Iowa were attacked here August, 1862.

Fort Hall: Founded in 1834 by Nathaniel Wyeth. Later purchased by the Hudson's Bay Company. Abandoned in 1856.

Twin Springs: A welcome end to a stretch of desert along Hudspeth's Cutoff.

City of Rocks: Formations of soft granite. **Salmon Falls**: Famous Indian fishing spot where travelers traded for fresh food. Not the same location as the modern town of Salmon.

Twin Falls: Side by side waterfalls are as good as their name.

Shoshone Falls: An impressive waterfall dropping into the Snake River Canyon. Worth a side trip by wagon or car.

Thousand Springs: A series of waterfalls coming from the wall of the Snake River Canyon.

Three Island Crossing: Three small islands in the Snake River give this river ford its name.

Hot Springs: East of the modern town of Mountain Home. Not the same hot spring as Lava Hot Springs.

Givens Hot Springs: On the southern alternate route.

Fort Boise: Established in 1834 by the Hudson's Bay Company. The trail in Idaho leads from the southeastern corner of the state, through the central part of the state along the Snake River, near Boise and into Oregon.

Address: National Park Service, Salt Lake City Office, 324 S State St Suite 200, Salt Lake City UT 84111

Phone: (801) 741-1012

Pacific Northwest Trail

The 1200 mile Pacific Northwest Trail (PNT), running from the Continental Divide to the Pacific Ocean, ranks among the most scenic trails in the world. This carefully chosen path is high for the views and long on adventure. It includes the Rocky Mountains, Selkirk Mountains, Pasayten Wilderness, North Cascades, Olympic Mountains, and Wilderness Coast. The trail crosses 3 National Parks and 7 National Forests.

Address: Pacific Northwest Trail Association, 1851 Charles Jones Memorial Circle, Unit 4, North Cascade Gateway Center, Sedro-Woolley WA 98284; Phone: 877-854-9415; 360-854-9415

Trail of the Coeur d'Alenes

The Trail of the Coeur d'Alenes is one of the most spectacular trails in the western United States. The trail nearly spans the Panhandle of Idaho as it runs along rivers, beside lakes and through Idaho's historic Silver Valley. Dispersed along the trail are 36 unique bridges and trestles that cross mountain creeks, whitewater rivers and tranquil lakes. The east end of the trail passes through a narrow mountain valley once heavily mined for silver. The valley is dotted with numerous small historic mining communities each offering their own unique features. The middle section of the trail follows the tranquil Coeur d'Alene River, passing fifteen small lakes and marshes loaded with waterfowl. The west end of the trail lies along the shoreline of scenic Coeur d'Alene Lake for six miles. It crosses a 3100-foot bridge/trestle to Heyburn State Park, the Northwest's oldest state park. The trail then follows the remote forested Plummer Creek Canyon for six miles, ending in the community of Plummer.

Address: 31732 S Mission Road, Cataldo ID 83810 (PO Box 30) Phone: (208) 682-3814

William Pogue National **Recreation Trail**

3400-foot elevation. Trail splits at trailhead. One branch heads east along Sheep Creek to connect with the Roaring River Trail (11 miles). The other branch goes due south, following Corral Creek and meeting Forest Road 221 (8.5 miles). Both sections are open to bikes, motorcycles, horses, and hikers. Spurs off the William Pogue trail are Lava Mountain, Lower Lava Mountain, and Devils Creek, which all branch off to the south from the Sheeps Creek section. Information at trailhead kiosk. From Boise, go 17 miles north on ID 21, then 26 miles east on Forest Road 268, around the Arrowrock Reservoir. Address: Boise National Forest 1249 S Vinelli Way Ste 200 Boise. ID 83709 Phone: (208) 373-4100

Wright Creek National **Recreation Trail**

This trail runs 12 miles through the Elkhorn Mountain Range from Summit Campground to Reed Canyon. Follow Indian Mill Trail from Summit Campground to enjoy fantastic views from the summit of Elkhorn Peak, at 9095 feet. This trail is a scenic route open to year round recreational use. This trail can be done as a loop by returning to other area trails. Hunting for mule deer in the fall. There is a stock loading ramp in the parking lot for equestrians. The Elkhorn Mountain region features high peaks, and is the largest roadless area in the Bannock Range. The steep slopes of the canyon are thickly forested with pine, fir, maple, and aspen. The trail passes through the saddle north of the summit. Area wildlife includes mule deer, and some elk, cougar, and bear. Address: Westside Ranger District, Caribou

-Targhee National Forest, 195 South 300 East, Malad, ID 83252; Phone: 208-766-5900

Source: Public Lands Information Center. www.publiclands.org

Trail of the Coeur d'Alenes

Photo Courtesy of Idaho Tourism



National Wildlife Areas

Managed by the U.S. Fish and Wildlife Service, the National Wildlife Refuge System preserves a network of lands and waters set aside for the conservation and management of the nation's fish, wildlife, and plant resources for the benefit of present and future generations. Information can be obtained from the following sources:

Bear Lake National Wildlife Refuge

322 N 4th St, Montpelier, ID 83254 (208) 847-1757

Bear Lake Refuge is located in southeast Idaho, seven miles south of Montpelier. Surrounded by mountains, it lies in Bear Lake Valley at an elevation ranging from 5.925 feet on the marsh to 6.800 feet on the rocky slopes of Merkley Mountain. The interspersion of bulrush, open water, and uplands provides ideal habitat for numerous waterfowl species. Common nesting species include the Canada goose, redhead, canvasback, mallard, gadwall, cinnamon teal, and northern shoveler. In a typical breeding season, the refuge will produce 4,500 ducks and 1,800 geese. Trumpeter swans are also beginning to nest on the refuge. The refuge provides valuable habitat for 12 species that nest in colonies in bulrush. These include the white-faced ibis, snowy egret, blackcrowned night-heron, great blue heron, double-crested cormorant, California gull, Franklin's gull, Caspian tern, Forster's tern, black tern, western grebe, and eared grebe. Each species requires specific conditions for its nesting site. Sandhill cranes are frequently observed on the refuge. In late September, flocks of 200-500 cranes often feed on refuge grainfields. Bear Lake Refuge harbors one of the largest nesting colonies of white-faced ibis, a species now quite rare in the United States. Up to 5,000 adult ibis may be present in the spring. Because of its relative scarcity, management activities give the white-faced ibis special consideration. The refuge's shallow water and mudflat areas provide habitat for willets, avocets, and stilts. Elusive rails are also present along with that master of camouflage, the bittern. Refuge habitat supports a rich variety of other migratory birds such as hawks, owls, and many species of songbirds. Refuge biologists have identified 161 bird species that use the refuge. Hundreds of mule deer winter along Merkley Mountain, and one or two moose are present during most seasons in refuge willows. Smaller mammals often seen are muskrats, skunks, and cottontail rabbits. Residents less frequently seen vary from small meadow voles to beavers, coyotes, badgers, mink, and weasels.

Camas National Wildlife Refuge

2150 East 2350 North Hamer, Idaho 83425 (208) 662-5423

About half of the Camas National Wildlife Refuge in southeastern Idaho consists of lakes, ponds, and marshlands; the remainder is grass sagebrush uplands. meadows, and farm fields. Camas Creek flows through the length of the refuge. During migration, which peaks in March-April and October, up to 50,000 ducks and 3.000 geese may be present on the refuge. Tundra and trumpeter swans visit in the hundreds during migration. The refuge has become a popular swan watching destination with hundreds of tundra and trumpeter swans stopping over during migration. Several state record songbird observations have been made in refuge cottonwood groves on the refuge. Water management is a critical component of Camas Refuge operations. An extensive system of canals, dikes, wells, ponds, and water-control structures is used to manipulate water for the benefit of wildlife, with an emphasis on nesting waterfowl. Having and prescribed fire are used to manipulate vegetation in some fields, and small grain crops are grown to provide supplemental feed for geese and cranes and to keep them from damaging private croplands.

Deer Flat National

Wildlife Refuge

13751 Upper Embankment Road Nampa, 83686 (208) 467-9278

Nestled in the rolling sagebrush hills of southwest Idaho, the watery oasis at Deer Flat National Wildlife Refuge provides an important breeding area for birds and mammals, as well as other wildlife. The refuge is also a significant resting and wintering area for birds migrating along the Pacific Flyway, including spectacular concentrations of mallards and Canada geese. Because of its value to birds, Deer Flat has been declared a Globally Important Bird Area by the American Bird Conservancy. Located southwest of Boise, Idaho, the refuge has two sectors, Lake Lowell and the Snake River Islands. The Lake Lowell sector encompasses 10,588 acres, including the almost 9,000-acre Lake Lowell and surrounding lands. The Snake River Islands sector contains about 800 acres on 101 islands. These islands are distributed along 113 river miles from the Canyon-Ada County Line in Idaho to Farewell Bend in Oregon. Several islands house heron rookeries and gull colonies, and provide feeding and resting spots for migratory birds. The refuge protects a wide range of wildlife habitats, from the open waters and wetland edges of Lake Lowell, to the sagebrush uplands around the lake, to the grasslands and riparian forests on the Snake River islands. Refuge staff use a variety of wildlife management techniques to create and maintain wildlife habitat. With assistance from local growers, the refuge also cooperatively farms 240 acres to provide food for wildlife. The variety of habitats makes the refuge an important breeding area for resident and migratory birds and other wildlife. The refuge is also a significant resting and wintering area for birds migrating along the Pacific Flyway, including spectacular concentrations of mallards and Canada geese. Deer Flat, founded by President Teddy Roosevelt on February 25, 1909, is one of the oldest refuges in the National Wildlife Refuge

System, which now includes 540 refuges. The Refuge System celebrated its centennial in March 2003. Managed by the U.S. Fish and Wildlife Service, the System preserves a network of lands and waters set aside for the conservation and management of the nation's fish, wildlife, and plant resources for the benefit of present and future generations.

Grays Lake National Wildlife Refuge

74 Grays Lake Road Wayan, Idaho 83285 (208) 574-2755

Grays Lake Refuge is 27 miles north of Soda Springs in southeast Idaho. It lies in a high mountain valley at 6,400 feet. Grays "Lake" is actually a large, shallow marsh. It has little open water and is covered with dense vegetation, primarily bulrush and cattail. Wet meadows and grasslands surround the marsh. Winters at Grays Lake are severe and long. Snow cover lasts from November through April, and frost may occur any month of the year. Warm days and cool nights characterize summers, with high temperatures only rarely exceeding 90 degrees. Annual precipitation averages about 15 inches. Grays Lake Refuge was established in 1965 with the primary objective of protecting and restoring habitat for nesting ducks and geese. Each spring, when the snow melts in April or May, a large variety of waterfowl migrate through the refuge and some stay to nest. The refuge's common nesting species include the mallard, cinnamon teal, canvasback, lesser scaup, redhead, and Canada goose. In recent years, trumpeter swans have reestablished as an important nesting species. Grays Lake is one of the best areas in this region to observe the rare trumpeter. In a typical breeding season, the refuge may produce up to 5,000 ducks, 2,000 geese, and over 20 swans. Ducks and geese, the last birds to migrate south in the fall, remain until freeze-up, which usually occurs in November. Grays Lake hosts the largest nesting population of greater sandhill cranes in the world. Over

200 nesting pairs have been counted in some years. Sandhills begin arriving in early April. In the fall, the refuge serves as a staging area, a place where cranes gather before migrating south to New Mexico, Arizona, and Mexico for the winter. During the staging period in late September and early October, as many as 3,000 cranes have been observed in the valley at one time. Abundant wet meadows, shallow water, mudflats, and bulrush marshes provide habitat for a large variety of waterbirds. A great number use the refuge during spring, summer, and fall. Franklin's gulls nest in large colonies in bulrush habitat, along with a lesser number of white-faced ibis. Grebes, bitterns, and elusive rails are also present. Shorebirds include curlews, snipe, phalaropes, and willets. Refuge habitat supports a variety of other migratory birds, including eagles, hawks, falcons, and many species of songbirds. Non-migratory birds include ruffed and sharp-tailed grouse. Large mammals regularly seen at Grays Lake are moose, elk, and mule deer. Smaller mammals include muskrats, ground squirrels, and badgers.

Kootenai National Wildlife Refuge

287 Westside Road Bonners Ferry, Idaho 83805 (208) 267-3888

Located 20 miles from the Canadian border and 5 miles from the town of Bonners Ferry, Idaho, Kootenai National Wildlife Refuge is bordered by the rugged Selkirk Mountains to the west, the Kootenai River, Deep Creek to the east, and State lands to the south. Water is diverted from Myrtle Creek, the refuge's main water supply, and pumped from the Kootenai River and Deep Creek to maintain permanent ponds and to flood waterfowl food plots in the fall. The primary goal of the refuge is to provide resting and feeding habitat for migrating waterfowl. Spring migrants include mallards, northern pintails, American wigeon, and tundra swans. Canada geese gather on the refuge during August and September, while mallards peak in November. Some

waterfowl arrive in the spring and stay to nest on the refuge. The principal species are mallards, cinnamon and blue-winged teal, common golden-eyes, redheads, wood ducks, and Canada geese.

Minidoka National Wildlife Refuge

Route 4 Box 290 961 E Minidoka Dam Rd. Rupert, ID 83350-9414 (208) 436-3589

Minidoka National Wildlife Refuge is located on the Snake River Plain in southcentral Idaho, 12 miles northeast of Rupert. It includes about 80 miles of shoreline around lake Walcott, from Minidoka Dam upstream about 25 miles. Minidoka is one link in a chain of many Federal and State refuges in the Pacific Flyway that provide habitat for a variety of species during migration each year. Waterfowl are the most abundant migratory wildlife using the refuge. The refuge also serves as a molting area for waterfowl in summer. Of the 28 species of waterfowl that use the refuge, those most commonly seen are the Canada goose, mallard, pintail, redhead, gadwall, and wigeon. Unlike most birds, which molt wing and tail feathers one at a time, waterfowl lose their wing and tail feathers all at once and remain flightless for a month while the feathers grow back. The refuge's secluded bays free of disturbance, with lush beds of vegetation, attract 100,000 molting ducks and geese from July through September. During spring and fall migrations, over 500 tundra swans use the refuge. Open water, marshes, and mudflats provide habitat for an assortment of waterbirds. Western and Clark's grebes, American coots, and killdeer are commonly seen. Careful observers may also see common loons and shorebirds, such as willets, American avocets, and Wilson's phalaropes. Some birds depend on mutual defense and isolation to protect their nests from predators. Rather than nesting alone, they nest in dense colonies on small, isolated islands or in groves of small trees. Often, several species nest together in one colony. By acting together, they can repel most predators. Colony nesters on the refuge include western and Clark's grebes, double-crested cormorant, great blue heron, snowy egret, black-crowned night heron, American white pelican, California gull, and occasionally great egret or cattle egret. Portions of the refuge are closed to public access during the nesting season to protect the colonies from disturbance. The variety of habitats at Minidoka supports a diversity of birds not found in most areas of Idaho. Over 230 species have been seen on the refuge. Because of the colonies and concentrations of waterfowl, American Bird Conservance has designated the refuge an Important Bird Area of Global Significance. Some non-migratory species such as sharp-tailed and sage grouse, ringnecked pheasant, gray partridge, and some songbirds are present year long. Other speies occur only during summer months. Bald eagles can be seen regularly during the fall and winter. Whether perched in a tree, foraging for fish below the dam, or sitting on the ice feeding on waterfowl, they are always a majestic sight. Look for them in large trees around the park during the winter. It takes four or five years before bald eagles get their white heads, so look carefully to distinguish young bald eagles from golden eagles. Sagebrush is a unique plant community composed of plant species superbly adapted to this region's hot, dry summers and snowy winters. Sagebrush is a critical plant species for many animals, such as sage grouse, sage sparrow, Brewer's sparrow, and sage thrasher. Without large expanses of sagebrush, these species will continue to decline. Pronghorns and mule deer rely on sagebrush for winter food and cover all year long. A wide variety of mammals occur on the refuge. Mule deer are commonly seen near the headquarters. Pronghorns can be found in small numbers in the wide open sagebrush. Smaller mammals often seen are beaver, cottontail, jackrabbit, muskrat, porcupine, raccoon, striped skunk, mink, coyote, and several species of bats. River otters can be seen on occasion. Rare species include couger, bobcat, elk, and moose. Most of the upland areas are shallow soils underlain by fairly recent basalt lava flows, with an occasional sand dune scattered throughout. This mix of rock, sand, and shallow soil supports a diversity of small mammals, reptiles and invertebrates. The divergence point of the Oregon and California Trails was about a mile south of the refuge boundary and an alternate route of the Oregon Trail crossed the northern part of the refuge.

Oxford Slough National Wildlife Refuge

Just east of the village of Oxford, ID. (208) 237-6615

Oxford Slough Waterfowl Production Area is in Franklin and Bannock counties on the edge of Oxford in southeast Idaho. It was purchased to protect redhead [duck] nesting habitat. The area is largely hardstem bulrush marsh, interspersed with open water and surrounded by areas of playa, saltgrass flats, native wet meadow, and some cropland. The lower areas have visible alkali deposits. The marsh is fed on the north and drained at the south by Deep Creek. A smaller creek and several springs feed the marsh from the west. Attempts to drain it in the 1950s were marginally successful; the drainage ditches still exist but have mostly filled in. The native pasture is no longer grazed. Most of the meadows are haved to provide short grass feeding areas for geese and cranes. Most of the dry cropland has been converted to dense nesting cover. The irrigated cropland is used for small grains under a cooperative farm agreement; a portion of the crop is left each vear for wildlife.

Source: US Fish & Wildlife Service www.fws.gov

National Historic Landmarks

National Historic Landmarks are nationally significant historic places designated by the Secretary of the Interior because they possess exceptional value or quality in illustrating or interpreting the heritage of the United States. Today, fewer than 2,500 historic places bear this national distinction. Working with citizens throughout the nation, the National Historic Landmarks Program draws upon the expertise of National Park Service staff who work to nominate new landmarks and provide assistance to existing landmarks.

U.S. Assay Office

210 Main Street, Boise ID 83702 Designation: May 30, 1961 National Register Number: 66000305 Built by the Federal Government in 1870-71, the Boise Assay Office illustrates the importance of mining in the political, social, economic, and legal development of Idaho and the Far West. In operation from 1872 to 1933, it is one of the most significant public buildings remaining from Idaho's territorial days.

Bear River Massacre Site Preston, Franklin County ID Designation: June 21, 1990 National Register Number: 73000685 On January 29, 1863, California Volunteers under the command of Col. Patrick Edward Conner attacked a band of Northwestern Shoshone. The bloodiest encounter between Native American and white men to take place in the West in the years between 1848 and 1891, Bear River Massacre resulted in the deaths of almost 300 Shoshone and 14 soldiers.

Camas Meadows Battle Site Kilgore, Clark County ID Designation: April 11, 1989 National Register Number: 89001081 On August 19, 1877, the military force led by Maj. Gen. Oliver O. Howard which had been pursuing the Nez Perce since their departure from Clearwater was in a position to intercept them in their flight to Canada. Here, on August 20, a pre-dawn raid by Nez Perce warriors succeeded in capturing most of Howard's pack mules, forcing the army to halt until more mules and supplies could be secured, which resulted in a time-consuming detour. The army's delay made it possible for the Nez Perce to escape into Yellowstone Park and Montana. Their remarkable journey toward Canada continued six weeks longer as a result of this raid.

Cataldo Mission

Cataldo, Kootenai County ID Designation: July 4, 1961 National Register Number: 66000312

Built around 1850 by Jesuit missionaries and Coeur d'Alene Indians, this log and adobe church with Baroque and Greek Revival details is the oldest surviving church in the Pacific Northwest and also the oldest structure in Idaho. The mission restoration project was completed in 1975 and is now a museum administered by the Idaho Department of Parks and Recreation.

Experimental Breeder Reactor #1

Near Arco, Butte County Designation: December 21, 1965 National Register Number: 66000307 On December 20, 1951, the EBR-I produced the first usable amounts of electricity created by nuclear means; in July 1963, it was the first reactor to achieve a selfsustaining chain reaction using plutonium instead of uranium as the major component in the fuel. In addition, the EBR-I was the first reactor to demonstrate the feasibility of using liquid metal at high temperatures as a reactor coolant.

Fort Hall

Bannock County

Designation: January 20, 1961

National Register Number: 66000306 Fort Hall is the most important trading post in the Snake River Valley and is known for its important association with overland migration on the Oregon-California Trails. In the 1860s and 1870s it was a key road junction for the overland stage, mail and freight lines to the towns and camps of the mining frontier in the Pacific Northwest.

Lemhi Pass

Tendoy, Lemhi County ID Designation: October 9, 1960 National Register Number: 66000313 On August 12, 1805, when he reached the summit of this pass, Meriwether Lewis stood on the boundary of newly-acquired Louisiana, looking west to the snowcapped peaks of the Bitterroot and Salmon River Ranges, into what was then Spanish territory. Situated on a remote section of the Beaverhead Range, at an elevation of 7373' above sea level, Lemhi Pass was the point where the Lewis and Clark Expedition crossed the Continental Divide.

Lolo Trail

Lolo Hot Springs, Clearwater County ID Designation: October 9, 1960 National Register Number: 66000309 When, after reaching Lemhi Pass and crossing the Continental Divide, navigation of the Salmon River proved impossible, Lewis and Clark determined to use one of the several trails over the mountains used by the Nez Perce in their annual journeys to the buffalo plains in the east. The Lolo Trail, used by the explorers to cross the Bitterroot Mountains in September 1805, represents probably the most arduous single stretch of the entire route traveled by the expedition.

Weippe Prairie

Weippe, Clearwater County ID Designation: May 23, 1966 National Register Number: 66000311 On the morning of September 20, 1805, an advance party of the Lewis and Clark Expedition came out of the Bitterroot Mountains onto the southeastern corner of Weippe Prairie, the western terminus of the Lolo Trail and long a favored source of camas root for the Nez Perce Indians. Here. the expedition first encountered the Nez Perce, who had never before seen white men. The Nez Perce gave the explorers food as well as much-needed help and directions during the 2-1/2 week period spent in their territory.

Source: National Historic Landmarks Programs, www.nps.gov

Cataldo Mission

Photo Courtesy of Idaho Parks and Recreation



Idaho Historic Sites

The Idaho State Historical Society oversees historic sites at four locations in the state which are operated in conjunction with local support groups.

Old Idaho Penitentiary

2445 Old Penitentiary Road Boise, ID 83712 (208) 334-2844

Directions: From the intersection of Broadway and Warm Springs Avenue, travel east on Warm Springs for about 1.5 miles then turn left onto Old Penitentiary Road. Idaho Territory was less than ten years old when the territorial prison was built east of Boise in 1870. The penitentiary grew from a single cellhouse into a complex of several distinctive buildings surrounded by a high sandstone wall. Convicts quarried the stone from the nearby ridges and completed all the later construction. Over its century of operation, the penitentiary received more than 13,000 convicts, of whom 215 were women. Spurred in part by conditions that sparked a general riot in 1971 and an even more severe riot in 1973, the inmate population was moved to a modern penitentiary south of Boise and the Old Idaho Penitentiary was closed on December 3, 1973. After the Penitentiary closed in 1973, the site was placed on the National Register of Historic Places.

Rock Creek Station and Stricker Homesite

Willow-lined Rock Creek has formed a welcome refuge for Native Americans, explorers, and pioneers traveling through south central Idaho for centuries. Because it is located in a high desert area where average yearly rainfall is less than 10 inches, the availability of water and plant life was a natural draw to voyagers and those in search of a permanent settlement. Beginning around 1810, explorers and mountain men followed Indian trails as they trapped in all the drainages of the Snake River in the area, including Rock Creek. By 1840, dwindling beaver populations forced fur traders to a new occupation—guiding emigrants through the area. In the 1840s, a rush of settlers followed the Oregon Trail to the Oregon country. Rock Creek was a popular camping spot along the Trail from the outset, and wagon ruts can still be seen at the site. When gold miners who rushed to southern Idaho in the early 1860s needed delivery of freight and mail, Rock Creek became a stop on what became the Kelton Wagon Road. In 1864, Ben Holladay was awarded a contract to deliver mail from Salt Lake City to Walla Walla, Washington. When his agents built Rock Creek, it became a "home station," where stage drivers and attendants lived while they were off duty and where passengers could buy a meal or a night's lodging. The original station consisted of a lava-rock building that served as a hotel and barn. In 1865 a store was built at the site. A small community grew up around the business, which also became a social center. Railroad construction boosted the prosperity of Rock Creek for a period of time when the transcontinental railroad provided a faster and less expensive means of bringing freight and mail into Utah. Those goods were then transported to their destinations in Idaho along the Kelton Wagon Road from the nearest railroad stop, at Kelton, Utah. In 1884 the Oregon Short Line Railroad was constructed on the north side of the Snake River — across the river from Rock Creek — and ultimately contributed to a decline in the community's importance. While the Rock Creek Station was near a railroad, the great crack in the earth that formed the Snake River Canyon isolated the settlement and its use as a stage stop dwindled. The many large ranches that were developed in the area depended on the store, however, and the cattle industry helped to expand the community. The 1880 census reported that 44 people lived in the Rock Creek Valley. The 1900 census listed 146 people living at Rock Creek.

Rock Creek Store: James Bascom and John Corder built the store at Rock Creek in 1865, a year after the area had been designated a "home station" on the new Overland Stage Line route. The store was also the first trading post between Boise and Fort Hall, and a stopping point on the Oregon Trail and the Kelton Wagon Road. In 1871 a post office was established in the store, and it also served as a polling place during elections. In the fall of 1876, two German emmigrants, Herman Stricker and John Botzet, bought the store and contents, a stable and contents, and a dwelling house for approximately \$5,300. Stricker became the Rock Creek postmaster in 1877 and served in that position for the next 22 years. An addition on the north end of the building housed a saloon and card room for use by settlers, cowboys, and travelers. The store was closed in 1897 and later served several times as a home for families. The small log store building remains intact at the west end of the site. Its sod roof was replaced with shingles after a wet winter in 1879-80 and is now covered by a preservation roof constructed in 1985.

Dry Cellar: Located north of the Rock Creek Store, the cellar was used for storage of food and supplies, as a jail, and reportedly for protection from Indians. A semisubterranean structure, it was created by utilizing a natural depression in the basalt and enlarging it by removing additional rock. Poles and a dirt roof were added to complete the structure. It is entered through a door on the south side of the structure.

Wet Cellar: Also located north of the Rock Creek Store, the cellar was used to store saloon supplies. It too is a semisubterranean structure created by utilizing the natural depression in the basalt, enlarged by removing additional rock. Poles and a dirt roof were added to complete the structure. It is entered through a door on the south side.

Stage Station Site: Built by Ben Holladay to accommodate 40 horses and overnight stops by stage passengers and to serve meals on his Overland Stage Line route, the foundation of the building is still visible east of the dry and wet cellars.

China House Site: A gathering place for Chinese attracted to the area by mining, this small building was located east of the Rock Creek Store and may have been used as an opium parlor or a store that sold Chinese merchandise. Beyond mining, Chinese settlers tended gardens and sold vegetables at the site. Eventually, open hostility from other residents and restrictive emmigration laws, such as the Exclusion Act of 1882, forced the Chinese to leave the area. Positioning of China House on the site is identified by lava-rock markers outlining the approximate location of its foundation. Recent archaeological investigations by ISHS archaeologists at the China House have identified possible structural remains and Chinese domestic refuse (rice bowl fragments, a celadon teacup sherd, soy sauce and/or ginger jar fragments). Future excavations are planned to help augment the historical record by attempting to determine the full extent and intensity of the Chinese presence at Stricker Ranch during the late nineteenth century.

Stricker House: Herman Stricker, who moved to Rock Creek in 1876, filed for and was granted a water claim for 300 inches of Rock Creek water. He completed a ditch for irrigation and mining in 1884 and appropriated an additional 200 inches of Rock Creek water at that time. Stricker homesteaded additional land until his family holdings totaled 960 acres. An original six-room log cabin constructed by Stricker near the store burned down in March of 1900. Later that year, the Stricker family built a new home, which exists today on the southeast corner of the Rock Creek site. The house was constructed with walls of hand-hewn lumber hauled from Albion. In 1916 the original 11-room structure was expanded with an extension on the formal dining room, present kitchen, bath, service entrance, sun porch, and storage area. The upper floor of the house served as a hotel for travelers, cowboys, and engineers and surveyors during construction of Milner Dam and the Twin Falls Canal.

Summer House: Located south of the Stricker Ranch House, this building served as the kitchen during 1916 construction on the original home and was used during hot weather to help keep the house cool.

Pioneer Cemetery: Located on a five-acreIdpiece of private land west of the Rock Creekhsite for which the Society has responsibility,ththe cemetery contains graves dating fromo1874 to 1897. Fencing and markers wereaadded to the location in 1990 and 1991,Vbut livestock grazing in the field aroundbthe cemetery have continually damagedbthe protective fencing and threatenedopreservation of the remaining gravemmarkers.rFranklin Historic Propertiesin

The town of Franklin was founded in the spring of 1860 by Mormon pioneers moving north through the Cache Valley of Utah. Sixty-one families built small cabins along the Cub River (at that time called the Muddy River) and commenced farming. Settlers fanned out to establish new communities in northern Cache Valley. These early pioneers believed they were still in Utah, and not until 1872 did an official boundary survey fix the Idaho-Utah border a mile south of where Franklin was established. In a typical Utah pattern, the first settlers laid out wide streets and held a drawing to distribute town and farm lots. Town lots were large enough to accommodate a garden, barn, and outbuildings. Space was reserved for a central square - which today is the Franklin City Park, located south of the State of Idaho properties for which the Idaho State Historical Society is responsible. The Relic Hall is open to the public from Memorial Day through Labor Day and at other times by appointment. The Franklin Cooperative Mercantile Building, which primarily houses Mormon history of a local and denominational nature, is open periodically, mostly by appointment. The Hatch House is closed.

The Hatch House: In 1872, Lorenzo Hill Hatch built his elegant stone house on one of Franklin's largest lots on Main Street, across from the city square. Hatch was the town's temporal and spiritual leader from 1863 to 1875. He was the second Mormon bishop and the first mayor of Franklin. He was also the first Mormon legislator in Idaho. The stone Greek Revival style of the house was popular in Utah in the 1870s and the structure was occupied by descendants of Bishop Hatch until the 1940s. It was acquired by the Historical Society in 1979. When ownership of the house was assumed by the State of Idaho, the ground floor had been completely gutted by the previous owner. Extensive modifications had been made to the ground floor, which was raised approximately seven inches, and all interior walls were removed. The house is still in that condition. The second story survives with little modification and could be restored to an 1870-80s appearance in the future. A 1910 addition, made of a hard vellow brick, housed a new kitchen and pantry, later altered to a bathroom. This section of the house has been altered by the previous owner.

Relic Hall: In 1923 the Franklin Pioneer Association bought the old Franklin Cooperative Mercantile Building, located on Main Street one block east of US Highway 91, to use as a museum. After running out of room in that facility, the Association deeded a building lot to the State of Idaho located adjacent to and west of the Mercantile Building, hoping that a new building would be constructed on the site. The legislature appropriated funds for construction of a rustic log hall, which was built in 1936-37 from timber provided by the Forest Service and labor by Civilian Conservation Corps crews. The Idaho State Historical Society has been responsible for maintaining the Relic Hall building since its construction.

Franklin Cooperative Mercantile Building: Believed to have been constructed in 1870, this building stands on the east side of the Relic Hall and is probably the best preserved early commercial building in Idaho. It is still used as an adjunct display area to the Relic Hall.

Pierce Courthouse

For many years, the town of Pierce enjoyed the distinction of being Idaho's oldest town. However, later research determined that Franklin, in southeastern Idaho, was actually settled several months earlier by Mormon pioneers. The first gold rush on the Nez Perce Indian Reservation started at the site in September of 1860 when W. F. Bassett, one of a company of prospectors, began successfully panning for gold in Orofino Creek at the mouth of Canal Gulch. Although prospecting on the reservation was illegal, the discovery stirred up a mining fever among residents of Walla Walla, Washington, and several expeditions ventured into the Clearwater River area. The original prospectors and many of the subsequent expeditions were led by Elias D. Pierce, an individual more interested in opening new areas to mining than in actually seeking the mineral himself. Instead, he visited the Washington territorial capital in Olympia and lobbied for permission to build a toll road to the new mining region. During his absence, other miners named the new town in his honor. Pierce himself returned briefly in

Idaho is famous for its fishing. More than 10 world-class blue-ribbon wild trout streams, including the Henrys Fork, Silver Creek and the St. Joe River, are scattered throughout the state. Idaho's rugged mountains contain more than 1,500 high mountain lakes with good trout fishing. Numerous large natural lakes and reservoirs provide a wide variety of fishing opportunities for warm and coldwater species. In contrast to some states, most Idaho fishing waters are located in the public domain, and are open to the public. Access is free.

Family Fishing Waters: In response to anglers' requests for more family-oriented fishing opportunities and simplified rules,

the spring of 1861 to run a sawmill, but he soon left to search for a new mining region. On January 8, 1861, the Washington Legislature established Shoshone County and made Pierce the county seat. By that summer, thousands of gold seekers poured into the Nez Perce country, which had been set aside as a reservation in 1855, and the town became a boisterous mining town in what was then Washington Territory. At first, the county commissioners met and court proceedings were held in rented rooms. Private citizens were paid to provide room and board for prisoners. In 1862, Shoshone County built a courthouse at Pierce. The county remained a part of Washington Territory until Idaho Territory was established in 1863. By then roads, towns, farms, and dwellings were scattered across the landscape, and that year a new treaty reduced the Nez Perce reservation to less than one tenth its original size. The Pierce Courthouse served governmental needs until 1885, when the county seat was moved to Murray.

Source: Idaho Historic Sites Office 208-334-2844; history.idaho.gov/

FISHING IN IDAHO

Fish and Game has developed Family Fishing Water regulations. In these areas there are year-around seasons, a general sixfish limit for trout, bass, walleye and pike and no bag limit on other species. There are no length limits or tackle requirements. **Salmon and Steelhead:** Idaho is the only inland western state with ocean-run salmon and steelhead, and when conditions are right, the hatchery part of these runs provide an exciting fishing experience. State records are 54 pounds for salmon and 30 pounds, 2 ounces for steelhead.

HUNTING IN IDAHO

Idaho has some of the best and most varied hunting in the west, from the trophy species of moose, bighorn sheep and mountain goat to the more often hunted deer (mule deer and whitetails), elk and antelope. We hunt black bear and mountain lions too, and a variety of upland game, turkeys and waterfowl. The state is two-thirds public land and a Fish and Game program called Access Yes! is opening up more private land every year.

			Change	%
Description	FY 2017	FY 2018	17 to 18	Change
Resident Combination	144,808	139,279	(5,529)	-3.8%
Resident Sportsman Package	21,434	21,770	336	1.6%
Resident Season Fishing	132,849	146,216	13,367	10.1%
Resident Short-term Fishing	6,928	8,620	1,692	$218 \\ 24.4\%$
Resident Hunting	60,079	57,759	(2,320)	-3.9%
Total Resident Licenses	366,098	373,644	7,546	2.1%
Non-resident Combination	2,258	2,445	187	8.3%
Non-resident Season Fishing	23,923	25,528	1,605	6.7%
Non-resident Short-term Fishing	132,916	139,431	6,515	4.9%
Non-resident Hunting*	44,368	47,584	3,216	7.2%
Total Non-resident Licenses	203,465	214,988	11,523	5.7%
Resident Tags	247,675	237,557	10,118	-4.1%
Resident Tags in Sportsman Pack**	121,829	124,790	2,961	2.4%
Non-resident Tags	49,360	53,413	4,053	8.2%
Miscellaneous Permits	214,482	230,277	15,795	7.4%
Misc. Permits in Sportsman Pack**	80,754	81,975	1,221	1.5%
Miscellaneous Permit issued at \$0	113,435	93,608	(19,827)	-17.5%
Access Depredation Fee *Eff. 5/1/17	136,088	415,516	279,428	205.3%
Controlled Hunt Applications	218,207	221,806	3,599	1.6%
Total Tags, Permits, and Misc.	1,181,830	1,458,942	277,112	23.4%
Total Licenses, Tags, & Permits	1,751,393	2,047,574	296,181	16.9%

Idaho Fish and Game License and Tag Sales

Number Sold

* Includes all hunting licenses (Big Game, Small Game, Nongame, and Shooting Preserve)

** Fees were collected in the sale of the sportsman package license sale.

Misc. Permit Issued at \$0 generally includes: controlled hunt purchases records, which are automatically generated as part of the purchase of a controlled hunt tag. Also includes handicapped permits for rifle, archery, and conversions from Adult to Senior licenses where this is no balance due, etc.

Source: Director's Report to the Commission 2018



State Bank of Kamiah

Photo Courtesy of Idaho State Historical Society



Franklin Cooperative Mercantile Institution

Photo Courtesy of Idaho State Historical Society

Appendix

Secretaries of State

ALABAMA (CEO)

John Merrill (R) Secretary of State P.O. Box 5616 Montgomery, AL 36103 (334) 242-7200 john.merrill@sos.alabama. gov

ARIZONA (CEO)

Katie Hobbs (D) Secretary of State 1700 West Washington, Ste 1700 Phoenix, AZ 85007 (602) 542-4285 sosadmin@azsos.gov

COLORADO (CEO)

Jena Griswold (D) Secretary of State 1700 Broadway, Suite 200 Denver, CO 80290 (303) 894-2200 secretary@sos.state.co.us

DISTRICT OF COLUMBIA

Kimberly Bassett (D) Secretary of the District 1350 Pennsylvania Ave., NW Suite 419 Washington, DC 20004 (202) 727-6306 secretary@dc.gov

GUAM

Joshua Tenorio (D) Lieutenant Governor P.O. Box 2950 Hagatna, GU 96932 (671) 475-9380 service@guam.gov

ILLINOIS

Jesse White (D) Secretary of State 213 State Capitol Springfield, IL 62756 (217) 782-2201 jessewhite@ilsos.net

ALASKA (CEO)

Kevin Meyer (R) Lieutenant Governor 550 W 7th, Ste 1700 Anchorage, AK 99501 (907) 269-7460 lt.governor@alaska.gov

ARKANSAS (CEO)

John Thurston (R) Secretary of State 256 State Capitol Little Rock, AR 72201 (501) 682-1010 info@sos.arkansas.gov

CONNECTICUT (CEO)

Denise Merrill (D) Secretary of State Capitol Office PO Box 150470 Hartford, CT 06115-0470 (860) 509-6200 denise.merrill@ct.gov

FLORIDA (CEO)

Laurel M. Lee (R) Secretary of State 500 S Bronough St Ste 100 Tallahassee, FL 32399 (850) 245-6500 secretaryofstate@dos. myflorida.com

HAWAII

Josh Green (D) Lieutenant Governor Exec. Chambers State Capitol Honolulu, HI 96813 (808) 586-0255 Itgov@hawaii.gov

INDIANA (CEO)

Connie Lawson (R) Secretary of State 201 State Capitol Indianapolis, IN 46204 (317) 232-6536 sos@sos.in.gov

AMERICAN SAMOA

Lemanu Palepoi Mauga (D) Lieutenant Governor Territory of American Samoa Pago Pago, AS 96799 (684) 633-4116 lt.governor@go.as.gov

CALIFORNIA (CEO)

Alex Padilla (D) Secretary of State 1500 11th Street Sacramento, CA 95814 (916) 653-7244 secretary.padilla@sos.ca.gov

DELAWARE

Jeffrey W. Bullock (D) Secretary of State 401 Federal Street Dover, DE 19901 (302) 739-4111 douglas.denison@state. de.us

GEORGIA (CEO)

Brad Raffensperger (R) Secretary of State 214 State Capitol Atlanta, GA 30334 (404) 656-2881 soscontact@sos.ga.gov

IDAHO (CEO)

Lawerence Denney (R) Secretary of State P.O. Box 83720 Boise, ID 83720 (208) 334-2300 Idenney@sos.idaho.gov

IOWA (CEO)

Paul Pate (R) Secretary of State Lucas Bldg., 1st Fl. 321 E. 12th Street Des Moines, IA 50319 (515) 281-6230 sos@sos.iowa.gov

Secretaries of State (continued)

KANSAS (CEO)

Scott Schwab (R) Secretary of State 120 SW 10th Avenue Topeka, KS 66612 (785) 296-4564 sos@sos.ks.gov

MAINE (CEO)

Matt Dunlap (D) Secretary of State 148 State House Station Augusta, ME 04333 (207) 626-8400 sos.office@maine.gov

MICHIGAN (CEO)

Jocelyn Benson (D) Secretary of State 430 W. Allegan Street 4th Floor Lansing, MI 48918 (517) 373-2510 secretary@michigan.gov

MISSOURI (CEO)

Jay Ashcroft (R) Secretary of State 600 West Main P.O. Box 1767 Jefferson City, MO 65101 (573)751-4936 info@sos.mo.gov

NEVADA (CEO)

Barbara Cegavske (R) Secretary of State 101 N Carson St, Ste 3 Carson City, NV 89701 (775) 684-5708 sosexec@sos.nv.gov

NEW MEXICO (CEO)

Maggie Toulouse Oliver (D) Secretary of State 325 Don Gaspar, Ste 300 Santa Fe, NM 87501 (505) 827-3600 secretary.state@state. nm.us

KENTUCKY (CEO)

Alison Lundergan-Grimes (D) Secretary of State 700 Capital Ave., Suite 152 Frankfort, KY 40601 (502) 564-3490 sos.secretary@ky.gov

MARYLAND

John Wobensmith (R) Secretary of State 16 Francis Street Annapolis, MD 21401 (410) 974-5521 dlmdsos_sos@maryland. gov

MINNESOTA (CEO)

Steve Simon (D) Secretary of State 180 State Capitol 100 Rev. Dr. MLK Jr. Blvd. St. Paul, MN 55155 (651) 201-1324 secretary.state@state. mn.us

MONTANA (CEO)

Corey Stapleton (R) Secretary of State P.O. Box 202801 Helena, MT 59620 (406) 444-2034 sos@mt.gov

NEW HAMPSHIRE (CEO)

William Gardner (D) Secretary of State State House Room 204 Concord, NH 03301 (603) 271-3242 kladd@sos.state.nh.us

NEW YORK

Rossanna Rosado (D) Secretary of State 1 Commerce Plaza 99 Washington Ave, Ste. 1100 Albany, NY 12231 (518) 486-9846 info@dos.ny.gov

LOUISIANA (CEO)

R. Kyle Ardoin (R) Secretary of State P.O. Box 94125 Baton Rouge, LA 70804 (225) 922-2880 admin@sos.la.gov

MASSACHUSETTS (CEO)

William Galvin (D) Secretary of Cmwlth State House, Rm 337 24 Beacon Street Boston, MA 02133 (617) 727-9180 cis@sec.state.ma.us

MISSISSIPPI (CEO)

Delbert Hosemann, Jr. (R) Secretary of State 125 S. Congress Street Jackson, MS 39201 (601) 359-1350 delbert.hosemann@sos. ms.gov

NEBRASKA (CEO)

Robert Evnen (R) Secretary of State P.O. Box 94608 Lincoln, NE 68509 (402) 471-2554 sos.info@nebraska.gov

NEW JERSEY (CEO)

Tahesha Way (D) Lieutenant Governor 33 State St, 8th Fl Trenton, NJ 08625 (609) 292-6000 feedback@sos.nj.gov

NORTH CAROLINA

Elaine Marshall (D) Secretary of State P.O. Box 29622 Raleigh, NC 27626 (919) 814-5400 emarshal@sosnc.com

Secretaries of State (continued)

NORTH DAKOTA (CEO)

Alvin "Al" Jaeger (R) Secretary of State 600 East Boulevard Dept 108 Bismarck, ND 58505 (701) 328-2900 ajaeger@nd.gov

OREGON (CEO)

Bev Clarno (R) Secretary of State 136 State Capitol Salem, OR 97310 (503) 986-1523 oregon.sos@oregon.gov

RHODE ISLAND (CEO)

Nellie Gorbea (D) Secretary of State 82 Smith Street, Rm 217 Providence, RI 02903 (401) 222-2357 nmgorbea@sos.ri.gov

TENNESSEE

Tre Hargett (R) Secretary of State State Capitol, First Floor Nashville, TN 37243 (615) 741-2819 tre.hargett@tn.gov

VERMONT (CEO)

Jim Condos (D) Secretary of State 128 State Street Montpelier, VT 05633 (802) 828-2148 jim.condos@sec.state.vt.us

WASHINGTON (CEO)

Kim Wyman (R) Secretary of State P.O. Box 40220 Olympia, WA 98503 (360) 902-4151 kim.wyman@sos.wa.gov

OHIO (CEO)

Frank LaRose (R) Secretary of State 180 E. Broad St, 16th Fl Columbus, OH 43215 (614) 466-2655 msheehan@ohiosecretaryofstate.gov

PENNSYLVANIA (CEO)

Kathy Boockvar (D) Secretary of State 302 North Office Building Harrisburg, PA 17120 (717) 787-6458 ST-PRESS@pa.gov

SOUTH CAROLINA

Mark Hammond (R) Secretary of State 1205 Pendleton St Ste 525 Columbia, SC 29201 (803) 734-2170 rdaggerhart@sos.sc.gov

TEXAS (CEO) Ruth R. Hughs (R) Secretary of State 1100 Congress Avenue Austin, TX 78701 (512) 463-5770 secretary@sos.state.tx.us

VIRGIN ISLANDS Tregenza Roach (D) Lieutenant Governor 1131 King St, Ste 101 St. Croix, USVI 00820 (340) 774-2991 petra.phipps@lgo.vi.gov

WEST VIRGINIA (CEO)

Mac Warner (R) Secretary of State Building 1, Suite-157K 1900 Kanawha Blvd Charleston, WV 25305 (304) 558-6000 wvsos@wvsos.com

OKLAHOMA

Michael Rogers (R) Secretary of State 2300 N. Lincoln Blvd. Ste 101 Oklahoma City, OK 73105 (405) 521-3912 executivelegislative@sos. ok.gov

PUERTO RICO

Vacant Secretary of State Box 9023271 San Juan, PR 00902 (787) 722-2121 secretario@estado.pr.gov

SOUTH DAKOTA (CEO)

Steve Barnett (R) Secretary of State 500 E Capitol Ave Ste 204 Pierre, SD 57501 (605) 773-3537 sdsos@state.sd.us

UTAH (CEO)

Spencer Cox (R) Lieutenant Governor PO Box 142325 Salt Lake City, UT 84114 (801) 538-1041 spencercox@utah.gov

VIRGINIA

Kelly Thomasson (D) Secretary of the Commonwealth P.O. Box 2454 Richmond, VA 23218 (804) 786-2441 kelly.thomasson@ governor.virginia.gov

WISCONSIN

Douglas La Follette (D) Secretary of State P.O. Box 7848 Madison, WI 53707 (608) 266-8888 doug.lafollette@sos.state. wi.us

IDAHO BLUE BOOK

Secretaries of State (continued)

WYOMING (CEO) Edward Buchanan (R) Secretary of State 2020 Carey Ave Ste 600 & 700 Cheyenne, WY 82002 (307) 777-7378 secofstate@wyo.gov

CEO = Chief Election Official Source: National Association of Secretaries of State (NASS) www.nass.org

Orofino Post Office

Photo Courtesy of Idaho State Historical Society



Area Codes

All phone numbers in this edition of the Idaho Blue Book begin with the 208 area code. Beginning September 5, 2017, the area code 986 will be assigned to new phone numbers state-wide. Because both area codes will be used throughout the state, 10-digit calling is now required.

Zip Codes						
Post office/County	Zip Code	Post office/County	Zip Code			
Aberdeen, Bingham	83210	Clarkia, Shoshone	83812			
Ahsahka, Clearwater	83520	Clayton, Custer	83227			
Albion, Cassia	83311	Clifton, Franklin	83228			
Almo, Cassia	83312	Cobalt, Lemhi	83229			
American Falls, Power	83211	Cocolalla, Bonner	83813			
Arbon, Power	83212	Coeur d'Alene*, Kootenai	83814			
Arco, Butte	83213	Colburn, Bonner	83865			
Arimo, Bannock	83214	Conda, Caribou	83230			
Ashton, Fremont	83420	Coolin, Bonner	83821			
Athol, Kootenai	83801	Corral, Camas	83322			
Atlanta, Elmore	83601	Cottonwood, Idaho	83522			
Atomic City, Bingham	83215	Council, Adams	83612			
Avery, Shoshone	83802	Craigmont, Lewis	83523			
Bancroft, Caribou	83217	Culdesac, Nez Perce	83524			
Banks, Boise	83602	Dayton, Franklin	83232			
Basalt, Bingham	83218	Deary, Latah	83823			
Bayview, Kootenai	83803	Declo, Cassia	83323			
Bellevue, Blaine	83313	Desmet, Benewah	83824			
Bern, Bear Lake	83220	Dietrich, Lincoln	83324			
Blackfoot, Bingham	83221	Dingle, Bear Lake	83233			
Blanchard, Bonner	83804	Donnelly, Valley	83615			
Bliss, Gooding	83314	Dover, Bonner	83825			
Bloomington, Bear Lake	83223	Downey, Bannock	83234			
Boise*, Ada	83708	Driggs, Teton	83422			
Bonners Ferry, Boundary	83805	Dubois, Clark	83423			
Bovill, Latah	83806	Eagle, Ada	83616			
Bruneau, Owyhee	83604	Eastport, Boundary	83826			
Buhl, Twin Falls	83316	Eden, Jerome	83325			
Burley, Cassia	83318	Elk City, Idaho	83525			
Calder, Shoshone	83808	Elk River, Clearwater	83827			
Caldwell*, Canyon	83605	Ellis, Custer	83235			
Cambridge, Washington	83610	Emmett, Gem	83617			
Carey, Blaine	83320	Fairfield, Camas	83327			
Careywood, Bonner	83809	Felt, Teton	83424			
Carmen, Lemhi	83462	Fenn, Idaho	83531			
Cascade, Valley	83611	Ferdinand, Idaho	83526			
Castleford, Twin Falls	83321	Fernwood, Benewah	83830			
Cataldo, Kootenai	83810	Filer, Twin Falls	83328			
Challis, Custer	83226	Firth, Bingham	83236			
Chester, Fremont	83421	Fish Haven, Bear Lake	83287			
Clark Fork, Bonner	83811	Fort Hall, Bannock	83203			

7: Cal

Zip Codes (continued)

Post office/County	Zip Code	Post office/County	Zip Code
Franklin, Franklin	83237	Kootenai, Bonner	83840
Fruitland, Payette	83619	Kuna, Ada	83634
Garden City, Ada	83714	Laclede, Bonner	83841
Garden Valley, Boise	83622	Lake Fork, Valley	83635
Genesee, Latah	83832	Lapwai, Nez Perce	83540
Geneva, Bear Lake	83238	Lava Hot Springs, Bannock	83246
Georgetown, Bear Lake	83239	Leadore, Lemhi	83464
Gibbonsville, Lemhi	83463	Lemhi, Lemhi	83465
Glenns Ferry, Elmore	83623	Lenore, Clearwater	83541
Gooding, Gooding	83330	Letha, Gem	83636
Grace, Caribou	83241	Lewiston, Nez Perce	83501
Grand View, Owyhee	83624	Lewisville, Jefferson	83431
Grangeville, Idaho	83530	Lowman, Boise	83637
Greencreek, Idaho	83533	Lucile, Idaho	83542
Greenleaf, Canyon	83626	Mackay, Custer	83251
Hagerman, Gooding	83332	Macks Inn, Fremont	83433
Hailey, Blaine	83333	Malad City, Oneida	83252
Hamer, Jefferson	83425	Malta, Cassia	83342
Hammett, Elmore	83627	Marsing, Owyhee	83639
Hansen, Twin Falls	83334	May, Lemhi	83253
Harrison, Kootenai	83833	McCall, Valley	83638
Harvard, Latah	83834	McCammon, Bannock	83250
Hayden, Kootenai	83835	Medimont, Kootenai	83842
Hazelton, Jerome	83335	Melba, Canyon	83641
Heyburn, Minidoka	83336	Menan, Jefferson	83434
Hill City, Camas	83337	Meridian*, Ada	83642
Holbrook, Oneida	83243	Mesa, Adams	83643
Homedale, Owyhee	83628	Middleton, Canyon	83644
Hope, Bonner	83836	Midvale, Washington	83645
Horseshoe Bend, Boise	83629	Minidoka, Minidoka	83343
Howe, Butte	83244	Monteview, Jefferson	83435
Huston, Canyon	83630	Montpelier, Bear Lake	83254
Idaho City, Boise	83631	Moore, Butte	83255
Idaho Falls*, Bonneville	83401	Moreland, Bingham	83256
Indian Valley, Adams	83632	Moscow*, Latah	83843
Inkom, Bannock	83245	Mountain Home, Elmore	83647
Iona, Bonneville	83427	Mountain Home AFB, Elmore	83648
Irwin, Bonneville	83428	Moyie Springs, Boundary	83845
Island Park, Fremont	83429	Mullan, Shoshone	83846
Jerome, Jerome	83338	Murphy, Owyhee	83650
Juliaetta, Latah	83535	Murray, Shoshone	83874
Kamiah, Lewis & Idaho	83536	Murtaugh, Twin Falls	83344
Kellogg, Shoshone	83837	Nampa*, Canyon	83651
Kendrick, Latah	83537	Naples, Boundary	83847
Ketchum, Blaine	83340	New Meadows, Adams	83654
Kimberly, Twin Falls	83341	New Plymouth, Payette	83655
King Hill, Elmore	83633	Newdale, Fremont	83436
Kingston, Shoshone	83839	Nezperce, Lewis	83543
Kooskia, Idaho	83539	Nordman, Bonner	83848

Zip Codes (continued)

Post office/County	Zip Code	Post office/County	Zip Code
North Fork, Lemhi	83466	Shelley, Bingham	83274
Notus, Canyon	83656	Shoshone, Lincoln	83352
Oakley, Cassia	83346	Shoup, Lemhi	83469
Ola, Gem	83657	Silverton, Shoshone	83867
Oldtown, Bonner	83822	Smelterville, Shoshone	83868
Orofino, Clearwater	83544	Soda Springs, Caribou	83276
Osburn, Shoshone	83849	Spencer, Clark	83446
Paris, Bear Lake	83261	Spirit Lake, Kootenai	83869
Parker, Fremont	83438	Springfield, Bingham	83277
Parma, Canyon	83660	Stanley, Custer	83278
Paul, Minidoka	83347	Star, Ada	83669
Payette, Payette	83661	Stites, Idaho	83552
Peck, Nez Perce	83545	Sugar City, Madison	83448
Picabo, Blaine	83348	Sun Valley*, Blaine	83353
Pierce, Clearwater	83546	Swan Valley, Bonneville	83449
Pinehurst, Shoshone	83850	Swanlake, Bannock	83281
Pingree, Bingham	83262	Sweet, Gem	83670
Placerville, Boise	83666	Tendoy, Lemhi	83468
Plummer, Benewah	83851	Tensed, Benewah	83870
Pocatello*, Bannock	83201	Terreton, Jefferson	83450
Pollock, Idaho	83547	Teton, Fremont	83451
Ponderay, Bonner	83852	Tetonia, Teton	83452
Porthill, Boundary	83853	Thatcher, Franklin	83283
Post Falls*, Kootenai	83854	Troy, Latah	83871
Potlatch, Latah	83855	Twin Falls*, Twin Falls	83301
Preston, Franklin	83263	Ucon, Bonneville	83454
Priest River, Bonner	83856	Victor, Teton	83455
Princeton, Latah	83857	Viola, Latah	83872
Rathdrum, Kootenai	83858	Wallace, Shoshone	83873
Reubens, Lewis	83548	Warren, Idaho	83671
Rexburg*, Madison	83440	Wayan, Caribou	83285
Richfield, Lincoln	83349	Weippe, Clearwater	83553
Rigby, Jefferson	83442	Weiser, Washington	83672
Riggins, Idaho	83549	Wendell, Gooding	83355
Ririe, Jefferson	83443	Weston, Franklin	83286
Roberts, Jefferson	83444	White Bird, Idaho	83554
Rockland, Power	83271	Wilder, Canyon	83676
Rogerson, Twin Falls	83302	Winchester, Lewis	83555
Rupert, Minidoka	83350	Worley, Kootenai	83876
Sagle, Bonner	83860	Yellow Pine, Valley	83677
Saint Anthony, Fremont	83445		
Saint Charles, Bear Lake	83272		
Saint Maries, Benewah	83861		
Salmon, Lemhi	83467		
Sandpoint, Bonner	83864		
Santa, Benewah	83866		

* This post office has more than one five-digit Zip code, the Zip code listed is for the postmaster. Source: U.S. Postal Zip Code Directory

Index

Index

A

Accountancy, State Board Of 88 Ada County 283 Adams County 283 Aeronautics Advisory Board 89 Aging, Idaho Commission On 89 Alfalfa and Clover Seed Commission 89 Alpine Ski Areas 417 Annual Average Labor Force 363 Apple Commission, Idaho 90 Architectural Examiners 90 Arts, Idaho Commission on the 73, 90 Athletic Commission 91

B

Bald Mountain Ski Resort 417 Bannock County 284 Barber and Cosmetology Services Licensing Board, Idaho 91 Barley Commission, Idaho 92 Basin Environmental Improvement Project Commission 92 Bean Commission, Idaho 92 Bear Lake 411 Bear Lake County 284 Bear River Commission 93 Beef Council, Idaho 93 Behavioral Health Planning Council, Sate 94 Benewah County 285 Big Jacks Creek 427 Big Southern Butte 436 Bingo-Raffle Advisory Board 94 Birds of Prey National Conservation Area 435 Blaine County 286 Blind & Visually Impaired, Commission for the 95

Bogus Basin Ski Resort 417 Boise Bible College 339 Boise County 286 Bond Bank Authority, Idaho 95 Bonner County 287 Brand Board, State 95 Brigham Young University–Idaho 340 Brundage Mountain Ski Resort 417 Bruneau River 427 Building Authority, State 96 Building Code Board, Idaho 96 Bureau of Land Management 423 Butte County 288

С

California National Historic Trail 438 Camas County 289 Canvassers, State Board of 97 Capitol Idaho State 21 Capitol Building 21 Building and Architectural Details 23 Capitol Grounds 26 Capitol Commission, State 97 Carbon Sequestration Advisory Committee 97 Cassia County 290 Cataldo Mission 447 Catastrophic Health Care Cost Program 98 Certified Shorthand Reporters Board, Idaho 99 Cherry Commission, Idaho 99 Children at Risk Task Force 99 Children's Trust Fund Board 100 Chiropractic Physicians, Board of 100 Chronology Idaho History Chronicle 29 Idaho Territory 31 Northwest Territory 29 State of Idaho 33 Washington Territory 31 Cities 280

City of Rocks National Reserve 411 Climate 3 Coeur d'Alene Parkway 412 The College of Idaho 342 College of Southern Idaho 333 College of Western Idaho 334 Colleges and Universities Albertson College of Idaho 342 Boise Bible College 339 Brigham Young University-Idaho 340 College of Southern Idaho 333 Idaho State University 329 North Idaho College 338 Northwest Nazarene University 343 University of Idaho 331 Commission on Uniform State Laws 101 Contractors Board, Idaho 101 Correction, State Board of 101 Council for Deaf and Hard of Hearing 102 Council on Domestic Violence and Victim Assistance 102 Council on Indian Affairs, Idaho 103 Council on Suicide Prevention, Idaho 103 County Government 280 Officials 280 Court of Appeals 262 Crapo, Michael D. (US Senator) 48 Crater Rings 436 Craters of the Moon National Monument and Preserve 425 Credit Rating Enhancement Committee, Idaho 104 Crime & Law Enforcement 396 Criminal Justice Commission 104, 267

D

Damage Prevention Board 105 Deaf and Blind, Idaho Bureau of Educational Services for The 105 Deferred Compensation Committee 106 Dentistry, Idaho Board of 107 Developmental Disabilities Council 107 Dormitory Housing Commission 108 Drinking Water and Waste Water Professionals, Board of 109 Driving Businesses Licensure Board, State 109

Е

Economic Advisory Council, Idaho 109 Education 326 Endowment Trusts 327 Education Commission of the States 110,201 Education, State Board of 79, 110 Electrical Board, Idaho 110 **Electronic Recording Commission** 111 **Emergency Medical Services** Physician Commission, Idaho 111 Endowment Fund Investment Board, Idaho 112 Endowment Trusts 327 Energy Resources Authority, Idaho 112 Environmental Quality, Board of 79, 113 Examiners, Board of 75, 90, 113, 153 Examiners of Nursing Home Administrators, Board of 113 Examiners of Residential Care Facility Administrators, Board of 114 Experimental Breeder Reactor #1 447

F

465

Index

Factory Built Structures Advisory Board 114 Farragut 412 Fish and Game Commission, Idaho 114 Fishing in Idaho 452 Food Quality Assurance Institute, Idaho 115 Forest Products Commission 10, 85, 115 Fort Hall 447 Franklin Historic Properties 451

G

Gem County 294 Genetic Counselor Licensing Board 116 Governor Brad Little 42, 58, 73, 110, 113, 129, 134, 160 Grand Targhee Ski Resort 418 Grape Growers and Wine Producers Commission 116

Η

Hagerman Fossil Bed National Monument 425 Hazardous Waste Facility Siting License Application Review Panel 116 Health 396 Health and Welfare, State Board of 117 Health Facilities Authority, Idaho 117 Health Insurance Exchange Board, Idaho 118 Health Quality Planning Commission 119 Heating, Ventilation and Air Conditioning Board, Idaho 119 Hells Canyon National Recreation Area 426 Hells Gate 413 Heyburn 413

Hispanic Affairs, Commission on 120 Historical Records Advisory Board, State 120 Historic Sites, Idaho 449 History Chronicle 29 Hobo Cedar Grove Botanical Area 436 Honey Commission, Idaho 121 Horse Board, Idaho 121 Housing and Finance Association, Idaho 121 Humanities Council, Idaho 122 Human Rights, Idaho Commission on 122 Hunting in Idaho 452

Ι

Idaho Code Commission 123 Idaho County 295 Idaho Counts 261 Idaho Global Entrepreneurial Mission Council (IGEM) 123 Idaho History Chronicle 29 Idaho State University 329 Independent Living Council, Idaho State 123 Industrial Commission, Idaho 124 Infant Toddler Coordinating Council 124 Insurance Fund Board, State 125

J

Jarbidge River 429 Judicial Council 125, 263, 264, 267 Juvenile Corrections, Board of 126 Juvenile Justice Commission 126

K

Kelly Canyon Ski Resort 418 Kootenai National Wildlife Refuge 445

L

Lake Pend Oreille Basin Commission 127 Lake Walcott 414 Land Board, State 129 Landscape Architects, Idaho Board of 129 Latah County 297 Lava Hot Springs Foundation 129 Law Library 263 Leadership In Nuclear Energy Commission (LINE) 130 Legislative Compensation Committee 130 Lewis and Clark Timeline 14 Trail 13 Lewis and Clark National Trail 439 Lewis and Clark Timeline 14 Lewis and Clark Trail Committee, Idaho 130 Lewis-Clark State College 337 Lewis County 298 Liquefied Petroleum Gas Safety Board, Idaho 131 Little Ski Hill 418 Lost Trail Powder Mountain 418 Lottery Commission, Idaho 132

Μ

Madison County 299 Magic Mountain Ski and Summer Resort 419 Massage Therapy, Board of 132 Medal of Honor Commission 132 Media Radio Stations 347, 350, 353 Medicine, Idaho Board of 133 Middle Fork of the Clearwater 428 Midwifery, Board of 133 Military Advocacy Commission, Idaho (IMAC) 134 Mint Commission, Idaho 134 Morticians, State Board of 134 Motor Vehicle Dealer Advisory Board 135

Ν

National Forests and Grasslands 424 National Historic and Recreation Trails 438 National Natural Landmarks 435 Niagara Springs 436 Nordic Ski Areas 421 North Idaho College 338 Northwest Nazarene University 343 Northwest Power and Conservation Council 135 Northwest Territory 29 Nursing, State Board of 136

0

Occupational Therapy Licensure Board 136 Oil and Gas Conservation Commission 136 Oilseed Commission, Idaho 137 Old Mission 412 Oneida County 300 Optometry, State Board of 137 Oregon Trail National Historic Trail 441 Otter, C.L. "Butch" (Governor) 58, 60,64 Outfitters and Guides Licensing Board 85, 137 Oxford Slough National Wildlife Refuge 446

P

Pacific Northwest Economic Regional Council, Idaho (PNWER) 138 Pacific Northwest Trail 441 Pacific States Marine Fisheries Compact Commission 138 Pardons and Parole, Commission on 139 Park N' Ski Program 421 Parks and Recreation Board 139 Pea and Lentil Commission, Idaho 139

INDEX

Peace Officer Standards and Training Council 140 Pebble Creek Ski Resort 419 Per Capita Income 364 Permanent Building Fund Advisory Council 140 Personnel Commission, Idaho 141 Petroleum Storage Tank Funk Board (PSTF) 141 Pharmacy, Board of 85, 141 Physical Therapy Licensure Board 142 Pierce Courthouse 452 Plumbing Board, State 142 Podiatry, State Board of 142 Potato Commission, Idaho 143 Power County 302 Priest Lake 415 Professional Counselors and Marriage & Family Therapists, Idaho Licensing Board of 143 Psychologist Examiners, Idaho Board of 144 Public Charter School Commission 144, 196 Public Defense Commission, State 85,144 Public Employees Retirement System of Idaho 146 Public Safety Communications Commission 145 Public Safety & Security Information System, Idaho 146 Public Utilities Commission 35, 38, 146,261

Public Works Contractors License Board 147

R

Radio Stations 347, 350, 353 Rangeland Resources Commission 147 Rapid 430 Real Estate Appraiser Board 147 Real Estate Commission 85, 148 Registration for Professional Geologists, Idaho Board of 148 James E.Risch 49 Rivers, Wild and Scenic 427 Roadless Rule Implementation Commission, Governor's 148 Rock Creek Station and Stricker Homesite 449 Round Lake 415 Rural Partnership, Idaho 85, 149

S

Sacajawea 16 Salmon River 431 Sawtooth National Recreation Area 427 Scaling Practices, Idaho Board of 150 School Building Safety Code Committee 150 School Safety & Security Advisory Board 150 Serve Idaho. The Governor's Commission on Service and Volunteerism 151 Sexual Offender Management Board 78.152 Sheep and Goat Health Board, Idaho 153 Sheep Rock 437 Silver Mountain Ski, Golf and

Waterpark Resort 420 Simpson, Michael (US Congressman) 51

Ski Areas

Nordic 421

Ski Areas, Alpine 417

Ski Resort 417, 418, 419, 420, 421

Social Welfare 396

Social Work Examiners, Board of 153

Soil & Water Conservation

Commission, State 153 Soldier Mountain Ski Resort 420

Soldier Mountain Ski Resort 420 Speech and Hearing Services

Licensure Board 154 State Bar, Idaho 85, 154 State Dance 6 State Flag 7 State Fruit 8 State Historical Society, Idaho 154 State Holidays 2 State Horse 9 State Parks 410 Map 410 State Racing Commission, Idaho 155 State Raptor 10 State Seal Description of, by Designer 12 STEM Action Center Board 155 Supreme Court 261 Symbols, Idaho 2

Т

Tax Appeals, Board of 156 Tax Commission, State 156 Taxing Districts 281 Technology Authority, Idaho 156 Territorial Creation of Idaho Territory 17

Time Sensitive Emergency System Council 157 Trail of the Coeur d'Alenes 441 Transportation Board, Idaho 157 Travel Council, Idaho 158 Treasurer's Investment Advisory Board 62, 158 Trial Courts 262

U

United States Congressmen Michael Simpson 51 United States Senators Michael D. Crapo 48 University of Idaho 331 U.S. Assay Office 447 Valley County 304 Veterans Affairs Commission 158 Veterinary Medicine, State Board of 159

W

Washington Territory 31 Water Resource Board, Idaho 159 Western Interstate Commission for Higher Education 159, 201 Western States Water Council 160 Wheat Commission, Idaho 160 Wild and Scenic Rivers 427 Wolf Depredation Control Board, Idaho 161 Workforce Development Council, Idaho 161

Y

Yellowstone National Park 426

V

IDAHO BLUE BOOK